

## Michigan Department of Natural Resources - Forest Resources Division

**TIMBER SALE MAP** This information provided by authority of Part 525, 1994 PA 451, as amended.

Mapped By: Rosten

Sale Number 32-008-26

Date 05/22/2025 Page Of

Forest Management Unit Gwinn Mgt Unit

County Alger

Cruised By:

1:10,000

Scale

2

2

Township 44N

G = GrassH = Hemlock

Range 22W

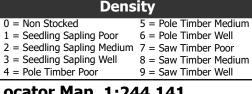
0.15

Section(s) and

Subdivision(s) Sec. 19 SESW,SWSE; Sec. 30 E1/2NW,NE,NESW,NWSE; Sec. 31 E1/2SW,N1/2SE,SWSE;

Cover Type			
A = Aspen	J = Jack Pine	O = Oak	U = Upland Brush
B = Paper Birch	K = Rock	P = Lowland Poplar	UM = Upland Mix Forest
C = Cedar	L = Lowland Brush	Q = Mixed Swamp Conifer	V = Bog or Marsh
D = Treed Bog	LM = Lowland Mix Forest	R = Red Pine	W = White Pine
E = Swamp Hardwoods	M = Maple, Beech, Birch	S = Black Spruce	X = Non Stocked
F = Spruce/Fir	MC = Mixed Conifer	T = Tamarack	Y = Sand
G = Grass	MD = Mixed Deciduous		Z = Water

Locator Map 1:244,141



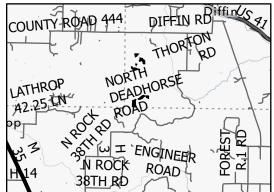
## Payment Unit **Acres Payment Unit** Acres Number Number 1 14 4 19.7 2 27.5 5 32.3 3 4.6 6 32.9

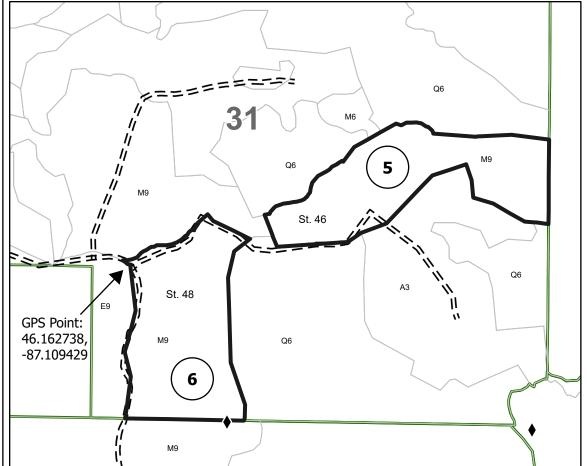
0.3

N = Marsh

**Comp 90 Contract Marking 131.0 Acres** 

0.6





## Legend

Payment Unit

=== Forest Access Route Field Grade Corner

Survey Grade Corner

Payment Unit Number

Use QR Code to open Map in App

