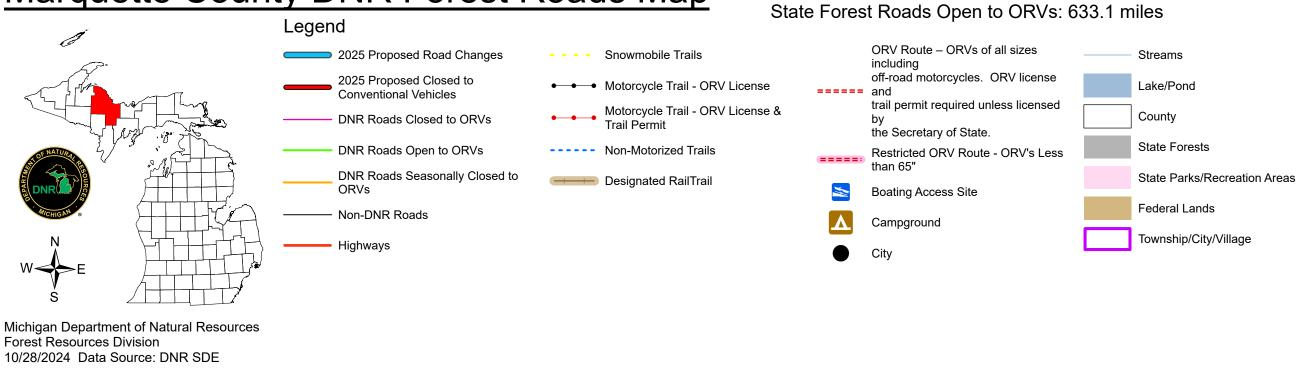
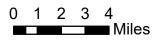
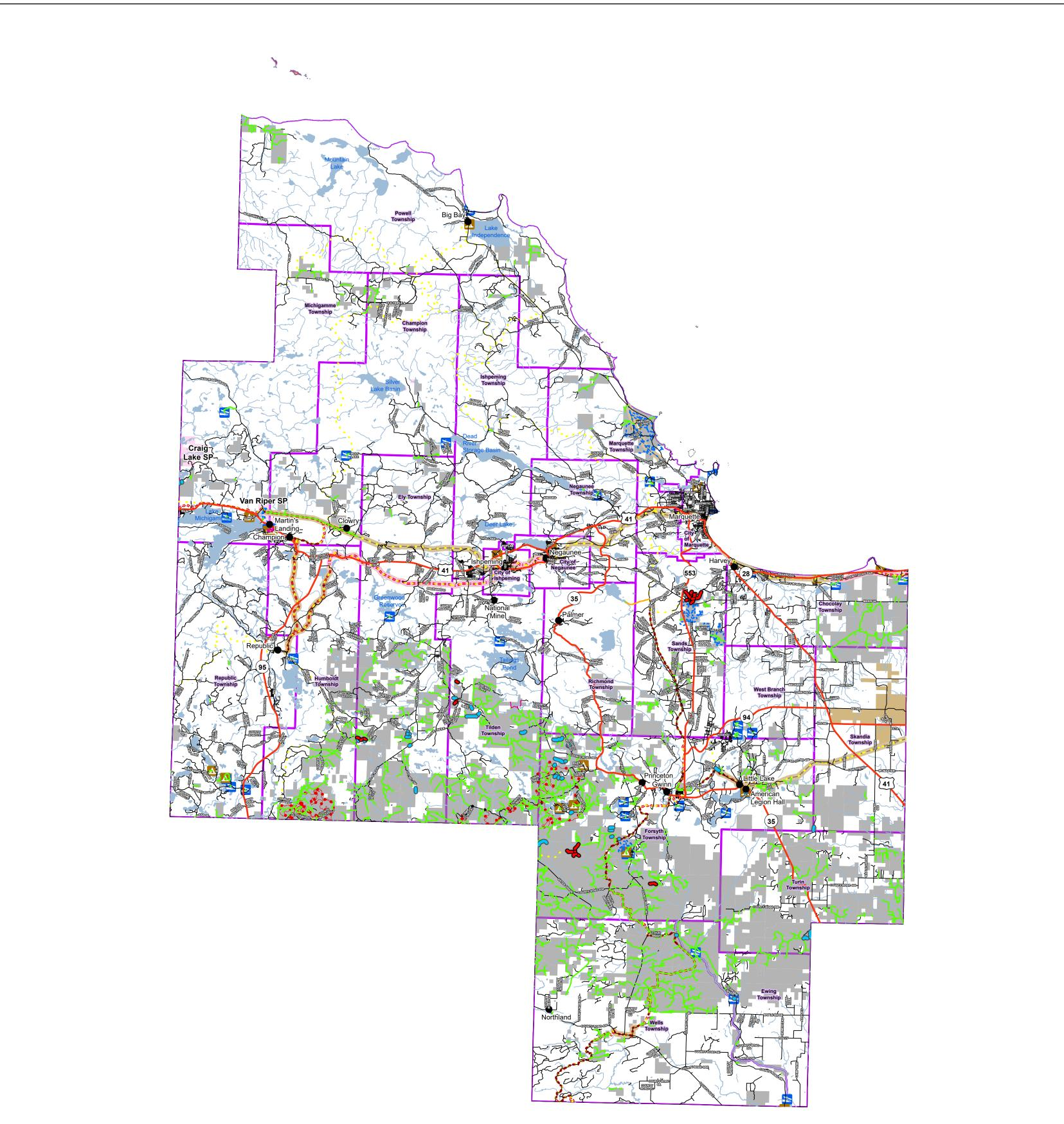
## Marquette County DNR Forest Roads Map







MARQUETTE COUNTY State Forest Roads: 641.9 miles State Forest Roads Open to ORVs: 633.1 m Per Public Act 288 of 2016; Forest Road Inventory in the Northern

Lower Peninsula Land Use Order of the Director Amendment No. 5

of 2017; and the Natural Resources and Environmental Protection Act 1994 PA 451, as amended, which authorizes the Director to

issue orders to implement land use rules, an individual shall not

county unless the motorized vehicle is operated on a forest road,

The DNR Forest Roads Maps are only published once per year

on April 1. Please be aware that the State of Michigan routinely

buys, sells, and exchanges state-owned land throughout the year.

As a result, please reference the "Interactive Map Current Road

Status" at Michigan.gov/forestroads to see the most up-to-date

and accurate DNR ownership. Referencing the interactive map

will help to prevent unintended trespass onto privately-owned

The normal and continuing use of state forest roads is to provide

recreational purposes and to provide the DNR with road access for management and land protection purposes. These state forest roads may also provide on an incidental, nonexclusive, permissive-use basis, access to private lands. The public may use state forest roads as long as the DNR allows the road to remain open to general public use. As members of the public, adjacent

landowners may also utilize state forest roads. However, unless

not provide legal access to private property from a public road, nor is there any guarantee that state forest roads will remain open

to the public or be passable at all times of the year.

an easement has been granted by the DNR, state forest roads do

the general public with access to state forest lands for a variety of

designated route, designated trail, or designated area illustrated as

operate a motorized vehicle, other than a snowmobile, in this

open on this map.

land.