

DEPARTMENT OF NATURAL RESOURCES STATE OF MICHIGAN TIMBER SALE PROSPECTUS #7537

SCHEDULED SALE DATE AND TIME: 9:00 a.m. (local time) on February 6, 2025.

LOCATION: BARAGA MGMT UNIT, 427 US 41 NORTH, BARAGA, MI 49908.

<u>CONTACT NAME:</u> Brad Carlson <u>PHONE NUMBER:</u> (906) 353-6651

<u>PROSPECTUS NOTE:</u> The bidder is advised to inspect the sale area and review the location, estimated volumes, operating costs and contract terms of proposed sales. Please be aware that some landowners may request 60 days or more notice for access across their land.

Notice is hereby given that bids will be received by the Unit Manager, CRYSTAL FALLS MANAGEMENT UNIT, for certain timber on the following described lands:

Merry Mary Pine (12-055-24) / T42N, R31W, SEC. 18, N1/2SW,SWSW.

T42N, R31W, SEC. 7, W1/2SW.

T42N, R32W, SEC. 12, SWNW, NE, SESW, SE.

T42N, R32W, SEC. 13, NWSE.

Iron County, Advertised Price \$308,733.20, 289.4 Acres, Aspen, Red Pine.

SALE NOTE: Access to Payment Units 1, 2, and 11 require access across private property, see spec. 4.4.1.

A recreation site such as a trail, pathway, or campground is within the sale area or the vicinity. Certain restrictions/specifications may be applicable including time restrictions. Access may be through private land.

TIMBER SALE INFORMATION

Merry Mary Pine (12-055-24)

T42N, R31W, SEC. 18; T42N, R31W, SEC. 7; T42N, R32W, SEC. 12; T42N, R32W, SEC. 13. Iron County (Advertised Price \$308,733.20)

SALE NOTE: Access to Payment Units 1, 2, and 11 require access across private property, see spec. 4.4.1.

A recreation site such as a trail, pathway, or campground is within the sale area or the vicinity. Certain restrictions/specifications may be applicable including time restrictions. Access may be through private land.

A timber sale contract for this lump sum, sealed bid timber sale will be awarded to the responsible bidder offering the highest sealed bid price. All units of volume listed below were estimated using the Inventory Manager computer program and the new Michigan taper model. Bids must be at or above the following advertised price for each product and species:

PRODUCTS & SPECIES	ESTIMATED UNITS*		ADVERTISED PRIC	
Pulpwood				
Jack Pine	564	Cords	\$	33.75 / Cord
Mixed Aspen	795	Cords	\$	20.00 / Cord
Red Maple	17	Cords	\$	13.50 / Cord
Red Pine	3,374	Cords	\$	81.05 / Cord
White Pine	5	Cords	\$	21.20 / Cord

^{*} The total volume is statistically estimated within plus (+) or minus (-) 12.43 percent. There are an estimated 4,755 cords on this timber sale, plus or minus 591 cords at the 95% confidence level. The estimated units are final and not subject to adjustment. Prospective bidders are urged to examine this timber and to make their own estimates of quantity and quality.

BOND AND PAYMENT SCHEDULE:

- 1. A bond in the amount of \$15,436.66 to insure faithful performance of the conditions of the contract will be deposited by the successful bidder within 21 days of the sale award.
- 2. Cutting in any sale or unit without the required advance payment would be considered a trespass.
- 3. Total payment must be paid in advance or according to the following schedule:
 - (a) Ten percent (10%) of the sale value must be paid within 21 days of the sale award.
 - (b) The 10% down payment will be credited towards the first unit cut.
 - (c) Payment for each of the following units must be made before cutting begins in that unit:

PAYMENT UNIT NUMBER	PERCENT OF TOTAL SALE VALUE
01	5.6%
02	5.2%
03	9.1%
04	9.9%
05	7.5%
06	10.5%
07	7.1%
08	8.6%
09	6.7%
10	6.0%
11	3.7%
12	15.3%
13	4.8%

- 4. If no cutting takes place, the 10% down payment will not be refunded.
- 5. Operations on the contract issued will terminate on 06/30/2028.

SALE STATISTICS

Volumes were calculated in cubic feet using the Michigan taper model. Cubic foot volume includes all wood inside bark for the product indicated. For display purposes, cubic feet were converted to cords and MBF using a simple conversion factor, e.g. 79 cubic feet per cord and 185 cubic feet per MBF. The cubic foot volumes are precise; the cords and MBF volumes are not. Cubic foot volume cannot be directly converted to cords or boards with precision.

SALE VOLUMES

The total estimated sale volume may not equal the sum of the species/products due to the nature of statistical calculations associated with double sampling methodology.

VOLUME			STATISTICAL RA	ANGE IN CORDS
TOTAL CUBIC FEET	TOTAL CORDS	PERCENT ERROR	MINIMUM	MAXIMUM
375,637	4,755	12.43%	4,164	5,346

VDU VOLUMES

A VDU is a Volume Determination Unit. Volumes and their associated statistics are calculated at the VDU level and summarized to the sale level. There is often a one to one relationship between a VDU and a Payment Unit, but not always, depending on the cruise design. Refer to the VDU TO PAYMENT UNIT table.

	VOLUME			RANGE IN CORDS	
VDU	TOTAL CUBIC FEET TOTAL CORDS		PERCENT ERROR	MINIMUM	MAXIMUM
1	32,372	410	20.16%	327	492
2	196,821	2,491	18.80%	2,023	2,960
3	11,190	142	38.38%	87	196
4	75,839	960	24.57%	724	1,196
5	59,415	752	36.58%	477	1,027
TOTAL:	375,637	4,755		3,639	5,871

VDU TO PAYMENT UNIT

When a VDU is associated with more than one Payment Unit (PU), the VDU volumes are assigned to the PU based on acres of the VDU within the PU.

VDU	VDU ACRES	PU	PU ACRES
1	35.8	1	18.6
1	35.8	2	17.2
2	195.5	3	27.2
2	195.5	4	29.6
2	195.5	5	22.4
2	195.5	6	31.4
2	195.5	7	21.2
2	195.5	8	25.7
2	195.5	9	20.1
2	195.5	10	17.9
3	15.0	11	15.0
4	27.9	12	27.9
5	15.2	13	15.2
TOTAL:	1,693.7		289.4

DESCRIPTION OF TIMBER BY PU (PU)

PU	MARKET GROUP	PRODUCT	QUANTITY	UNIT	ACRES	ADVERTISE PRICE
1	Red Pine	Pulpwood	213	Cords	18.6	\$17,263.65
2	Red Pine	Pulpwood	197	Cords	17.2	\$15,966.85
3	Red Pine	Pulpwood	347	Cords	27.2	\$28,124.35
4	Red Pine	Pulpwood	377	Cords	29.6	\$30,555.85
5	Red Pine	Pulpwood	285	Cords	22.4	\$23,099.25
6	Red Pine	Pulpwood	401	Cords	31.4	\$32,501.05
7	Red Pine	Pulpwood	270	Cords	21.2	\$21,883.50
8	Red Pine	Pulpwood	327	Cords	25.7	\$26,503.35
9	Red Pine	Pulpwood	256	Cords	20.1	\$20,748.80
10	Red Pine	Pulpwood	228	Cords	17.9	\$18,479.40
11	Mixed Aspen	Pulpwood	2	Cords	15.0	\$11,387.00
	Quaking Aspen		2	Cords		
	Red Pine		140	Cords		
12	Jack Pine	Pulpwood	564	Cords	27.9	\$47,290.65
	Mixed Aspen		58	Cords		
	Quaking Aspen		58	Cords		
	Red Pine		333	Cords		
	White Pine		5	Cords		
13	Mixed Aspen	Pulpwood	735	Cords	15.2	\$14,929.50
	B. T. Aspen		402	Cords		
	Quaking Aspen		333	Cords		
	Red Maple		17	Cords		
		TOTAL:	4,755	Cords		

Sale Specific Conditions & Requirements

Sale Name: Merry Mary Pine Sale Number: 12-055-24 Seq#: 2

1 - Sale Area

1.2 - Boundaries

1.2.1 - Painted Boundaries (9/19)

The sale boundary and Payment Unit boundaries are marked and identified by blue, red, and yellow paint. Exterior sale boundary lines against private are marked with blue paint. Exterior sale boundary lines against state are marked with red paint. Interior Payment Unit boundaries are marked with yellow paint. The painted boundary line trees are not Included Timber and are to be protected unless marked with orange paint. Yellow painted trees designating an interior Payment Unit boundary are only to be cut when all surrounding Payment Units have been paid.

2 - Timber Specifications

2.1 - Included Timber

2.1.1 - Clearcut Unit(s) with Unmerchantable Trees (6/14)

Within Payment Unit(s) 13, cut all trees that are two (2) inches or more at DBH, , except do not cut oak or conifers.

2.1.3 - Cut Tree Marked Unit(s) (12/08)

Within Payment Unit(s) 1 - 11, all trees are designated for cutting when marked with orange paint above and below stump height, regardless of merchantability.

2.1.7 - Leave Tree Marked Unit(s) (6/14)

Within Payment Unit(s) 12, all trees, which meet minimum piece specifications in 2.2 Utilization, are designated for cutting except trees marked with green paint above and below stump height.

2.2 - Utilization

2.2.3 - Stump heights (4/07)

Stump heights within Payment Unit(s) 1 - 12 shall not exceed 12 inches for trees greater than 10 inches DBH and 4 inches for trees smaller than 10 inches DBH. This is in order to facilitate planting operations.

2.2.4 - Skidding length (2/14)

Within Payment Unit(s) 1 - 11, skidding of unlimbed tops or lengths over 17 feet is not permissible unless approved by the Unit Manager or his/her representative.

3 - Payments

3.4 - Damaged Timber

3.4.1 - Damaged timber (7/16)

General Condition and Requirement 3.4 Damaged Timber, defines liquidated damages for undesignated live merchantable trees which are cut or injured. No damage is acceptable to undesignated live merchantable trees. Within the Sale Area, if more than 5% of trees (> 4.5" DBH) within a specified area of the sale are damaged, liquidated damages will be assessed for all trees damaged. Rates will be in accordance with General Condition and Requirement 3.4 Damaged Timber.

4 - Transportation

4.1 - Construction

4.1.4 - Timber removed for construction (3/23)

Trees cut or damaged in the process of pre-approved road, landing, or skid trail construction will be decked in an area separate from other Designated Timber and not removed until measured by the Sale Administrator. Payment will be made at contract prices or average prices, if not on the contract.

4.1.6 - Road construction (4/24)

Construction of new roads or improvements of existing roads shall be done in such a way as to minimize the environmental and visual impacts. Merchantable trees shall be cut and utilized unless otherwise directed. Non-merchantable trees shall be severed and laid flat on the ground. Slash shall be scattered, and not left in windrows and kept a minimum of 10 feet back from the road edge. Stumps shall be set upright, not left on edge, and be moved at least 10 feet away from the road edge. Disturbed soil shall be feathered into the woods and not left in berms or windrows.

4.1.7 - Road closure (10/11)

All new roads built into the sale must be blocked to vehicle traffic upon completion of the sale. Overgrown roads that are reopened shall be considered new roads. In general, this will require constructing a four (4') foot high berm of stumps and logs covered with earth. Contact the Sale Administrator for specific details of design and placement.

4.2 - Maintenance

4.2.4 - Grading (10/16)

For completion of the sale, state forest roads must be graded. In general, this will require a road grader or bulldozer to shape up the roads after forest products have been hauled off site. This includes cleaning of drainage areas, grading, crowning and filling with gravel, if necessary. The grading equipment to be used must be approved by the Unit Manager or his/her representative.

4.4 - Access

4.4.1 - Private property access (3/11)

Permission for access across private land is the responsibility of the Purchaser.

5 - Operations

5.1 - Notification

5.1.1 - Pre-sale Conference (10/16)

A pre-sale conference between the Purchaser and Sale Administrator is required prior to beginning any operations. The Unit Manager or his/her representative must be contacted at least 3 business days in advance to schedule the conference.

5.2 - Conduct of Operations

5.2.1 - Slash

5.2.1.11 - Slash for reforestation (3/21)

To facilitate reforestation, Payment Unit 12 shall be left with slash evenly distributed. Bunched tops within the cutting area shall be broken up and scattered. Stumps shall be cut low to the ground. Processing sites shall not be left with a compacted layer of slash; tops from these sites shall be hauled back into the cut area and scattered.

5.2.2 - Hazard Trees/Snags

5.2.2.1 - Den trees (10/16)

Obvious hollow and/or den trees shall be protected and left standing unless they are a safety hazard.

5.2.3 - Operating Restrictions

5.2.3.3 - Bark slippage restriction (3/09)

Within Payment Unit(s) 1 - 11, unless changed by written agreement, cutting and skidding are not permitted during the period of April 15 to July 15. This restriction is because of bark slippage.

5.2.32 - Decking/landing restoration (9/13)

All decking and landing areas must have the surface area restored to a condition equal to or better than before. This is to ensure the proper regeneration of the stand. Wood debris, chips and "cookies" from trimmings must be removed or scattered away from landing and loading areas and may not be windrowed on the edge.

5.2.37 - No decking areas (12/08)

No decking is allowed within 50 feet of County roads (Little Bull Road) without permission of the County and Unit Manager or his/her representative.

5.2.38 - No decking against live trees (2/04)

Cut products may not be decked against unmarked or designated leave trees.

5.2.40 - Pathway protection (10/10)

The Lake Mary Pathway is a all-seasons recreational trail and is shown on the Timber Sale Map. This trail will be closed to the public during active timber sale operations. The DNR will administer trail closure during operations. Do not cut trees or damage posts with blue pathway markers. Maintain a 20-foot wide slash, debris, and rut free zone daily, using the pathway as the centerline.

5.4 - Soil Protection

5.4.1 - Rutting restriction, general (7/16)

Operations are to cease immediately if equipment and weather conditions result in rutting of roads and/or skid trails which is 12 inches or greater in depth and 50 feet in length. The Unit Manager or his/her representative may restrict hauling and/or skidding if ruts exceed the specified depth. With the Unit Manager or his/her representative's approval, the Purchaser may return to the area when the risk of rutting has decreased.

5.8 - Protection of Endangered Species

5.8.5 - Protection of raptor nests (3/13)

All trees with raptor nests will be protected if found during harvesting operations. Notification will be made to the Unit Manager or his/her representative who will notify the Wildlife Biologist so an on-site evaluation and recommendation can be made, if necessary.

6 - Safety and Fire Prevention

6.2 - Signing

6.2.1 - Road posting (10/20)

The Purchaser is responsible for posting and maintaining caution signs on Lake Mary Road, Little Bull Road, and forest access routes to the Sale Area prior to beginning operations. The road must be posted at appropriate distances from the Sale Area to warn of logging activity and truck traffic. Signs must be removed when harvest operations are suspended or completed. The Purchaser will provide these signs.

7 - Other Conditions

7.3 - Contract Modifications

7.3.3 - Modification for reforestation (8/05)

When contractual work of Purchaser has been accepted for any Payment Unit identified on Sale Area Map, Payment Unit will be eliminated from the Sale Area on written notice so that reforestation operations can begin.

Section Name: Sale Specific Current as of 11/12/2024 12:40:41PM



Michigan Department of Natural Resources - Forest Resources Division

TIMBER SALE MAP

This information provid

ded by authority	y of Part 525, 1994 PA 451, as amended.	12-055-24	09/26/	2024	
	Mapped By: Brolin	Scale	Page	Of	
	Cruised By: Prolin	1:24,000	1	1	l

Township | Range 42N 31W/32W Subdivision(s)

Crystal Falls Mgt Unit

Forest Management Unit

Section(s) and

County

0.75

Iron

Sec. 12 SWNW,NE,SESW,SE; Sec. 13 NWSE; Sec. 18 N1/2SW,SWSW; Sec. 7 W1/2SW;

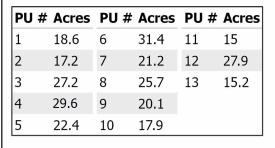
ı		Cove	r Туре	
ı	A = Aspen	J = Jack Pine	O = Oak	U = Upland Brush
١	B = Paper Birch	K = Rock	P = Lowland Poplar	UM = Upland Mix Forest
١	C = Cedar	L = Lowland Brush	Q = Mixed Swamp Conifer	V = Bog or Marsh
١	D = Treed Bog	LM = Lowland Mix Forest	R = Red Pine	W = White Pine
١	E = Swamp Hardwoods	M = Maple, Beech, Birch	S = Black Spruce	X = Non Stocked
١	F = Spruce/Fir	MC = Mixed Conifer	T = Tamarack	Y = Sand
١	G = Grass	MD = Mixed Deciduous		Z = Water
ı	H = Hemlock	N = Marsh		

Dens	ity
0 = Non Stocked	5 = Pole Timber Medium
1 = Seedling Sapling Poor	6 = Pole Timber Well
2 = Seedling Sapling Medium	7 = Saw Timber Poor
3 = Seedling Sapling Well	8 = Saw Timber Medium
4 = Pole Timber Poor	9 = Saw Timber Well

Date

Locator Map 1:200,000

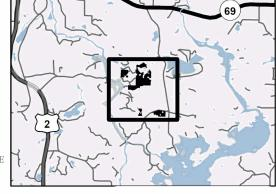
Sale Number

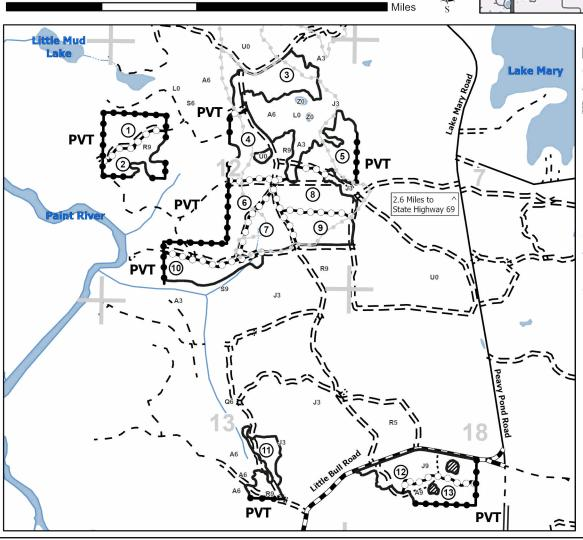


0.38

Merry Mary Pine

289.4 Acres





Legend

- Against State (Red)
- Private Line (Blue)
- Payment Unit (Yellow)
- **//////** Retention Areas
- Primary Forest Road
- **==** Forest Access Route
- Administrative Access Only
- Paved Road
- Government Gravel/Dirt
- Private Gravel/Dirt
- Intermittent Stream
- Perennial River
- **MIRIS Section Corner**
- Recreational Trail

Use QR Code to

