

Michigan Department of Natural Resources - Forest Resources Division **TIMBER SALE MAP**

This information provided by authority of Part 525, 1994 PA 451, as amended.

54-010-25 Scale

Date 05/01/2025 Page Of

Atlanta Mgt Unit Presque Isle Mapped By: Bryce Neff Cruised By: Bryce Neff

1:12,000

Sale Number

1 1

Township 33N

B = Paper Birch

D = Treed Bog

F = Spruce/Fir

C = Cedar

G = Grass

Range 02E

Section(s) and

LM = Lowland Mix Forest R = Red Pine

County

27 E1/2NW,N1/2NE,NWSW; Sec. 28 SESW,SE; Sec. 8 NENE,S1/2NE;

P = Lowland Poplar

T = Tamarack

Miles

Sec. 10 SENE, NESE; Sec. 11 W1/2SW; Sec. 22 SENE; Sec. 23 S1/2SW, SESE; Sec. 26 NWNW; Sec.

9 = Saw Timber Well

J = Jack Pine A = AspenK = Rock

Subdivision(s)

L = Lowland Brush

E = Swamp Hardwoods M = Maple, Beech, Birch S = Black Spruce

MC = Mixed Conifer

MD = Mixed Deciduous

Cover Type O = Oak U = Upland Brush

est	0	
	1	
	2	:

UM = Upland Mix Fore Q = Mixed Swamp Conifer V = Bog or Marsh

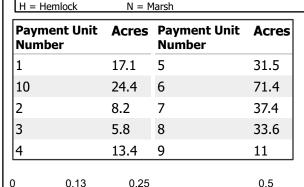
W = White Pine X = Non Stocked

4 = Pole Timber Poor

 Non Stocked 5 = Pole Timber Medium Seedling Sapling Poor 6 = Pole Timber Well = Seedling Sapling Medium 7 = Saw Timber Poor 3 = Seedling Sapling Well 8 = Saw Timber Medium

Density

Locator Map 1:100,000



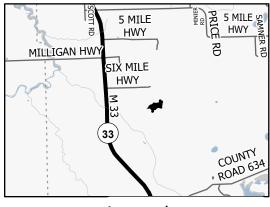
Ice Tomahawk Red Pine Salvage

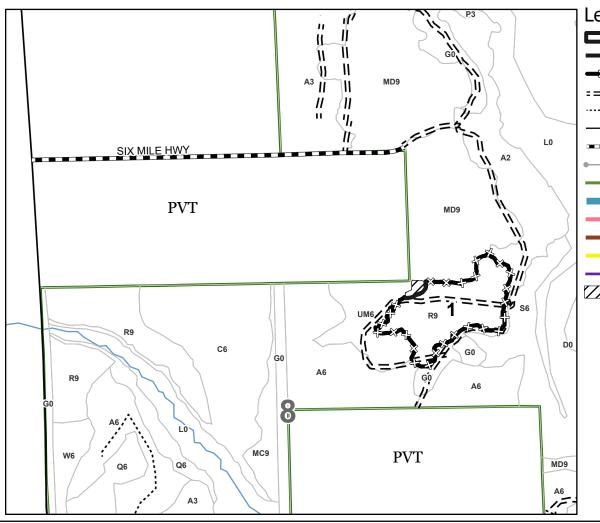
Y = Sand

Z = Water

253.8 Acres







Legend

Payment Unit Against State (Red)

Against State (Unpainted) == = Forest Access Route

Administrative Access Only

Paved Road

Government Gravel/Dirt Recreational Trails

Hiking

Skiing ATV Trail

ORV Route

MCCCT Snowmobile

Retention Areas

Use QR Code to open Map in App

