

Michigan Department of Natural Resources - Forest Resources Division

TIMBER SALE MAP This information provided by authority of Part 525, 1994 PA 451, as amended.

Sale Number 54-016-24

Date 12/06/2024

Forest Management Unit County Atlanta Mgt Unit Montmorency Mapped By: Natzke Cruised By: Natzke

Scale 1:15,840 Page Of 3 1

Township Range 31N 02E / 03E

G = GrassH = Hemlock

Number

10

11

12

13

14

F = Spruce/Fir

7

Section(s) and

Subdivision(s)

MC = Mixed Conifer

MD = Mixed Deciduous

N = Marsh

NENW,NWNE,SW; Sec. 31 NENW,NE; Sec. 32 W1/2NW,NWSW;

Sec. 19 SESW,SWSE; Sec. 20 E1/2NW,S1/2SW; Sec. 25 SESE; Sec. 29 N1/2NW; Sec. 30

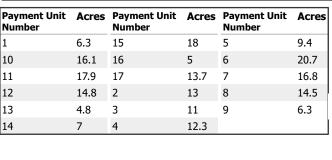
Cover Type			
A = Aspen	J = Jack Pine	O = Oak	U = Upland Brush
B = Paper Birch	K = Rock	P = Lowland Poplar	UM = Upland Mix Forest
C = Cedar	L = Lowland Brush	Q = Mixed Swamp Conifer	V = Bog or Marsh
D = Treed Bog	LM = Lowland Mix Forest	R = Red Pine	W = White Pine
E = Swamp Hardwoods	M = Maple, Beech, Birch	S = Black Spruce	X = Non Stocked

T = Tamarack

Y = SandZ = Water 0 = Non Stocked 5 = Pole Timber Medium 1 = Seedling Sapling Poor 6 = Pole Timber Well 2 = Seedling Sapling Medium 7 = Saw Timber Poor 3 = Seedling Sapling Well 8 = Saw Timber Medium 4 = Pole Timber Poor 9 = Saw Timber Well

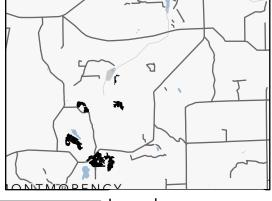
Density

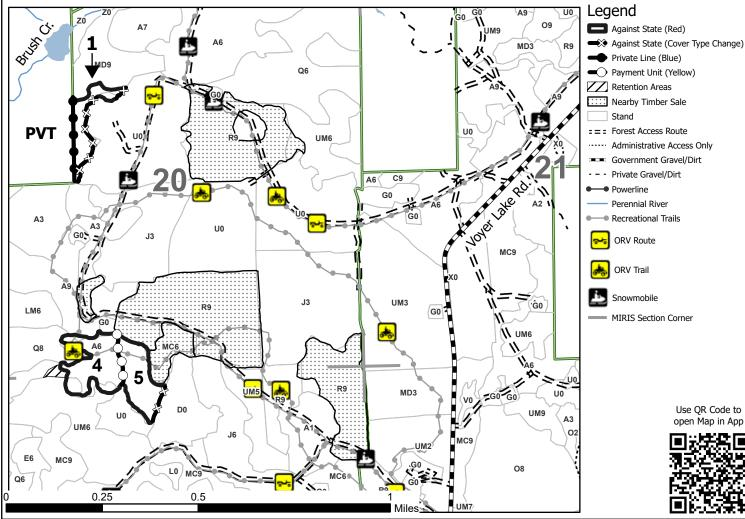
Locator Map 1:150,000



Tote Road Mix Comp't 53 **207.6 Acres**







Legend

Against State (Red)

Private Line (Blue)

Payment Unit (Yellow)

Retention Areas

Nearby Timber Sale

Stand

== = Forest Access Route

Administrative Access Only

Government Gravel/Dirt

Private Gravel/Dirt

Powerline

Perennial River

Recreational Trails

ORV Route

ORV Trail

Snowmobile

MIRIS Section Corner

Use QR Code to open Map in App

