

ATLANTA FOREST MANAGEMENT UNIT

COMPARTMENT REVIEW PRESENTATION

COMPARTMENT 031 ENTRY YEAR: 2012

Compartment Acreage: 1883 County: Montmorency

Revision Date: October 26, 2010

Stand Examiner: Barber

Legal Description: T31N, R1E, Sec. 7, 8 & 9

RMU (if applicable): Rattlesnake Hills

Management Goals: Ensure future forest regeneration by whatever means necessary.

Soil and Topography: Soils are typically sandy and hilly to steep. Habitat types range from nearly PVCd through PArVHa, PArVVb, and AFO. PArVVb, and AFO dominate.

Ownership Patterns, Development, and Land Use in and Around the Compartment: Surrounding land is mostly other state land.

Unique, Natural Features (include only non-site specific and non-sensitive information): None reported.

Archeological, Historical, and Cultural Features (include only non-site specific and non-sensitive information): One or more occurrences have been reported for this compartment.

Special Management Designations or Considerations: None.

Watershed and Fisheries Considerations: No special considerations exist for this compartment.

Wildlife Habitat Considerations: This compartment is a part of a larger hardwood/aspen/oak complex that is important for elk year-round. Compartment 31 is part of the core elk range in Michigan. Openings are maintained for use by elk, deer, and turkey through food and cover plantings. Forest types are mixed and variable, with steep ridges and valleys. Intermediate cuts in the hardwoods and oak will encourage beech nut and acorn production which will be beneficial to small mammals, deer, and a wide variety of other wildlife.

Mineral Resource and Development Concerns and/or Restrictions: Surface sediments consist of coarsetextured glacial till. The glacial drift thickness varies between 400 and 600 feet. Beneath the glacial Drift are the Mississippian Berea Sandstone and Bedford Shale. There is no known economic use for these formations. The nearest gravel pit is six miles to the southwest, but the potential in the compartment is considered good. This area has been drilled and is producing gas from the Antrim Shale.

Vehicle Access: Very good. Roads to be closed are shown on the compartment map as closed or abandoned.

Survey Needs: None.

Recreational Facilities and Opportunities: High Country Pathway

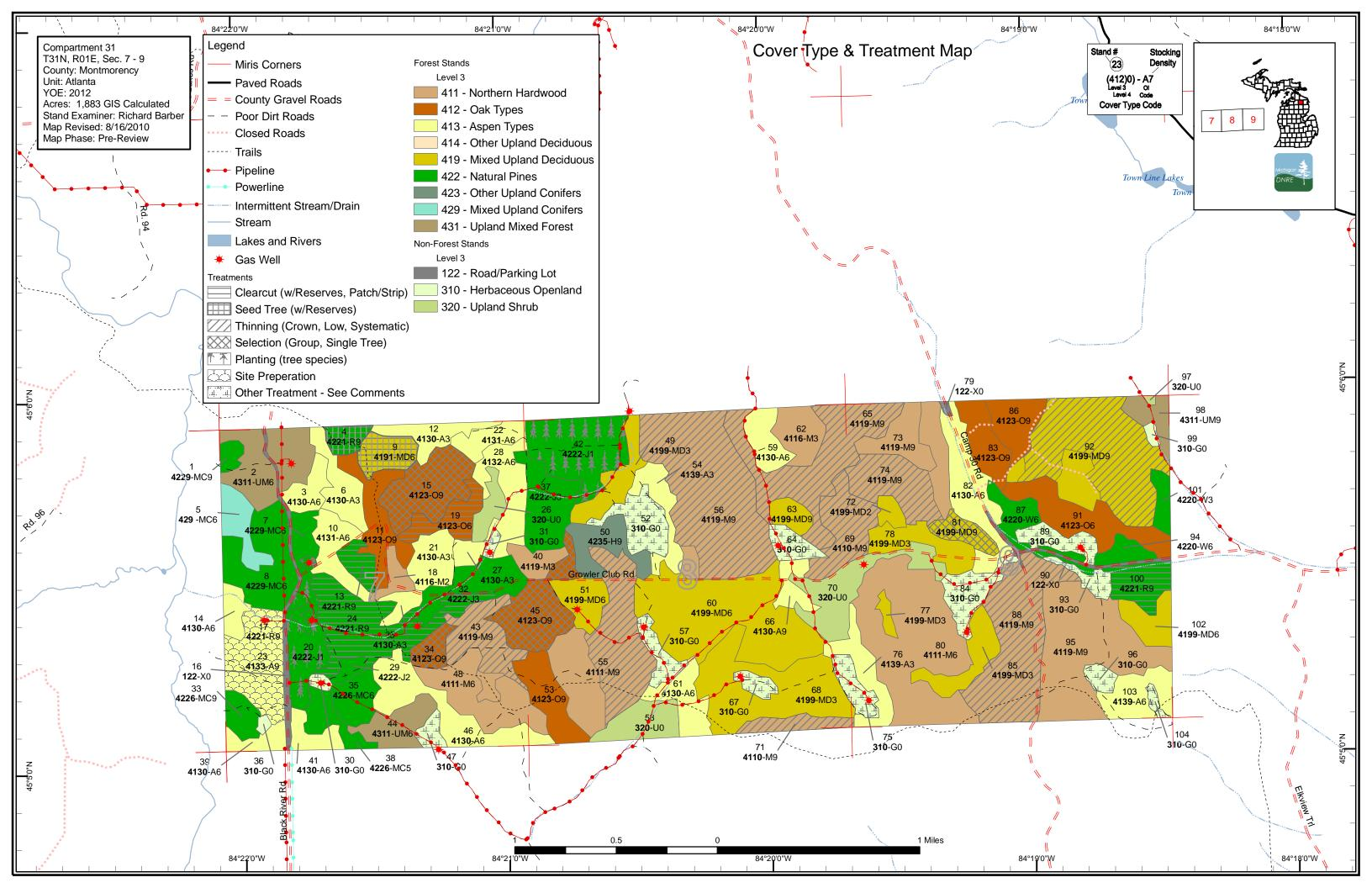
Fire Protection: Vienna VFD and DNRE. This is mostly an oak and hardwood compartment. The most common fire cause remains spontaneous fungal combustion.

Additional Compartment Information:

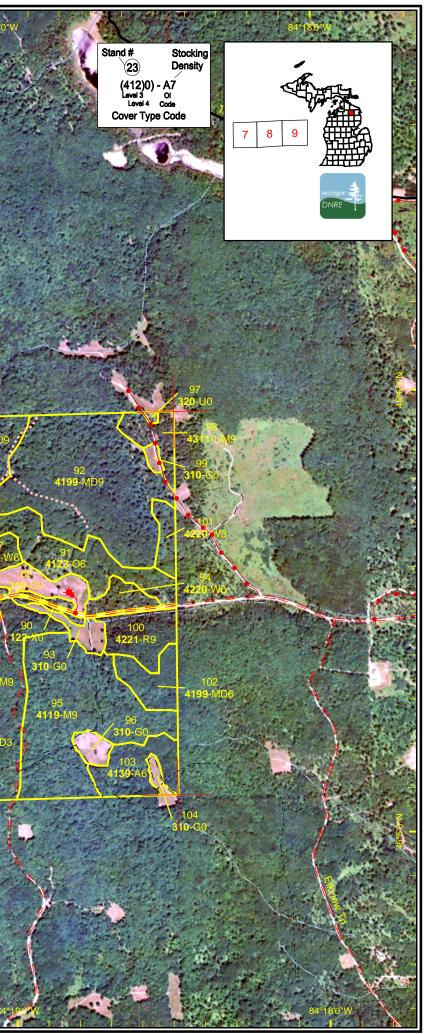
- > The following 5 reports from the Operations Inventory System (OIPC) are attached:
 - Cover Type by Age Class
 - Cover Type by Management Objective
 - ♦ Compartment Volume Summary
 - Proposed Treatments No Limiting Factors
 - Proposed Treatments With Limiting Factors

> The following information is displayed, where pertinent, on the attached compartment maps:

- Base feature information, stand numbers, cover types
- Proposed treatments
- Proposed road access system
- ♦ Suggested potential old growth



	Legend			84 20'0'W	84°19'0"W
Compartment 31		n-Forest Stands	Stan	d Boundary Map	
T31N, R01E, Sec. 7 - 9	 Paved Roads 	Level 3	Otant	a boardary map-	A CALL AND THE AND
County: Montmorency Unit: Atlanta	= County Gravel Roads	122 - Road/Parking Lot			
YOE: 2012	 Poor Dirt Roads 	310 - Herbaceous Openland			A CONTRACT OF
Acres: 1,883 GIS Calculated	Closed Roads	320 - Upland Shrub	Read Seconda		States and Aller
Stand Examiner: Richard Barber Map Revised: 8/16/2010	···· Trails		the second of the	and a part of the	provide and the second s
Map Phase: Pre-Review			and the second of	and the start	the second second
			The section		The fundamental and the set of the set
	Gas Well		and the states		a Alter set and
	Stand Boundaries			A State of the sta	a second a second
	Level 3		and the set .	A CONTRACTOR	A for an and the second
A Share to be for the second	411 - Northern Hardwood		- as the fire		
	412 - Oak Types		Contra la contra	and the second second	
and the state of the	413 - Aspen Types		12/20 22	. An aspent to	
	414 - Other Upland Deciduous		The state of the s		
And the And the	419 - Mixed Upland Deciduous 422 - Natural Pines		and an a start a s		
The states and a	422 - Natural Pines 423 - Other Upland Conifers		and the second second		
and a state of the second	429 - Mixed Upland Conifers				and the second
A Standard Contractor	431 - Upland Mixed Forest			Charles Street	
and the second se			and the second second		TON TO A STATE
		All and the second second		A CONTRACTOR OF	-122-X0
					65 86
				62 4	119-M9 4123-O9
	0221-R9	4191-49	49	4116-M3	
	4191-MD6		4199-MD3	4130-A6	4113-00 24123-09 24
			54 4139-A3		74
		15			
	4130-A6 4130-A3 41	422-02		72	413040



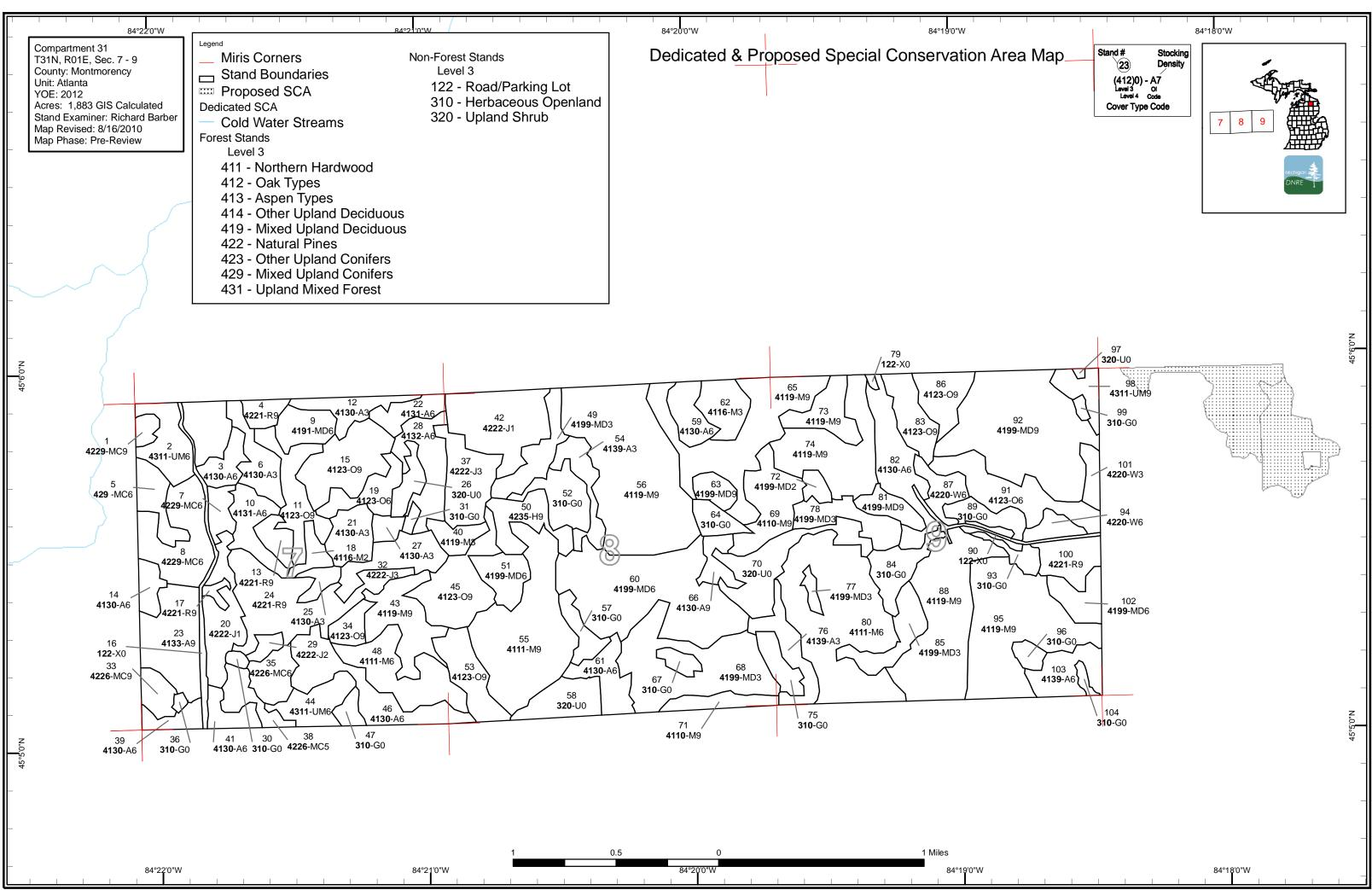




Table 1 – Total Acres by Cover Type and Age Class

Atlanta Mgt. Unit

Data updated before 2:00 PM

Compartment 031 Year of Entry 2012



Age Class																	
	Hor	A series	°z / Ţ	^{10,7} 0	10 ²		10 ⁻⁴⁹		89 89	10,10,00	40 40 40 5	63,05	⁶⁰¹ 001	er19	10°× 10°	A AS	100 100 100 100 100 100 100 100 100 100
Aspen	0	32	39	15	126	84	0	0	0	0	0	0	0	0	0	296	[
Hemlock	0	0	0	0	0	0	0	0	0	0	17	0	0	0	0	17	
Herbaceous Openland	92	0	0	0	0	0	0	0	0	0	0	0	0	0	0	92	
Jack Pine	0	22	0	23	59	0	0	0	0	0	0	0	0	0	0	104	
Mixed Upland Deciduous	0	0	24	15	65	0	15	0	0	0	195	0	0	0	0	314	
Natural Mixed Pines	0	0	0	0	30	0	31	12	0	0	0	0	0	0	0	72	
Northern Hardwood	0	0	6	0	38	14	0	0	0	0	521	0	0	0	0	579	
Oak	0	0	0	0	0	0	0	0	0	35	140	0	0	0	0	176	
Red Pine	0	0	0	0	0	0	0	0	61	7	6	0	0	0	0	75	
Upland Conifers	0	0	0	0	0	0	12	0	0	0	0	0	0	0	0	12	
Upland Mixed Forest	0	0	0	9	15	0	0	31	0	0	0	0	0	0	0	56	
Upland Shrub	52	0	0	0	0	0	0	0	0	0	0	0	0	0	0	52	
Urban	13	0	0	0	0	0	0	0	0	0	0	0	0	0	0	13	
White Pine	0	0	0	6	10	0	10	0	0	0	0	0	0	0	0	26	1
Total	157	53	68	69	342	99	68	43	61	43	879	0	0	0	0	1883	

Table 2 – Proposed Treatment Summaries

VRE	Atlanta Mgt. Unit Year of Entry 2012			Data updated before 2:00 PM						Compartment Total Compartment Acres:	
				Ac	res by T	reatment Ty	ре				
	Commercial Harv	vest - 531	Site Prep - 32		Tree P	anting - 58		Presci	ribed Burn - 0	Other - 0	
	Habitat Cut - 25		Opening Maintena	ince - 90	Tree S	eeding - 0		Pestic	ide - 0		
				C. C	-	be by Harves			Sec.		
		Mixed Up	land Deciduous	0 9	12	0 66	0	87			
		Northern	Hardwood	0 0	0	0 320	0	320			
		Oak		13 6	5 0	0 0	0	78			
		Red Pine		66 0	6	0 0	0	72			
			Total	79 73	3 18	0 386					

a n dTreatment NameAcres CoverTypeStage1 CoverTypeSize DensityStand AgeTreatment TypeTreatment MethodCover Type Objective454031004-STR6.342210 - Natural Red PineHigh Density Log90HarvestSeed Tree with ReservesNatural Red PinePrescription Specs: Country Pathway, using pathway as centerline.High valueLeave 10 BA white pine and all oak, if present.Paint in 2 chain wide buffet store present of tops to approx	oved landings
Red Pine Reserves Prescription_MMark red pine residual to average tree height spacing. Leave 10 BA white pine and all oak, if present. Paint in 2 chain wide buffered and the space of th	Proposal fer along High oved landings
	oved landings
to be done concurrently with harvesting. Post sale: scarify sale area to regenerate red pine, but may exclude areas of heavy white regeneration.	e pine
Other Comments:	
Next Continued scarification until full stocking of red pine is achieved.	
9 54031009-STR 12.1 4191 - Mixed High Density Pole 90 Harvest Seed Tree with Natural Pine, Mixed Upland Deciduous Reserves Deciduous with Conifer	Cmpt. Review Proposal
Prescription Protect existing white pine and red pine regeneration. Paint steep slopes out of sale. Specs: Mark red pine residual to average tree height spacing. Leave an average of 5-10 BA each in white pine and oak, if present. Paint buffer along High Country Pathway, using pathway as centerline.	in 2 chain wide
Other It is expected that aspen regeneration will not survive in this stand. Short term goal is to protect high density of white pine. Long te <u>Comments:</u> recruit red pine and oak beneath the white pine.	erm goal is to
Next Steps:	
13 54031013- CCR 7.3 42210 - Natural High Density Log 85 Harvest Clearcut with Reserves Planted Red Pine	Cmpt. Review Proposal
Prescription Paint out inoperable slopes. Tops are to be chipped. Use 2" spec. Specs:	
Other Comments:	
Next Burn if needed to control maple. Contour trench and plant red pine.	
15 54031015-STS 29.2 4123 - Red Oak High Density Log 90 Harvest Single Tree Selection Red Oak	Cmpt. Review Proposal
Prescription Single tree select to 85 BA residual, except that no more than 1/3 of the BA in any given area is to be removed. Create one regent specs: per 5 acres, diameter to equal height of dominant stems. Paint out of sale areas which are too steep. Place 2 chain painted buffer vernal ponds, as well as clumps of hemlock or cedar.	
Other Comments:	
Next Steps:	
19 54031019- 13.1 4123 - Red Oak High Density Pole 90 Harvest Clearcut with Oak, Pine CCR Reserves	Cmpt. Review Proposal
Prescription Retain all red pine and white pine. Paint out inoperably steep slopes. If stands fails to regenerate to at least a medium stocking, th Specs: of red and white pine to act as a long-term nurse crop.	nen palnt a mix
Other Comments:	
Next Steps:	

			A	tlanta Mgt. Unit			atments Pre		Compartment: 031	4
S t		Data	a updai	ted before 2:00 Pl	M wit	th No L	_imiting Fac	tor	Year of Entry 2012	DNRE
a n d		tment ame	Acres	Stage1 CoverType	Size Density	Stand Age	Treatment Type	Treatment Method	Cover Type Objective	Approval Status
24		81024- CR	44.2	42210 - Natural Red Pine	High Density Log	78	Harvest	Clearcut with Reserves	Natural White Pine, Mixed Deciduous	Cmpt. Review Proposal
Preso Spec:		Protect v as cente	vhite pine rline. Re	e regeneration during plant areas of insuffic	harvest. Do not cur ient regeneration w	t white pi vith red p	ine. Paint in 2 c ine.	chain wide buffer along Hi	igh Country Pathway, u	ising pathway
	<u>-</u> nents:									
<u>Next</u> Steps	<u>:</u>									
34	540310	034-STS	7.4	4123 - Red Oak	High Density Log	85	Harvest	Single Tree Selection	Red Oak	Cmpt. Review Proposal
Preso Spec	•	per 5 acr	es, diam		f dominant stems.			y given area is to be remo which are too steep. Plac		
<u>Other</u> Comr	nents:									
<u>Next</u> Steps	<u>:</u>									
43	54031	043-CT	22.4 I	4119 - Mixed Northern Hardwoods	High Density Log	90	Harvest	Crown Thinning	Mixed Northern Hardwoods	Cmpt. Review Proposal
Preso Speca				to 70-80 BA residual. ponds, as well as her			ich are too stee	pmostly in the southwes	st. Place 2 chain paint	ed buffer on
<u>Other</u> Comr	_ nents:									
<u>Next</u> Steps	<u>:</u>									
45	540310	045-STS	28.0	4123 - Red Oak	High Density Log	85	Harvest	Single Tree Selection	Red Oak	Cmpt. Review Proposal
Preso Spec:		per 5 acr	es, diam	to 85 BA residual, ex eter to equal height of well as clumps of hem	f dominant stems.	han 1/3 (Paint ou	of the BA in any t of sale areas v	given area is to be remo which are too steep. Plac	ved. Create one reger e 2 chain painted buffe	neration hole er on seeps and
<u>Other</u> Comr	nents:									
<u>Next</u> Steps	<u>:</u>									
55	54031	055-CT	41.4	4111 - S.Maple, Hard Mast Association	High Density Log	90	Harvest	Crown Thinning	S.Maple, Hard Mast Association	Cmpt. Review Proposal
Preso Spec:	•			to 70-80 BA residual. ponds, as well as her			ich are too stee	pmostly in the southwes	st. Place 2 chain paint	ed buffer on
<u>Other</u> Comr	_ nents:									
<u>Next</u> Steps	<u>.</u>									

			1	Atlanta Mgt. Unit	Table 3	Tre	atments Pre	scribed	Compartment: 031	4
S t		Data	a upda	ated before 2:00 Pl	M W	ith No L	imiting Fact	tor	Year of Entry 2012	DNRE
a n d		tment me	Acres	Stage1 CoverType	Size Density	Stand Age	Treatment Type	Treatment Method	Cover Type Objective	Approval Status
56	54031	056-CT	87.1	4119 - Mixed Northern Hardwoods	High Density Log	g 90	Harvest	Crown Thinning	Mixed Northern Hardwoods	Cmpt. Review Proposal
Preso Spec		0		et to 70-80 BA residual. I ponds, as well as her			ich are too steer	omostly in the southwes	t. Place 2 chain paint	ed buffer on
<u>Other</u> <u>Comr</u> <u>Next</u> <u>Steps</u>	<u>nents:</u>									
65	54031	065-CT	51.0	4119 - Mixed Northern Hardwoods	High Density Log	g 90	Harvest	Crown Thinning	Mixed Northern Hardwoods	Cmpt. Review Proposal
Preso Speca Other	<u>s:</u>			ct to 70-80 BA residual. Il ponds, as well as her			ich are too steer	omostly in the southwes	t. Place 2 chain paint	ed buffer on
	<u>ments:</u>									
69	54031	069-CT	24.3	4110 - Sugar Maple Association	High Density Log	g 90	Harvest	Crown Thinning	Sugar Maple Association	Cmpt. Review Proposal
Preso Spec				ct to 70-80 BA residual. Il ponds, as well as her			ich are too steer	omostly in the southwes	t. Place 2 chain paint	ed buffer on
<u>Other</u> Comr	nents:									
<u>Next</u> Steps	<u>s:</u>									
71	54031	071-CT	8.9	4110 - Sugar Maple Association	High Density Log	g 90	Harvest	Crown Thinning	Sugar Maple Association	Cmpt. Review Proposal
Preso Spec				t to 70-80 BA residual al ponds, as well as her			ich are too steep	omostly in the southwes	t. Place 2 chain paint	ed buffer on
Other Comr Next Steps	nents:	Use stan	dard tra	ail specs to protect HCI	Þ.					
74	54031	074-CT	25.1	4119 - Mixed Northern Hardwoods	High Density Log	g 90	Harvest	Crown Thinning	Mixed Northern Hardwoods	Cmpt. Review Proposal
Preso Spec:				et to 70-80 BA residual al ponds, as well as her			ich are too steep	omostly in the southwes	t. Place 2 chain paint	ed buffer on
<u>Other</u> Comr	nents:									
<u>Next</u> Steps	<u>s:</u>									
81	540310	081-STS	8.8	4199 - Other Mixed Upland Deciduous	High Density Log	g 90	Harvest	Single Tree Selection	Other Mixed Upland Deciduous	Cmpt. Review Proposal
Preso Spec:	<u>s:</u>	per 5 acr	es, diar		f dominant stems.			given area is to be remov hich are too steep. Place		
	nents:									
<u>Next</u> Steps	<u>s:</u>									

			A	tlanta Mgt. Unit	Table 3	Tre	atments Pres	cribed	Compartment: 031	4
S t		Data	a upda	ted before 2:00 Pl	л wi	th No L	imiting Facto	or	Year of Entry 2012	
a n d		tment ame	Acres	Stage1 CoverType	Size Density	Stand Age	Treatment Type	Treatment Method	Cover Type Objective	Approval Status
88	54031	088-CT	59.3	4119 - Mixed Northern Hardwoods	High Density Log	90	Harvest	Crown Thinning	Mixed Northern Hardwoods	Cmpt. Review Proposal
Presc Specs	•			t to 70-80 BA residual. I ponds, as well as her			ich are too steep	mostly in the southwe	est. Place 2 chain paint	ed buffer on
<u>Other</u> Comn <u>Next</u> Steps	nents:	Use stan	dard tra	il specs to protect HCF	р.					
92	54031	092-CT	66.1	4199 - Other Mixed Upland Deciduous	High Density Log	90	Harvest	Crown Thinning	Other Mixed Upland Deciduous	Cmpt. Review Proposal
Presc Specs		0		t to 70-80 BA residual. I ponds, as well as her			ich are too steep-	mostly in the southwe	est. Place 2 chain paint	ed buffer on
<u>Other</u> Comn	nents:									
<u>Next</u> Steps	<u>:</u>									
100		81100- CR	14.5	42210 - Natural Red Pine	High Density Log	77	Harvest	Clearcut with Reserves	Natural Mixed Pine	Cmpt. Review Proposal
Presc Specs Other	<u>s:</u>								d, plus 3-10 percent of re ck. Paint steep slopes c	
Comn <u>Next</u> Steps	nents:	Trench a	nd plant	t red pine.						
23		31023- arify	31.6	4133 - Aspen, Mixed Pine	High Density Log	4	Site Prep	Scarification	Natural Pine, Mixed Deciduous	Cmpt. Review Proposal
Presc Specs		Scarify i	nsufficie	ently regenerated areas	s to promote red ar	nd white p	pine regeneration			
<u>Other</u> Comn	-	Aspen re	generat	ion often browsed, whe	ere present. Some	e areas ha	ave 6-12" jack pin	ne in high numbers.		
<u>Next</u> <u>Steps</u>	-	If scarify	cation fa	ils, trench and plant re	d pine.					
20		31020- nt RP	21.5	42221 - Natural Jack Pine, Mixed Deciduous	Low Density Sapling	3	Tree Planting	Hand Plant	Planted Red Pine, Mixed Deciduous	Cmpt. Review Proposal
Presc Specs	•	Regener	ation su	rvey first. If insufficien	t regeneration is fo	ound, ther	n trench and plant	t red pine where need	ed to meet objective of f	ull stocking.
<u>Other</u> Comn		Currently	has five	e foot tall aspen, much	of it appearing de	ad.				
<u>Next</u> Steps	<u>:</u>									
42		31042- nt RP	36.6	42220 - Natural Jack Pine	Low Density Sapling	35	Tree Planting	Machine Plant	Planted Red Pine, Mixed Deciduous	Cmpt. Review Proposal
Presc Specs	•			t red pine and white pir ct any sufficiently stock			where natural reg	generation has failed.	Site prep may include re	emoval of bushy
<u>Other</u> Comn	-	Natural r	egenera	tion appears to have fa	ailed in this stand.					
<u>Next</u> Steps	:									

S t	Dat		lanta Mgt. Unit ed before 2:00 PM			atments Pres _imiting Facto		Compartment: 031 Year of Entry 2012	
a n d	Treatment Name	Acres	Stage1 CoverType	Size Density	Stand Age	Treatment Type	Treatment Method	Cover Type Objective	Approval Status
30	NF_54031030- NonFor	1.8	Non-Forested		0	Non-Forest Management	Other - Specify	Mixed Upland Herbaceous	Cmpt. Review Proposal
Pres Spec		as openir	ng through mowing and/c	or planting to	food and c	over crops for wil	dlife		
<u>Othe</u> <u>Com</u>	<u>r</u> Opening ments:	has been	planted to oats in the pa	ast					
<u>Next</u> Step		for cover t	ype and perform opening	g maintenanc	e on 5-10 y	ear rotation			
31	NF_54031031- NonFor	1.9	Non-Forested		0	Non-Forest Management	Other - Specify	Mixed Upland Herbaceous	Cmpt. Review Proposal
Pres Spec	•	as openir	ng through mowing and/c	or planting to	food and c	over crops for wil	dlife		
<u>Othe</u> <u>Com</u>	<u>r</u> ments:								
<u>Next</u> Step		for cover t	ype and perform opening	g maintenanc	e on 5-10 y	year rotation			
47	NF_54031047- NonFor	4.4	Non-Forested		0	Non-Forest Management	Other - Specify	Mixed Upland Herbaceous	Cmpt. Review Proposal
<u>Pres</u> Spec		as openir	ng through mowing and/c	or planting to	food and c	over crops for wil	dlife		
<u>Othe</u> Com	<u>r</u> North en ments:	d of large	field extending into comp	partment to s	outh. Heav	vy elk use			
<u>Next</u> Step		for cover t	ype and perform opening	naintenanc	e on 5-10 y	ear rotation			
52	NF_54031052- NonFor	16.2	Non-Forested		0	Non-Forest Management	Other - Specify	Mixed Upland Herbaceous	Cmpt. Review Proposal
<u>Pres</u> Spec		as openir	ng through mowing and/c	or planting to	food and c	over crops for wil	dlife		
Next	ments: Monitor	for cover t	ype and perform opening	g maintenanc	e on 5-10 y	ear rotation			
Step			Non-Forested		0	Neg Forest	Other Cresify	Mined Holes d	Creat Davian
57	NF_54031057- NonFor	8.3			0	Non-Forest Management	Other - Specify	Mixed Upland Herbaceous	Cmpt. Review Proposal
Pres Spec		as openir	ng through mowing and/c	or planting to	food and c	over crops for wil	dlife		
<u>Othe</u> Com	<u>r</u> ments:								
<u>Next</u> Step		for cover t	ype and perform opening	g maintenanc	e on 5-10 y	ear rotation			
64	NF_54031064- NonFor	7.7	Non-Forested		0	Non-Forest Management	Other - Specify	Mixed Upland Herbaceous	Cmpt. Review Proposal
Pres Spec		as openir	ng through mowing and/c	or planting to	food and c	over crops for wil	dlife		
<u>Othe</u> Com	<u>r</u> ments:								
<u>Next</u> Step		for cover t	ype and perform opening	maintenanc	e on 5-10 y	vear rotation			

S t	Dat		lanta Mgt. Unit ed before 2:00 PM			atments Pres _imiting Facto		Compartment: 031 Year of Entry 2012	
a n d	Treatment Name	Acres	Stage1 CoverType	Size Density	Stand Age	Treatment Type	Treatment Method	Cover Type Objective	Approval Status
67	NF_54031067- NonFor	4.7	Non-Forested		0	Non-Forest Management	Other - Specify	Mixed Upland Herbaceous	Cmpt. Review Proposal
<u>Pres</u> Spec		as openii	ng through mowing and/c	or planting to	food and c	over crops for wild	dlife		
<u>Othe</u> <u>Com</u>	<u>r</u> ments:								
<u>Next</u> <u>Step</u>		for cover t	ype and perform opening	g maintenanc	ce on 5-10 y	ear rotation			
75	NF_54031075- NonFor	8.7	Non-Forested		0	Non-Forest Management	Other - Specify	Mixed Upland Herbaceous	Cmpt. Review Proposal
<u>Pres</u> Spec		as openii	ng through mowing and/c	or planting to	food and c	over crops for wild	dlife		
<u>Othe</u> Com	r <u>ments:</u>								
<u>Next</u> Step		for cover t	ype and perform opening	g maintenand	ce on 5-10 y	ear rotation			
84	NF_54031084- NonFor	14.3	Non-Forested		0	Non-Forest Management	Other - Specify	Mixed Upland Herbaceous	Cmpt. Review Proposal
<u>Pres</u> Spec		as openii	ng through mowing and/c	or planting to	food and c	over crops for wild	dlife		
<u>Othe</u> Com	e <u>r</u> Horse ca ments:	amps in th	is opening seasonally						
<u>Next</u> Step		ior cover t	ype and perform opening	g maintenanc	ce on 5-10 y	ear rotation			
89	NF_54031089- NonFor	10.0	Non-Forested		0	Non-Forest Management	Other - Specify	Mixed Upland Herbaceous	Cmpt. Review Proposal
<u>Pres</u> Spec	•	as openii	ng through mowing and/c	or planting to	food and c	over crops for wild	dlife		
<u>Othe</u> <u>Com</u>	r <u>.</u> ments:								
<u>Next</u> <u>Step</u>		for cover t	ype and perform opening	g maintenand	ce on 5-10 y	ear rotation			
93	NF_54031093- NonFor	5.5	Non-Forested		0	Non-Forest Management	Other - Specify	Mixed Upland Herbaceous	Cmpt. Review Proposal
<u>Pres</u> Spec		as openii	ng through mowing and/c	or planting to	food and c	over crops for wild	dlife		
<u>Othe</u> Com	r <u>.</u> ments:								
<u>Next</u> Step		for cover t	ype and perform opening	g maintenand	ce on 5-10 y	ear rotation			
96	NF_54031096- NonFor	4.3	Non-Forested		0	Non-Forest Management	Other - Specify	Mixed Upland Herbaceous	Cmpt. Review Proposal
<u>Pres</u> Spec		as openii	ng through mowing and/c	or planting to	food and c	over crops for wild	dlife		
<u>Othe</u> <u>Com</u>	<u>r</u> ments:								
<u>Next</u> <u>Step</u>		for cover t	ype and perform opening	g maintenand	ce on 5-10 y	ear rotation			

S t	Data		lanta Mgt. Unit ed before 2:00 PM			atments Pres _imiting Facto	Compartment: 031 Year of Entry 2012	Michigan DNRE		
a n d	Treatment Name	Acres	Stage1 CoverType	Size Density	Stand Age	Treatment Type	Treatment Method	Cover Type Objective	Approval Status	
104	NF_54031104- NonFor	2.0	Non-Forested		0	Non-Forest Management	Other - Specify	Mixed Upland Herbaceous	Cmpt. Review Proposal	
<u>Pres</u> Spec		as openi	ng through mowing and/	or planting to	food and c	over crops for wild	llife			

<u>Other</u> Comments:

<u>Next</u> <u>Steps:</u> Monitor for cover type and perform opening maintenance on 5-10 year rotation

Total Treatment Acreage Proposed: 735.9

S t	Data		nta Mgt. Unit before 2:00 PM	Table 4		ents Prescrib ng Factor	Compartment: 031 Year of Entry 2012	Michigan DNRE	
a n d	Treatment Name	Acres	Stage1 CoverType	Size Density	Stand Age	Treatment Type	Treatment Method	Cover Type Objective	Approval Status
			#Error						
Presc Specs	ription <u>s:</u>								
<u>Other</u> <u>Comn</u>									
<u>Next</u> <u>Steps</u>	<u>:</u>								
	ng Factor and No ment Reason	<u>)</u>							
Ac	Total Treatmer reage Propose		0						

Out of YOE -- Treatments Prescribed with No Limiting Factor

Year of Entry: 2012



Data updated before 2:00 PM Prescribed with No Limiting Factor										
Treatmer Name	nt Acres	Stage1 CoverType	Size Density	Stand Age	Treatment Type	Treatment Method	Cover Type Objective	Approval Status		
022_St28C t	.Cu 25.0				Harvest	Clearcut with Reserves	Oak, Aspen	Cmpt. Review Proposal		
	Cut with stand only leave sca		4. Clear cut: Ir	n areas of h	neavy oak leave up	to 10-20BA of oak a	nd pine. In areas prec	lominantly apsen		
		gen is any mix of aspe ng steep slope along r			nite pine is present	. Leave both a mix r	ed and white oak. No	retention is needed		
<u>Next</u> <u>Steps:</u>	Regen survey	3-5 yrs after harvest.								
54030_Out OE-STR					Harvest	Seed Tree with Reserves	Natural Red Pine, Mixed Deciduous	Cmpt. Review Proposal		
Specs:	Country Pathw	ay, using pathway as	centerline. Allo	ow whole tr	ee skidding; require	e chipping of tops, wi	nt. Paint in 2 chain wic th movement of tops to exclude areas of heav	o approved landings		
<u>Other</u> Comments: <u>Next</u> Steps:	Continued sca	rification until full stoc	king of red pine	is achieve	d.					
54004_St Burn	8- 12.1			I	Prescribed Burn	Unspecified	Red Oak	Cmpt. Review Proposal		
Prescription Specs:	Burn with adja	cent stand in Compar	tment 24. Unde	erstory burr	to remove red ma	ple regeneration				
<u>Other</u> Comments:										
<u>Next</u> <u>Steps:</u>	follow up with	timber harvest next er	ntry.							
	reatment Proposed:	38.2								

S t	Atlanta	a Mgt. Unit			orested Sta	
a n d	Level 4 Cover Type	Size Density	Acres	Stand Age	BA Range	General Comments:
1	42290 - Natural Mixed Pine	High Density Log	3.8	60	81-110	
2	4311 - Pine, Aspen Mix	High Density Pole	31.3	60	51-80	
3	4130 - Aspen	High Density Pole	9.4	40	51-80	
4	42210 - Natural Red Pine	High Density Log	6.3	90	171-200	Red pine runs 8-15" DBH. An attractive, almost pure stand of natural red pine on the High Country Pathway. Apparently red pine monoculture isn't only for plantations.
5	429 - Mixed Upland Conifers	High Density Pole	12.1	58		
6	4130 - Aspen	High Density Sapling	14.8	40	1-50	New stand added.
7	42290 - Natural Mixed Pine	High Density Pole	7.2	39		
8	42290 - Natural Mixed Pine	High Density Pole	30.8	58		
9	4191 - Mixed Upland Deciduous with Conifer	High Density Pole	12.1	90	51-80	Some steep slopes. Lots of sub three-foot maplebrowsed.
10	4131 - Aspen, Oak	High Density Pole	15.1	40	1-50	New stand added.
11	4123 - Red Oak	High Density Log	21.0	90	81-110	some steep slopes. White pine saplings in dense, full-coverage patches. High end of poor quality oaknot a lot of good logs, but not failing apart either. High County Pathway runs up middle of stand.
12	4130 - Aspen	High Density Sapling	11.9	15		heavy browse at five feet
13	42210 - Natural Red Pine	High Density Log	7.3	85	81-110	
14	4130 - Aspen	High Density Pole	6.8	46	51-80	
15	4123 - Red Oak	High Density Log	29.2	90	141-170	Nice oak, often 2-4 clear eight foot logs.
17	42210 - Natural Red Pine	High Density Log	2.3	78	51-80	
18	4116 - Mixed N. Hardwood - Aspen	Medium Density	5.9	16		

S t	Atlanta	Atlanta Mgt. Unit			orested Sta	
a n d	Level 4 Cover Type	Size Density	Acres	Stand Age	BA Range	General Comments:
19	4123 - Red Oak	High Density Pole	13.1	90	81-110	New stand added. PQ
20	42221 - Natural Jack Pine, Mixed Deciduous	Low Density Sapling	21.5	3		five foot tall aspen, much of it appearing dead.
21	4130 - Aspen	High Density Sapling	13.8	16		Stand swapped from Non-Forested to Forested.
22	4131 - Aspen, Oak	High Density Pole	9.8	40	1-50	patch of nice oak in east end
23	4133 - Aspen, Mixed Pine	High Density Log	31.6	4	1-50	Aspen regeneration often browsed, where present. Some areas have 6-12" jack pine in high numbers.
24	42210 - Natural Red Pine	High Density Log	44.2	78	81-110	New stand added.
25	4130 - Aspen	High Density Sapling	5.2	35	1-50	scattered oak
27	4130 - Aspen	High Density Sapling	4.4	36	1-50	New stand added.
28	4132 - Aspen, Jack Pine	High Density Pole	21.3	35	1-50	
29	42220 - Natural Jack Pine	Medium Density	3.7	36		
32	42220 - Natural Jack Pine	High Density Sapling	18.8	35		
33	42260 - Natural Pine, Mixed Deciduous	High Density Log	8.0	60	81-110	
34	4123 - Red Oak	High Density Log	7.4	85	111-140	Also, hemlock.
35	42260 - Natural Pine, Mixed Deciduous	High Density Pole	11.9	36		
37	42220 - Natural Jack Pine	High Density Sapling	23.3	26		
38	42260 - Natural Pine, Mixed Deciduous	Medium Density Pole	10.4	36		
39	4130 - Aspen	High Density Pole	7.0	38	81-110	Just barely upland. Vernal ponds.
40	4119 - Mixed Northern Hardwoods	High Density Sapling	7.7	36		

S t	Atlanta	ı Mgt. Unit			orested Star ated before 2	- Summer -
a n d	Level 4 Cover Type	Size Density	Acres	Stand Age	BA Range	General Comments:
41	4130 - Aspen	High Density Pole	8.0	36	51-80	
42	42220 - Natural Jack Pine	Low Density Sapling	36.6	35		Barely 25%. Most aspen regen 5' tall and dead. Much 5' cherry brush.
43	4119 - Mixed Northern Hardwoods	High Density Log	25.7	90	81-110	AFO
44	4311 - Pine, Aspen Mix	High Density Pole	15.3	36	1-50	
45	4123 - Red Oak	High Density Log	28.0	85	111-140	High quality oak, poor quality ash.
46	4130 - Aspen	High Density Pole	30.9	36	1-50	
48	4111 - S.Maple, Hard Mast Association	High Density Pole	29.8	36	1-50	AFO.
49	4199 - Other Mixed Upland Deciduous	High Density Sapling	15.1	50	1-50	PQ, transitional stand. Cherry brush patch in center of stand.
50	42350 - Upland Hemlock	High Density Log	16.6	90	200+	Hemlock on top of hill, no vernal ponds. AFO.
51	4199 - Other Mixed Upland Deciduous	High Density Pole	12.8	36	1-50	
53	4123 - Red Oak	High Density Log	18.6	90	81-110	HQ site. Steep.
54	4139 - Aspen, Mixed Deciduous	High Density Sapling	12.9	15		Stand swapped from Non-Forested to Forested.
55	4111 - S.Maple, Hard Mast Association	High Density Log	64.7	90	111-140	Hemlock present throughout.
56	4119 - Mixed Northern Hardwoods	High Density Log	90.3	90	111-140	
59	4130 - Aspen	High Density Pole	11.8	45	1-50	
60	4199 - Other Mixed Upland Deciduous	High Density Pole	77.0	90	81-110	AFO.
61	4130 - Aspen	High Density Pole	14.7	36	1-50	
62	4116 - Mixed N. Hardwood - Aspen	High Density Sapling	14.1	45	1-50	

S t	Atlant	a Mgt. Unit			orested Star ated before 2	-
a n d	Level 4 Cover Type	Size Density	Acres	Stand Age	BA Range	General Comments:
63	4199 - Other Mixed Upland Deciduous	High Density Log	6.9	90	51-80	
65	4119 - Mixed Northern Hardwoods	High Density Log	51.0	90	141-170	
66	4130 - Aspen	High Density Log	7.7	38	51-80	
68	4199 - Other Mixed Upland Deciduous	High Density Sapling	52.1	36	1-50	AFO.
69	4110 - Sugar Maple Association	High Density Log	24.3	90	141-170	
71	4110 - Sugar Maple Association	High Density Log	8.9	90	111-140	AFO.
72	4199 - Other Mixed Upland Deciduous	Medium Density	4.3	16		open area in center of stand. Was hit harder and more recently by browsing than was stand 100.
73	4119 - Mixed Northern Hardwoods	High Density Log	15.0	90	51-80	
74	4119 - Mixed Northern Hardwoods	High Density Log	37.9	90	141-170	
76	4139 - Aspen, Mixed Deciduous	High Density Sapling	15.3	26	1-50	
77	4199 - Other Mixed Upland Deciduous	High Density Sapling	2.8	16		
78	4199 - Other Mixed Upland Deciduous	High Density Sapling	16.5	15		
80	4111 - S.Maple, Hard Mast Association	High Density Pole	78.4	90	81-110	AFO.
81	4199 - Other Mixed Upland Deciduous	High Density Log	8.8	90	111-140	
82	4130 - Aspen	High Density Pole	27.0	36	51-80	
83	4123 - Red Oak	High Density Log	15.5	90	81-110	All over the place on BA, Kotar and species mix.
85	4199 - Other Mixed Upland Deciduous	High Density Sapling	15.5	26		
86	4123 - Red Oak	High Density Log	14.8	90	51-80	Part of hardwood stand in which everything except oak was removed, for whatever reason. Will need decades to recover.

S t	Atlanta Mgt. Unit			5 – Forested Stands Data updated before 2:00 PM		· · · · · · · · · · · · · · · · · · ·
a n d	Level 4 Cover Type	Size Density	Acres	Stand Age	BA Range	General Comments:
87	42200 - Natural White Pine	High Density Pole	9.9	50	51-80	
88	4119 - Mixed Northern Hardwoods	High Density Log	59.3	90	111-140	AFO.
91	4123 - Red Oak	High Density Pole	28.3	90	81-110	steep. illegal ORV use.
92	4199 - Other Mixed Upland Deciduous	High Density Log	78.9	90	141-170	
94	42200 - Natural White Pine	High Density Pole	9.8	36		Needs to self prune.
95	4119 - Mixed Northern Hardwoods	High Density Log	65.4	90	81-110	
98	4311 - Pine, Aspen Mix	High Density Log	8.9	26		
100	42210 - Natural Red Pine	High Density Log	14.5	77	141-170	Pure hemlock on south edge of stand.
101	42200 - Natural White Pine	High Density Sapling	5.9	25		
102	4199 - Other Mixed Upland Deciduous	High Density Pole	11.4	90	81-110 H	ligher volume is on steep north end next to hemlock patches. Hold.
103	4139 - Aspen, Mixed Deciduous	High Density Pole	16.8	40	81-110	

Atlanta Mgt. Unit

6 – Nonforested Stands

Compartment: 031 Year of Entry: 2012



Data updated before 2:00 PM

Stand	Cover Type	Acres	Gen Cmts:
16	122 - Road/Parking Lot	8.2	
26	320 - Upland Shrub	7.6	
30	3102 - Grass	1.8	
31	3102 - Grass	1.9	
36	3102 - Grass	1.2	
47	3102 - Grass	4.4	
52	3102 - Grass	16.2	
57	3102 - Grass	8.3	
58	320 - Upland Shrub	15.9	
64	3102 - Grass	7.7	
67	3102 - Grass	4.7	
70	320 - Upland Shrub	27.9	
75	3102 - Grass	8.7	
79	122 - Road/Parking Lot	0.7	
84	3102 - Grass	14.3	
89	3102 - Grass	10.0	
90	122 - Road/Parking Lot	4.0	
93	3102 - Grass	5.5	

Atlanta Mgt. Unit

6 – Nonforested Stands

Compartment: 031 Year of Entry: 2012



Data updated before 2:00 PM

Stand	Cover Type	Acres	Gen Cmts:
96	3102 - Grass	4.3	
97	320 - Upland Shrub	0.6	
99	3102 - Grass	1.6	
104	3102 - Grass	2.0	



7 – PROPOSED SPECIAL CONSERVATION AREA* (SCA) DETAILS

* This is a partial list of SCAs for this compartment. Not included are those areas identified under other Department initiatives (Natural Rivers, Deer Wintering Areas, etc.). Those will be identified in separate, future map and report products.

Data updated before 2:00 PM

Stand	SCA Type	SCA Name	Acres	Comments



8 – DEDICATED CONSERVATION AREA DETAILS

* This is a list of Dedicated Biodiversity Areas for this compartment along with a 1/4 mile buffer surrounding the compartment. Refer to Dedicated Conservation Area Map for areas that the below listed Conservation Areas are located.

Conservation Area	Туре	Description	Data updated before 2:00 PM	ERA = Ecological Reference Area HCVA = High Conservation Value Area SCA = Special Conservation Area
SCA	Cold Water Stream	stocked trout popu year to year. Cold contributions of gr	ulations and those of other coldwater fish s water streams in Michigan typically provide	conditions that allow naturally-reproduced or species (e.g., slimy sculpin) to persist from e these conditions due to substantial eams are established by Director's action and