

Compartment Review Presentation

Newberry Forest Management Unit

Compartment 42009 Entry Year 2024 Acreage: 2,436

County Luce

Management Area: Two Hearted Headwaters

Stand Examiner: Lester Livermore

Legal Description:

T49N R12W Sections 33-35. T48N R12W. Sections 1-3 & 11-12.

Identified Planning Goals:

Maintain forest productivity, and forest health through natural processes.

Soil and topography:

Topography ranges greatly throughout the compartment. Much of this area is low, however, there are series of sharp ridges running throughout the compartment.

Ownership Patterns, Development, and Land Use in and Around the Compartment:

This compartment consists of continuous state ownership and adjoins Nature Conservancy lands to the west and south. Little to no development and land use within the compartment due to its remoteness.

Unique Natural Features:

MNFI lists communities of Dry-Mesic Northern Forests, hardwood-conifer swamp, rich conifer swamp, dry northern forest, poor fen and muskeg within this compartment.

Archeological, Historical, and Cultural Features:

There are no archeological features listed for this compartment.

Special Management Designations or Considerations:

Much of the compartment has been identified as a Special Conservation Area. This area consists of a number of different timber and lowland cover types. MNFI identifies several element occurrence polygons and points throughout this area. Part of the SCA contains a portion of the Two Hearted Natural Rivers Corridor. Some evidence of logging is evident, but it is developing back into its original condition. The SCA covers many unique plant and forested/non-forested communities all which, if left in their current condition, will enhance the diversity of the surrounding landscape. New inholdings within the compartment should be considered for SCA designations where adjacent SCAs exist on the landscape.

Watershed and Fisheries Considerations:

The North Branch Two Hearted River, West Branch Two Hearted River, and Beavertown Lakes are located in this compartment. Per the Natural River plan for the Two-Hearted River and tributaries, a no-cut buffer of 100 feet should be implemented where appropriate. No treatments are scheduled near either the rivers or lakes, so Fisheries has no concerns at this time.

Wildlife Habitat Considerations:

Compartment 9 is situated in north western Luce county, between the north and west branches of the Two-Hearted river which serve as excellent wildlife travel corridors and is in the Seney Sand Lake Plain ecological sub-subsection. The compartment is largely comprised of mature stands of lowland and mixed conifer stands and treed bogs and much of the compartment is in the Beavertown Lakes ERA. The compartment is in the Two Hearted Headwaters Management Area where black bear, blackburnian warbler, pileated woodpecker, and american marten are designated featured species. The entire compartment has been designated as Type I or Type II old growth and SCA and no treatments are planned at this time. In addition to featured species, wildlife species potentially using this compartment include white-tailed deer, black bear, coyote, bobcat, mink and otter.

Mineral Resource and Development Concerns and/or Restrictions

No known potential exists for commercial oil & gas production in this part of the state, and there is no known potential for metallic minerals in this area. No known active sand/gravel pits exist in the area. The compartment is dominated by wetlands, and potential for surface mining is limited. No current State mineral leasing activity exists in the area. The State does not own all the mineral rights within the compartment. Because the mineral estate is the dominant estate, the surface owner must provide the owner of the mineral rights reasonable access to the surface for mineral exploration and development.

Vehicle Access:

Only access vehicle access to the compartment is from the east side of the compartment using narrow ORV/snowmobile trail off the end of county road 418.

Survey Needs:

None.

Recreational Facilities and Opportunities:

Hiking, wildlife viewing and hunting. Beavertown Lakes are located within the compartment and would provide fishing opportunities.

Fire Protection:

Portions of this compartment are part of the Two Hearted Zone Dispatch Area. Wildfire response is covered by the Seney Field Office and assistance is provided by the Newberry MU. Large fire potential is moderate because of the lowland cover types with mixed ridges of dry pine time. Being remote and lack of good access suppression activities are going to be challenging with large wheeled suppression equipment. Long response times are the norm for this compartment because of the long travel times from the Field Offices.

Additional Compartment Information:

Compartment boundary was modified to include portions of state land in section 34 that are south of the North Branch of the Two-Hearted River.

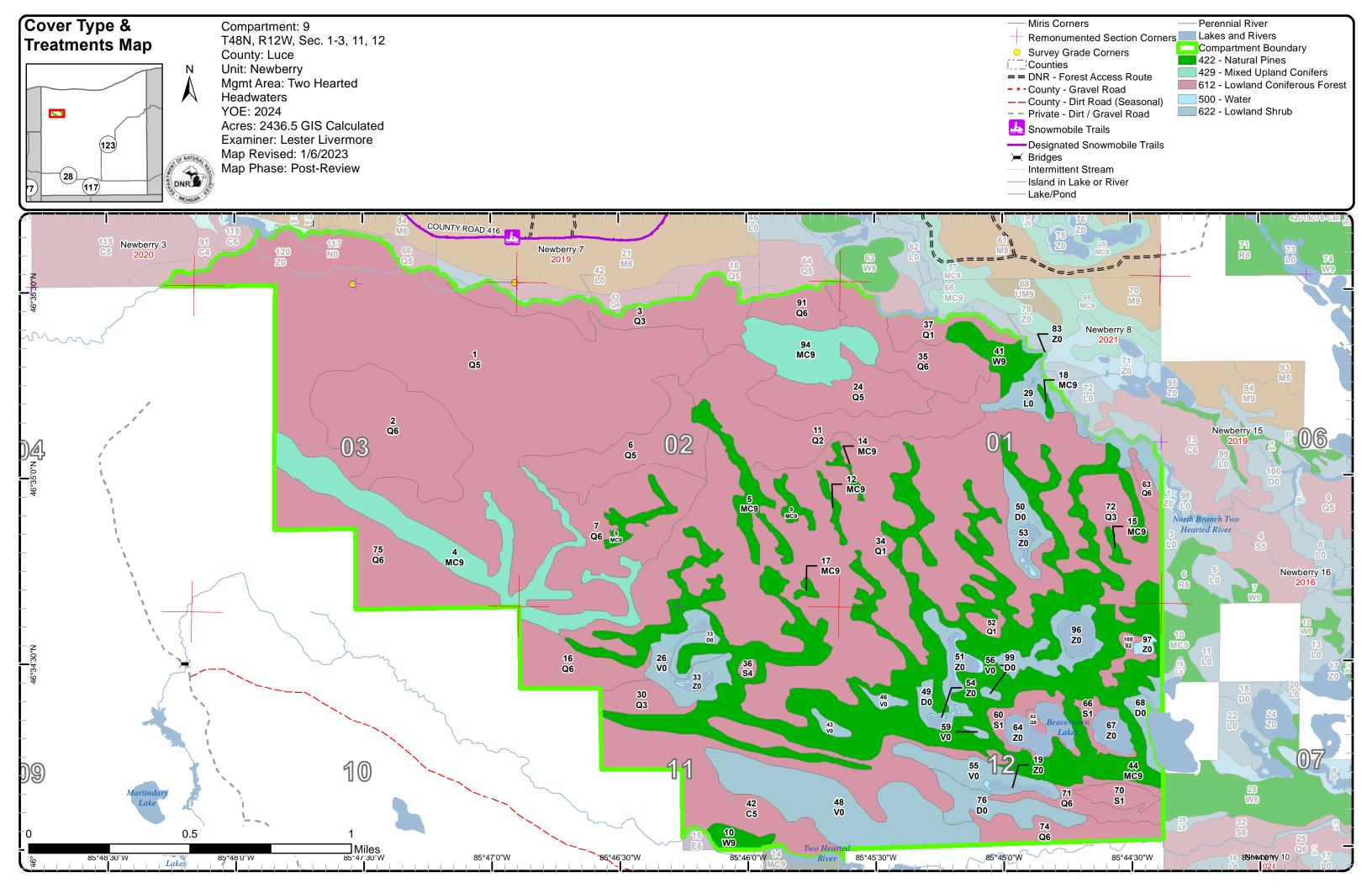
The following reports from the Inventory are attached:

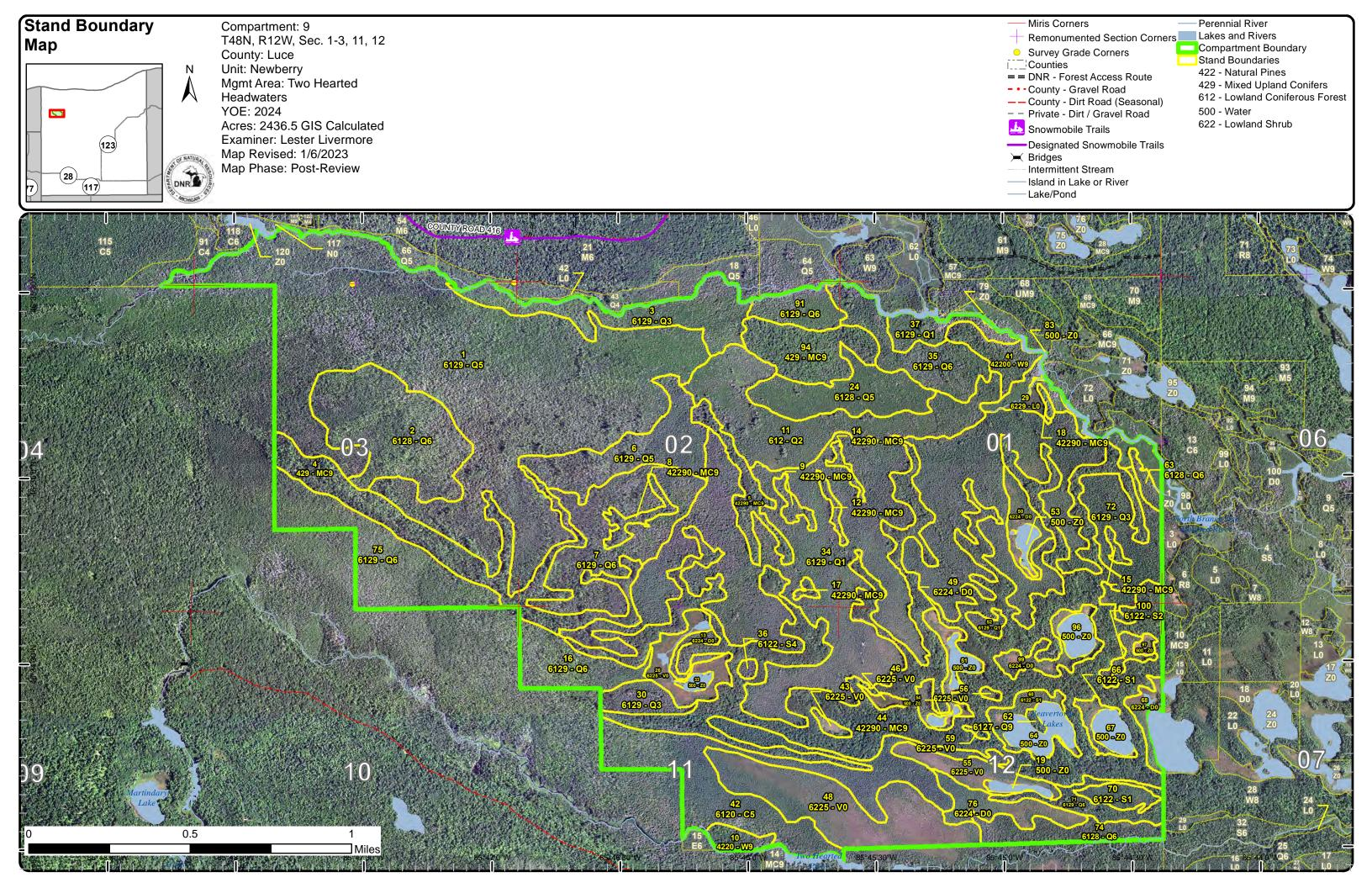
Total Acres by Cover Type and Age Class
Cover Type by Harvest Method
Proposed Treatments – No Limiting Factors
Proposed Treatments – With Limiting Factors
Stand Details (Forested and Nonforested)
Dedicated and Proposed Special Conservation Areas
Site Condition Details

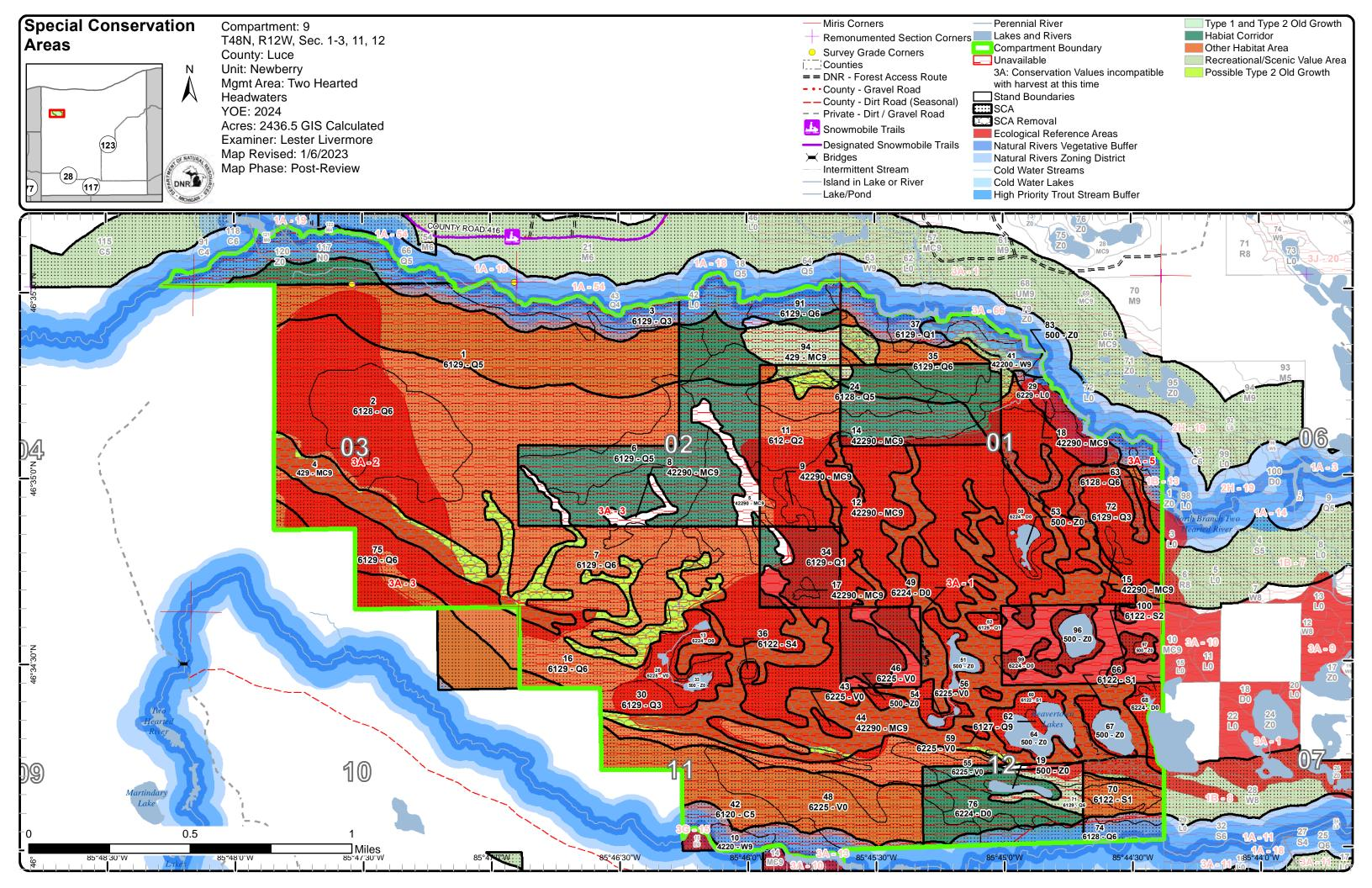
The following information is displayed, where pertinent, on the attached compartment maps:

Base feature information, stand boundaries, cover types, and numbers

Proposed treatments
Site condition boundaries
Details on the road access system







Newberry Mgt. Unit

Lester Livermore : Examiner

Compartment 9

Year of Entry 2024



Age Class

	Jac.	KOR C	3 /2	\$ \\ \x\\\\\\\\\\\\\\\\\\\\\\\\\\\\\\\\	\$ \\ \frac{\partial}{\partial} \]	3 / 62		3/8	8 /	R / &	*	\$ \sqrt{\text{g}}	Zaz Z	& /s	\$ \\ \ \ \ \ \ \ \ \ \ \ \ \ \ \ \ \ \			St Leg	A LOS	, , /
Bog	119	0	0	0	0	0	0	0	0	0	0	0	0	0	0	0	0	0	119	
Cedar	0	0	0	0	0	0	0	0	0	0	0	0	0	0	110	0	0	0	110	ĺ
Lowland Conifers	0	0	0	0	0	0	0	83	419	39	272	23	663	0	0	0	0	0	1499	ı
Lowland Shrub	21	0	0	0	0	0	0	0	0	0	0	0	0	0	0	0	0	0	21	ĺ
Lowland Spruce/Fir	0	0	0	0	0	0	0	0	8	5	20	0	0	0	0	0	0	0	33	ĺ
Natural Mixed Pines	0	0	0	0	0	0	0	0	0	0	0	44	0	354	0	0	0	0	398	ĺ
Treed Bog	73	0	0	0	0	0	0	0	0	0	0	0	0	0	0	0	0	0	73	ĺ
Upland Conifers	0	0	0	0	0	0	0	0	0	0	0	76	37	0	0	0	0	0	113	
Water	49	0	0	0	0	0	0	0	0	0	0	0	0	0	0	0	0	0	49	
White Pine	0	0	0	0	0	0	0	0	0	0	0	0	23	0	0	0	0	0	23	
Total	262	0	0	0	0	0	0	83	427	44	292	143	723	354	110	0	0	0	2438	ı



Report 2 – Treatment Summary

Newberry Mgt. Unit Year of Entry: 2024

Acres of Harvest

Compartment 9
Total Compartment Acres: 2,436

Commercial Harvest Harvests with Site Condition - 0
Next Step Harvest - 0
Habitat Cut - 0

S t			Mgt. Unit		Repor	rt 3	Treatments		Compartme Year of Ent		DNR DNR DNR
a n d	Treatment Name	Acres	Stand CoverType	Size Density	Stand Age	BA Range	Treatment Type	Treatment Method	Cover Type Objective	Age Structure	Habitat Cut

Total Treatment Acreage Proposed: 0

Newberry Mgt. Unit

Lester Livermore : Examiner

Availa	ability for	Managemer	nt					
Total	Acres	Acres Avail	Acres		Domina	nt Site	e Cond	litions
Acres	Available	With Condition	Not Available		1A	1B	3A	
119	0	0	119	Bog			119	
110	0	0	110	Cedar			110	
1498	8	0	1490	Lowland Conifers	4	13	1,473	
21	0	0	21	Lowland Shrub			21	
33	0	0	33	Lowland Spruce/Fir			33	
398	0	0	398	Natural Mixed Pines			398	
73	0	0	73	Treed Bog		0	73	
113	0	0	113	Upland Conifers			113	
49	1	0	48	Water			48	
23	0	0	23	White Pine			23	
2,436	10		2,427	Total Forested Acres	4	13	2,409	
	0%		100%	Relative Percent				

^{*}Due to limitations in the current Site Conditions Analysis tool, all nonforested acres are considered available. Future development will enable analysis of nonforested types.

Site No.	Dominant Site Cond Availability	Dominant Site Condition	Acres	Other Site Condition	Other Site Condition	Other Site Condition	Other Site Condition
1	Unavailable	3A: Conservation Values incompatible with harvest at this time	888	2B: Unknown if access through adjacent landowner(s) is possible	Unspecified	Unspecified	Unspecified
	Comments: ERA: Dry-mesic No	rthern Forest					
2	Unavailable	3A: Conservation Values incompatible with harvest at this time	243	2B: Unknown if access through adjacent landowner(s) is possible	2I: Survey needed	2E: Road needed	Unspecified
	Comments:						

Report 4 – Site Conditions

Newberry Mgt. Unit

Compartment: 9 Year of Entry: 2024 **Lester Livermore : Examiner**

3	Unavailable	3A: Conservation Values incompatible with harvest at this time	1,265	1A: Federal/State/Local Law	3B: Threatened, endangered, and special concern species	2G: Too wet (sensitive soils, does not include access issues)	2B: Unknown if access through adjacent landowner(s) is possible
	Comments: SCA, ERA, Natural	River Buffer (portion), Too We	t, Road	Needed, Unknown Access	s, etc.		
5	Unavailable	3A: Conservation Values incompatible with harvest at this time	14	2B: Unknown if access through adjacent landowner(s) is possible	2I: Survey needed	Unspecified	Unspecified
	Comments: ERA						

1/6/2023 10:51:25 AM - Page 2 of 2 SWARTZN3

Compartment: 009 Year of Entry: 2024



Report 5 – PROPOSED SPECIAL CONSERVATION AREA* (SCA) DETAILS

* This is a partial list of SCAs for this compartment. Not included are those areas identified under other Department initiatives (Natural Rivers, Deer Wintering Areas, etc.). Those will be identified in separate, future map and report products.

SCA Name	SCA Category	Detail Type	Recommendation	Acres
SCA 1	Type 1 or Type 2 Old Growth	Possible Type 2 Old Growth Area	SCA Removal	63
Comments				
Meets composition, d for additional details.	listurbance and size criteria for type 1 old	growth, however does not meet age a	nd structure criteria. See s	tand notes
SCA 2	Type 1 or Type 2 Old Growth	Possible Type 2 Old Growth Area	SCA Removal	334
Comments				
Meets composition, d for additional details.	listurbance and size criteria for type 1 old	growth, however does not meet age a	nd structure criteria. See s	tand notes
SCA 3	Habitat Area	Other Habitat Area	SCA	1530
Comments				
SCA 4	Habitat Area	Habitat Corridor	SCA Proposa	486
Comments				

Newberry Mgt. Unit

Compartment: 9
Year of Entry 2024



Report 6 - EXISTING SPECIAL CONSERVATION AREA DETAILS

* This is a list of SCA's for this compartment along with a 1/4 mile buffer surrounding the compartment. Refer to the Special Conservation Area Map for locations of the below listed Conservation Areas.

Conservati Area	on Type	Description	ERA = Ecological Reference Area HCVA = High Conservation Value Area SCA = Special Conservation Area
SCA	Cold Water Lake	A coldwater lake has temperature and dissolved oxygen conditions stocked trout populations and those of other coldwater fish spectronditions for coldwater fishes may occur in Michigan lakes if the groundwater inflows, or are located in colder (northern) areas of Director's action and designated as trout resources by Fisheries	ies to persist from year to year. Suitable ey are relatively deep, have substantial the state. Such lakes are established by
SCA	Cold Water Stream	A coldwater stream has temperature and dissolved oxygen conditions and those of other coldwater fish spectyear to year. Coldwater streams in Michigan typically provide the contributions of groundwater to their stream flows. Such streams designated as trout resources by Fisheries Order 210.	ies (e.g., slimy sculpin) to persist from ese conditions due to substantial
SCA	Type 1 and Type 2 Old Growth	Old-Growth forest (also termed primary forest, ancient forest, vir forest, or primeval forest) is an area of forest that has few or no exhibits unique ecological features related to age, composition are of natural origin. They may be dominated by late succession American beech), or may be a very old example of a stand domispecies (i.e. oak, or red pine).	signs of human disturbance and that and associated structure. Old growth forests all forest species (i.e. sugar maple and
SCA	Riparian Area	A transitional area between aquatic and terrestrial ecosystems in influences the aquatic ecosystem and vice-versa. Because of th streams and open water wetlands, riparian areas harbor a high communities are ecologically and socially significant in their effe as aesthetics, habitat, bank stability, timber production, and their	e unique conditions adjacent to lakes, diversity of plants and wildlife. Riparian ects on water quality and quantity, as well
HCVA	Natural Rivers	There are two Natural Rivers datasets which are derived from spapproved distance from the river centerlines. The Natural Rivers most Natural Rivers. The Vegetative Buffer ranges from 25 to 1	s Zoning District is a 400 foot buffer for
ERA	Ecological Reference Areas	Ecological Reference Areas (ERAs) are high quality examples of identified as Element Occurrences (EOs) by the Michigan Natural context of their natural community classification system. Element (Excellent) or B (Good) and a Global (G) or State (S) element (rathreatened (2), or rare (3) serve as an initial base of ERAs. They the State. The system is comprised of individual or associations managed for restoration and maintenance of natural ecological submit recommendations for lands as ERAs using the DNR Corrections.	al Features Inventory (MNFI) within the at Occurrences with viability ranks of A carity) ranking of endangered (1), and may be located upon any ownership in of natural community types that are processes and values. The public may



nd	Level 4 Co	over Type	S	ize Density	Acres	Stand Age	BA Range	Managed S	Site	General Comments		
(6129 - Mixed Coniferous Lowland Forest Po				us Lowland Forest Poletimber Medi		440.4	113	Unspecified	N/A		The stand is a mixture of spruce, cedar and tamarack. The eastern portion of the stand opens up and has a higher component of alder. Some large supercanopy white pine are scattered throughout. Looking a the 1939, 1953 and the 1998 aerial photos, there were a number of roads that go through the north west portion of this stand, which indicates that this lowland area was logged from this stand some time ago. This stand contains a MNFI designated Rich Conifer Swamp. In addition, the northern portion of the stand falls within the Two Hearted Natural Rivers Corridor.
2	6128 - Lowland (Deci	Coniferous iduous	, Mixed Po	oletimber Well	83.0	69	51-80	N/A		Mixed lowland stand that contains designated Rich Conifer Swamp.		
(Canopy Species	% Cover	Size Class	DBH Age	Sub-Ca	nopy Specie	es Density	Avg. Height	Size			
	Red Maple	38	Pole/Sapling	6 69	Ta	ag Alder	Low	Variable	Tall Shrub			
	Black Spruce	5	Pole	6	Na	innyberry	Low	< 5 feet	Tall Shrub			
	Tamarack	37	Pole/Sapling	5	Ва	alsam Fir	Low	< 5 feet	Sapling			
	White Pine	10	Log/XLog	15	Re	ed Maple	Medium	Variable	Sapling			
	Balsam Fir	10	Dala/Cardina	6			'		1			
3 (6129 - Mixed Conife		Pole/Sapling	Sapling Well	49.6	111	Unspecified	N/A		Mixed lowland; Low density forested with cedar, spruce and tamarack throughout; mixed lowland brush throughout. The stand is part of the Tw. Hearted Natural Rivers Corridor.		
3 (1		erous Lowl	and Forest S	Sapling Well	49.6 75.7	111	Unspecified 81-110	N/A		throughout; mixed lowland brush throughout. The stand is part of the Two Hearted Natural Rivers Corridor. This stand has evidence of a high intensity fire. There are many large		
, I	6129 - Mixed Conife	erous Lowl	and Forest S	Sapling Well	75.7		81-110		Size	throughout; mixed lowland brush throughout. The stand is part of the Two Hearted Natural Rivers Corridor. This stand has evidence of a high intensity fire. There are many large burnt stumps and standing snags present throughout the stand. Due to		
ļ (6129 - Mixed Conife 429 - Mixed U Canopy Species Red Pine	erous Lowl	and Forest S	Sapling Well	75.7 Sub-Ca	106	81-110	N/A	Size Sapling	throughout; mixed lowland brush throughout. The stand is part of the Two Hearted Natural Rivers Corridor. This stand has evidence of a high intensity fire. There are many large burnt stumps and standing snags present throughout the stand. Due to the absence of fire a community of mixed deciduous species has been able to develop, however they are starting to degrade. The dominate		
ļ (6129 - Mixed Conife 429 - Mixed L Canopy Species Red Pine Paper Birch	erous Lowl Jpland Cor % Cover	land Forest S nifers Sa Size Class	Sapling Well awtimber Well DBH Age 17 8	75.7 Sub-Ca	106 nopy Specie	81-110	N/A Avg. Height	Sapling Sapling	throughout; mixed lowland brush throughout. The stand is part of the Two Hearted Natural Rivers Corridor. This stand has evidence of a high intensity fire. There are many large burnt stumps and standing snags present throughout the stand. Due to the absence of fire a community of mixed deciduous species has been able to develop, however they are starting to degrade. The dominate cover type is still White pine. MNFI identifies an element community of		
ļ (6129 - Mixed Conife 429 - Mixed U Canopy Species Red Pine	Upland Cor Cover 20 5 17	land Forest S hifers Sa Size Class Log/XLog	Sapling Well awtimber Well DBH Age 17 8 12	75.7 Sub-Ca	106 Inopy Specie	81-110 es Density Medium Medium	N/A Avg. Height Variable	Sapling	throughout; mixed lowland brush throughout. The stand is part of the Two Hearted Natural Rivers Corridor. This stand has evidence of a high intensity fire. There are many large burnt stumps and standing snags present throughout the stand. Due to the absence of fire a community of mixed deciduous species has been able to develop, however they are starting to degrade. The dominate cover type is still White pine. MNFI identifies an element community of Dry-mesic Northern Forest that overlays the majority of this stand.		
I (6129 - Mixed Conife 429 - Mixed L Canopy Species Red Pine Paper Birch Bigtooth Aspen Black Spruce	Jpland Cor Cover 20 5 17 5	land Forest S hifers Sa Size Class Log/XLog Pole/Log Log/Pole Pole	Sapling Well awtimber Well DBH Age 17 8 12 7	75.7 Sub-Ca Re Ba Northern	106 Inopy Specie ed Maple alsam Fir	81-110 es Density Medium Medium	N/A Avg. Height Variable Variable	Sapling Sapling	throughout; mixed lowland brush throughout. The stand is part of the Two Hearted Natural Rivers Corridor. This stand has evidence of a high intensity fire. There are many large burnt stumps and standing snags present throughout the stand. Due to the absence of fire a community of mixed deciduous species has been able to develop, however they are starting to degrade. The dominate cover type is still White pine. MNFI identifies an element community of Dry-mesic Northern Forest that overlays the majority of this stand. Looking at the 1939 aerial photos a road can be seen on the north side of the pine ridge; this could lead one to believe that logging did take place in		
I (6129 - Mixed Conife 429 - Mixed L Canopy Species Red Pine Paper Birch Bigtooth Aspen	Jpland Cor Cover 20 5 17 5 5 5	and Forest S hifers Sa Size Class Log/XLog Pole/Log Log/Pole	Sapling Well awtimber Well DBH Age 17 8 12 7 6	75.7 Sub-Ca Re Ba Northern	106 Inopy Specie ed Maple alsam Fir n White Ceda	81-110 es Density Medium Medium Low	N/A Avg. Height Variable Variable Variable	Sapling Sapling Sapling	throughout; mixed lowland brush throughout. The stand is part of the Two Hearted Natural Rivers Corridor. This stand has evidence of a high intensity fire. There are many large burnt stumps and standing snags present throughout the stand. Due to the absence of fire a community of mixed deciduous species has been able to develop, however they are starting to degrade. The dominate cover type is still White pine. MNFI identifies an element community of Dry-mesic Northern Forest that overlays the majority of this stand. Looking at the 1939 aerial photos a road can be seen on the north side of		
I (6129 - Mixed Conife 429 - Mixed L Canopy Species Red Pine Paper Birch Bigtooth Aspen Black Spruce	Jpland Cor Cover 20 5 17 5	land Forest S Size Class Log/XLog Pole/Log Log/Pole Pole Pole/Sapling Log/Pole	Sapling Well awtimber Well DBH Age 17 8 12 7 6 10	75.7 Sub-Ca Re Ba Northern	106 Inopy Specie ed Maple alsam Fir n White Ceda	81-110 es Density Medium Medium Low	N/A Avg. Height Variable Variable Variable	Sapling Sapling Sapling	throughout; mixed lowland brush throughout. The stand is part of the Two Hearted Natural Rivers Corridor. This stand has evidence of a high intensity fire. There are many large burnt stumps and standing snags present throughout the stand. Due to the absence of fire a community of mixed deciduous species has been able to develop, however they are starting to degrade. The dominate cover type is still White pine. MNFI identifies an element community of Dry-mesic Northern Forest that overlays the majority of this stand. Looking at the 1939 aerial photos a road can be seen on the north side of the pine ridge; this could lead one to believe that logging did take place in		
I (6129 - Mixed Conife 429 - Mixed L Canopy Species Red Pine Paper Birch Bigtooth Aspen Black Spruce thern White Cedar	Jpland Cor Cover 20 5 17 5 5 5	land Forest S Size Class Log/XLog Pole/Log Log/Pole Pole Pole/Sapling Log/Pole XLog/Log	Sapling Well Bawtimber Well DBH Age 17 8 12 7 6 10 18	75.7 Sub-Ca Re Ba Northern	106 Inopy Specie ed Maple alsam Fir n White Ceda	81-110 es Density Medium Medium Low	N/A Avg. Height Variable Variable Variable	Sapling Sapling Sapling	throughout; mixed lowland brush throughout. The stand is part of the Two Hearted Natural Rivers Corridor. This stand has evidence of a high intensity fire. There are many large burnt stumps and standing snags present throughout the stand. Due to the absence of fire a community of mixed deciduous species has been able to develop, however they are starting to degrade. The dominate cover type is still White pine. MNFI identifies an element community of Dry-mesic Northern Forest that overlays the majority of this stand. Looking at the 1939 aerial photos a road can be seen on the north side of the pine ridge; this could lead one to believe that logging did take place in		
I (6129 - Mixed Conife 429 - Mixed L Canopy Species Red Pine Paper Birch Bigtooth Aspen Black Spruce thern White Cedar Red Maple	Jpland Cor Cover 20 5 17 5 5 8	land Forest S Size Class Log/XLog Pole/Log Log/Pole Pole Pole/Sapling Log/Pole	Sapling Well Bawtimber Well DBH Age 17 8 12 7 6 10 18 6	75.7 Sub-Ca Re Ba Northern	106 Inopy Specie ed Maple alsam Fir n White Ceda	81-110 es Density Medium Medium Low	N/A Avg. Height Variable Variable Variable	Sapling Sapling Sapling	throughout; mixed lowland brush throughout. The stand is part of the Two Hearted Natural Rivers Corridor. This stand has evidence of a high intensity fire. There are many large burnt stumps and standing snags present throughout the stand. Due to the absence of fire a community of mixed deciduous species has been able to develop, however they are starting to degrade. The dominate cover type is still White pine. MNFI identifies an element community of Dry-mesic Northern Forest that overlays the majority of this stand. Looking at the 1939 aerial photos a road can be seen on the north side of the pine ridge; this could lead one to believe that logging did take place in		
I (6129 - Mixed Conife 429 - Mixed L Canopy Species Red Pine Paper Birch Bigtooth Aspen Black Spruce thern White Cedar Red Maple Hemlock	Jpland Cor **Cover* 20 5 17 5 8 10	land Forest S Size Class Log/XLog Pole/Log Log/Pole Pole Pole/Sapling Log/Pole XLog/Log	Sapling Well Bawtimber Well DBH Age 17 8 12 7 6 10 18	75.7 Sub-Ca Re Ba Northern	106 Inopy Specie ed Maple alsam Fir n White Ceda	81-110 es Density Medium Medium Low	N/A Avg. Height Variable Variable Variable	Sapling Sapling Sapling	throughout; mixed lowland brush throughout. The stand is part of the Tw. Hearted Natural Rivers Corridor. This stand has evidence of a high intensity fire. There are many large burnt stumps and standing snags present throughout the stand. Due to the absence of fire a community of mixed deciduous species has been able to develop, however they are starting to degrade. The dominate cover type is still White pine. MNFI identifies an element community of Dry-mesic Northern Forest that overlays the majority of this stand. Looking at the 1939 aerial photos a road can be seen on the north side of the pine ridge; this could lead one to believe that logging did take place in the stand.		
I (6129 - Mixed Conife 429 - Mixed L Canopy Species Red Pine Paper Birch Bigtooth Aspen Black Spruce thern White Cedar Red Maple Hemlock Balsam Fir	Jpland Cor **Cover* 20 5 17 5 8 10 5 25	land Forest S Size Class Log/XLog Pole/Log Log/Pole Pole Pole/Sapling Log/Pole XLog/Log Pole/Sapling Log/XLog Pole/Sapling Log/XLog	Sapling Well Bawtimber Well DBH Age 17 8 12 7 6 10 18 6	75.7 Sub-Ca Re Ba Northern	106 Inopy Specie ed Maple alsam Fir n White Ceda	81-110 es Density Medium Medium Low	N/A Avg. Height Variable Variable Variable	Sapling Sapling Sapling	throughout; mixed lowland brush throughout. The stand is part of the Tw Hearted Natural Rivers Corridor. This stand has evidence of a high intensity fire. There are many large burnt stumps and standing snags present throughout the stand. Due to the absence of fire a community of mixed deciduous species has been able to develop, however they are starting to degrade. The dominate cover type is still White pine. MNFI identifies an element community of Dry-mesic Northern Forest that overlays the majority of this stand. Looking at the 1939 aerial photos a road can be seen on the north side of the pine ridge; this could lead one to believe that logging did take place in		



Stand	Level 4 Co	over Type		Size De	nsity	Acres	Stand Age	BA Range	Managed 9	Site	General Comments
7	6129 - Mixed Conife	erous Lowla	and Forest	Poletimb	er Well	73.5	97	51-80	N/A		The stand is a mixture of spruce, cedar and tamarack. Inclusions include
	Canopy Species	% Cover	Size Class	DBH	Age	Sub-Ca	nopy Species	Density	Avg. Height	Size	higher component of spruce than the surrounding areas. Some large super canopy white pine are scattered throughout. MNFI identifies an
	Black Spruce	30	Pole	7		Re	ed Maple	Low	Variable	Sapling	element community of Rich Conifer Swamp which overlays part of this
No	rthern White Cedar	30	Pole	7	97	Bla	ck Spruce	Low	< 5 feet	Sapling	stand. The stand is part of the Two Hearted Natural Rivers Corridor.
	Tamarack	30	Pole	7		T	ag Alder	Low	Variable	Tall Shrub	
	White Pine	10	Pole/Log	9		Norther	n White Cedar	Low	Variable	Sapling	
8	42290 - Natu	ral Mixed F	Pine	Sawtimb	er Well	7.9	101	81-110	N/A		Isolated pine ridge. Frequent sign of fire is evident throughout similarly established stands within the compartment.
9	42290 - Natu	ral Mixed F	Pine	Sawtimb	er Well	5.0	101	81-110	N/A		Isolated pine ridge. Frequent sign of fire is evident throughout similarly established stands within the compartment.
10	4220 - Natur	al White P	ine	Sawtimb	er Well	7.5	116	111-140	N/A		Stand is adjacent to the West branch of the Two Hearted River. White pine dominated canopy. The stand is part of the Two Hearted Natural Rivers Corridor.
11	612 - Lowland 0	Coniferous	Forest	Sapling N	/ledium	84.6	110	1-50	N/A		Stand composition appears to be tamarack, spruce and some cedar respectively, with mixed lowland brush throughout; Based on aerial photo interpretation and surrounding field data.
12	42290 - Natu	ral Mixed F	Pine	Sawtimb	er Well	3.3	101	81-110	N/A		Isolated pine ridge. Frequent sign of fire is evident throughout similarly established stands within the compartment.
13	6224 - T	reed Bog		Nonsto	cked	5.3	ı	Unspecified	No		
14	42290 - Natu	ral Mixed F	Pine	Sawtimb	er Well	2.7	101	81-110	N/A		Isolated pine ridge. Frequent sign of fire is evident throughout similarly established stands within the compartment.
15	42290 - Natu	ral Mixed F	Pine	Sawtimb	er Well	2.3	101	81-110	N/A		Isolated pine ridge. Frequent sign of fire is evident throughout similarly established stands within the compartment.
16	6129 - Mixed Conife	erous Lowla	and Forest	Poletimb	er Well	31.4	97 l	Unspecified	N/A		The stand is a mixture of spruce, cedar and tamarack. Some large super canopy white pine are scattered throughout. MNFI identifies an element community of Rich Conifer Swamp which overlays part of this stand. The stand is part of the Two Hearted Natural River corridor.
17	42290 - Natu	ral Mixed F	Pine	Sawtimb	er Well	1.9	101	81-110	N/A		Isolated pine ridge. Frequent sign of fire is evident throughout similarly established stands within the compartment.
18	42290 - Natu	ral Mixed F	Pine	Sawtimb	er Well	1.4	101	81-110	N/A		Isolated pine ridge. Frequent sign of fire is evident throughout similarly established stands within the compartment.
19	500 -	Water		Nonsto	cked	2.4	ţ	Unspecified	No		



Stand	d Level 4 Cover Type			Size D	ensity	Acres	Stand Age	BA Range	Managed \$	Site	General Comments
24	Deciduous	, Mixed P	oletimb	er Medium	41.6	96	Unspecified	N/A		Mixed lowland; Low density forested with cedar, spruce, wp and tamarack throughout; mixed lowland brush throughout.	
26	6225 - B	Bog		Nons	tocked	20.1		Unspecified	No		
						Sub-Ca	nopy Specie	es Density	Avg. Height	Size	
							Alder	Low		Tall Shrub	
						Northern	White Ceda	ar Low		Pole	
						Le	atherleaf	Medium		Tall Shrub	
						W	nite Pine	Low		Pole	
						Ta	amarack	Low		Pole	
29	6229 - Mixed low	vland sl	hrub	Nons	tocked	20.8	0	Unspecified	No		Mixed lowland; mostly tag alder brush in the floodplain of the river.
30	6129 - Mixed Coniferou	ıs Lowl	and Forest	Saplii	ng Well	13.5	96	Unspecified	N/A		
33	500 - Wa	ater		Nons	tocked	2.6		Unspecified	No		
U T	6129 - Mixed Coniferou				ng Poor	399.9	73	1-50	N/A		Spruce component picks up in the middle portion of the stand. Some parts of the stand are very sparsely vegetated.
	., .		Size Class		H Age						
NON	thern White Cedar Tamarack	33	Sapling/Pol								
	White Pine	10	Pole/Sapling								
	Black Spruce	33	Sapling/Pol	_							
35	6129 - Mixed Coniferou	ıs Lowl	and Forest	Poletim	ber Well	38.5	111	Unspecified	N/A		The stand is a mixture of spruce, cedar and tamarack. Some large supercanopy white pine are scattered throughout. The northern portion of the stand falls within the Two Hearted Natural Rivers Corridor.
36	6122 - Black	Spruce	Э	Poletim	ber Poor	1.9	73	1-50	N/A		
	Canopy Species %	Cover	Size Class	DE	H Age	Sub-Ca	nopy Specie	es Density	Avg. Height	Size	
	Black Spruce	85	Pole	6			ag Alder	Low	5 - 10 feet	Tall Shrub	
	Tamarack	10	Sapling	4			nnyberry	Low	< 5 feet	Tall Shrub	
	White Pine	5	Pole/Sapling	g 5		Blad	ck Spruce	Medium	Variable	Sapling	
37	6129 - Mixed Coniferou	us Lowl	and Forest	Saplir	ng Poor	14.7	76	1-50	N/A		Very open, sparse lowland conifer forest. Flooded black spruce in the eastern portion.



Stand	Level 4 Co	over Type		Size De	ensity	Acres	Stand Age B	A Range	Managed \$	Site	General Comments			
41	42200 - Natu	ural White F	Pine S	awtimb	er Well	15.7	114	81-110	N/A		This stand has evidence of a high intensity fire. There are many large			
	Canopy Species	% Cover	Size Class	DBH	l Age	Sub-Ca	nopy Species	Density	Avg. Height	Size	burnt stumps and standing snags present throughout the stand. The stand is part of the Two Hearted Natural Rivers Corridor. Canopy data			
	Red Maple	5	Pole	6		Ва	ılsam Fir	Low	Variable	Sapling	from 2012.			
	Paper Birch	5	Pole	6		W	hite Pine	Low	Variable	Sapling				
No	rthern White Cedar	5	Pole/Log	9		Blac	ck Spruce	Low	Variable	Sapling				
	Red Pine	20	Log/XLog	16		Re	ed Maple	Low	Variable	Sapling				
	White Pine	65	Log/XLog	18	114									
42	6120 - Lov	wland Ceda	ar Pol	letimbe	r Medium	n 109.7	131	81-110	N/A		White pine component picks up as you get closer to the river. Stand data			
	Canopy Species	% Cover	Size Class	DBH	l Age	Sub-Ca	nopy Species	Density	Avg. Height	Size	carried over from 2012. The stand is part of the Two Hearted Natural Rivers Corridor.			
	Hemlock	5	Pole	8		Ta	ag Alder	Low	5 - 10 feet	Tall Shrub				
	Black Spruce	5	Pole/Sapling	7		Na	nnyberry	Low	< 5 feet	Tall Shrub				
	Tamarack	5	Pole/Sapling	7		W	hite Pine	Low	Variable	Sapling				
No	rthern White Cedar	55	Pole/Sap/Log		131	Ва	ılsam Fir	Low	Variable	Sapling				
	White Pine	30	Log/XLog/Pole	13		Northern	n White Cedar	Low	Variable	Sapling				
43	6225	5 - Bog		Nonst	ocked	2.8	U	Inspecified	No					
						Sub-Ca	nopy Species	Density	Avg. Height	Size				
							Alder	Low		Tall Shrub				
						W	hite Pine	Trace		Sapling				
						Le	atherleaf	Low		Tall Shrub				
44	42290 - Natu	ural Mixed F	Pine S	awtimb	er Well	354.4	121	51-80	N/A		This stand has evidence of a high intensity fire. There are many large			
	Canopy Species	% Cover	Size Class	DBH	l Age	Sub-Ca	nopy Species	Density	Avg. Height	Size	burnt stumps and standing snags present throughout the stand. Stand dominated by red and white pine with a younger age class of birch, aspen			
	Red Pine	40	Log/XLog	16	121	Ва	ılsam Fir	Medium	Variable	Sapling	and red maple poles. MNFI identifies an element community of Dry-mesic			
	White Pine	40	Log/XLog	16	121	W	hite Pine	Low	Variable	Sapling	Northern Forest that overlays the majority of this stand. Based on			
	Bigtooth Aspen	8	Pole/Log	10		Blad	ck Spruce	Medium	Variable	Sapling	structure criteria of 22"+ canopy trees this site is not yet Type II Old Growth. Portions of the stand acquired during TNC land swap in 2019.			
	Paper Birch	8	Pole/Log	8							To remain the stand doquined daming the land emap in 2010.			
	Red Maple	4	Pole/Sapling	6										
46	6225	5 - Bog		Nonst	ocked	2.7	U	Inspecified	No					
						Sub-Ca	nopy Species	Density	Avg. Height	Size				
						W	hite Pine	Trace		Pole				
							Alder	Medium		Tall Shrub				
						Blad	ck Spruce	Trace		Pole				



Stand	Level 4 Cover Type	Size Density	Acres Stand Ag	e BA Range	Managed S	Site	General Comments
48	6225 - Bog	Nonstocked	73.3	Unspecified	No		
			Sub-Canopy Spec	ies Density	Avg. Height	Size	
			White Pine	Trace		Pole	
			Alder	Medium		Tall Shrub	
			Tamarack	Trace		Sapling	
			Northern White Ce	dar Trace		Sapling	
			Leatherleaf	Medium		Tall Shrub	
			Black Spruce	Trace		Sapling	
49	6224 - Treed Bog	Nonstocked	12.5 0	Unspecified	No		Mixed lowland; Low density forested with cedar, spruce, white pine and tamarack throughout; mixed lowland brush throughout.
50	6224 - Treed Bog	Nonstocked	12.5 0	Unspecified	No		Mixed lowland; Low density forested with cedar, spruce, white pine and tamarack throughout; mixed lowland brush and grasses throughout.
51	500 - Water	Nonstocked	4.8	Unspecified	No		
52	6129 - Mixed Coniferous Lowland	d Forest Sapling Poor	4.0 73	1-50	N/A		Mixed lowland; Low density forested with cedar, spruce, white pine and
	Canopy Species % Cover S	Size Class DBH Age	Sub-Canopy Spec	ies Density	Avg. Height	Size	tamarack throughout; mixed lowland brush throughout. Trees have very small diameters.
	White Pine 25 P	Pole/Sap/Log 8	Tag Alder	Medium	5 - 10 feet	Tall Shrub	
No	rthern White Cedar 10 S	Sapling/Pole 4	Nannyberry	Low	< 5 feet	Tall Shrub	
	Tamarack 35 S	Sapling/Pole 4 73	Leatherleaf	Low	< 5 feet	Tall Shrub	
	Black Spruce 30 S	Sapling/Pole 4	Black Spruce	Low	Variable	Sapling	
53	500 - Water	Nonstocked	3.7	Unspecified	No		
54	500 - Water	Nonstocked	1.6	Unspecified	No		
			Sub-Canopy Spec	ies Density	Avg. Height	Size	
			Tamarack	Trace		Sapling	
			Leatherleaf	Trace		Tall Shrub	
			Alder	Trace		Tall Shrub	
			Black Spruce	Trace		Sapling	
55	6225 - Bog	Nonstocked	18.2	Unspecified	No		
			Sub-Canopy Spec	ies Density	Avg. Height	Size	
			Leatherleaf	Medium		Tall Shrub	
			Black Spruce	Low		Sapling	
			Nannyberry	Low		Tall Shrub	
			Alder	Medium		Tall Shrub	
			Tamarack	Low		Sapling	



Stand	Level 4 Cover Type			Size Density		Acres	Stand Age B	A Range	Managed S	Site	General Comments
56	6225 - Bog			Nonstocked		1.2 Uns		nspecified	No		
						Sub-Ca	nopy Species	Density	Avg. Height	Size	
						Blad	ck Spruce	Trace		Sapling	
		Leatherleaf		Low		Tall Shrub					
							Alder	Low		Tall Shrub	
	White Pine				Trace		Sapling				
59	6225 - Bog N				Nonstocked		U	nspecified	specified No		
						Sub-Ca	nopy Species	Density	Avg. Height	Size	
						Na	nnyberry	Trace		Tall Shrub	
							Alder	Low		Tall Shrub	
						Le	atherleaf	Low		Tall Shrub	
						WI	nite Pine	Trace		Sapling	
						Black Spruce Trace Sapling					
60	6122 - Black Spruce			Sapling Poor		10.8	93	1-50	N/A		Mixed lowland surrounding Beavertown Lakes; Low density forested with spruce, white pine and tamarack throughout; mixed lowland brush and
	Canopy Species	% Cove	r Size Class	DBH	Age	Sub-Ca	nopy Species	Density	Avg. Height	Size	grasses are dense throughout the stand.
	Black Spruce	70	Sapling/Pole	3	93	Na	Nannyberry		< 5 feet	Tall Shrub	3
	Tamarack	20	Sapling/Pole	3		Le	Leatherleaf Tag Alder		< 5 feet	Tall Shrub	
	White Pine	10	Pole/Sapling	8		Ta			5 - 10 feet	Tall Shrub	
62	6127 - Lowland Pine Sawtimber Well					l 1.7			N/A		Slight change in elevation around Beavertown Lakes, which allows more WP into the stand.
	Canopy Species	% Cove	r Size Class	DBH	Age	Sub-Ca	nopy Species	Density	Avg. Height	Size	With the stand.
	White Pine	90	Log/Pole	10	93	Ta	marack	Medium	Variable	Sapling	
	Black Spruce 1		Pole 5			Tag Alder		Low	5 - 10 feet	Tall Shrub	
						Blad	ck Spruce	High	Variable	Sapling	
63	6128 - Lowland Coniferous, Mixed Poletimber				er Wel	1 4.8	107	81-110	N/A		This stand is a mixture of pine and lowland conifers; scattered alder/grass throughout. The stand is part of the Two Hearted Natural
	Canopy Species	% Cove	r Size Class	DBH	Age	Sub-Ca	nopy Species	Density	Avg. Height	Size	Rivers Corridor. Stand data from previous inventory.
No	rthern White Cedar	15	Pole	7		Ва	Balsam Fir		Variable	Sapling	
	Hemlock	10	Pole/Log	8		Northerr	Northern White Cedar		Variable	Sapling	
	Paper Birch	10	Pole	7		Black Spruce		Low	Variable	Sapling	
	Bigtooth Aspen	10	Pole/Log	8		White Pine		Low	Variable	Sapling	
	White Pine	30	Log/Pole/XLog	12	107	Na	Nannyberry		< 5 feet	Tall Shrub	
	Balsam Fir	10	Pole	7		Ta	ag Alder	Low	5 - 10 feet	Tall Shrub	
	Black Spruce	15	Pole	7			-				
64	500	- Water		Nonsto	cked	13.0	U	nspecified	No		

Report 7 – Stands

Compartment: 9
Year of Entry: 2024

DEPARTME	DNR DNR
\	MICHIGAN .

		Level 4 Cover Type			Size Density			Acres Stand Age BA Range			General Comments
	6122 - Black Spruce			Sapling Poor		5.4 81		1-50	N/A		Mixed lowland; Low density forested with cedar, spruce, white pine and tamarack throughout; mixed lowland brush and grasses are dense
Wh	Canopy Species % Cover Size		Size Class	e Class DBH Age		Sub-Ca	Sub-Canopy Species		Avg. Height	Size	throughout parts of the stand.
	nite Pine	15	Pole/Sap/Log	6		Na	nnyberry	Medium	< 5 feet	Tall Shrub	
Black	k Spruce	60	Sapling/Pole	4	81	Lea	atherleaf	Medium	< 5 feet	Tall Shrub	
Tar	marack	20	Sapling/Pole	4		Ta	ng Alder	Medium	5 - 10 feet	Tall Shrub	
Northern	White Cedar	5	Sapling/Pole	4							
67	500 -	Water		Nonsto	cked	7.7	L	Inspecified	No		
68	6224 - 1	Freed Bog		Nonstocked		9.1	0 L	Inspecified	No		Mixed lowland; Low density forested with cedar, spruce, white pine and tamarack throughout; mixed lowland brush and grasses are dense throughout parts of the stand.
70	6122 - Bl	ack Spruce		Sapling Poor		9.2	93 L	Inspecified	N/A		Mixed lowland; Low density forested with cedar, spruce, white pine and
Canc	opy Species	% Cover	Size Class	DBH	Age	Sub-Ca	nopy Species	Density	Avg. Height	Size	tamarack throughout; mixed lowland brush and grasses are dense throughout parts of the stand.
Tar	marack	20	Sapling	3		Lea	atherleaf	Low	< 5 feet	Tall Shrub	amoughout parts of the starts.
Wh	nite Pine	15	Pole/Sapling	7		Na	nnyberry	Low	< 5 feet	Tall Shrub	
Northern	White Cedar	10	Sapling			Low	5 - 10 feet	Tall Shrub			
Black	k Spruce	50	Sapling	3	93			'			
Dan	per Birch	5	Sapling	3							
гаμ											
0400	9 - Mixed Conife	erous Lowla	and Forest Po	oletimb	er Well	17.7	96	51-80	N/A		
71 6129	9 - Mixed Conife		and Forest Po		er Well		96 nopy Species		N/A Avg. Height	Size	tamarack throughout; mixed lowland brush and grasses are dense in
71 6129 Cano						Sub-Ca					Mixed lowland; Low density in some areas. Cedar, spruce, white pine a tamarack throughout; mixed lowland brush and grasses are dense in parts of the stand. White pine component picks up as you get closer to the river. The stand is part of the Two Hearted Natural Rivers Corridor.
71 6129 Cano	opy Species	% Cover	Size Class	DBH		Sub-Ca Re	nopy Species	Density	Avg. Height	Size	tamarack throughout; mixed lowland brush and grasses are dense in parts of the stand. White pine component picks up as you get closer to
71 6129 Cano He	opy Species emlock	% Cover	Size Class Pole	DB H		Sub-Ca Re Blac	nopy Species d Maple	Density Low	Avg. Height Variable	Size Sapling	tamarack throughout; mixed lowland brush and grasses are dense in parts of the stand. White pine component picks up as you get closer to
Cano He Rec	opy Species emlock d Maple	% Cover 5 5	Size Class Pole Pole/Sapling	7 5		Sub-Ca Re Blac Wh	nopy Species d Maple ck Spruce	Low Low	Avg. Height Variable Variable	Size Sapling Sapling	tamarack throughout; mixed lowland brush and grasses are dense in parts of the stand. White pine component picks up as you get closer to
Cano He Rec Pap Black	opy Species emlock d Maple per Birch	% Cover 5 5 5	Size Class Pole Pole/Sapling Pole/Sapling	7 5 6	Age	Sub-Ca Re Blac Wh	nopy Species d Maple ck Spruce nite Pine	Low Low Low	Avg. Height Variable Variable Variable	Size Sapling Sapling Sapling	tamarack throughout; mixed lowland brush and grasses are dense in parts of the stand. White pine component picks up as you get closer to the river. The stand is part of the Two Hearted Natural Rivers Corridor.
71 6129 Cano He Rec Pap Black Bigtoo	emlock d Maple per Birch ck Spruce	% Cover 5 5 5 25	Size Class Pole Pole/Sapling Pole/Sapling Pole/Sapling	7 5 6 6	Age	Sub-Ca Re Blac Wh	nopy Species d Maple ck Spruce nite Pine nnyberry	Low Low Low Low	Avg. Height Variable Variable Variable < 5 feet	Size Sapling Sapling Sapling Tall Shrub	tamarack throughout; mixed lowland brush and grasses are dense in parts of the stand. White pine component picks up as you get closer to the river. The stand is part of the Two Hearted Natural Rivers Corridor.
Cano He Rec Pap Black Bigtoc Northern	emlock d Maple ber Birch ck Spruce oth Aspen	% Cover 5 5 5 25 20	Pole/Sapling Pole/Sapling Pole/Sapling Pole/Sapling Pole	7 5 6 6 7 9	Age	Sub-Ca Re Blac Wh	nopy Species d Maple ck Spruce nite Pine nnyberry	Low Low Low Low	Avg. Height Variable Variable Variable < 5 feet	Size Sapling Sapling Sapling Tall Shrub	tamarack throughout; mixed lowland brush and grasses are dense in parts of the stand. White pine component picks up as you get closer to the river. The stand is part of the Two Hearted Natural Rivers Corridor.
Cano He Rec Pap Black Bigtoc Northern Whi	emlock d Maple ber Birch ck Spruce oth Aspen	% Cover 5 5 5 25 20	Pole/Sapling Pole/Sapling Pole/Sapling Pole/Sapling Pole Pole	7 5 6 6 7 9	Age	Sub-Ca Re Blac Wh	nopy Species d Maple ck Spruce nite Pine nnyberry	Low Low Low Low	Avg. Height Variable Variable Variable < 5 feet	Size Sapling Sapling Sapling Tall Shrub	tamarack throughout; mixed lowland brush and grasses are dense in parts of the stand. White pine component picks up as you get closer to the river. The stand is part of the Two Hearted Natural Rivers Corridor.
Cano He Rec Pap Blacl Bigtoc Northern Whi	emlock d Maple per Birch ck Spruce oth Aspen white Cedar	% Cover	Pole Pole/Sapling Pole/Sapling Pole/Sapling Pole/Sapling Pole Pole Log/Pole/XLog Sapling/Pole	7 5 6 6 7 9 14	96	Sub-Ca Re Blac Wh	nopy Species d Maple ck Spruce nite Pine nnyberry	Low Low Low Low	Avg. Height Variable Variable Variable < 5 feet	Size Sapling Sapling Sapling Sapling Tall Shrub	tamarack throughout; mixed lowland brush and grasses are dense in parts of the stand. White pine component picks up as you get closer to the river. The stand is part of the Two Hearted Natural Rivers Corridor. Mixed lowland; Low density forested with cedar, spruce, wp and tamara
Cano He Rec Pap Black Bigtoc Northern Whi Tar	emlock d Maple per Birch ck Spruce oth Aspen a White Cedar nite Pine	% Cover 5 5 5 25 5 20 20 15 erous Lowland	Pole Pole/Sapling Pole/Sapling Pole/Sapling Pole/Sapling Pole Pole Log/Pole/XLog Sapling/Pole	7 5 6 6 7 9 14 4 Sapling	96	Sub-Ca Re Blac Wh Na Ta	nopy Species d Maple ck Spruce nite Pine nnyberry ag Alder	Low Low Low Low Low Low Low	Avg. Height Variable Variable Variable < 5 feet 5 - 10 feet	Size Sapling Sapling Sapling Sapling Tall Shrub	tamarack throughout; mixed lowland brush and grasses are dense in parts of the stand. White pine component picks up as you get closer to the river. The stand is part of the Two Hearted Natural Rivers Corridor. Mixed lowland; Low density forested with cedar, spruce, wp and tamara throughout; mixed lowland brush and grasses are dense throughout the
Cano He Rec Pap Black Bigtoc Northern Whi Tar 72 6129 Cano	emlock d Maple ber Birch ck Spruce oth Aspen a White Cedar nite Pine amarack 9 - Mixed Conife	% Cover 5 5 5 25 5 20 20 15 erous Lowland	Pole/Sapling Pole/Sapling Pole/Sapling Pole/Sapling Pole Pole Log/Pole/XLog Sapling/Pole	7 5 6 6 7 9 14 4 Sapling	Age 96 96 Well	Sub-Ca Re Blac Wh Na Ta 39.4 Sub-Ca	nopy Species d Maple ck Spruce nite Pine nnyberry ag Alder	Low Low Low Low Low Low Low	Avg. Height Variable Variable Variable < 5 feet 5 - 10 feet	Size Sapling Sapling Sapling Tall Shrub Tall Shrub	tamarack throughout; mixed lowland brush and grasses are dense in parts of the stand. White pine component picks up as you get closer to the river. The stand is part of the Two Hearted Natural Rivers Corridor. Mixed lowland; Low density forested with cedar, spruce, wp and tamara throughout; mixed lowland brush and grasses are dense throughout the stand. Part of the stand falls within the Two Hearted Natural Rivers
Cano He Rec Pap Blact Bigtoc Northern Whi Tar 72 6129 Cano Whi	emlock d Maple Der Birch Sk Spruce oth Aspen Der White Cedar Ditte Pine Der Mixed Conife Der Birch Der Bir	% Cover 5 5 5 5 25 5 20 20 15 erous Lowlar % Cover	Pole/Sapling Pole/Sapling Pole/Sapling Pole/Sapling Pole Pole Log/Pole/XLog Sapling/Pole and Forest Size Class	7 5 6 6 7 9 14 4 Sapling	96 96 J Well	Sub-Ca Re Blac Wh Na Ta 39.4 Sub-Ca	nopy Species d Maple ck Spruce nite Pine nnyberry ng Alder 80 nopy Species	Low Low Low Low Low Low Dow Low	Avg. Height Variable Variable Variable < 5 feet 5 - 10 feet N/A Avg. Height	Size Sapling Sapling Sapling Tall Shrub Tall Shrub	tamarack throughout; mixed lowland brush and grasses are dense in parts of the stand. White pine component picks up as you get closer to the river. The stand is part of the Two Hearted Natural Rivers Corridor. Mixed lowland; Low density forested with cedar, spruce, wp and tamara throughout; mixed lowland brush and grasses are dense throughout the stand. Part of the stand falls within the Two Hearted Natural Rivers Corridor.
71 6129 Cano He Rec Pap Blacl Bigtoc Northern Whi Tar 72 6129 Cano Whi Northern	emlock d Maple ber Birch ck Spruce oth Aspen a White Cedar nite Pine amarack D - Mixed Conife opy Species nite Pine	% Cover 5 5 5 5 25 5 20 20 15 erous Lowlar % Cover 30	Pole/Sapling Pole/Sapling Pole/Sapling Pole/Sapling Pole Pole Pole Log/Pole/XLog Sapling/Pole and Forest Size Class Pole/Sapling	7 5 6 6 7 9 14 4 Sapling DBH 6	96 96 J Well	Sub-Ca Re Blac Wh Na Ta 39.4 Sub-Ca	nopy Species d Maple ck Spruce nite Pine nnyberry ng Alder 80 nopy Species atherleaf	Low Low Low Low Low Density 1-50 Density	Avg. Height Variable Variable Variable < 5 feet 5 - 10 feet N/A Avg. Height < 5 feet	Size Sapling Sapling Sapling Tall Shrub Tall Shrub Size Tall Shrub	tamarack throughout; mixed lowland brush and grasses are dense in parts of the stand. White pine component picks up as you get closer to the river. The stand is part of the Two Hearted Natural Rivers Corridor. Mixed lowland; Low density forested with cedar, spruce, wp and tamara throughout; mixed lowland brush and grasses are dense throughout the stand. Part of the stand falls within the Two Hearted Natural Rivers Corridor.



Stand	Level 4 Cover Type	Size Density	Acres	Stand Age	BA Range	Managed Site	General Comments
75	6129 - Mixed Coniferous Lowland Forest	Poletimber Well	68.3	97	Unspecified	N/A	The stand is a mixture of spruce, cedar and tamarack. Some large super canopy white pine are scattered throughout. MNFI identifies an element community of Rich Conifer Swamp which overlays part of this stand. The stand is part of the Two Hearted Natural River Corridor.
76	6224 - Treed Bog	Nonstocked	19.9		Unspecified	No	Acquired in 2019 as part of TNC trade.
83	500 - Water	Nonstocked	4.0	0	Unspecified	No	North branch of the Two-Hearted river.
91	6129 - Mixed Coniferous Lowland Forest	Poletimber Well	18.1	104	Unspecified	N/A	Acquired in 2018 as part of TNC trade.
94	429 - Mixed Upland Conifers	Sawtimber Well	36.9	114	51-80	N/A	Acquired in 2019 as part of a land trade with TNC.
96	500 - Water	Nonstocked	7.3		Unspecified	No	Acquired in 2019 as part of TNC trade.
97	500 - Water	Nonstocked	2.1		Unspecified	No	Acquired in 2019 as part of land swap with TNC.
99	6224 - Treed Bog	Nonstocked	13.5	0	Unspecified	No	Acquired in 2018 as part of TNC land trade.
100	6122 - Black Spruce	Sapling Medium	5.6	79	1-50	N/A	Acquired in 2019 as part of a land trade with TNC.