A STRATEGIC PLAN FOR

BEAR CREEK FLOODING

ROSCOMMON COUNTY, T21-22N R04W

WILDLIFE DIVISION - NORTHEAST MANAGEMENT UNIT

HOUGHTON LAKE FIELD UNIT

Prepared by Keith Kintigh, Wildlife Planner Northeast Management Unit December 16, 2003

TABLE OF CONTENTS

I)	INTRODUCTION
	History of Bear Creek Flooding1
	Management Area History 3
	Public Use of Area 3
II)	MANAGEMENT GOALS AND OBJECTIVES
	Overall Management Goal4
	Management Objectives4
	Facilities Maintenance
	Habitat Manipulation and Enhancement
	Wildlife-Related Recreation
	Monitoring
	Adaptive management considerations
nΛ	
IV)	PUBLIC INPUT
V)	CONCLUSION
•)	
VI)	REFERENCES
,	
API	PENDICES
	Appendix A. Maps9
	Appendix B. Wildlife Species Associated with Non-Forested Wetland
	Communities in Roscommon County, MI
	Annondiu C. Oncretions and Maintenance Dian for Dear Creek
	Appendix C. Operations and Maintenance Plan for Bear Creek
	Flooding, 2003
	Appedix D. File Chronology of Bear Creek Flooding
	Appendix E. Common and Scientific Names of Species Mentioned in
	Text
	Appendix F. Summary of Public Comments

I) INTRODUCTION

The purpose of this Strategic Plan is to ensure that legal obligations to manage for the stated purpose of the wildlife area management are fulfilled. The intent of this Plan is to set the desired direction of the Bear Creek Flooding and to justify the choice of that direction. The day-to-day operation plan of the flooding will be addressed in a subsequent "Operational Plan". Public input was considered in developing the plan, but this is not necessarily a consensus document.

History of Bear Creek Flooding

In 1951, a water control structure was erected along Bear Creek in southwestern Roscommon County at an original cost of \$3,309. The project utilized Pittman-Robertson Funds generated from taxes paid by hunters and shooters. The flooding was created for, and maintained for the purpose of wildlife restoration and management. Therefore, restoration and management of wild birds and mammals, and provision for public use of wildlife resources are the primary management goals. The structure was originally designed to impound a head of approximately 3 feet of water and flood an area of approximately 275 acres. A report from November 26, 1951, stated that the flooding supported a summer duck population of about 140 birds. Furthermore, the report stated that 200 hunter days were spent on the flood water. Presently, the structure impounds approximately 570 acres at an average depth of less than 3 feet.

Prior to flooding, Bear Creek intersected a broad, flat wetland complex which included emergent, scrub-shrub, and forest wetland components. Like many wildlife impoundments in northern Michigan, the site was most likely designed to emulate a beaver flooding. Aerial photos from 1939 reveal significant beaver activity along the stream course. General Land Office survey records from the early 1800's, as interpreted by Comer et al. (1995), indicate that the area surrounding the Bear Creek Flooding was historically part of a large mixed conifer swamp complex. Dominant tree species identified in the original survey notes from the site include cedar, tamarack, and spruce. The original character of this wetland landscape was most likely highly variable and dominated by forested species but also including scrub-shrub and emergent components throughout. Significant alteration of the landscape probably occurred after intensive logging, railroad, and road construction in the late 1800's to early 1900's. Recovery success of lowland forested communities following these disturbance activities was highly variable, most likely resulting in a larger proportion of emergent and scrub-shrub communities represented across the landscape today. Knowledge of presettlement vegetation is useful as a benchmark for understanding the potential conditions that can exist in an area, but should not be viewed as a management goal for an area.

Environmental Inventory

The present flooding site is located on State-owned lands within Section 6, N1/2 of N1/2 of Section 7, and NW1/4 of Section 5 in T21N R4W as well as S1/2 and NE 1/4 of Section 32 in T22N R 4W. It consists of a 570 acre wetland complex composed of about 125 acres of open water and about 445 acres of mixed seasonally and semi-permanently flooded emergent marsh. Soils are primarily Tawas Mucks in the Iowands and Croswell and Rubicon Sands on uplands. The site falls within a Broad, flat outwash plain; very poorly drained peat or muck land type association (5149) within the Grayling Outwash Plain sub-subsection of the High Plains subsection. Dominant plant species include broad-leaved cattail, rush, potamogeton, white water-lily and yellow water-lily. The southern portion of the flooding is primarily composed of a matrix of cattail and open water, whereas the northern portion or "narrows" is primarily sedge meadow and open water. (See Appendix A).

The Bear Creek watercourse flows southwesterly into the Muskegon River and is a component of the Wolf Creek Watershed (Appendix A). The Flooding falls within the far southern reaches of the extensive Dead Stream Swamp Complex. This complex also includes the Dead Stream Swamp National Natural Landmark and a portion of the former Houghton Lake Wildlife Research Area, both north of the flooding. Unlike some other areas of the State, this landscape appears to have experienced minimal wetland loss. Within the Wolf Creek watershed, net wetland acreage and distribution seems similar to pre-settlement landcover models and there is little evidence of significant draining or filling activities in the area. However, wetland community composition has probably been significantly altered as a result of past logging and water manipulation activities (primarily road construction). Though numerous emergent marshes exist within the watershed, the Bear Creek Flooding represents one of the few significant open water-mixed emergent marsh wetland communities.

At present, the flooding contains potential habitat for a wide variety of wetland associated wildlife species. Bird species currently utilizing the site include a relatively sizeable black tern population, as well as mallard, wood duck, least bittern, great blue heron, common snipe, red-winged blackbird, and swamp sparrow. In addition, there is a bald eagle nest in a stand adjacent to the southern portion of the flooding. Historical and current waterfowl production is best in the "narrows" portion of the flooding. Though there are historical occurrences of osprey on the flooding, the two nest platforms on site are currently unoccupied. Documented mammal species currently utilizing the flooding complex include beaver, muskrat, and river otter. Documented herptofauna currently on the flooding include bullfrog, northern leopard frog, and painted turtle. There is a historical record of eastern massasauga within the watershed and potential habitat exists within the flooding complex. Appendix B includes a list of wildlife species associated with wetland communities in Roscommon County. Invasive species within the site include Eurasian water milfoil and a few scattered patches of purple loosestrife.

Bear Creek Flooding is surrounded by State Forest land administered by the Department of Natural Resources, Roscommon Forest Management Unit. Adjacent upland communities are composed primarily of early successional drymesic forest species. Dominant trees species include big-toothed and guaking aspen; northern pin, red, and white oak; and red, white, and jack pine. Adjacent lowland communities include lowland conifer and lowland mixed hardwood types. Dominant tree species include northern white cedar, guaking aspen, black ash, white spruce, balsam fir, and white pine. The management of adjacent transitional and upland forested communities has influence on the flooding. Timber treatments in transitional habitats or ecotones may have a positive impact on numerous species including white-tailed deer, American woodcock, and ruffed grouse by creating favorable habitat. However, the removal of vegetation adjacent to the flooding may have the potential to effect surface water and sedimentation inflow rate or recharge potential. Mature trees and snags adjacent to the flooding have the potential to provide nesting and perching sites for numerous wildlife species including wood ducks, eagles, osprey, herons, and bats. The flooding will be given primary consideration in all adjacent timber treatment decisions.

Management Area History

The Bear Creek Flooding site was originally surveyed in 1947 and 1948. In 1951, the dam structure was erected and the area was flooded. Dead timber was removed from the flooding in the late 50's. In 1958, wild rice was planted in the southern portion of the flooding, but never became established. Files indicate that the dike structure was repaired on numerous occasions through the 50's and finally seeded in 1960. Also in 1960, minor repairs were conducted on the control structure and rip-rap was added. In 1961, J. Kadlec developed a management plan for the area recommending a drawdown followed by narrowleafed cattail planting and an herbicide application to the "narrows" portion of the flooding. The file indicates that the flooding was drawn down in the late 60's and Dowpon was applied to the "narrows" as recommended in the plan. Files fail to indicate any management activity on the flooding from 1967 to 1990. In 1990, a dam inspection was conducted and the inspection report recommended significant repairs to the dam and dike structure. The flooding was drawn down in 1991 to facilitate repairs on the dam structure. In 1998, the spillway abutment wall and the base of the center stoplog pier were repaired, the stoplogs were replaced, and the downstream wingwalls were removed and replaced. Following completion of the construction, the site was reflooded. There are no known archeological and historical sites located within or adjacent to the flooding.

Public Use of Area

Currently, Bear Creek Flooding receives light to moderate recreational use relative to surrounding areas. Waterfowl hunting pressure is heaviest during the

opener and light through the remainder of the season. The file contained two opening day bag checks for the Flooding, one from 1978 and another from 1994. On both dates, less than 5 hunters were contacted and no more than 3 waterfowl were checked. Other recreational activities include deer and small game hunting, occasional furbearer trapping, and camping. There are no designated campgrounds on the flooding. Any camping adjacent to the flooding would fall under Dispersed Camping Rules on State Forests.

State-administered forested communities adjacent to the flooding may be subject to commercial timber treatments such as clearcutting, thinning and timber stand improvement. All commercial activities are incidental to management activities that are undertaken to meet stated management goals.

II) MANAGEMENT GOALS AND OBJECTIVES

Overall Management Goal

The Bear Creek Flooding was most likely designed and constructed to emulate, control, and improve upon the long history of beaver activity along the Bear Creek riparian system. The overall management goal is to continue to maintain an open water area, within a landscape depleted of such habitats, that will benefit waterfowl and other wetland associated wildlife species. As the area was acquired, developed, and maintained with hunter license fees and monies generated from the sale of hunter equipment and supplies (funds which are restricted to uses to maintain and enhance wildlife populations and their habitats along with associated recreation), this strategic direction is in accordance with the funding requirements. This strategic direction further supports the Wildlife Division mission, "To enhance, restore, and conserve the state's wildlife resources, natural communities and ecosystems for the benefit of Michigan's citizens, visitors, and future generations" by providing a variety of opportunities for hunting, trapping and other forms of wildlife-related recreation, education, observation and appreciation.

Management Objectives

In a naturally functioning beaver influenced riparian system, a beaver flooding may last upwards of 30 years before becoming abandoned. An ecologically-based drawdown schedule in this type of system may include several years (10-15) of sustained water levels followed by one or two years of drawdown (18 months). Based on this premise, the primary management objectives for the Bear Creek Flooding include the following: 1) Maintenance and enhancement of existing facilities and habitat conditions for waterfowl production (nesting and brood rearing habitat), aquatic mammals, and other wetland associated wildlife species, including all existing special concern, threatened, or endangered species; 2) Continued facilitation of wildlife related recreational opportunities; 3) Continued monitoring of facilities condition, wildlife populations and associated habitat quality, and wildlife related recreational activity; and 4) Regulation of non-wildlife related recreational activities which conflict with the above stated objectives.

III) MANAGEMENT ACTIVITIES

Facilities Maintenance

Numerous management techniques and tools may be used to accomplish the above-listed management objectives. The dike-dam structure will be maintained in accordance with <u>Dam Safety</u>, of the Natural Resources and <u>Environmental Protection Act</u>, 1994 PA 451, Part 315. As required by the Act, regular inspections will be conducted to evaluate the structural conditions and hydraulic capacity of this dam. Following an inspection, a report is given to the local Wildlife Manager who is then required to repair or remove any deficiencies found. Deficiencies are given a hazard potential rating to determine priority and urgency in completing repairs. Examples of deficiencies may include refuse accumulation at the dam spill-over, dike erosion, dike vegetation over-growth, and control structure decay. An Operations and Maintenance plan currently exists for this facility and is revised on an annual basis (see appendix C).

Habitat Manipulation and Enhancement

Habitat manipulation activities include both vegetation management and water management. Vegetation management on adjacent forested communities will be managed in accordance with the Department's Northern Forest planning efforts in the region. Forest treatment decisions are currently made through the Operations Inventory (O-I) Process. State Forest Lands in Roscommon County are co-managed by the Forest, Mineral, and Fire Management Division-Roscommon Forest Management Unit and Wildlife Division-Northeast Management Unit. State forest lands in the Management Unit are divided into compartments. Approximately one-tenth of the compartments of a Management Unit are inventoried each year. Three compartments intersect the boundaries of the Bear Creek Flooding. These compartments were inventoried in 1995, 1997, and 1998. Following inventory, several forest treatments were proposed adjacent to the flooding and completed with in the last 2-3 years. All of these treatments were clearcuts to promote early successional forest communities. In addition, several stands were recommended to be treated during the upcoming entry period.

Water management is accomplished primarily through water level manipulation. In most years the water level will be maintained at the current depth. Water level should be drawn down approximately every 10 years to control emergent growth, promote submergent seeding, and control sediment build up. Applicable permits will be obtained from the Department of Environmental Quality prior to any water level manipulation activities.

Wildlife-Related Recreation

To accomplish the management objective of facilitation of wildlife-related recreational opportunity, all existing access sites will be maintained. The "remote character" of the flooding will be maintained by discouraging the development of new access sites. Furthermore, all gates associated with the flooding will be continually monitored for damage and maintained as needed.

Monitoring

The Flooding will be monitored for both: 1) recreation utilization and facilities condition and 2) species habitat condition and utilization. Recreation utilization and facilities condition will be determined by occasional visits to flooding at key times including the waterfowl opener. Facilities should be inspected several times annually, particularly during drawdowns. During drawdowns, appropriate signage should be displayed to inform individuals of the Department's intentions. As waterfowl production is a primary objective of the site, a current assessment should be conducted. We currently lack the information needed to answer several important questions related to waterfowl production--How many spring migrants is the site attracting and what species are they? What percentage of migrants are holding and breeding? How is nesting success? How is brood rearing success and duckling survival? Are fall migrants attracted to this flooding?

Adaptive management considerations

Adaptive management is a systematic process for continually improving management policies and practices by learning from the outcomes of operational programs. This Strategic Plan will be reviewed annually with all staff involved in implementation of the plan to: 1) consider public input that has been received in the context of the Strategic Plan; 2) determine if management goals stated in the plan need modification; or 3) determine if stated objectives are still consistent with the management goals for the area. Wildlife Division and Forest Mineral and Fire Management Division staff will review such inconsistencies and make necessary adjustments to keep the project goals and objectives in line with those of the area forest management. Public involvement will be maintained in the planning process through periodic public meetings, compartment reviews, reports on activities, etc.

IV) PUBLIC INPUT

Initial public input on The Bear Creek Flooding Strategic Plan was gathered from a variety of sources including an open house presentation of a draft of the plan on August 11th, 2003, and review of the plan by select DNR personnel. At the meeting, specific comments were made regarding the flooding by a representative from Michigan Conservation Foundation only. A 30 day public

comment period was open from August 15th to September 15th, 2003 and was advertised on the DNR Calendar, the internet, and news releases in local papers. Written comments were received from the Michigan Wildlife Foundation and Mr. Mack Tario. All public comments received at the meetings and in the mail are included in appendix F. As part of an adaptive management framework for the Flooding, new public input will be reviewed annually and incorporated into the plan.

V) CONCLUSION

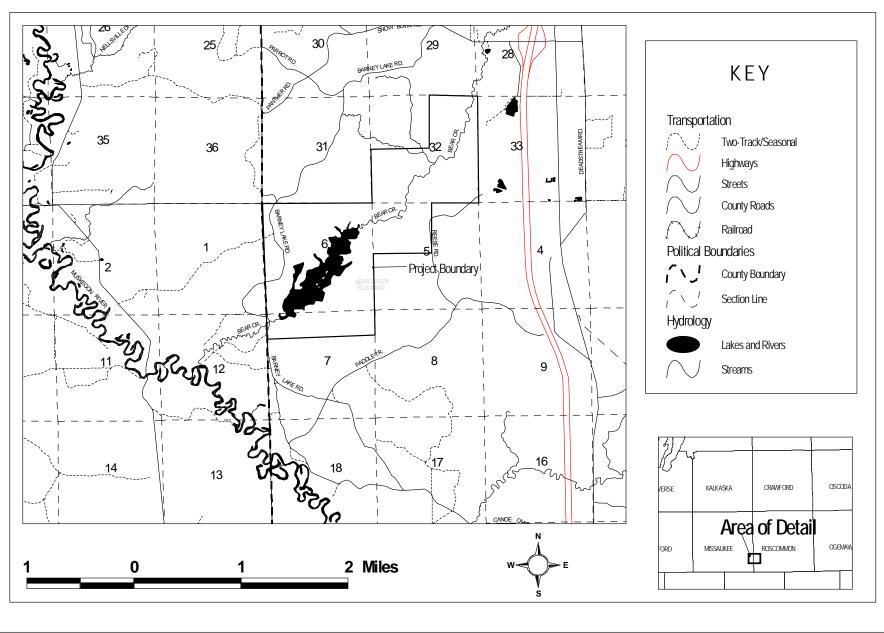
This plan is intended to provide a strategic framework for the future management of the Bear Creek Flooding. Information was compiled with the use of local files and the expertise and historical knowledge of several individuals include Doug Pavlovich of the MDNR and Robert Jacobson of Michigan Conservation Foundation. Public input was gathered through solicitation of comments and a public meeting.

VI) REFERENCES

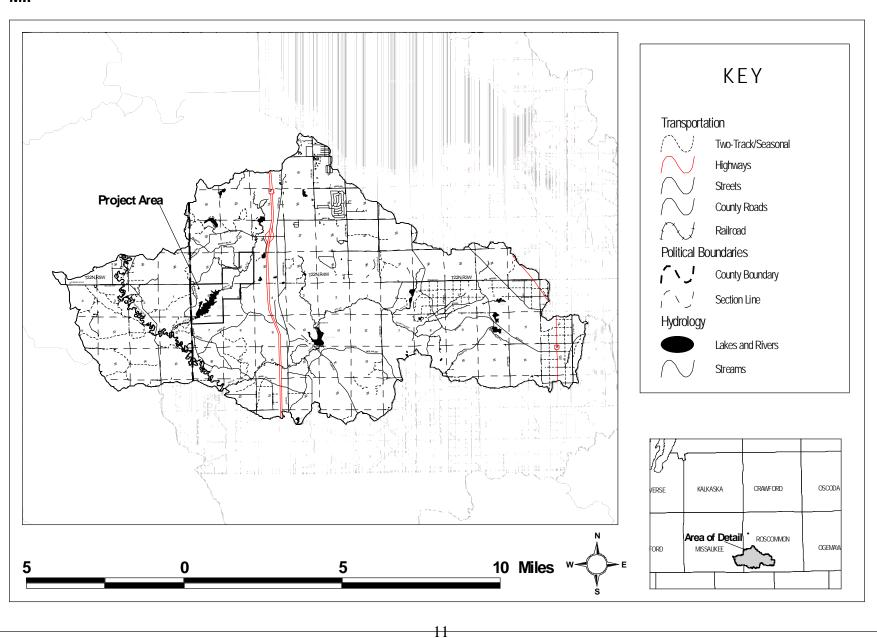
- Comer, P. J., D. A. Albert, H. A. Wells, B. L. Hart, J. B. Raab, D. L. Price, D. M. Kashian, R. A. Corner and D. W. Schuen. 1995. Michigan's Native Landscape as Interpreted from the General Land Office Surveys 1816-1856. Report to the U.S. Environmental Protection Agency, Water Division; Michigan Dept. of Natural Resources, Wildlife Div.; MDNR Saginaw Bay Watershed Initiative; MDNR Land and Water Mgmt. Div., Coastal Mgmt. Program; Hiawatha National Forest and Michigan Dept. of Military Affairs. Michigan Natural Features Inventory report number 1995-07. 78pp..
- Doepker, R., Two by Two Wildlife Consulting. 2000. MIWILD: Michigan Wildlife Habitats. Software developed for the Michigan Department of Natural Resources, Wildlife Division.
- Fredrickson, L. H., and M. K. Laubhan. 1994. Managing wetlands for wildlife. Pages 648-662 in T.A. Bookhout, ed. Research and management techniques for wildlife and habitats. Fifth ed. The Wildlife Society, Bethesda, Md.
- Kadlec, J. 1961. Management plan for the Bear Creek, Roscommon County. Michigan Dept. of Conservation, Game Division.
- O'Neal, R. P. 1997. Muskegon River watershed assessment. Fisheries Special Report 19. MDNR, Fisheries Division. 187pp.

APPENDICES

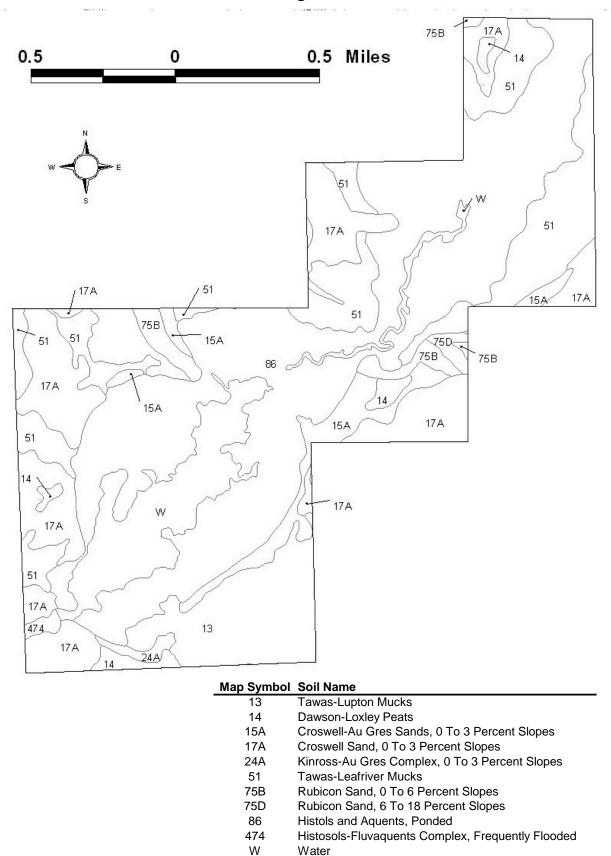
Appendix A. Maps



Boundary of Bear Creek Flooding, Roscommon Co., MI, Spring 1998.



Location of Bear Creek Flooding Project within the Wolf Creek Watershed, Roscommon and Missaukee Counties, MI.



USDA Soil Series, Bear Creek Flooding, Roscommon Co., MI.

Appendix B. Wildlife Species Associated with Non-Forested Wetland Communities in Roscommon County, MI.

Common Name	Latin Name	Common Name	Latin Name
Common Loon	Gavia immer	Henslow's Sparrow	Ammodramus henslowii
Pied-Billed Grebe	Podilymbus podiceps	Song Sparrow	Melospiza melodia
American Bittern	Botaurus lentiginosus	Lincoln's Sparrow	Melospiza lincolnii
Least Bittern	Ixobrychus exilis	Swamp Sparrow	Melospiza georgiana
Great Blue Heron	Ardea herodias	White-Throated Sparrow	Zonotrichia albicollis
Green Heron	Butorides virescens	American Tree Sparrow	Spizella arborea
Black-Crowned Night-Heron	Nycticorax nycticorax	Red-Winged Blackbird	Agelaius phoeniceus
Canada Goose	Branta canadensis	Brewer's Blackbird	Euphagus cyanocephalus
Wood Duck	Aix sponsa	Common Grackle	Quiscalus quiscula
Green-Winged Teal	Anas crecca	Common Redpoll	Carduelis flammea
American Black Duck	Anas rubripes	Virginia Opossum	Didelphis virginiana
Mallard	Anas platyrhynchos	Masked Shrew	Sorex cinereus
Northern Pintail	Anas acuta	Water Shrew	Sorex palustris
Blue-Winged Teal	Anas discors	Northern Short-Tailed Shrew	Blarina brevicauda
American Wigeon	Anas americana	Star-Nosed Mole	Condylura cristata
Redhead	Aythya americana	Northern Myotis	Myotis septentrionalis
Ring-Necked Duck	Aythya collaris	Little Brown Myotis	Myotis lucifugus
Common Goldeneye	Bucephala clangula	Silver-Haired Bat	Lasionycteris noctivagans
Hooded Merganser	Lophodytes cucullatus	Big Brown Bat	Eptesicus fuscus
Common Merganser	Mergus merganser	Eastern Red Bat	Lasiurus borealis
Red-Breasted Merganser	Mergus serrator	Hoary Bat	Lasiurus cinereus
Bufflehead	Bucephala albeola	Snowshoe Hare	Lepus americanus
Osprey	, Pandion haliaetus	American Beaver	Castor canadensis
Bald Eagle	Haliaeetus leucocephalus	Southern Red-Backed Vole	Clethrionomys gapperi
Northern Harrier	Circus cyaneus	Muskrat	Ondatra zibethicus
Red-Tailed Hawk	Buteo jamaicensis	Southern Bog Lemming	Synaptomys cooperi
Spruce Grouse	Falcipennis canadensis	Meadow Jumping Mouse	Zapus hudsonius
Ruffed Grouse	Bonasa umbellus	Coyote	Canis latrans
Virginia Rail	Rallus limicola	Common Raccoon	Procyon lotor
Sora	Porzana carolina	Ermine	Mustela erminea
Yellow Rail	Coturnicops noveboracensis	Long-Tailed Weasel	Mustela frenata
Common Moorhen	Gallinula chloropus	Least Weasel	Mustela nivalis
American Coot	Fulica americana	Mink	Mustela vison
Sandhill Crane	Grus canadensis	Northern River Otter	Lutra canadensis
Killdeer	Charadrius vociferus	Bobcat	Lynx rufus
	Actitis macularia		Necturus maculosus
Spotted Sandpiper		Mudpuppy Eastern Newt	
Upland Sandpiper	Bartramia longicauda		Notophthalmus viridescen
Common Snipe	Gallinago gallinago	Tiger Salamander	Ambystoma tigrinum
American Woodcock	Scolopax minor	Four-Toed Salamander	Hemidactylium scutatum
Ring-Billed Gull	Larus delawarensis	American Toad	Bufo americanus
Herring Gull	Larus argentatus	Western Chorus Frog	Pseudacris triseriata
Black Tern	Chlidonias niger	Spring Peeper	Pseudacris crucifer
Black-Billed Cuckoo	Coccyzus erythropthalmus	Gray Treefrog	Hyla versicolor
Yellow-Billed Cuckoo	Coccyzus americanus	Green Frog	Rana clamitans
Belted Kingfisher	Ceryle alcyon	Bullfrog	Rana catesbeiana
Alder Flycatcher	Empidonax alnorum	Northern Leopard Frog	Rana pipiens
Willow Flycatcher	Empidonax traillii	Pickerel Frog	Rana palustris
Eastern Kingbird	Tyrannus tyrannus	Wood Frog	Rana sylvatica
Purple Martin	Progne subis	Snapping Turtle	Chelydra serpentina
Tree Swallow	Tachycineta bicolor	Wood Turtle	Clemmys insculpta
Northern Rough-Winged Swallow	Stelgidopteryx serripennis	Blanding's Turtle	Emydoidea blandingii
Bank Swallow	Riparia riparia	Common Map Turtle	Graptemys geographica
Cliff Swallow	Petrochelidon pyrrhonota	Painted Turtle	Chrysemys picta
Barn Swallow	Hirundo rustica	Spiny Softshell	Apalone spinifera
Common Raven	Corvus corax	Northern Water Snake	Nerodia sipedon
House Wren	Troglodytes aedon	Common Garter Snake	Thamnophis sirtalis
Sedge Wren	Cistothorus platensis	Butler's Garter Snake	Thamnophis butleri
Marsh Wren	Cistothorus palustris	Eastern Ribbon Snake	Thamnophis sauritus
Ruby-Crowned Kinglet	Regulus calendula	Brown Snake	Storeria dekavi
Gray Catbird	Dumetella carolinensis	Redbelly Snake	Storeria occipitomaculata
Nashville Warbler	Vermivora ruficapilla	Smooth Green Snake	Liochlorophis vernalis
Yellow Warbler	Dendroica petechia	Milk Snake	Lampropeltis triangulum
American Redstart	Setophaga ruticilla	Massasauga	Sistrurus catenatus
Northern Waterthrush	Seiurus noveboracensis	Source: Doepker, R., Two by	
Mourning Warbler	Oporornis philadelphia		-
Common Yellowthroat	Geothlypis trichas	2000. MIWILD: Michigan Wild	
Northern Cardinal	Cardinalis cardinalis	developed for the Michigan D Resources, Wildlife Division.	epartment of Natural

Appendix C. Operations and Maintenance Plan for Bear Creek Flooding, 2003.

OPERATION AND MAINTENANCE PLAN Bear Creek Flooding Dam – Dam ID 1797 March 2003 Revision

Description

The Bear Creek Flooding dam is located in T21N, R4W, Section 7, NW 1/4 of NW 1/4, Roscommon County. The control structure impounds approximately 570 acres and it was constructed in 1951(original cost \$3,309.00). Repairs to the structure and replacement of downstream wingwalls were accomplished in 1998. Access to this dam is from trail roads both north and south of where Bear Creek crosses County . Road 402 (Canoe Camp Road). The principal spillway is a concrete straight drop structure with four stoplog bays, each 5-feet wide. The structure is designed to impound a head of approximately 3 feet of water. The earthen embankment is approximately 336 feet long with no auxiliary spillway.

Operation

Wildlife Division, Northeastern Management Unit, is responsible for operation and maintenance of this dam. Responsibility for primary/routine operation and maintenance of this structure is assigned to Doug Pavlovich, Wildlife Technician, Houghton Lake Field Office (telephone 989-422-5192). Responsibility for oversight/planning for this impoundment rests with (vacant), Wildlife Habitat Biologist, Lower Peninsula Field Headquarters, Roscommon (telephone 989-275-5151) and the Northeastern Management Unit Wildlife Supervisor, Glen Matthews, Gaylord Operations Service Center (telephone 989-732-3541 ext. 5030)).

Bear Creek empties into the Muskegon River approximately 0.75 miles downstream from this structure and no private land is crossed by the creek. Private land is located along the Muskegon River just downstream from the mouth of Bear Creek, but it is unlikely that a breach of the Bear Creek Flooding dam would threaten structures on these private lands. No Emergency Action Plan is required for this structure.

Immediate Maintenance Needs

- 1) Install additional railing and/or fence.
- 2) Install gate at dike end.
- 3) Fill dike holes, seed and mulch.

Long Term Maintenance/Inspection

Responsible Wildlife Division personnel will inspect this structure at least once every three months April through November. From December through March the structure will be checked at least once and more frequently if conditions warrant. A Dam Inspection Report (see attached) will be completed at each inspection and filed at the Houghton Lake Field Office. Maintenance needs evident upon inspection will be addressed as soon as possible. Brush will be removed from the embankment at least every fourth year.

Prepared by: Doug Pavlovich.

Appedix D. File Chronology of Bear Creek Flooding

- 1. March 30, 1949—Memo to H.D. Ruhl from W.W. Shapton—Status report of approvals for construction.
- 2. April 13, 1949—Approval Resolution to construct dam from Roscommon County Board of Supervisors.
- 3. November 16, 1951—Memo to J. Byelich from W.E. Laycock— Maintenance inspection of flooding.
 - i. "Construction looked good, a little seepage." Recommended seeding dike as soon as possible.
- 4. November 26, 1951—Memo to W. Laycock from J. Byelich—Report on Bear Creek Flooding Use.
 - i. Summer duck pop. of ~140 birds
 - ii. Estimated 200 hunter days spent on flooding
 - iii. Noted Beaver and Muskrat activity and trapping
 - iv. Favorable local reaction
- 5. July 21, 1952—Memo to J. Byelich from R.A. MacMullen— Recommendation for keeping beavers from blocking dam.
- 6. April 21, 1953—Memo to J. Byelich from W.E. Laycock—Report of dam inspection
 - i. Noted sluffing in area of dam below wing walls and recommended repairs
 - ii. Noted beaver damage to embankments
- 7. July 20, 1955—Memo to File from D. Cote—USGS Depth Gages Set
- 8. August 30, 1957—Memo to File from H.J. Hanes—Dam inspection with repair recommendations
 - i. States aprons sills too high and wing walls too short and noted animal damage to dike.
- 9. May 5, 1960—Memo W.H. Evans to J. Byelich—Dam inspection with repair recommendations
 - i. "Place new riprap in streambed and on downstream shoulder slopes."
 - ii. "Place additional fill at ends of structure and on downstream shoulder slopes."
 - iii. "Erect Barriers to prevent cars from driving on dike."
- 10. September 7, 1960—Memo to file from H. Dykema—Riprap repairs, filling, and seeding done.
- 11. June 16, 1961—Management Plan for Bear Creek Flooding by J.A. Kadlec.
 - i. Recommends drawdown with strip herbicide application and planting of narrow-leaved cattail
- 12. July 19, 1961—Memo to D.Y. McBeath from J. Byelich—Cat-walk repair order.

- 13. October 17, 1966—Memo to P. Baumgras from R. H. Anderson— Report on Bear Creek Management Activities
 - i. Notes Dowpon application in 1967
 - ii. Beaver activity created more favorable wildlife habitat
 - iii. Recommends 2,4-D application in accordance with Kadlec Plan
- 14. April 12, 1977—Dam Inspection Report.
 - i. Reports "good" condition and recommends seeding dikes
- 15. November 9, 1990—Memo to D.J. Hall from K.R. Hosford—Dam inspection report and repair schedule.
 - i. Report date: July 30, 1990
 - ii. Recommends:
 - 1. Repair spillway abutment wall
 - 2. Repair base of center stop-log pier
 - 3. Replace wooden wing-walls or reshape slope and add riprap
 - 4. Remove trees and brush from dike
 - 5. Memo from October estimates repairs at \$17,800
- 16. June 14, 1991—Memo to J. Pawloski from D. Pavlovich— Information on getting quotations for work to be done on dam.
- 17. July 18, 1991—Memo to S. Taylor from J. Pawloski— Recommendation to contact Engineering on repair plan preparation.
- December 17, 1991—Memo to G. Burgoyne from G. Boushelle— Requesting assistance in requesting Engineering assistance.
 i. Notes that water is drawn down
- 19. January 14, 1992—Memo to J. Weinrich from G. Boushelle—Series of memos on status of repairs.
- 20. February 1992—Operations and Maintenance Plan for Bear Creek Flooding Dam by J. Weinrich and D. Pavlovich.
 - i. Recommends:
 - 1. Drawdown impoundment
 - 2. Repair Spillway abutment wall
 - 3. Repair base of center stop-log pier
 - 4. Replace wooden wingwalls
 - 5. Emplace staff gauge
- 21. January 3, 1993—Extension of drawdown permit
- 22. January 10. 1994—Work Item Proposal for dam repairs
- 23. February 14, 1994—Project allotment/completion report i. Notes \$460.00 of \$17,000 spent
- 24. February 25, 1994—Memo to G. Boushelle from B. Hess—Special Maintenance Allotments.
 - i. States "Bear Creek may not get down this year"
- 25. December 21, 1995—Memo to B. Hess from J. Weinrich—Bear Creek Flooding.
 - i. "Still waiting on engineering"

- 26. December 27, 1995—Memo to J. Weinrich from B. Hess—Bear Creek Flooding.
- 27. February 1996—Operations and Maintenance Plan for Bear Creek Flooding Dam.

Common Name	Scientific Name		
Sedge	Carex spp.		
Yellow Water-lily	Nuphar lutea		
White Water-lily	Nymphaea odorata		
Potamogeton	Potamogeton spp.		
Rush	Scirpus spp.		
Broad-leafed Cattail	Typha latifolia		
Eurasian water milfoil	Myriophyllum verticillatum		
Purple Loosestrife	Lythrum salicaria		
Balsam Fir	Abies balsamea		
Black Ash	Fraxinus nigra		
Tamarack	Larix laricina		
White Spruce	Picea glauca		
Black Spruce	Picea mariana		
Jack Pine	Pinus banksiana		
Red Pine	Pinus resinosa		
Eastern White Pine	Pinus strobus		
Big-toothed Aspen	Populus deltoides		
Quaking Aspen	Populus temuloides		
White Oak	Quercus alba		
Northern Pin Oak	Quercus ellipsoidalis		
Northern Red Oak	Quercus rubra		
Northern White Cedar	Thuja occidentalis		
Least Bittern	Ixobrychus exilis		
Great Blue Heron	Ardea herodias		
Green Heron	Butorides virescens		
Wood Duck	Aix sponsa		
Mallard	Anas platyrhynchos		
Osprey	Pandion haliaetus		
Bald Eagle	Haliaeetus leucocephalus		
Common Snipe	Gallinago gallinago		
Black Tern	Chlidonias niger		
Swamp Sparrow	Melospiza georgiana		
Red-winged Blackbird	Agelaius phoeniceus		
Beaver	Castor canadensis		
Muskrat	Ondatra zibethicus		
River Otter	Lutra canadensis		
Painted Turtle	Chrysemys picta		
Bullfrog	Rana catesbeiana		
Northern Leopard Frog	Rana pipiens		
Eastern Massasauga	Sistrurus catenatus catenat		

Appendix E. Common and Scientific Names of Species Mentioned in Text.

Appendix F. Summary of Public Comments.



748 E. Garfield Cadillac, MI 49601 Fax: (231) 775-5035 Phone: (231) 775-5035 E-mail: <u>micf@netonecom.net</u>

RECEWED DNR

GAY

August 11, 2003

To: Keith Kintigh, Wildlife Ecologist, Northeast Management Unit, and Doug Pavlovich, Wildlife Technician, Houghton Lake Field Unit, Wildlife Division

Cc: Glen E. Matthews, Wildlife Unit Supervisor Northeast Management Unit MCF Board of Trustees

From: Robert E. Jacobson, President Michigan Conservation Foundation

Subject: Master Plan - Bear Creek Flooding Roscommon County, T21-22N RO4W

Dear Keith and Doug

I represent the Michigan Conservation Foundation, Board of Trustees, but I write this response in the first person. I believe the plan is excellent, however I wish clarification of some items and I have some suggestions.

The Master Plan Draft provides information as to the history, present status of the flooding and management goals and objectives, but does not forecast a plan for future enhancements to the flooding, and a recommendation to solve a problem that is preventing potential improvements to the flooding. In my opinion, these are requirements that need to be addressed in a Master Plan.

- The greatest plus factor of the flooding is the remoteness of its location to civilization.
- Based on my experiences, observing the flooding, and the aerial map at the open house it
 appears an increase in water depth, which would also increase the acreage, could be a
 benefit to both game and non-game wildlife species. The question that must be answered is
 would the existing dam support an increase in the water head, or would a more substantial
 dam be required.
- I realize that question would have to be answered by a DNR Civil Engineer experienced in dam construction, relative to water head and volume of water held back before an increase

could be contemplated. As stated "Presently, the structure impounds approximately 570 acres at an average depth of less than 3 feet."

Since osprey are not currently using the two nesting platforms in the flooding, it may be due to forage fish not being present or in sufficient quantity to provide a food supply for osprey fledglings to survive or loons to use the flooding.

If this were the reason, an increase in water depth and area would allow forage fish to survive a potential winterkill due to lack of dissolved oxygen. This may also provide the missing element that is preventing osprey from nesting on the flooding.

- With the Houghton Lake Flats being a close neighbor and increase of great blue herons from there the potential for establishing a new a new rookery at Bear Creek is very possible if sufficient forage fish were available.
- Waterfowl nesting would certainly increase with additional water acreage.
- I recommend a ban on the usage of gasoline powered motors on watercraft. Electric motors up to a 3 HP rating could be allowed.
- Item 28 should be added to page 17. During June and July 1998 the dam was repaired, plus geotextile fabric and gabion baskets were placed on the north and south embankments below the dam and seeded to stop erosion. Cost \$13,840.00. (Copy of contract and reports to Keith Kintigh.)
- Page 4 'Overall Management Goal.' Please remove "The Department is not bound by any legal obligations to maintain Bear Creek flooding as such." The statement adds no value to the Plan or Stature to the Wildlife Division. Some of the public will misinterpret the DNR intent of the statement and four letter words will fly. The 'Mission' statement of the Wildlife Division is outstanding, stay with it.
- Due to significant loss of Michigan wetlands over the past 50 years, this flooding (wetland) should be maintained, with improvements, on a continuous high mandatory priority.

Thank you, for the opportunity to comment on the Master Plan

Robert E. (Bob) Jacobson, President Michigan Conservation Foundation

.

MACK TARID 16261 HARDENGIRCLE SoutHHED MI 48075 248-557-5917

DEAR DNR:

I AM FAMILIAR WITH THE BEAR CREEK FLOODING AS HAVING USED IT FOR RECREATION EVERY YEAR FOR THE PAST 50 YEARS STARTING IN 1953, MY PRIMARY USE HAS BEEN FOR FISHING AND WATERFOUL HUNTING.

ALTHOUGH NOT A RESIDENT OF ROSCOMMON COUNTY, I DO OWN SEVERAL PARCELS OF LAND AND SPEND MUCH TIME THERE. MY USE OF BEAR CREEK FLOODING IS DURING THE MONTHS OF APRIL+MAY+SEPT. + OCT+ NOK.; WITH AN AVERAGE USE OF 4-5 DAPS A WEEK.

FOLLOWING ARE MY COMMENTS AND OBSENDATIONS GAINED THRU THE YEARS. I DON'T CLAIM TO BE AN EXPERT OF ANY SORT-BUT EXPERIENCE IS A WONDERFUL TEACHER.

- I. THE AREA OF "OPEN WATER" HAS GREATLY DIMINISHED. THE PRESENT AREA IS APPROX. HALF THE SIZE OF THE ORIGINAL AND EARLY OPEN AREA. EVERY YEAR IT SEEMS TO SHRINK A BIT MORE WITH THE CATTAILS ETC. CROWDING IN TOWARD THE CENTER, WITH THE NORTHERN PART MOST GREATLY PRESETED. THE CENTER WIGTH OF OPEN WATER HAS ALSO REDUCED IN SIZE, VERY MUCH.
- 2. MILFOIL INFESTATION HAS COMPLETLY COVERED THE OPEN WATER AREA OF THE FLOODING. THIS SEEMS TO HAVE OCCURED OVER THE LAST 10 YEARS OR SO. BECAUSE OF THIS IT IS JUST ABOUT IM POSTALE TO DO ANY FISHING. EVERY CAST RESULTS IN A GOB OF MILFOIL ON YOUR LINE, I DO NOT USE ONE, BUT SMALL FLAT-BOTTOM BOATS WITH SMALL MOTORS GOLD BE OBSERVED IN THE PAST GETTING AROUND THE OPEN WATER AREA FISHING OR WATERFOUL HUNTING. TRY THAT TODAY AND YOU WONT GET VERY FAR BEFORE FOOLING UP WITH MILFOIL, A CANOE OR SMALL DUCK BOAT WILL GET YOU AROUND JUST FINE. SOME MIGHT CLAIM A "DRAWDOW N" WOULD ELIMINATE THE MILFOIL BUT I HAVE DOUBTS ABOUT THAT.





ويتنهاي المنابع

THIS DOUBT IS BASED ON OBSERVATIONS AND EXPERIENCES ON OTHER FLOODINGS IN THE AREA. FOR EXAMPLE, LITTLE MUD LAKE AT M-18 ROAD AND THE BACKUS CREEK CHAIN OF FLOODINGS. DRY SEMI-DROUGHT CONDITIONS OF THE PREVIOUS 4 OR SO YEARS HAVE REDUCED WATER LEVELS AT TIMES TO "DRAW DOWN" CONDITIONS. THE MILFOIL SEEMS AS HEAVY AND EXPANDING EVERY YEAR -N THOSE LOCATIONS. TRYING TO FISH THERE IS A REAL PAIN. OH SURE, YOU GAN GO TO THE DAMS AND OBSERVE PEORE DUNKING WORMS, BUT AS FAR AS GETTING OUT ON THE FLOODINGS AND DOING SOME SERIOUS FISHING - ITS GETTING TO THE POINT WHERE, ITS NOT WORTH THE EFFORT!

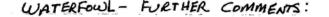
AS FOR BEAR CREEK FLOODING, RECREATIONAL FISHING IS ABOUT OVER DUE TO SHRINKING OPEN WATER AREA AND HEAVY MILFOIL GROWTH.

3. WATERFOWL COMMENTS:

ON OPENING DAY OF DUCK HUNTING THERE SEEMS TO BE AN AVERALE TOTAL OF 5 GROUPS AT ALL THE ACCESS SITES COMBINED, IN THE EARLY KEARS YOU COULD NOT FIND A PLACE TO PARK.

WE ALL REALIZE THAT WATERFOWL POPULATIONS ARE DOWN IN GENERAL, AND WITH IT DUCK HUNTERS AS WELL

WHEN BEAR CREEK WAS FIRST FLOODED THERE WAS MUCH STANDING TIMBER IN THE FLOODED AREA. THERE WERE ALSO GOOD WALLARD NUMBERS IN THE FLOODED TIMBER, THE STANDING TIMBER HELD UP WELL FOR THE FIRST TEN YEARS OF THE FLOODING LIFE, THEN BEGAN SLOWLY TO COME DOWN. AS THE STANDING TIMBER DECLINED - SO DID THE MALLARD AND BLACK DUCK NUMBERS. IS THERE A CONNECTION? I DON'T CLAIM TO BE A WATERFOWL EXPERT BUT I DO KNOW MALLARDS LOVE FLOODED TIMBER



minitaria.

BEAR CREEK FLOOD ING PRESENT DAY WATERFOUL POPULATIONS ARE ON THE LOW END OF ITS PAST HISTORY GOING BY FLUSH RATES AND NUMBERS JUST AFTER ICE-OUT IN APRIL. PADDLING UP THE NARROWS AS FAR AS ONE CAN GO RESULTS IN AN AVERAGE FLUSH COUNT OF 10 TO 12 MALLARD PAIRS. I CAN OFFER NO COMMENTS ON NESTING-SUCCESS OR SURVIVAL RATES.

EARLY FALL PRE-SEASON FLUSH RESULTS SEEM TO VARY WITH LOCAL FLOCKS (ECLIPSE PLUMAGE) OF 6 TO 8 MALLARDS IN NARROUS, I HAVE NEVER FLUSHED MORE THAN 4 "FLOCKS" THE ENTIRE LENGHT OF THE NORTHERN NARROWS. THERE ARE OF COURSE, FLUSHES OF SINGLES AND DOUBLES AND ALSO A FEW WOOD DUCKS. HAVE NOT FLUSHED ANY BLACK DUCKS IN THE PAST 5 YEARS.

MIGRATION TIME:

AROUN A THE 20TH OF OCTOBER, MICRATING FLOCKS OF MALLAADS SHOW UP FROM TIME TO TIME, THEY DO NOT SEEM TO HOLD FOR MORE THAN A FEW DAYS. LARGEST FLOCK COUNT OF MALLAADS IN RECENT YEARS HAS BEEN IS BIRDS. ON A GOOD DAY, FLUSH RATES IN THE NARROWS IS ABOUT 2 FLOCKS AS WELL AS A FEW SINGLES, DOUBLES, AND QUADS. ALSO A FEW WOODIES, RINGNECKS, AND COOTS. IN 50 YEARS OF WATERFOUL HUNTING AND OBSERVING, I HAVE YET TO SEE A PINTAIL DUCK ON BEAR CREEK FLOODINGS

LATE IN THE SEASON, A FEW SMALL FLOCKS OF GOLDENEYES AND MERGANSERS WILL FREQUENT THE OPEN WATER AREA. THERE HAVE BEEN MANY DAYS OF COURSE THAT I HAVE NOT SEEN ANY WATERFOUL AT ALL IN THE OPEN WATER AREA OR THE NARROWS. I SEEM TO BE HAVING MORE AND MORE OF THOSE DAYS LATELY. CANADA GEESE ARE RARE TO BE SEEN ON THE FLOODING. IN THE LAST 20 YEARS OR SO, I HAVE ONLY OBSERVED 2 FLOCKS OF GEESE ON THE FLOODING.



GENERAL OBSERVATIONS'. PAST 50 YEARS

- 1. NO LOONS HAVE EVER BEEN SEEN ON FLOODING.
- 2. NO CRANES HAVE EVER BEEN SEEN ON FLOODING. ABOUT 5 YEARS AGO A HIGH MIGRATING FLIGHT WAS HEARD AND OBSERVED OVERNEAD HEADING SOUTHWEST.
- 3. NO SWANS HAVE EVER BEEN SEEN ON FLOODING.
- 4. MUSKRAT AND BEAVER NUMBERS APPEAR GOOD.
- 5. SEVERAL PAIRS OF OTTER OBSERVED EVERY YEAR. IN THE NORTHERN NARROWS,
- 6. SMALL CLUMPS OF PURPLE LOOSESTRIFE ENCOUNTERED IN THE NORTHERN NARROWS. (LAST & YEARS)
- 7, NO EASTERN MASSASAUGA OBSERVED NORTH OF BEAR CREEK DAM, HAVE SEEN QUITE A FEW MASSASANA SOUTH OF DAM TO MUSKEGON RIVER,
- 8. FISH TAKEN FROM FLOODING: NORTHERN PIKE LARGEMOUTH BASS AND SONFISH. NO LAMPREY OR SCARS ON PIKE TAKEN NORTH OF DAM. SOUTH OF DAM AND MUSKEGON RWER ALMOST EVERY PIKE HAS A LAMPREY ON IT, (SOMETIMES 2)
- 9. MORE AND MORE, BUZZARDS OBSERVED OVERHEAD DURING-THE LAST 10 YEARS.

FLI ID

SUGGESTIONS'

- WHEN IT IS TIME TO DO A DRAWDOWN WHY NOT) POST A SIGN AT THE DAM ALERTING THE PUBLIC TO THE FACT THAT IT IS A PLANNED DRAWDOWN BY THE DNR. THIS COULD ALSO EXPLAIN THE BENEFITS OF DOING THIS. REASON FOR DOING THIS IS SO THAT THE PUBLIC DOES NOT ASSUME IT TO BE THE WORK OF VANDALS OR FARMERS FROM DOWN BRIOW LIFTING BOARDS TO GET MORE WATER.
- DEVISE A SYSTEM TO STOP UNAUTHORIZED REMOVAL OF BOARDS AT D'AM. THE THIN FLIMSY CHAIN AND CHEAP PADLOCKS CAN EASILY BE UNDONE.
- I QUESTION THE NEED FOR A GATE AT THE DIKE END ? 0 HAVE NEVER OBSERVED ANY MOTOR VEHICLES ON DIKE. POST A SIGN - PENALTY IS A BIG FINE FOR DRIVING ON DIKE! (\$ 500, SOUNDS NICE)
- (F) ADDITIONAL RAILING ON DAM WALKOVER SEEMS GOOD. BUT I THINK A "FENCE" WOULD RUIN THE OVERALL LOOKS AND CHARACTER OF THE PLACE.
- (5) I UNDERSTAND THE THE HOUGHTON LAKE SEWER SYSTEM TREATMENT PLANT DISCHARGES "TREATED WATER" INTO BEAR CREEK AND MUSKEGON RIVER. WHAT EFFECT HAS THIS HAD ON THESE WATERS?

RESPECTFULLY YOURS