

Crystal Falls Forest Management Unit Compartment Review Presentation Compartment #76 Entry Year: 2014

Compartment Acreage: 1212 County: Dickinson

Revision Date: June 9,2012

Stand Examiner: Cynthia Cooper

Legal Description: T41N, R29W, Sections 16 & 17

RMU (if applicable):

Management Goals: Improve quality of timber focusing on Red Oak, Aspen and Red and White Pine this year of entry.

Soil and Topography: This areas soils are mostly sandy loams. Topography is roughly 2/3rds upland and 1/3rd lowland.

Ownership Patterns, Development, and Land Use in and Around the Compartment: Ownership in and around compartment almost entirely timber producing State Forest lands. High use recreation trails and fishing/ boating access sites are found in the compartments to the west and north.

Unique, Natural Features: Mitchell Creek.

Archeological, Historical, and Cultural Features: None in this compartment.

Special Management Designations or Considerations: Nice Red Oak and Red and White Pine.

Watershed and Fisheries Considerations: Mitchell Creek

Wildlife Habitat Considerations: This compartment is located within the southwestern portion of the Camp Suicide Deer Wintering Complex. Significant work has been done in this compartment in the past to promote conifer regeneration. Expected losses of spruce and fir due to spruce budworm will negatively impact this deer wintering complex, so every effort to retain other conifer covertypes that are not affected by this pest. The large 62 acre opening in the east half of Section 16 has been historically maintained by prescribed fire.

Mineral Resource and Development Concerns and/or Restrictions: <u>Compartment 76: Sections 16 and</u> 17, T41N-R29W, Dickinson County

Surface sediments consist of thin to discontinuous glacial till over bedrock and medium-textured glacial till. There is insufficient data to determine the glacial drift thickness. The Precambrian Archean granite/gneiss

and Michigamme formation outcrop below the glacial drift. There is not an economic use for these rocks, although the granite/gneiss might have dimension stone potential. The Groveland Iron mine is located two miles to the north. This compartment was not previously leased for metallic exploration but could have potential. A gravel pit is located one mile to the west and there should be some potential. There is no economic oil and gas production in the UP.

Vehicle Access: Good

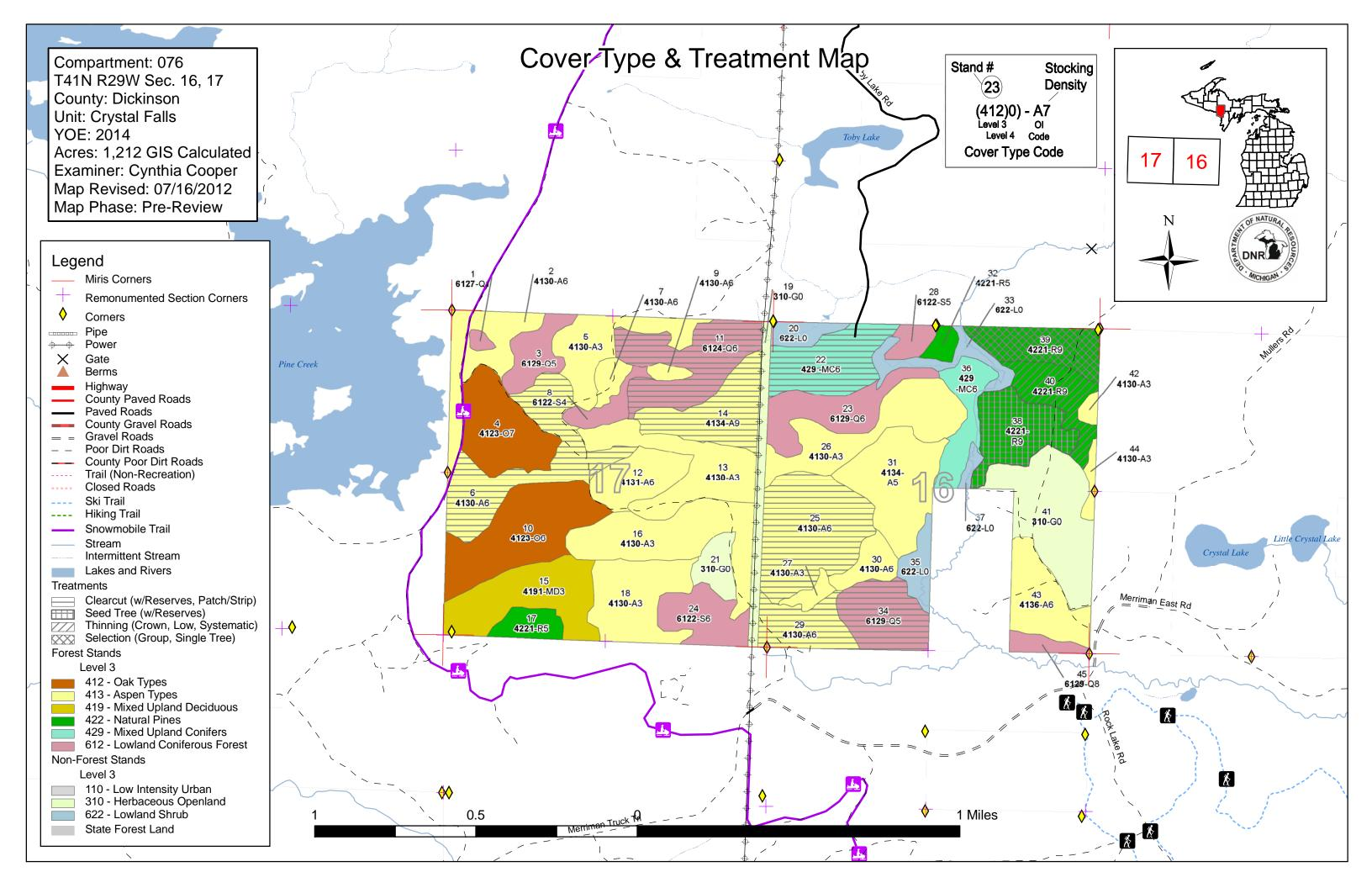
Survey Needs: None.

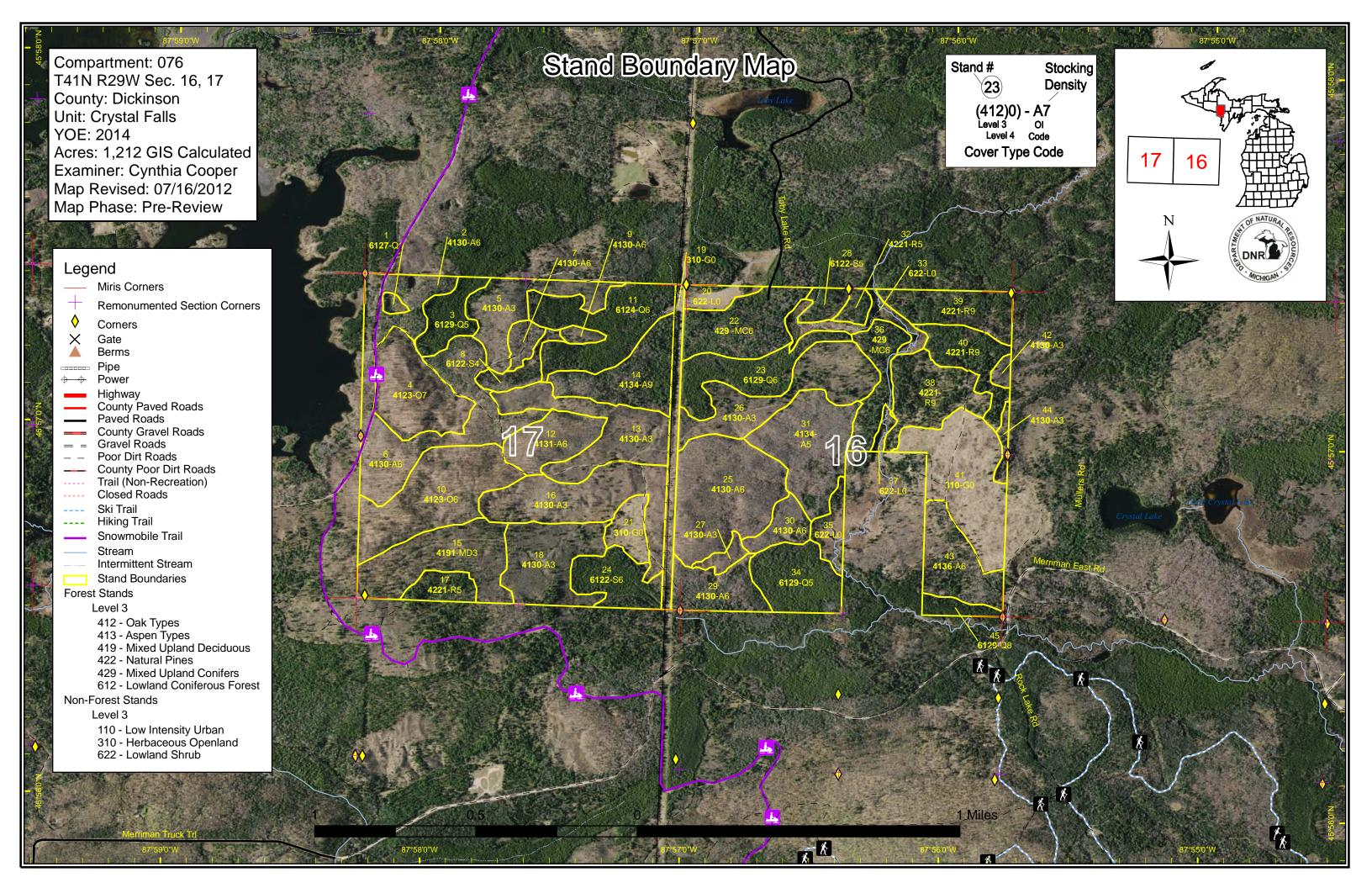
Recreational Facilities and Opportunities: Mostly in the compartments to the west and north.

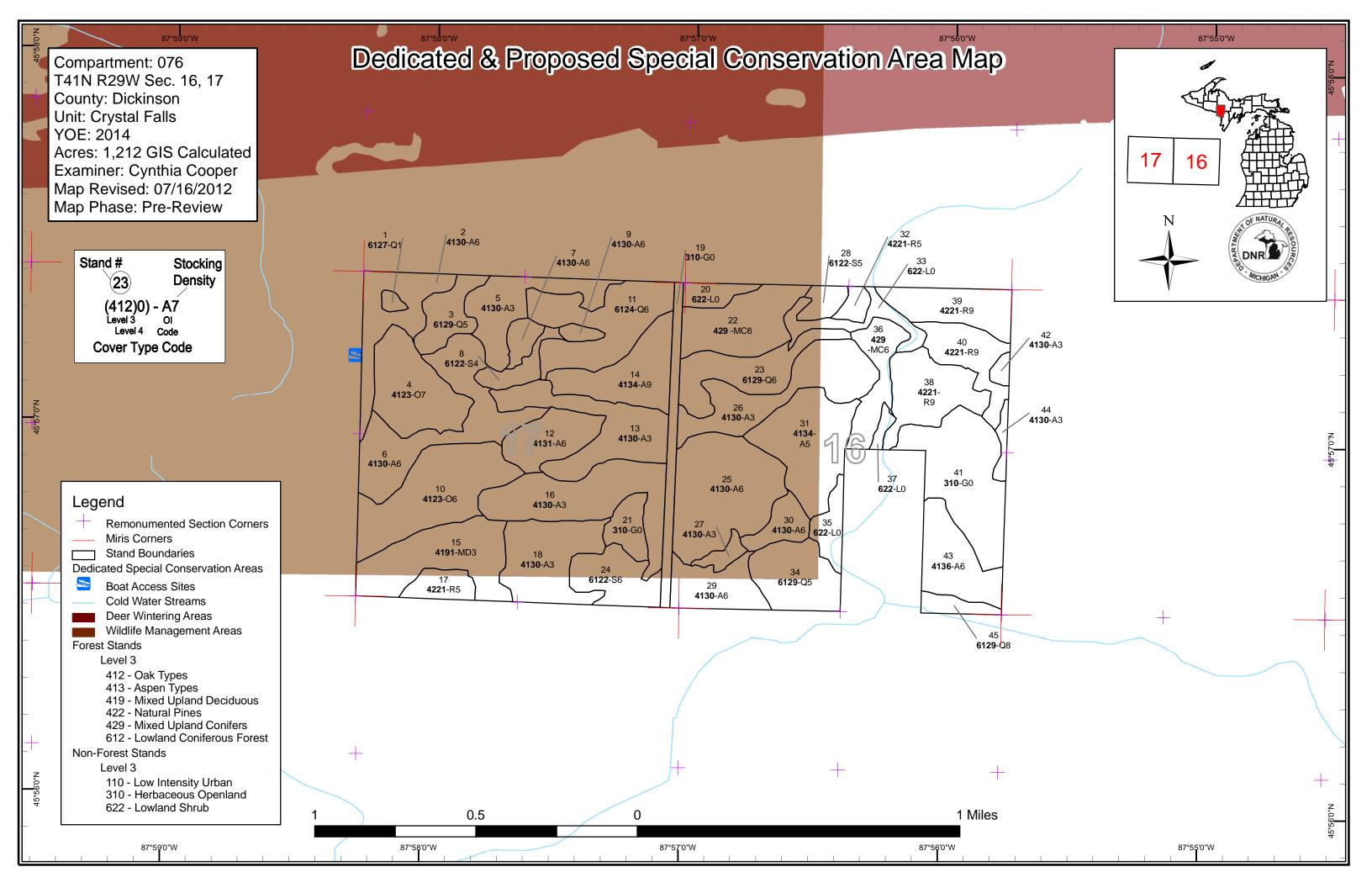
Fire Protection:

Additional Compartment Information:

- **➤** The following reports from the Inventory are attached:
 - **♦** Total Acres by Cover Type and Age Class
 - **♦** Proposed Treatment Summary
 - **♦** Proposed Treatments No Limiting Factors
 - **♦** Proposed Treatments With Limiting Factors
 - **♦** Stand Details (Forested and Nonforested)
 - ♦ Dedicated and Proposed Special Conservation Areas
- > The following information is displayed, where pertinent, on the attached compartment maps:
 - ♦ Base feature information, stand boundaries, cover types, and numbers
 - **♦** Proposed treatments
 - ♦ Details on the road access system







Compartment 076 Year of Entry 2014

Crystal Falls Mgt. Unit
Cynthia Cooper: Examiner



						Age (Class									
		8.9	0.79	, c.t.	85.05	D. A.	\$5.05 \ \ \ \ \ \ \ \ \ \ \ \ \ \ \ \ \ \ \	89.00	, R. J.	\$ \ &	8 /	00,00	70,70	* \ \ \ \ \ \ \ \ \ \ \ \ \ \ \ \ \ \ \	8 / A	
Aspen	56	148	36	13	131	39	0	123	36	0	0	0	0	0	581	
Herbaceous Openland	90	0	0	0	0	0	0	0	0	0	0	0	0	0	90	
Lowland Conifers	0	0	0	2	0	0	0	0	40	102	0	0	0	0	144	
Lowland Shrub	38	0	0	0	0	0	0	0	0	0	0	0	0	0	38	
Lowland Spruce/Fir	0	0	0	0	0	0	0	0	35	8	0	0	0	0	43	
Mixed Upland Deciduous	0	49	0	0	0	0	0	0	0	0	0	0	0	0	49	
Oak	0	0	0	0	0	0	0	101	0	0	0	0	0	0	101	
Red Pine	0	0	0	0	0	0	11	40	25	0	29	0	0	0	105	
Upland Conifers	0	0	0	0	22	0	0	0	38	0	0	0	0	0	60	
Total	184	196	36	15	153	39	11	265	174	109	29	0	0	0	1212	



Table 2 – Proposed Treatment Summaries

Crystal Falls Mgt. Unit

Compartment 076 Year of Entry 2014 **Total Compartment Acres: 1212**

Acres by Treatment Type

Commercial Harvest - 361 Site Prep - 0 Tree Planting - 0 Prescribed Burn - 0 Other - 0

Habitat Cut - 32 Pesticide - 0 Opening Maintenance - 0 Tree Seeding - 0

Cover Type by Harvest Method

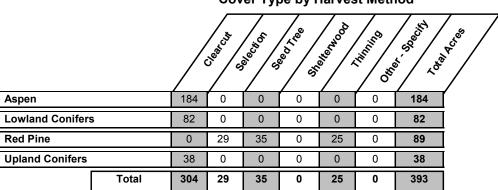


Table 3 -- Treatments Prescribed with No Limiting Factor

Compartment: 076 Year of Entry 2014

/	OF NATURAL	1
RTME	9	1880
DEPA	DNR	18
	MICHIGAN	

t	
a	
n	

a n d	Treatment Name	Acres	CoverType	Size Density	Stand Age	BA Range	Treatment Type	Treatment Method	Cover Type Objective	Approval Status
6	12076006-Cut	56.4	4130 - Aspen	High Density Pole	74		Harvest	Clearcut with Reserves	4130 - Aspen	Cmpt. Review Proposal

Prescription Cut all trees down to a 2" dbh except cut no oak or pine.

Specs:

Other_ Comments:

<u>Next</u> Regeneration survey

Steps:

Proposed

Start Date: 10/01/2013

High 12076014-Cut 36.1 4134 - Aspen, 80 Harvest Clearcut with 4134 - Aspen, Cmpt. Review 14 Spruce/Fir **Density Log** Reserves Spruce/Fir Proposal

Prescription Cut all trees down to 2" dbh except cut only white spruce and balsam fir 6" and greater on the stump. Cut no cedar, oak, pine or cherry.

Specs:

Other_ Comments:

Regeneration survey. <u>Next</u>

Steps:

Proposed

Start Date: 10/01/2013

25 12076025-Cut 66.7 74 Harvest Clearcut with Cmpt. Review 4130 - Aspen High 4130 - Aspen Density Reserves Proposal

Pole

Prescription Cut all trees down to a 2" dbh retaining oak, cherry, hemlock and pine if present. Remove NE lobe and add into stand 31. Specs:

<u>Other</u> Comments:

<u>Next</u> Regeneration survey.

Steps:

Proposed

10/01/2013 Start Date:

12076029-Cut 429 - Mixed Upland 22 38.3 High 80 Harvest Clearcut with 4136 - Aspen, Cmpt. Review Conifers Density Reserves Mixed Conifer Proposal

Pole

Prescription Cut all trees to a 2" dbh except cut only white spruce and balsam fir 6" and greater on the stump. Cut no pine,cedar, oak,hemlock or cherry.

Specs:

Other Comments:

Next Regeneration survey. Steps:

Proposed

10/01/2013 Start Date:

Table 3 -- Treatments Prescribed with No Limiting Factor

Compartment: 076
Year of Entry 2014

1	OF	NAT	URA	\
	7	4	7	
EPA PA	DI	NR.		RCE
1	18	Сніс	AN	7

a n d	Treatment Name	Acres	CoverType	Size Density	Stand Age	BA Range	Treatment Type	Treatment Method	Cover Type Objective	Approval Status
22	12076029-Cut	38.3	429 - Mixed Upland Conifers	High Density Pole	80		Harvest	Clearcut with Reserves	4136 - Aspen, Mixed Conifer	Cmpt. Review Proposal

<u>Prescription</u> Cut all trees to a 2" dbh except cut only white spruce and balsam fir 6" and greater on the stump. Cut no pine,cedar, oak,hemlock or cherry.

Specs:

s

Other Comments:

Next Regeneration survey.

Steps:

<u>Proposed</u>

Start Date: 10/01/2013

29 12076029-Cut 24.7 4130 - Aspen High 44 Harvest Clearcut with 4136 - Aspen, Cmpt. Review Density Reserves Mixed Conifer Proposal

Pole

<u>Prescription</u> Cut all trees to a 2" dbh except cut only white spruce and balsam fir 6" and greater on the stump. Cut no pine,cedar, oak,hemlock or cherry.

Specs:

Other Comments:

Comments.

Regeneration survey.

Next Steps:

Proposed

Start Date: 10/01/2013

29 12076029-Cut 24.7 4130 - Aspen High 44 Harvest Clearcut with 4136 - Aspen, Cmpt. Review Density Reserves Mixed Conifer Proposal

Pole

Prescription Cut all trees to a 2" dbh except cut only white spruce and balsam fir 6" and greater on the stump. Cut no pine,cedar, oak,hemlock or cherry.

Specs:

Other Comments:

Next Regeneration survey.

Steps:

Proposed

Start Date: 10/01/2013

38 12076038-Cut 35.0 42210 - Natural High 72 Harvest Seed Tree 42290 - Natural Cmpt. Review Red Pine Density Log Mixed Pine Proposal

Prescription Seed tree harvest to regenerate red pine

Specs:

Other Harvest will generate products ranging from pulpwood to logs this YOE.

Comments:

Next regeneration survey

Steps:

Proposed

Start Date: 10/01/2013

Table 3 -- Treatments Prescribed with No Limiting Factor

Compartment: 076 Year of Entry 2014

a n d	Treatment Name	Acres	CoverType	Size Density	Stand Age	BA Range	Treatment Type	Treatment Method	Cover Type Objective	Approval Status
39	12076039-Cut	28.5	42210 - Natural Red Pine	High Density Log	100	111-140	Harvest	Single Tree Selection	42260 - Natural Pine, Mixed Deciduous	Cmpt. Review Proposal

Prescription Thin stand by 1/3 basal area retaining a good representation of all species. Spruce budworm is present so retain only healthier white spruce and

Specs: balsam fir.

Other_ Comments:

<u>Next</u> Future shelterwood cut.

Steps:

s

Proposed

10/01/2013 Start Date:

12076040-Cut 42260 - Natural 40 25.0 42210 - Natural High 80 171-200 Harvest Crown Thinning Cmpt. Review Red Pine Pine, Mixed Proposal **Density Log**

Deciduous

Prescription Thin approximately 1/3 of basal area leaving a good representation of all species. Spruce budworm is in the stand so leave only the healthiest

white spruce and balsam fir. Specs:

<u>Other</u> Comments:

<u>Next</u> Future shelterwood cut.

Steps:

Proposed

10/01/2013 Start Date:

Total Treatment

Acreage Proposed: 373.8

Crystal Falls Mgt. Unit Table 4 -- Treatments Prescribed with Compartment: 076 a Limiting Factor s Year of Entry 2014 t а **Treatment** Acres CoverType Size Stand BA **Treatment Treatment** Cover Type **Approval** n Density Method Status Name Range Objective Age Type d 12076011-Cut 49.8 6124 - Lowland High 99 Harvest Clearcut with 6124 - Lowland Cmpt. Review Proposal Spruce-Fir Density Reserves Spruce-Fir Pole

Prescription In SW portion of stand, cut all trees down to 2" DBH except cut no pine, oak, cedar, hemlock, cherry if present.

Specs:

Other 1 4 1

Comment:

<u>Next</u> Steps:

Proposed

Start Date: 10/01/2013

Limiting Factor and No 2G: Too wet (sensitive soils, does

<u>Treatment Reason</u> not include access issues)

32.4 81 34 12076034-Cut 6129 - Mixed Medium Harvest Clearcut with 6119 - Mixed Cmpt. Review **Lowland Deciduous** Coniferous Lowland Density Reserves Proposal Forest Pole Forest

Prescription Cut all trees 2" DBH and greater in north portion of stand high to black spruce. Cut not hemlock, cedar, oak, cherry or pine if present.

Specs:

<u>Other</u> Comment:

<u>Next</u> regeneration survey

Steps:

Proposed

10/01/2013 Start Date:

Limiting Factor and No 2G: Too wet (sensitive soils, does **Treatment Reason** not include access issues)

Total Treatment

82.2 Acreage Proposed:

Out of YOE -- Treatments **Prescribed with No Limiting Factor**

Year of Entry: 2014

 Treatment Name	Acres	CoverType	Size Density	Stand Age	BA Range	Treatment Type	Treatment Method	Cover Type Objective	Approval Status
12091001-Cut	31.4	4110 - Sugar Maple Association	High Density Log	87		Harvest	Single Tree Selection	4110 - Sugar Maple Association	Cmpt. Review Proposal -

Prescription Mark trees to 80 BA leaving best tree in place according to the Compleat Marker but focusing on White Ash to avoid Emerald Ash borer Specs:

devastation. Create canopy gaps for regeneration

<u>Other</u> Comments:

Regen check according to certification

<u>Next</u> Steps:

Proposed

10/01/2013 Start Date:

Total Treatment

31.4 Acreage Proposed:

Crystal Falls Mgt. Unit			5 – Fo	orested Sta	Ompartment: 076 Year of Entry: 2014
Level 4 Cover Type	Size Density	Acres	Stand Age	BA Range	General Comments:
6127 - Lowland Pine	Low Density Sapling	2.4	32		lowland grass and willow filling in with white pine saps.
4130 - Aspen	High Density Pole	31.4	54		mixed aspen with mixed conifer sub-canopy
6129 - Mixed Coniferous Lowland Forest	Medium Density Pole	18.0	99		
4123 - Red Oak	Low Density Log	41.6	74	51-80	
4130 - Aspen	High Density Sapling	32.5	27		
4130 - Aspen	High Density Pole	56.4	74		
4130 - Aspen	High Density Pole	7.3	57		Stand is in good condition. Very mixed in size and species composition. Hold for age class distribution in compartment.
6122 - Black Spruce	Low Density Pole	10.2	84		Old, sparse stand more than 50% tag alder. Spruce dying out.
4130 - Aspen	High Density Pole	3.6	27		small stand on a hill. Some spruce, fir and red pine residual.
4123 - Red Oak	High Density Pole	59.6	74	81-110	Was poorly thinned in 2002.
6124 - Lowland Spruce- Fir	High Density Pole	49.8	99		Very wet with creek running thru . Most of the b. spruce and aspen dead/dying. White spruce tamarack and balsam fir regenerating in understory.
4131 - Aspen, Oak	High Density Pole	25.0	49		
4130 - Aspen	High Density Sapling	44.8	14		
4134 - Aspen, Spruce/Fir	High Density Log	36.1	80		A couple of low areas in stand mostly black spruce or cedar.
4191 - Mixed Upland Deciduous with Conifer	High Density Sapling	48.9	10		Newly acquired land. This stand is 10 year old aspen with oak and pine residual as super canopy.
4130 - Aspen	High Density Sapling	55.5	8		
42210 - Natural Red Pine	Medium Density Pole	11.4	60	81-110	Red pine with 10 year old aspen sub-canopy.
	Level 4 Cover Type 6127 - Lowland Pine 4130 - Aspen 6129 - Mixed Coniferous Lowland Forest 4123 - Red Oak 4130 - Aspen 4130 - Aspen 6122 - Black Spruce 4130 - Aspen 4123 - Red Oak 6124 - Lowland Spruce-Fir 4131 - Aspen, Oak 4130 - Aspen 4130 - Aspen 4130 - Aspen 4130 - Aspen 4131 - Aspen, Oak	Level 4 Cover TypeSize Density6127 - Lowland PineLow Density Sapling4130 - AspenHigh Density Pole6129 - Mixed Coniferous Lowland ForestMedium Density Pole4123 - Red OakLow Density Log4130 - AspenHigh Density Sapling4130 - AspenHigh Density Pole4130 - AspenHigh Density Pole4130 - AspenHigh Density Pole4123 - Red OakHigh Density Pole4123 - Red OakHigh Density Pole4121 - Lowland Spruce- FirHigh Density Pole4131 - Aspen, OakHigh Density Pole4134 - Aspen, Spruce/FirHigh Density Sapling4131 - Mixed Upland Deciduous with ConiferHigh Density Sapling4130 - AspenHigh Density Sapling4130 - AspenHigh Density Sapling4130 - AspenHigh Density Sapling	Level 4 Cover Type Size Density Acres 6127 - Lowland Pine Low Density Sapling 2.4 4130 - Aspen High Density Pole 31.4 6129 - Mixed Coniferous Lowland Forest Medium Density Pole 18.0 4123 - Red Oak Low Density Log 41.6 4130 - Aspen High Density Pole 56.4 4130 - Aspen High Density Pole 7.3 6122 - Black Spruce Low Density Pole 10.2 4130 - Aspen High Density Pole 3.6 4123 - Red Oak High Density Pole 59.6 6124 - Lowland Spruce- Fir High Density Pole 49.8 4131 - Aspen, Oak High Density Pole 25.0 4130 - Aspen High Density Pole 44.8 4131 - Aspen, Spruce/Fir High Density Log 36.1 4191 - Mixed Upland Deciduous with Conifer High Density Sapling 48.9 4130 - Aspen High Density Sapling 55.5	Level 4 Cover Type Size Density Acres Stand Age 6127 - Lowland Pine Low Density Sapling 2.4 32 4130 - Aspen High Density Pole 31.4 54 6129 - Mixed Coniferous Lowland Forest Medium Density Pole 18.0 99 4123 - Red Oak Low Density Log 41.6 74 4130 - Aspen High Density Sapling 32.5 27 4130 - Aspen High Density Pole 56.4 74 6122 - Black Spruce Low Density Pole 10.2 84 4130 - Aspen High Density Pole 3.6 27 4123 - Red Oak High Density Pole 3.6 27 4124 - Lowland Spruce- Fir High Density Pole 49.8 99 4131 - Aspen, Oak High Density Pole 49.8 99 4131 - Aspen, Oak High Density Sapling 44.8 14 4130 - Aspen High Density Sapling 44.8 14 4131 - Aspen, Spruce/Fir High Density Sapling 55.5 8 41210 - Natural Red <t< td=""><td>Level 4 Cover Type Size Density Acres Stand Age BA Range 6127 - Lowland Pine Low Density Sapling 2.4 32 4130 - Aspen High Density Pole 31.4 54 6129 - Mixed Coniferous Lowland Forest Medium Density Pole 18.0 99 4123 - Red Oak Low Density Log 41.6 74 51-80 4130 - Aspen High Density Sapling 32.5 27 27 4130 - Aspen High Density Pole 7.3 57 57 6122 - Black Spruce Low Density Pole 10.2 84 4130 - Aspen High Density Pole 3.6 27 4130 - Aspen High Density Pole 59.6 74 81-110 81-110 6124 - Lowland Spruce- Fir High Density Pole 49.8 99 99 4131 - Aspen, Oak Pole High Density Pole 49.8 14 14 4130 - Aspen High Density Sapling 36.1 80 41 4131 - Aspen, Pole High Density Sapling 36.1 80 80</td></t<>	Level 4 Cover Type Size Density Acres Stand Age BA Range 6127 - Lowland Pine Low Density Sapling 2.4 32 4130 - Aspen High Density Pole 31.4 54 6129 - Mixed Coniferous Lowland Forest Medium Density Pole 18.0 99 4123 - Red Oak Low Density Log 41.6 74 51-80 4130 - Aspen High Density Sapling 32.5 27 27 4130 - Aspen High Density Pole 7.3 57 57 6122 - Black Spruce Low Density Pole 10.2 84 4130 - Aspen High Density Pole 3.6 27 4130 - Aspen High Density Pole 59.6 74 81-110 81-110 6124 - Lowland Spruce- Fir High Density Pole 49.8 99 99 4131 - Aspen, Oak Pole High Density Pole 49.8 14 14 4130 - Aspen High Density Sapling 36.1 80 41 4131 - Aspen, Pole High Density Sapling 36.1 80 80

S t	Crystal Fall	ls Mgt. Unit		5 – Fo	orested Sta	nds Compartment: 076 Year of Entry: 2014
a n d	Level 4 Cover Type	Size Density	Acres	Stand Age	BA Range	General Comments:
18	4130 - Aspen	High Density Sapling	42.2	10		Newly acquired land. This is an aspen stand with small red pine inclusion in south of stand with red and white scattered throughout.
22	429 - Mixed Upland Conifers	High Density Pole	38.3	80		Aspen, older spruce and balsam fir declining. Maples and younger spruce and fir look good. Much super-canopy white pine. Trail (end of Tobly Lake road) through stand.
23	6129 - Mixed Coniferous Lowland Forest	High Density Pole	33.8	99		Areas heavy to white pine.
24	6122 - Black Spruce	High Density Pole	24.9	81		
25	4130 - Aspen	High Density Pole	66.7	74		
26	4130 - Aspen	High Density Sapling	47.9	14		A few residual oak.
27	4130 - Aspen	High Density Sapling	5.4	18		
28	6122 - Black Spruce	Medium Density Pole	7.7	99		Tag alder surrounds 3 sides of stand.
29	4130 - Aspen	High Density Pole	24.7	44		spruce/fir heavier in south. corner flagged and painted.
30	4130 - Aspen	High Density Pole	12.6	34		
31	4134 - Aspen, Spruce/Fir	Medium Density Pole	49.2	49		
32	42210 - Natural Red Pine	Medium Density Pole	5.4	72		Small stand on top of hill surrounded by lowland softwoods and tag alder.
34	6129 - Mixed Coniferous Lowland Forest	Medium Density Pole	32.4	81		
36	429 - Mixed Upland Conifers	High Density Pole	22.1	49		Creek buffer, some upland with more aspen in mix.
38	42210 - Natural Red Pine	High Density Log	35.0	72		
39	42210 - Natural Red Pine	High Density Log	28.5	100	111-140	Average DBH of red pine moving out of utility pole size.
40	42210 - Natural Red Pine	High Density Log	25.0	80	171-200	Thinned in 2000. Current ba 180.

S t	Crystal Fall		5 – Fo	orested Stands	Compartment: 076 Year of Entry: 2014	
a n d	Level 4 Cover Type	Size Density	Acres	Stand Age	BA Range	General Comments:
42	4130 - Aspen	High Density Sapling	3.1	14		
43	4136 - Aspen, Mixed Conifer	High Density Pole	32.0	44		Red pine scattered thru stand and in clumps.
44	4130 - Aspen	High Density Sapling	4.2	14		
45	6129 - Mixed Coniferous Lowland Forest	Medium Density Log	7.3	81		Mitchell Creek buffer.

6 - Nonforested Stands

Compartment: 076 Year of Entry: 2014



Stand	Cover Type	Acres	Managed Site	Management Priority (Objective)	General Comments:
19	3102 - Grass	18.7	No	Low (NonForested)	
20	6229 - Mixed lowland shrub	8.7	No	Unspecified	
21	3102 - Grass	12.4	No	Unspecified	
33	6229 - Mixed lowland shrub	15.2	No	Unspecified	
35	6229 - Mixed lowland shrub	11.3	No	Unspecified	
37	6229 - Mixed lowland shrub	3.1	No	Unspecified	
41	3102 - Grass	59.1	Yes	Low (NonForested)	

Compartment: 076 Year of Entry: 2014



7 - PROPOSED SPECIAL CONSERVATION AREA* (SCA) DETAILS

* This is a partial list of SCAs for this compartment. Not included are those areas identified under other Department initiatives (Natural Rivers, Deer Wintering Areas, etc.). Those will be identified in separate, future map and report products.

Stand	SCA Type	SCA Name	Acres	Comments

Compartment: 076 Year of Entry 2014



8 – DEDICATED CONSERVATION AREA DETAILS

* This is a list of Dedicated Biodiversity Areas for this compartment along with a 1/4 mile buffer surrounding the compartment. Refer to Dedicated Conservation Area Map for areas that the below listed Conservation Areas are located.

Conservation Area	n Type	Description	HCVA = High Conservation Value Area SCA = Special Conservation Area	
SCA	Cold Water Stream	A coldwater stream has temperature and dissolved oxygen conditions that allow naturally-reproduced or stocked trout populations and those of other coldwater fish species (e.g., slimy sculpin) to persist from year to year. Coldwater streams in Michigan typically provide these conditions due to substantial contributions of groundwater to their stream flows. Such streams are established by Director's action and designated as trout resources by Fisheries Order 210.		
SCA	Habitat Area	An area that provide some specific need for the life cycle of wildlife species, including State Wildlife Area and Waterfowl Production Areas, deer wintering complexes in lowland conifer communities, grassland openings and savannas. Habitat areas are distinct from critical habitat designated for recovery of endangered or threatened species (such as Kirtland's warbler or piping plover areas) in that they are mor general in nature, are not primarily associated with threatened or endangered species, and are not covered by species recovery plans that are developed in cooperation with Federal agencies.		