

Compartment Review Presentation

Crystal Falls Forest Management Unit

Compartment 12176 Entry Year 2015 Acreage: 1,503 County Iron

Management Area: Brule-Iron River Tracts

Revision Date: 2013-07-08

Stand Examiner: Legal Description:

T42N-R35W Sections 20, 27, 29, 34 and 36. T42N-R34W Sections 21-24 and 27-31.

Identified Planning Goals:

Our management goals in this compartment are to develop age class distribution in aspen types, maintain health of conifer types and increase acreage where possible, and to develop the quality while maintaining diversity in hardwood types.

Soil and topography:

Land is nearly level to hilly with a mix of Sarona soils that are excessively drained to well-drained, loamy and sandy soils on ground moraines and end moraines and Cathro soils that are irregular depressions within these moraines that are poorly drained black muck.

Ownership Patterns, Development, and Land Use in and Around the Compartment:

Ownership patterns in this compartment consist of a mix of State lands, timber company, trust lands and some small private parcels and hunting camps. Lands in and around the compartment are used mainly for hunting and managed for forest products. Some lands have been developed and lotted off for river estates.

Unique Natural Features:

No Unique Natural Features known.

Archeological, Historical, and Cultural Features:

There are known concerns within the compartment. All proposed management activities have taken these concerns into consideration.

Special Management Designations or Considerations:

Watershed and Fisheries Considerations:

Brule River, Iron River, Scott Lake and Minnie Lake.

Wildlife Habitat Considerations:

This compartment is comprised of a series of stands that fall along the Brule River. The Brule River Management Area provides a unique opportunity to manage species that require riparian habitat. Species that heavily use this corridor include eagles, osprey, deer, wolves, bear, goshawk, and waterfowl. Wildlife use of this habitat for winter and summer cover, forage, nesting, and movement requires a significant buffer along the river and contiguous stands of lowland conifer and hardwood types. This corridor provides some of the most heavily used recreational areas in the unit. It is used by canoists, orv users, fishermen, hunters, hikers and snowmobilers.

Mineral Resource and Development Concerns and/or Restrictions

Surface sediments consist of glacial outwash sand and gravel and postglacial alluvium and coarse-textured till. There is insufficient data to determine the glacial drift thickness. The Precambrian Dunn Creek Formation and Badwater Greenstone subcrop below the glacial drift. There is not a current economic use for these rocks. Abandoned iron mines are located four miles to the northwest. This area has not been previously leased for metallic exploration, but there may be potential. A gravel pit is located in Section 14 and there should be some potential. There is no economic oil and gas production in the UP.

Vehicle Access:

Access to parts of compartment blocked by private land owners.

Survey Needs:

None.

Recreational Facilities and Opportunities:

Fire Protection:

Additional Compartment Information:

The following reports from the Inventory are attached:

Total Acres by Cover Type and Age Class
Cover Type by Harvest Method
Proposed Treatments – No Limiting Factors
Proposed Treatments – With Limiting Factors
Stand Details (Forested and Nonforested)
Dedicated and Proposed Special Conservation Areas
Site Condition Details

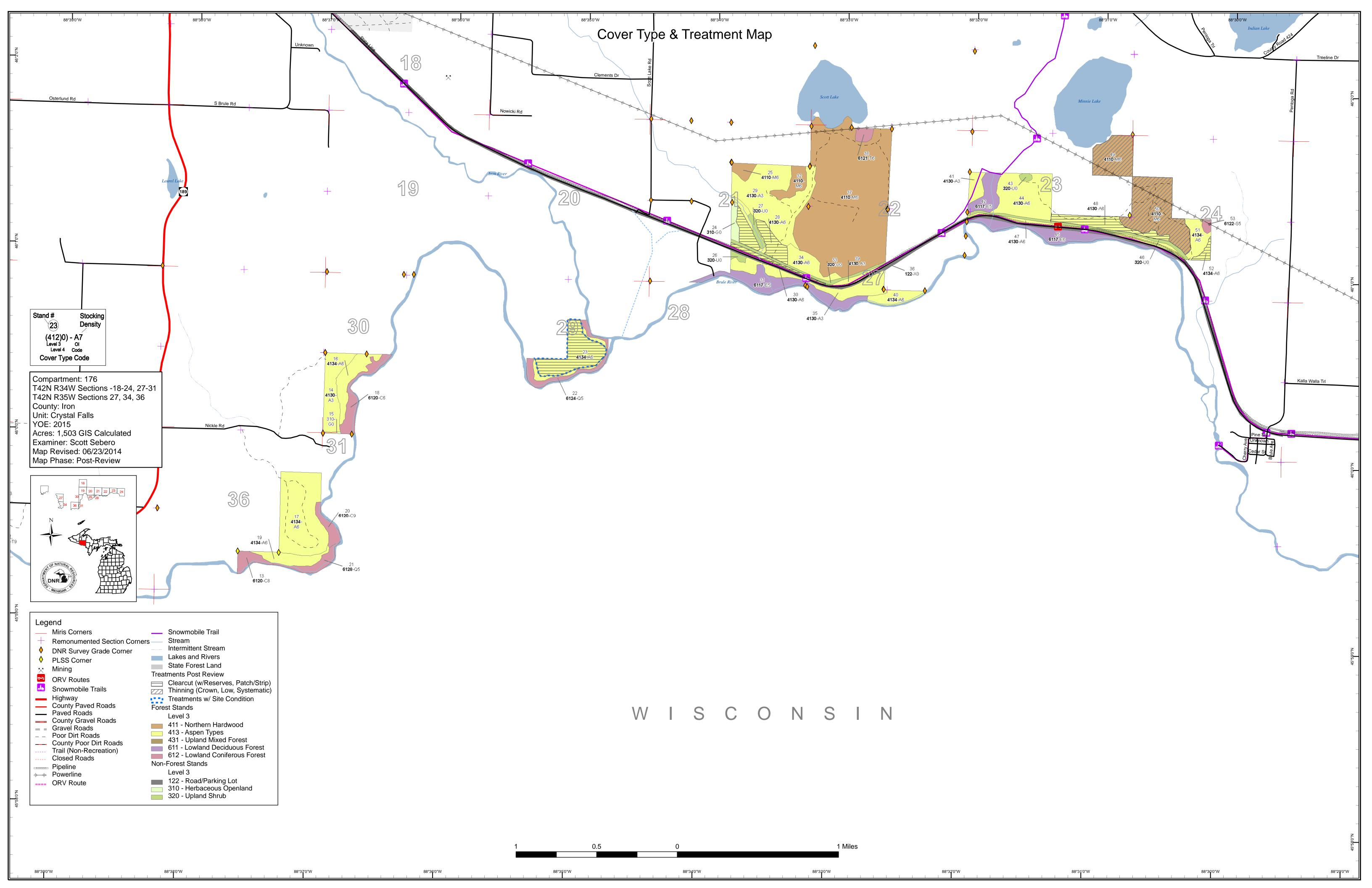
The following information is displayed, where pertinent, on the attached compartment maps:

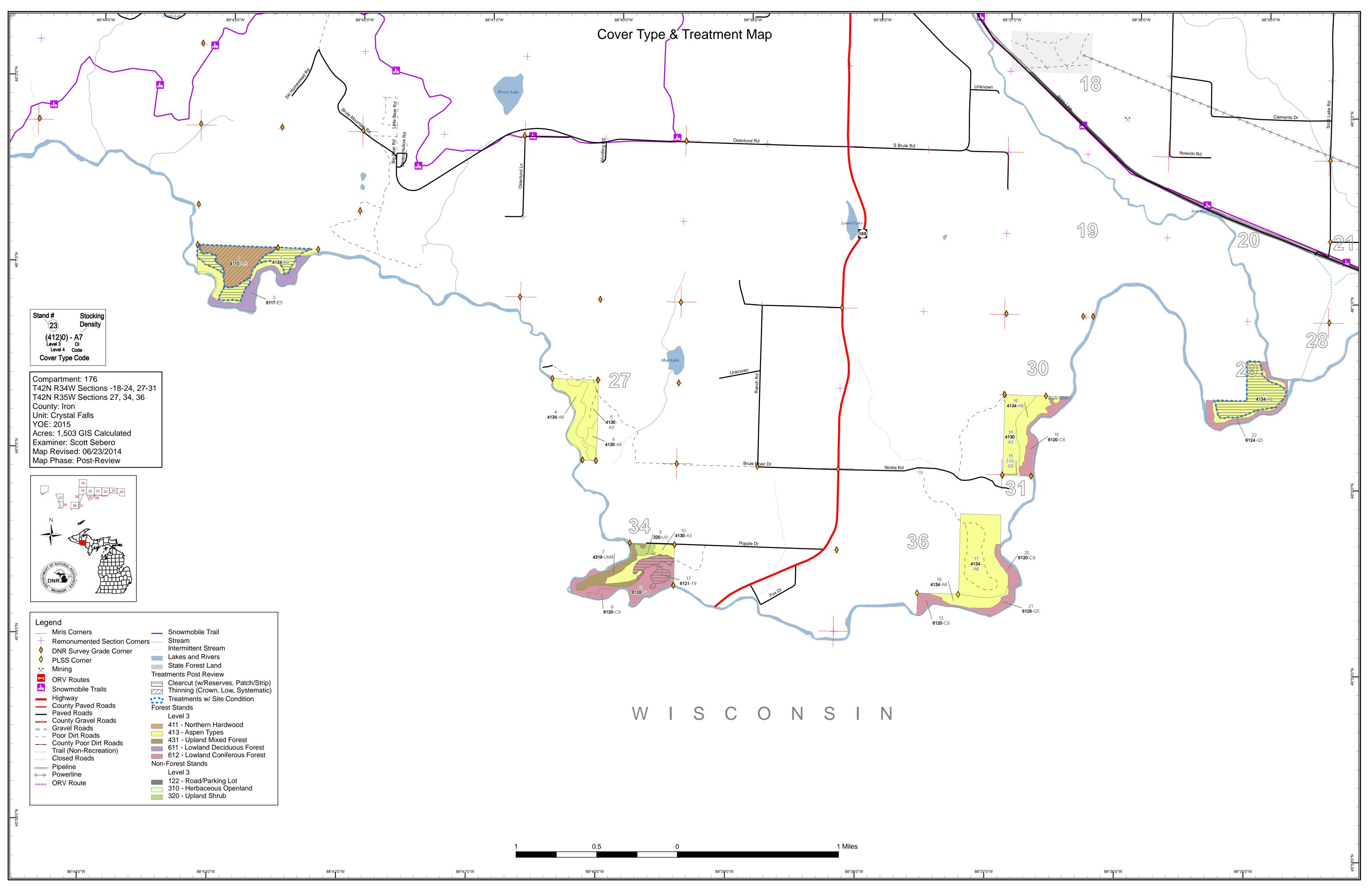
Base feature information, stand boundaries, cover types, and numbers


Proposed treatments

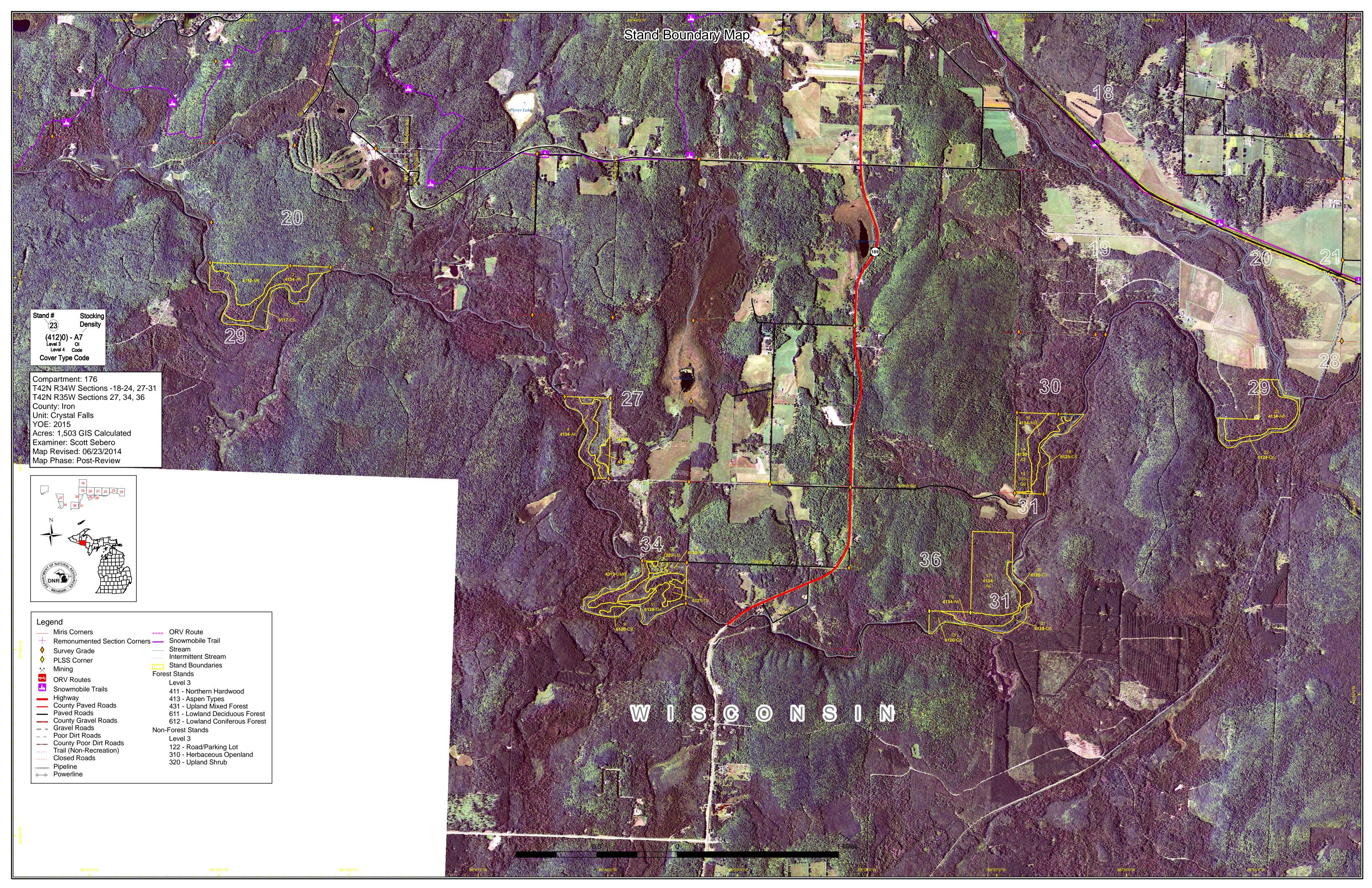
Site condition boundaries

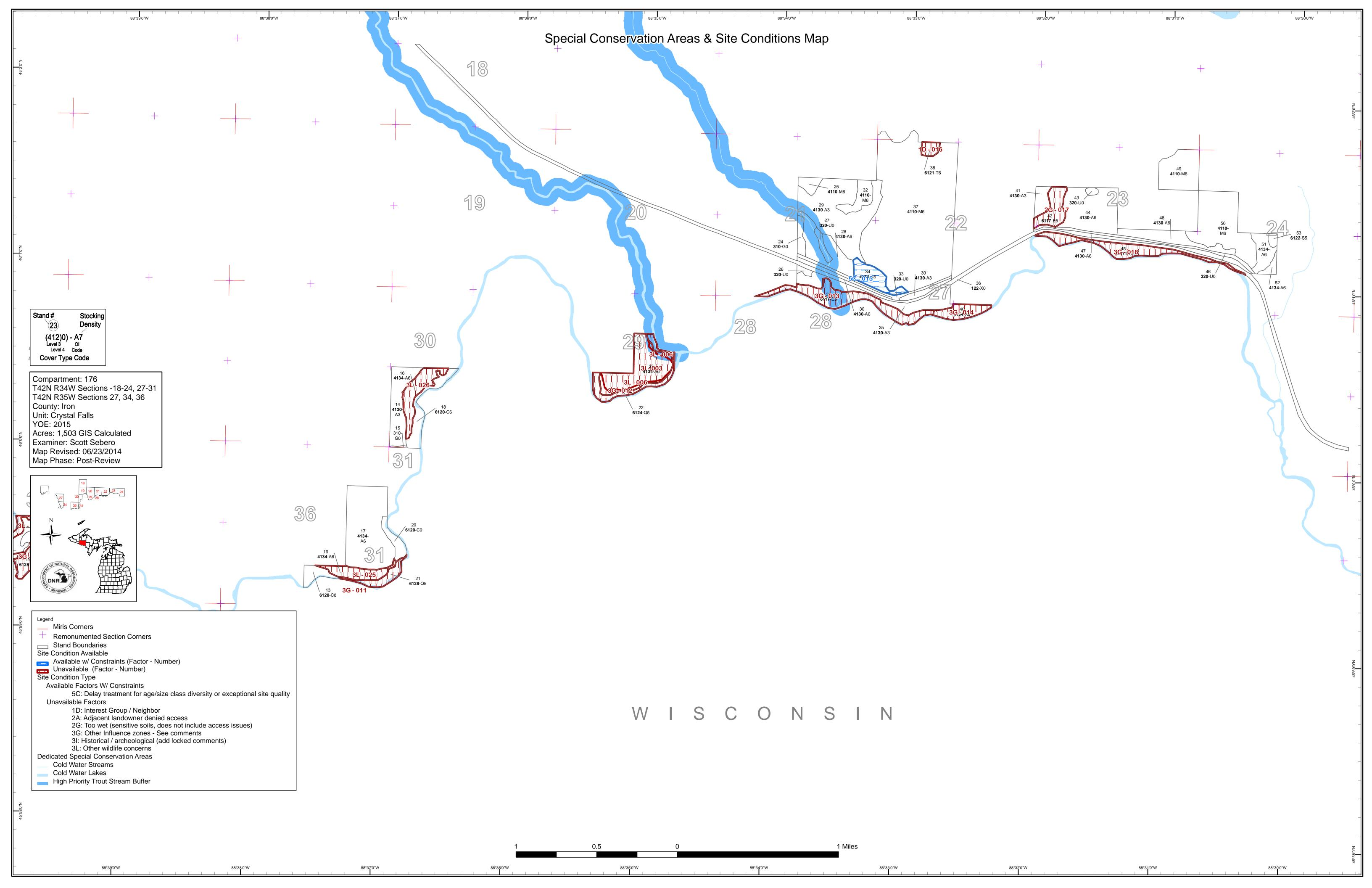
Details on the road access system

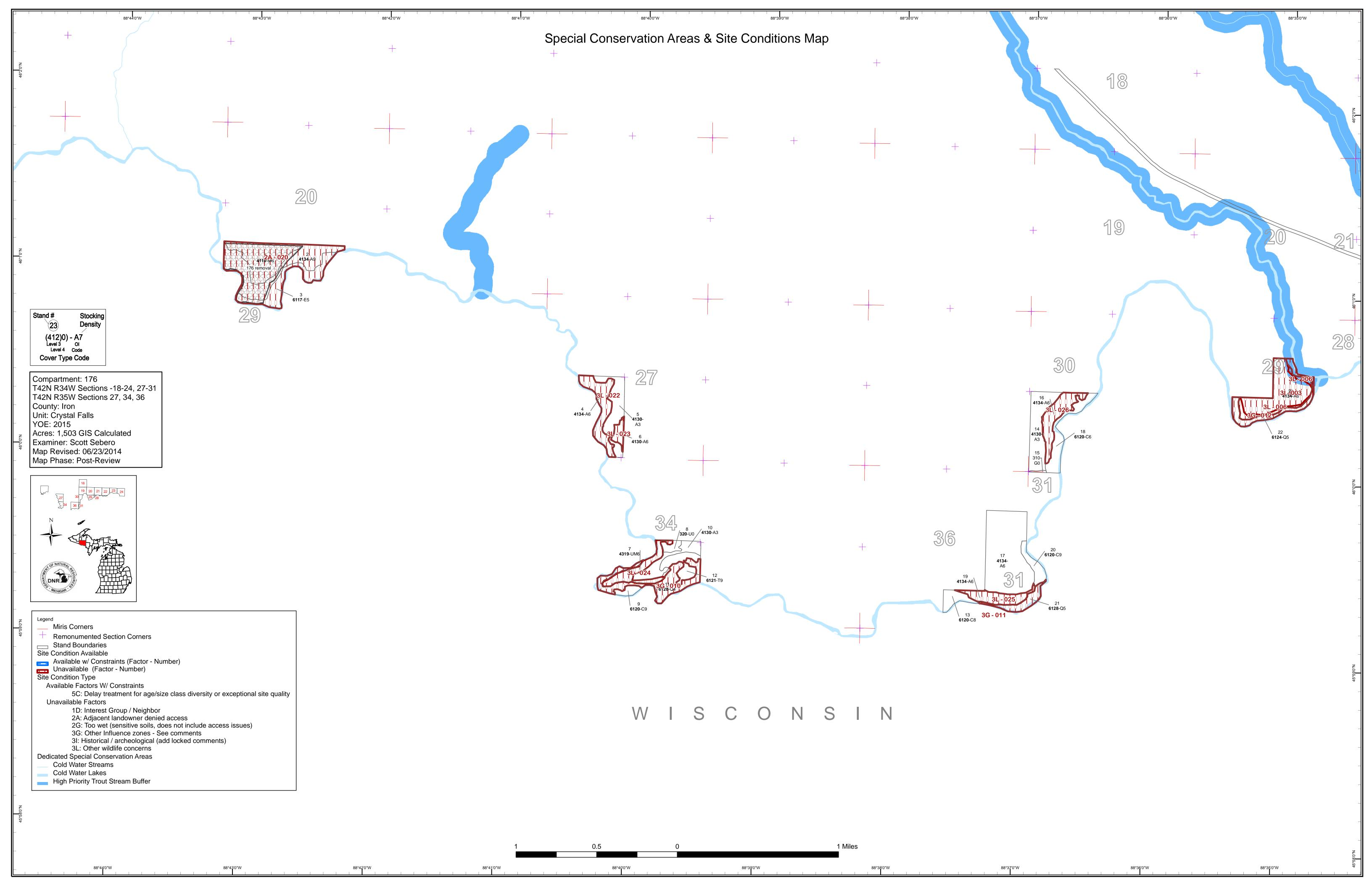


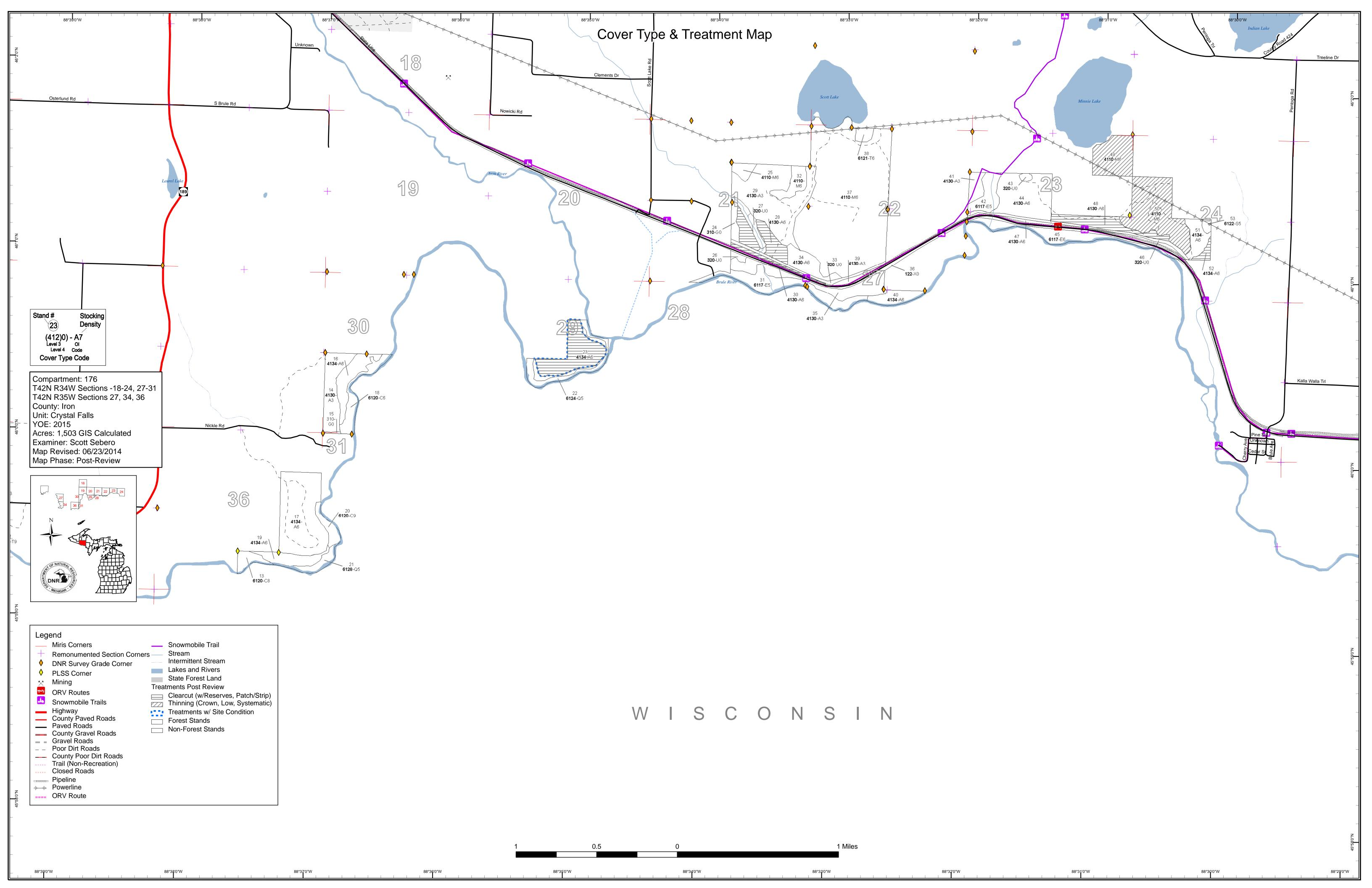


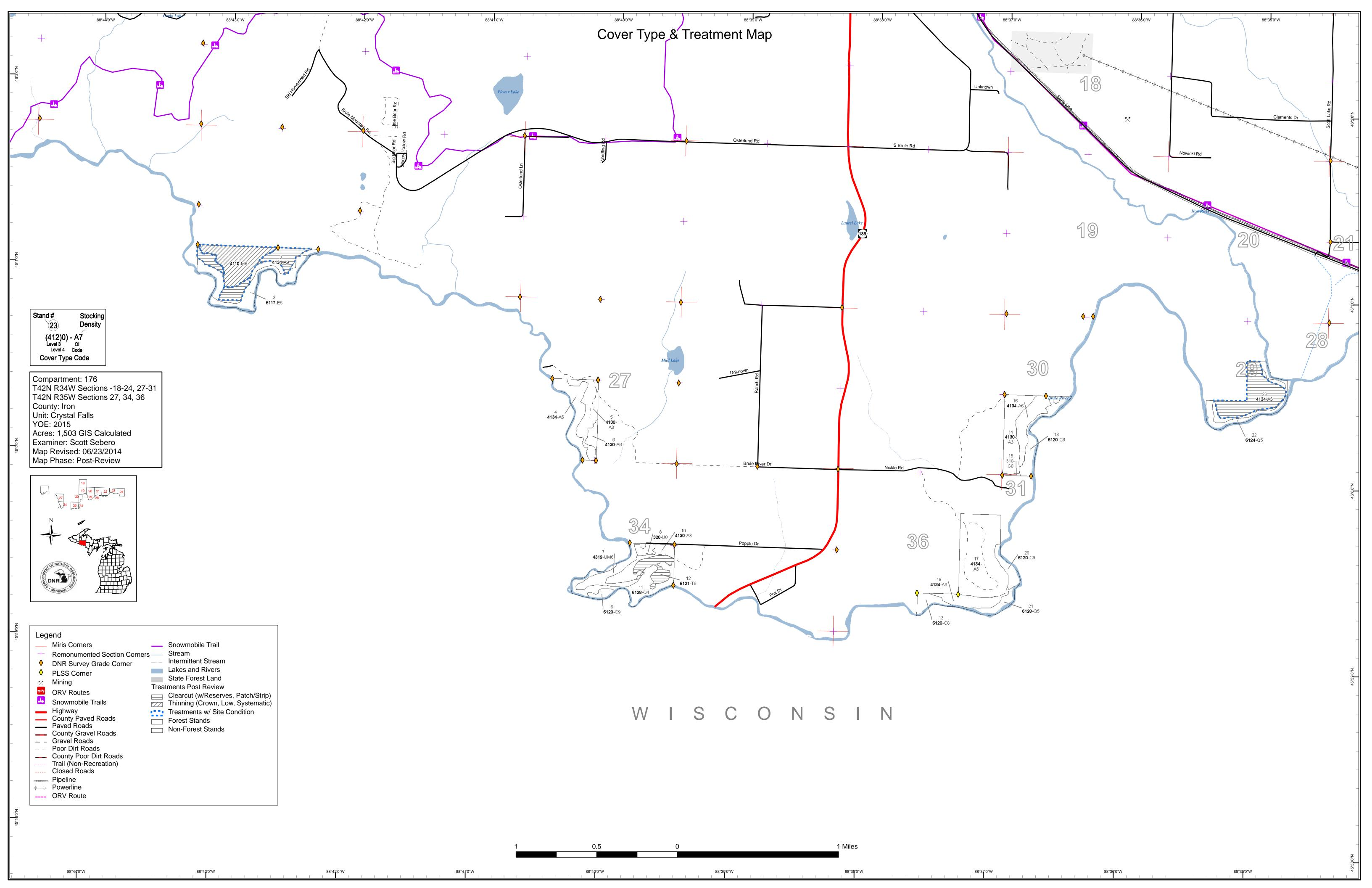












Crystal Falls Mgt. Unit

Scott Sebero : Examiner

Compartment 176 Year of Entry 2015



Age Class

	Hor	A STATE OF THE STA	3/2	\$\\\\\\\\\\\\\\\\\\\\\\\\\\\\\\\\\\\\\		8 / 6	8 19 19 19 19 19 19 19 19 19 19 19 19 19	3/8	\$ \ \ \ \ \ \ \ \ \ \ \ \ \ \ \ \ \ \ \	,	\$ 8 8 8 8 8 8 8 8 8 8 8 8 8 8 8 8 8 8 8	\$ /0,	80,20,20,20,20,20,20,20,20,20,20,20,20,20	\$2 \ \\ \\ \\ \\ \\ \\ \\ \\ \\ \\ \\ \\	\$ \ \ \ \ \ \ \ \ \ \ \ \ \ \ \ \ \ \ \	\$ \ \ \ \ \ \ \ \ \ \ \ \ \ \ \ \ \ \ \	IN A	Jrod Jrod	See Lo
Aspen	0	206	0	10	0	171	58	0	0	264	0	0	0	0	0	0	0	0	709
Cedar	0	0	0	0	0	0	0	0	0	0	0	43	0	0	0	0	0	0	43
Herbaceous Openland	7	0	0	0	0	0	0	0	0	0	0	0	0	0	0	0	0	0	7
Lowland Conifers	0	0	0	0	0	0	0	0	0	94	0	0	0	0	0	0	0	0	94
Lowland Deciduous	0	0	0	0	0	0	0	0	0	118	0	0	0	0	0	0	0	0	118
Lowland Spruce/Fir	0	0	0	0	0	0	0	0	0	3	0	0	0	0	0	0	0	0	3
Northern Hardwood	0	0	0	0	0	0	0	0	0	452	0	0	0	0	0	0	0	0	452
Tamarack	0	0	0	0	0	0	0	0	0	20	0	0	0	0	0	0	0	0	20
Upland Mixed Forest	0	0	0	0	0	0	0	0	0	19	0	0	0	0	0	0	0	0	19
Upland Shrub	37	0	0	0	0	0	0	0	0	0	0	0	0	0	0	0	0	0	37
Urban	86	0	0	0	0	0	0	0	0	0	0	0	0	0	0	0	0	0	86
Total	130	206	0	10	0	171	58	0	0	970	0	43	0	0	0	0	0	0	1588



Report 2 – Treatment Summary

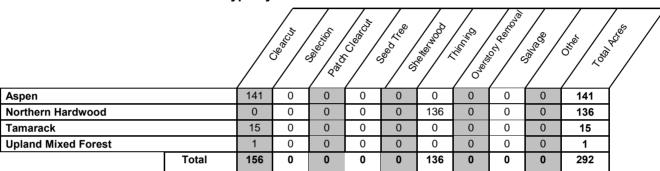
Crystal Falls Mgt. Unit Year of Entry: 2015

Acres of Harvest

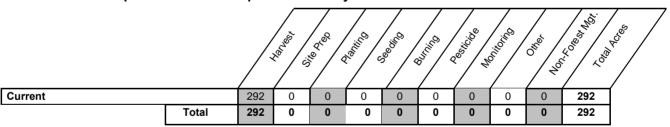
Compartment 176
Total Compartment Acres: 1,503

Commercial Harvest - 180 Harvests with Site Condition - 11 Next Step Harvest - 0 Habitat Cut - 0

Cover Type by Harvest Method



Proposed and Next Step Treatments by Harvest Method



Report 4 -- Treatments

Compartment: 176

Year of Entry: 2015

a n d	Treatment Name	Acres	Stand CoverType	Size Density	Stand Age	BA Range	Treatment Type	Treatment Method	Cover Type Objective	Age Structure	Approval Status
1	12176001-Cut	39.1	4110 - Sugar Maple Association	Poletimber Well	87	111- 140	Harvest	Crown Thinning	411 - Northern Hardwood	Even-Aged	Draft Field Boundary

Prescription Mark hardwood to a BA of 80 using complete marker as guide. Cut all aspen, spruce and balsam with one or more pulpwood stick. No red or

white pine, cedar, hemlock or oak will be cut. Specs:

Next Step Treatments:

Acceptable Regen:

Other Access may be a problem.

Comment:

Proposed Start Date: 10/1 /2014

Site Condition: Denied Access

Even-Aged 12176002-Cut 29.3 4134 - Aspen, Sawtimber 87 51-80 Harvest Clearcut with 4134 - Aspen, **Draft Field** Spruce/Fir Well Retention Spruce/Fir Boundary

Prescription Cut all aspen, mixed hardwood, except oak, spruce, balsam and tamarack with one or more pulpwood sticks. No red or white pine, cedar or

hemlock will be cut. Specs:

Next Step **Treatments:**

<u>Acceptable</u> Regen:

<u>Other</u> Access may be a problem. 300 foot buffer on Brule River. Retention in river buffer. Old next step comments: Regen survey per work

Comment: constructions.

Proposed Start Date: 10/1 /2014

Site Condition: Denied Access

12176007-Cut 4319 - Mixed 85 81-110 Clearcut with 4319 - Mixed Draft Field 0.6 Poletimber Harvest Even-Aged **Upland Forest** Well Retention **Upland Forest** Boundary

Prescription Cut all aspen and mixed hardwood, except oak two inches or larger DBH. cut all spruce, balsam and tamarack with one or more pulpwood Specs: sticks. No red or white pine, cedar or hemlock will be cut.

Next Step

Treatments:

<u>Acceptable</u>

Regen:

Retention in river buffer. Will include Wildlife Div. for line placement during sale setup. Old next step comments: Regen survey per work Other

Comment: constructions

Proposed Start Date: 10/1 /2014

Site Condition: None

12176012-Cut 85 81-110 Clearcut with 6129 - Mixed Draft Field 14.7 6121 - Tamarack Sawtimber Harvest Even-Aged Well Retention Coniferous Boundary Lowland Forest

Prescription Cut all aspen and mixed hardwood, except oak two inches or larger DBH. cut all spruce, balsam and tamarack with one or more pulpwood

sticks. No red or white pine, cedar or hemlock will be cut. Specs:

Next Step

Treatments:

<u>Acceptable</u>

Regen:

Some wetter drains in north part of stand. Will mark out where possible. These marked out areas will serve as retention. Will include Wildlife Other

Comment: Div. in line placement during sale setup. Old next step comments: Regen survey per work constructions.

Proposed Start Date: 10/1 /2014

Site Condition: None

Compartment: 176

Year of Entry: 2015

DNR
Approval
04-4

OF NATURAL

a n d	Treatment Name	Acres	Stand CoverType	Size S Density	Stand Age	BA Range	Treatment Type	Treatment Method	Cover Type Objective	Age Structure	Approval Status
23	12176023-Cut	43.6	4134 - Aspen, Spruce/Fir	Poletimber Well	87	81-110	Harvest	Clearcut with Retention	4134 - Aspen, Spruce/Fir	Even-Aged	Draft Field Boundary

Prescription Cut all aspen and mixed hardwood, except oak two inches or larger DBH. cut all spruce, balsam and tamarack with one or more pulpwood sticks. No red or white pine, cedar or hemlock will be cut. Specs:

Next Step

S

Treatments:

<u>Acceptable</u> Regen:

Other 300 foot buffer on Iron River. Buffer on Brule River will be between existing two track road and river. Retention in river buffer. Will need arch

survey before any field work. Old next step comments: Regen survey per work constructions. Comment:

Proposed Start Date: 10/1 /2014

Site Condition: Historical/Archaeological

4130 - Aspen 413 - Aspen Even-Aged 12176028-Cut 14.9 Poletimber 55 81-110 Harvest Clearcut with **Draft Field** Well Retention Boundary

Prescription Cut all aspen and mixed hardwood, except oak two inches or larger DBH. cut all spruce, balsam and tamarack with one or more pulpwood

sticks. No red or white pine, cedar or hemlock will be cut. Specs:

Next Step **Treatments:**

<u>Acceptable</u>

Regen:

Other Undivided interest. Saw hawk nest during inventory. Will buffer nest. 100 foot buffer on Olson Creek. Retention in creek buffer. Old next step comments: Regen survey per work constructions. Comment:

Proposed Start Date: 10/1 /2014

Site Condition: None

28 12176028-Cut 4130 - Aspen Poletimber 55 81-110 Clearcut with Draft Field 11.3 413 - Aspen Even-Aged Harvest west Well Retention Boundary

Prescription Cut all aspen and mixed hardwood, except oak two inches or larger DBH. cut all spruce, balsam and tamarack with one or more pulpwood sticks. No red or white pine, cedar or hemlock will be cut. Specs:

Next Step

Treatments:

Acceptable

Regen:

Undivided interest. Saw hawk nest during inventory. Will buffer nest. Retention along drain in stand 27. Old next step comments: Regen Other Comment: survey per work constructions.

Proposed Start Date: 10/1 /2014

Site Condition: None

Poletimber 55 81-110 Clearcut with Draft Field 30 12176030-Cut 7.0 4130 - Aspen Harvest 413 - Aspen Even-Aged Well Retention Boundary

Prescription Cut all aspen and mixed hardwood, except oak two inches or larger DBH. cut all spruce, balsam and tamarack with one or more pulpwood

Specs: sticks. No red or white pine, cedar or hemlock will be cut.

Next Step **Treatments:**

<u>Acceptable</u> Regen:

Other Undivided interest. Retention will be the same area used in stand 28. Stands only separated by powerline. Old next step comments: Regen

survey per work constructions. Comment:

Proposed Start Date: 10/1 /2014

Site Condition: None



Compartment: 176

Year of Entry: 2015

a n d	Treatment Name	Acres	Stand CoverType		Stand Age	BA Range	Treatment Type	Treatment Method	Cover Type Objective	Age Structure	Approval Status
48	12176048-Cut	30.6	4130 - Aspen	Poletimber Well	88	81-110	Harvest	Clearcut with Retention	413 - Aspen	Even-Aged	Draft Field Boundary

Prescription Cut all aspen and mixed hardwood, except oak two inches or larger DBH. cut all spruce, balsam and tamarack with one or more pulpwood sticks. No red or white pine, cedar or hemlock will be cut. Specs:

Next Step

Treatments:

Acceptable Regen:

Other retention will be on steep hill and low area in the south central part of stand. Protect seeps and drains. Old next step comments: Regen survey

Comment: per work constructions.

Proposed Start Date: 10/1 /2014

Site Condition: None

12176049-Cut 34.7 4110 - Sugar Maple Poletimber 111-Harvest Crown Thinning 411 - Northern **Draft Field** Association 140 Hardwood Boundary Well

Prescription Mark hardwood to a BA of 80 using complete marker as guide. Cut all aspen, spruce and balsam with one or more pulpwood stick. No red or

white pine, cedar, hemlock or oak will be cut. Specs:

Next Step **Treatments:**

Acceptable

Regen:

Other Comment:

Proposed Start Date: 10/1 /2014

Site Condition: None

12176050-Cut 62.2 4110 - Sugar Maple Poletimber 411 - Northern Draft Field 111-Harvest Crown Thinning Even-Aged Association 140 Boundary

Prescription Mark hardwood to a BA of 80 using complete marker as guide. Cut all aspen, spruce and balsam with one or more pulpwood stick. No red or Specs: white pine, cedar, hemlock or oak will be cut.

Next Step

Treatments:

<u>Acceptable</u>

Regen:

Other

Comment:

Proposed Start Date: 10/1 /2014

Site Condition: None

12176052-Cut 88 81-110 Clearcut with Draft Field 4.1 4134 - Aspen, Poletimber Harvest 4134 - Aspen, Even-Aged Spruce/Fir Well Retention Spruce/Fir Boundary

Prescription Cut all aspen and mixed hardwood, except oak two inches or larger DBH. cut all spruce, balsam and tamarack with one or more pulpwood

Specs: sticks. No red or white pine, cedar or hemlock will be cut.

Next Step Treatments:

<u>Acceptable</u> Regen:

Other

Retention will be in a couple small wet spots anlong east side of stand. Old next step comments: Regen survey per work constructions.

Comment

Proposed Start Date: 10/1 /2014

Site Condition: None

Crystal Falls Mgt. Unit

Report 4 -- Treatments

Compartment: 176
Year of Entry: 2015

DNR DRACHIGAN

Approval

S t a

n Treatment Acres Stand Size Stand BA Treatment Tr d Name CoverType Density Age Range Type I

Treatment Cover Type Method Objective

Age Approva Structure Status

Total Treatment

Acreage Proposed: 292.0

Crystal Falls Mgt. Unit Scott Sebero : Examiner Compartment: 176
Year of Entry: 2015

Dominant Site Conditions

	2A	2G	3G	31	3L	5C
Aspen	49		15	87	86	19
Cedar						
Herbaceous Openland						
Lowland Conifers			93		0	
Lowland Deciduous	26	18	74			
Lowland Spruce/Fir						
Northern Hardwood	39					
Tamarack						
Upland Mixed Forest					17	
Upland Shrub						
Urban						
Total Forested Acres	114	18	181	87	103	19
Relative Percent		-	-	-		

*Due to limitations in the current Site Conditions Analysis tool, all nonforested acres are considered available. Future development will enable analysis of nonforested types.

Site No.	Dominant Site Cond Availability	Dominant Site Condition	Acres	Other Site Condition	Other Site Condition	Other Site Condition	Other Site Condition
3	Unavailable	3I: Historical / archeological (add locked comments)	44	Unspecified	Unspecified	Unspecified	Unspecified
	Comments: Needs arch survey.						
6	Unavailable	3L: Other wildlife concerns	8	3I: Historical / archeological (add locked comments)	2B: Unknown if access through adjacent landowner(s) is possible	Unspecified	Unspecified
	Comments:						
ı							

Crystal Falls Mgt. Unit

Scott Sebero : Examiner

10	Unavailable	3G: Other Influence zones - See comments	33	2G: Too wet (sensitive soils, does not include access issues)	Unspecified	Unspecified	Unspecified
	Comments: Wet lowland type I	ow volume cedar/tag alder bord	ering B	rule River.			
11	Unavailable	3G: Other Influence zones - See comments	11	2G: Too wet (sensitive soils, does not include access issues)	Unspecified	Unspecified	Unspecified
	Comments: Wet cedar/tag alde	er lowland bordering Brule River	-				
12	Unavailable	3G: Other Influence zones - See comments	17	2G: Too wet (sensitive soils, does not include access issues)	Unspecified	Unspecified	Unspecified
	Comments: Wet lowland type b	pordering Brule River.					
13	Unavailable	3G: Other Influence zones - See comments	43	2G: Too wet (sensitive soils, does not include access issues)	Unspecified	Unspecified	Unspecified
	Comments: Wet lowland type b	oordering Brule River.					
14	Unavailable	3G: Other Influence zones - See comments	15	1C: Other dept or div proc/practices	Unspecified	Unspecified	Unspecified
	Comments: Most of stand is a	buffer for the Brule River. Rema	ainder (of stand is in the 100 year floo	od plain and Fish Division	n has asked to not harvest	in this area.
15	Available	5C: Delay treatment for age/size class diversity or exceptional site quality	19	Unspecified	Unspecified	Unspecified	Unspecified
	Comments: Hold for ten years.	Trees are in good shape and a	ıre sma	all diameter.			

Crystal Falls Mgt. Unit

Scott Sebero : Examiner

16	Unavailable	1D: Interest Group / Neighbor	5	3D: Recreational / Scenic values	Unspecified	Unspecified	Unspecified
	Comments: Undivided interest.	Neighbor would see cut from	Scott La	ake. Stand still in fairly good	shape. Low acre stand.	May consider cutting in future.	
17	Unavailable	2G: Too wet (sensitive soils, does not include access issues)	18	4A: No Markets Available for these Forest Products	Unspecified	Unspecified	Unspecified
	Comments: Very wet stand with	n low volumes of poor quality tr	ees.				
18	Unavailable	3G: Other Influence zones - See comments	31	2G: Too wet (sensitive soils, does not include access issues)	Unspecified	Unspecified	Unspecified
	Comments:						
20	Unavailable	2A: Adjacent landowner denied access	114	Unspecified	Unspecified	Unspecified	Unspecified
	Comments: access denied in 2	010.					
22	Unavailable	3L: Other wildlife concerns	26	Unspecified	Unspecified	Unspecified	Unspecified
	Comments: Travel corridor.						
23	Unavailable	3L: Other wildlife concerns	5	Unspecified	Unspecified	Unspecified	Unspecified
	Comments: Didn't want it cut.						
	Didn't want it cut.						

Report	5 –	Site	Con	ditions
--------	------------	-------------	-----	---------

Crystal Falls Mgt. Unit

Scott Sebero : Examiner

24	Unavailable	3L: Other wildlife concerns	18	Unspecified	Unspecified	Unspecified	Unspecified
	comments: ravel Corridor.						
25	Unavailable	3L: Other wildlife concerns	17	3E: Easement / lease, non-military (e.g Consumers Power red pine, etc)	Unspecified	Unspecified	Unspecified
	comments: ravel corridor and u	ndivided interest.					
26	Unavailable	3L: Other wildlife concerns	23	Unspecified	Unspecified	Unspecified	Unspecified
	comments: ravel corridor.						

Crystal Falls Mgt. Unit Scott Sebero : Examiner Compartment: 176
Year of Entry: 2015

Dominant Site Conditions

	2A	2G	3G	31	3L	5C
Aspen	49		15	87	86	19
Cedar						
Herbaceous Openland						
Lowland Conifers			93		0	
Lowland Deciduous	26	18	74			
Lowland Spruce/Fir						
Northern Hardwood	39					
Tamarack						
Upland Mixed Forest					17	
Upland Shrub						
Urban						
Total Forested Acres	114	18	181	87	103	19
Relative Percent		-	-	-		

*Due to limitations in the current Site Conditions Analysis tool, all nonforested acres are considered available. Future development will enable analysis of nonforested types.

Site No.	Dominant Site Cond Availability	Dominant Site Condition	Acres	Other Site Condition	Other Site Condition	Other Site Condition	Other Site Condition
3	Unavailable	3I: Historical / archeological (add locked comments)	44	Unspecified	Unspecified	Unspecified	Unspecified
	Comments: Needs arch survey.						
6	Unavailable	3L: Other wildlife concerns	8	3I: Historical / archeological (add locked comments)	2B: Unknown if access through adjacent landowner(s) is possible	Unspecified	Unspecified
	Comments:						
ı							

Crystal Falls Mgt. Unit

Scott Sebero : Examiner

10	Unavailable	3G: Other Influence zones - See comments	33	2G: Too wet (sensitive soils, does not include access issues)	Unspecified	Unspecified	Unspecified
	Comments: Wet lowland type I	ow volume cedar/tag alder bord	ering B	rule River.			
11	Unavailable	3G: Other Influence zones - See comments	11	2G: Too wet (sensitive soils, does not include access issues)	Unspecified	Unspecified	Unspecified
	Comments: Wet cedar/tag alde	er lowland bordering Brule River	-				
12	Unavailable	3G: Other Influence zones - See comments	17	2G: Too wet (sensitive soils, does not include access issues)	Unspecified	Unspecified	Unspecified
	Comments: Wet lowland type b	pordering Brule River.					
13	Unavailable	3G: Other Influence zones - See comments	43	2G: Too wet (sensitive soils, does not include access issues)	Unspecified	Unspecified	Unspecified
	Comments: Wet lowland type b	oordering Brule River.					
14	Unavailable	3G: Other Influence zones - See comments	15	1C: Other dept or div proc/practices	Unspecified	Unspecified	Unspecified
	Comments: Most of stand is a	buffer for the Brule River. Rema	ainder (of stand is in the 100 year floo	od plain and Fish Division	n has asked to not harvest	in this area.
15	Available	5C: Delay treatment for age/size class diversity or exceptional site quality	19	Unspecified	Unspecified	Unspecified	Unspecified
	Comments: Hold for ten years.	Trees are in good shape and a	ıre sma	all diameter.			

Crystal Falls Mgt. Unit

Scott Sebero : Examiner

16	Unavailable	1D: Interest Group / Neighbor	5	3D: Recreational / Scenic values	Unspecified	Unspecified	Unspecified
	Comments: Undivided interest.	Neighbor would see cut from	Scott La	ake. Stand still in fairly good	shape. Low acre stand.	May consider cutting in future.	
17	Unavailable	2G: Too wet (sensitive soils, does not include access issues)	18	4A: No Markets Available for these Forest Products	Unspecified	Unspecified	Unspecified
	Comments: Very wet stand with	n low volumes of poor quality tr	ees.				
18	Unavailable	3G: Other Influence zones - See comments	31	2G: Too wet (sensitive soils, does not include access issues)	Unspecified	Unspecified	Unspecified
	Comments:						
20	Unavailable	2A: Adjacent landowner denied access	114	Unspecified	Unspecified	Unspecified	Unspecified
	Comments: access denied in 2	010.					
22	Unavailable	3L: Other wildlife concerns	26	Unspecified	Unspecified	Unspecified	Unspecified
	Comments: Travel corridor.						
23	Unavailable	3L: Other wildlife concerns	5	Unspecified	Unspecified	Unspecified	Unspecified
	Comments: Didn't want it cut.						
	Didn't want it cut.						

Crystal Falls Mgt. Unit

Scott Sebero : Examiner

24	Unavailable	3L: Other wildlife concerns	18	Unspecified	Unspecified	Unspecified	Unspecified
	comments: ravel Corridor.						
25	Unavailable	3L: Other wildlife concerns	17	3E: Easement / lease, non-military (e.g Consumers Power red pine, etc)	Unspecified	Unspecified	Unspecified
	comments: ravel corridor and u	ndivided interest.					
26	Unavailable	3L: Other wildlife concerns	23	Unspecified	Unspecified	Unspecified	Unspecified
	comments: ravel corridor.						

Crystal Falls Mgt. Unit Scott Sebero : Examiner Compartment: 176
Year of Entry: 2015

Dominant Site Conditions

	2A	2G	3G	31	3L	5C
Aspen	49		15	87	86	19
Cedar						
Herbaceous Openland						
Lowland Conifers			93		0	
Lowland Deciduous	26	18	74			
Lowland Spruce/Fir						
Northern Hardwood	39					
Tamarack						
Upland Mixed Forest					17	
Upland Shrub						
Urban						
Total Forested Acres	114	18	181	87	103	19
Relative Percent		-	-	-		

*Due to limitations in the current Site Conditions Analysis tool, all nonforested acres are considered available. Future development will enable analysis of nonforested types.

Site No.	Dominant Site Cond Availability	Dominant Site Condition	Acres	Other Site Condition	Other Site Condition	Other Site Condition	Other Site Condition
3	Unavailable	3I: Historical / archeological (add locked comments)	44	Unspecified	Unspecified	Unspecified	Unspecified
	Comments: Needs arch survey.						
6	Unavailable	3L: Other wildlife concerns	8	3I: Historical / archeological (add locked comments)	2B: Unknown if access through adjacent landowner(s) is possible	Unspecified	Unspecified
	Comments:						
ı							

Crystal Falls Mgt. Unit

Scott Sebero : Examiner

10	Unavailable	3G: Other Influence zones - See comments	33	2G: Too wet (sensitive soils, does not include access issues)	Unspecified	Unspecified	Unspecified
	Comments: Wet lowland type I	ow volume cedar/tag alder bord	ering B	rule River.			
11	Unavailable	3G: Other Influence zones - See comments	11	2G: Too wet (sensitive soils, does not include access issues)	Unspecified	Unspecified	Unspecified
	Comments: Wet cedar/tag alde	er lowland bordering Brule River	-				
12	Unavailable	3G: Other Influence zones - See comments	17	2G: Too wet (sensitive soils, does not include access issues)	Unspecified	Unspecified	Unspecified
	Comments: Wet lowland type b	pordering Brule River.					
13	Unavailable	3G: Other Influence zones - See comments	43	2G: Too wet (sensitive soils, does not include access issues)	Unspecified	Unspecified	Unspecified
	Comments: Wet lowland type b	oordering Brule River.					
14	Unavailable	3G: Other Influence zones - See comments	15	1C: Other dept or div proc/practices	Unspecified	Unspecified	Unspecified
	Comments: Most of stand is a	buffer for the Brule River. Rema	ainder (of stand is in the 100 year floo	od plain and Fish Division	n has asked to not harvest	in this area.
15	Available	5C: Delay treatment for age/size class diversity or exceptional site quality	19	Unspecified	Unspecified	Unspecified	Unspecified
	Comments: Hold for ten years.	Trees are in good shape and a	ıre sma	all diameter.			

Crystal Falls Mgt. Unit

Scott Sebero : Examiner

16	Unavailable	1D: Interest Group / Neighbor	5	3D: Recreational / Scenic values	Unspecified	Unspecified	Unspecified
	Comments: Undivided interest.	Neighbor would see cut from	Scott La	ake. Stand still in fairly good	shape. Low acre stand.	May consider cutting in future.	
17	Unavailable	2G: Too wet (sensitive soils, does not include access issues)	18	4A: No Markets Available for these Forest Products	Unspecified	Unspecified	Unspecified
	Comments: Very wet stand with	n low volumes of poor quality tr	ees.				
18	Unavailable	3G: Other Influence zones - See comments	31	2G: Too wet (sensitive soils, does not include access issues)	Unspecified	Unspecified	Unspecified
	Comments:						
20	Unavailable	2A: Adjacent landowner denied access	114	Unspecified	Unspecified	Unspecified	Unspecified
	Comments: access denied in 2	010.					
22	Unavailable	3L: Other wildlife concerns	26	Unspecified	Unspecified	Unspecified	Unspecified
	Comments: Travel corridor.						
23	Unavailable	3L: Other wildlife concerns	5	Unspecified	Unspecified	Unspecified	Unspecified
	Comments: Didn't want it cut.						
	Didn't want it cut.						

Crystal Falls Mgt. Unit

Scott Sebero : Examiner

24	Unavailable	3L: Other wildlife concerns	18	Unspecified	Unspecified	Unspecified	Unspecified
	comments: ravel Corridor.						
25	Unavailable	3L: Other wildlife concerns	17	3E: Easement / lease, non-military (e.g Consumers Power red pine, etc)	Unspecified	Unspecified	Unspecified
	comments: ravel corridor and u	ndivided interest.					
26	Unavailable	3L: Other wildlife concerns	23	Unspecified	Unspecified	Unspecified	Unspecified
	comments: ravel corridor.						

Crystal Falls Mgt. Unit Scott Sebero : Examiner Compartment: 176
Year of Entry: 2015

Dominant Site Conditions

	2A	2G	3G	31	3L	5C
Aspen	49		15	87	86	19
Cedar						
Herbaceous Openland						
Lowland Conifers			93		0	
Lowland Deciduous	26	18	74			
Lowland Spruce/Fir						
Northern Hardwood	39					
Tamarack						
Upland Mixed Forest					17	
Upland Shrub						
Urban						
Total Forested Acres	114	18	181	87	103	19
Relative Percent		-	-	-		

*Due to limitations in the current Site Conditions Analysis tool, all nonforested acres are considered available. Future development will enable analysis of nonforested types.

Site No.	Dominant Site Cond Availability	Dominant Site Condition	Acres	Other Site Condition	Other Site Condition	Other Site Condition	Other Site Condition
3	Unavailable	3I: Historical / archeological (add locked comments)	44	Unspecified	Unspecified	Unspecified	Unspecified
	Comments: Needs arch survey.						
6	Unavailable	3L: Other wildlife concerns	8	3I: Historical / archeological (add locked comments)	2B: Unknown if access through adjacent landowner(s) is possible	Unspecified	Unspecified
	Comments:						
ı							

Crystal Falls Mgt. Unit

Scott Sebero : Examiner

10	Unavailable	3G: Other Influence zones - See comments	33	2G: Too wet (sensitive soils, does not include access issues)	Unspecified	Unspecified	Unspecified
	Comments: Wet lowland type I	ow volume cedar/tag alder bord	ering B	rule River.			
11	Unavailable	3G: Other Influence zones - See comments	11	2G: Too wet (sensitive soils, does not include access issues)	Unspecified	Unspecified	Unspecified
	Comments: Wet cedar/tag alde	er lowland bordering Brule River	-				
12	Unavailable	3G: Other Influence zones - See comments	17	2G: Too wet (sensitive soils, does not include access issues)	Unspecified	Unspecified	Unspecified
	Comments: Wet lowland type b	pordering Brule River.					
13	Unavailable	3G: Other Influence zones - See comments	43	2G: Too wet (sensitive soils, does not include access issues)	Unspecified	Unspecified	Unspecified
	Comments: Wet lowland type b	oordering Brule River.					
14	Unavailable	3G: Other Influence zones - See comments	15	1C: Other dept or div proc/practices	Unspecified	Unspecified	Unspecified
	Comments: Most of stand is a	buffer for the Brule River. Rema	ainder (of stand is in the 100 year floo	od plain and Fish Division	n has asked to not harvest	in this area.
15	Available	5C: Delay treatment for age/size class diversity or exceptional site quality	19	Unspecified	Unspecified	Unspecified	Unspecified
	Comments: Hold for ten years.	Trees are in good shape and a	ıre sma	all diameter.			

Crystal Falls Mgt. Unit

Scott Sebero : Examiner

16	Unavailable	1D: Interest Group / Neighbor	5	3D: Recreational / Scenic values	Unspecified	Unspecified	Unspecified
	Comments: Undivided interest.	Neighbor would see cut from	Scott La	ike. Stand still in fairly good	shape. Low acre stand.	May consider cutting in future.	
17	Unavailable	2G: Too wet (sensitive soils, does not include access issues)	18	4A: No Markets Available for these Forest Products	Unspecified	Unspecified	Unspecified
	Comments: Very wet stand with	n low volumes of poor quality tr	ees.				
18	Unavailable	3G: Other Influence zones - See comments	31	2G: Too wet (sensitive soils, does not include access issues)	Unspecified	Unspecified	Unspecified
	Comments:						
20	Unavailable	2A: Adjacent landowner denied access	114	Unspecified	Unspecified	Unspecified	Unspecified
	Comments: access denied in 2	010.					
22	Unavailable	3L: Other wildlife concerns	26	Unspecified	Unspecified	Unspecified	Unspecified
	Comments: Travel corridor.						
23	Unavailable	3L: Other wildlife concerns	5	Unspecified	Unspecified	Unspecified	Unspecified
	Comments: Didn't want it cut.						

Crystal Falls Mgt. Unit

Scott Sebero : Examiner

24	Unavailable	3L: Other wildlife concerns	18	Unspecified	Unspecified	Unspecified	Unspecified
	comments: ravel Corridor.						
25	Unavailable	3L: Other wildlife concerns	17	3E: Easement / lease, non-military (e.g Consumers Power red pine, etc)	Unspecified	Unspecified	Unspecified
	comments: ravel corridor and u	ndivided interest.					
26	Unavailable	3L: Other wildlife concerns	23	Unspecified	Unspecified	Unspecified	Unspecified
	comments: ravel corridor.						

Crystal Falls Mgt. Unit Scott Sebero : Examiner Compartment: 176
Year of Entry: 2015

Dominant Site Conditions

	2A	2G	3G	31	3L	5C
Aspen	49		15	87	86	19
Cedar						
Herbaceous Openland						
Lowland Conifers			93		0	
Lowland Deciduous	26	18	74			
Lowland Spruce/Fir						
Northern Hardwood	39					
Tamarack						
Upland Mixed Forest					17	
Upland Shrub						
Urban						
Total Forested Acres	114	18	181	87	103	19
Relative Percent		-	-	-		

*Due to limitations in the current Site Conditions Analysis tool, all nonforested acres are considered available. Future development will enable analysis of nonforested types.

Site No.	Dominant Site Cond Availability	Dominant Site Condition	Acres	Other Site Condition	Other Site Condition	Other Site Condition	Other Site Condition
3	Unavailable	3I: Historical / archeological (add locked comments)	44	Unspecified	Unspecified	Unspecified	Unspecified
	Comments: Needs arch survey.						
6	Unavailable	3L: Other wildlife concerns	8	3I: Historical / archeological (add locked comments)	2B: Unknown if access through adjacent landowner(s) is possible	Unspecified	Unspecified
	Comments:						

Crystal Falls Mgt. Unit

Scott Sebero : Examiner

10	Unavailable	3G: Other Influence zones - See comments	33	2G: Too wet (sensitive soils, does not include access issues)	Unspecified	Unspecified	Unspecified
	Comments: Wet lowland type I	ow volume cedar/tag alder bord	ering B	rule River.			
11	Unavailable	3G: Other Influence zones - See comments	11	2G: Too wet (sensitive soils, does not include access issues)	Unspecified	Unspecified	Unspecified
	Comments: Wet cedar/tag alde	er lowland bordering Brule River					
12	Unavailable	3G: Other Influence zones - See comments	17	2G: Too wet (sensitive soils, does not include access issues)	Unspecified	Unspecified	Unspecified
	Comments: Wet lowland type b	oordering Brule River.					
13	Unavailable	3G: Other Influence zones - See comments	43	2G: Too wet (sensitive soils, does not include access issues)	Unspecified	Unspecified	Unspecified
	Comments: Wet lowland type b	oordering Brule River.					
14	Unavailable	3G: Other Influence zones - See comments	15	1C: Other dept or div proc/practices	Unspecified	Unspecified	Unspecified
	Comments: Most of stand is a	buffer for the Brule River. Rema	ainder (of stand is in the 100 year floo	od plain and Fish Division	n has asked to not harvest	in this area.
15	Available	5C: Delay treatment for age/size class diversity or exceptional site quality	19	Unspecified	Unspecified	Unspecified	Unspecified
	Comments: Hold for ten years.	Trees are in good shape and a	re sma	all diameter.			

Crystal Falls Mgt. Unit

Scott Sebero : Examiner

16	Unavailable	1D: Interest Group / Neighbor	5	3D: Recreational / Scenic values	Unspecified	Unspecified	Unspecified
	Comments: Undivided interest.	Neighbor would see cut from	Scott La	ike. Stand still in fairly good	shape. Low acre stand.	May consider cutting in future.	
17	Unavailable	2G: Too wet (sensitive soils, does not include access issues)	18	4A: No Markets Available for these Forest Products	Unspecified	Unspecified	Unspecified
	Comments: Very wet stand with	n low volumes of poor quality tr	ees.				
18	Unavailable	3G: Other Influence zones - See comments	31	2G: Too wet (sensitive soils, does not include access issues)	Unspecified	Unspecified	Unspecified
	Comments:						
20	Unavailable	2A: Adjacent landowner denied access	114	Unspecified	Unspecified	Unspecified	Unspecified
	Comments: access denied in 2	010.					
22	Unavailable	3L: Other wildlife concerns	26	Unspecified	Unspecified	Unspecified	Unspecified
	Comments: Travel corridor.						
23	Unavailable	3L: Other wildlife concerns	5	Unspecified	Unspecified	Unspecified	Unspecified
	Comments: Didn't want it cut.						

Crystal Falls Mgt. Unit

Scott Sebero : Examiner

24	Unavailable	3L: Other wildlife concerns	18	Unspecified	Unspecified	Unspecified	Unspecified
	comments: ravel Corridor.						
25	Unavailable	3L: Other wildlife concerns	17	3E: Easement / lease, non-military (e.g Consumers Power red pine, etc)	Unspecified	Unspecified	Unspecified
	comments: ravel corridor and u	ndivided interest.					
26	Unavailable	3L: Other wildlife concerns	23	Unspecified	Unspecified	Unspecified	Unspecified
	comments: ravel corridor.						

Compartment: 176
Year of Entry: 2015

Dominant Site Conditions

	2A	2G	3G	31	3L	5C
Aspen	49		15	87	86	19
Cedar						
Herbaceous Openland						
Lowland Conifers			93		0	
Lowland Deciduous	26	18	74			
Lowland Spruce/Fir						
Northern Hardwood	39					
Tamarack						
Upland Mixed Forest					17	
Upland Shrub						
Urban						
Total Forested Acres	114	18	181	87	103	19
Relative Percent		-	-	-	-	

Dominant Site Cond Availability	Dominant Site Condition	Acres	Other Site Condition	Other Site Condition	Other Site Condition	Other Site Condition
Unavailable	3I: Historical / archeological (add locked comments)	44	Unspecified	Unspecified	Unspecified	Unspecified
Comments: Needs arch survey.						
Unavailable	3L: Other wildlife concerns	8	3I: Historical / archeological (add locked comments)	2B: Unknown if access through adjacent landowner(s) is possible	Unspecified	Unspecified
Comments:						
	Unavailability Unavailable Comments: Needs arch survey. Unavailable	Unavailable	Unavailable	Unavailable 3I: Historical / archeological (add locked comments) Comments: Needs arch survey. Unavailable 3L: Other wildlife concerns 8 3I: Historical / archeological (add locked comments)	Unavailable 31: Historical / archeological (add locked comments) Comments: Needs arch survey. Unavailable 31: Other wildlife concerns 8 31: Historical / archeological (add locked comments) 2B: Unknown if access through adjacent landowner(s) is possible	Unavailable 31: Historical / archeological (add locked comments) Unavailable 31: Historical / archeological (add locked comments) Comments: Needs arch survey. Unavailable 31: Other wildlife concerns 8 31: Historical / archeological (add locked comments) 2B: Unknown if access through adjacent landowner(s) is possible

Crystal Falls Mgt. Unit

Scott Sebero : Examiner

10	Unavailable	3G: Other Influence zones - See comments	33	2G: Too wet (sensitive soils, does not include access issues)	Unspecified	Unspecified	Unspecified
	Comments: Wet lowland type l	ow volume cedar/tag alder bord	ering B	rule River.			
11	Unavailable	3G: Other Influence zones - See comments	11	2G: Too wet (sensitive soils, does not include access issues)	Unspecified	Unspecified	Unspecified
	Comments: Wet cedar/tag alde	er lowland bordering Brule River					
12	Unavailable	3G: Other Influence zones - See comments	17	2G: Too wet (sensitive soils, does not include access issues)	Unspecified	Unspecified	Unspecified
	Comments: Wet lowland type b	pordering Brule River.					
13	Unavailable	3G: Other Influence zones - See comments	43	2G: Too wet (sensitive soils, does not include access issues)	Unspecified	Unspecified	Unspecified
	Comments: Wet lowland type b	pordering Brule River.					
14	Unavailable	3G: Other Influence zones - See comments	15	1C: Other dept or div proc/practices	Unspecified	Unspecified	Unspecified
	Comments: Most of stand is a	buffer for the Brule River. Rema	ainder (of stand is in the 100 year flo	od plain and Fish Division	n has asked to not harvest	in this area.
15	Available	5C: Delay treatment for age/size class diversity or exceptional site quality	19	Unspecified	Unspecified	Unspecified	Unspecified
	Comments: Hold for ten years.	Trees are in good shape and a	re sma	ıll diameter.			

Crystal Falls Mgt. Unit

Scott Sebero : Examiner

16	Unavailable	1D: Interest Group / Neighbor	5	3D: Recreational / Scenic values	Unspecified	Unspecified	Unspecified
	Comments: Undivided interest.	Neighbor would see cut from	Scott La	ke. Stand still in fairly good	shape. Low acre stand.	May consider cutting in fut	ure.
17	Unavailable	2G: Too wet (sensitive soils, does not include access issues)	18	4A: No Markets Available for these Forest Products	Unspecified	Unspecified	Unspecified
	Comments: Very wet stand with	n low volumes of poor quality tr	ees.				
18	Unavailable	3G: Other Influence zones - See comments	31	2G: Too wet (sensitive soils, does not include access issues)	Unspecified	Unspecified	Unspecified
	Comments:						
20	Unavailable	2A: Adjacent landowner denied access	114	Unspecified	Unspecified	Unspecified	Unspecified
	Comments: access denied in 20	010.					
22	Unavailable	3L: Other wildlife concerns	26	Unspecified	Unspecified	Unspecified	Unspecified
	Comments: Travel corridor.						
23	Unavailable	3L: Other wildlife concerns	5	Unspecified	Unspecified	Unspecified	Unspecified
	Comments: Didn't want it cut.						

Crystal Falls Mgt. Unit

Scott Sebero : Examiner

24	Unavailable	3L: Other wildlife concerns	18	Unspecified	Unspecified	Unspecified	Unspecified
	Comments: Fravel Corridor.						
25	Unavailable	3L: Other wildlife concerns	17	3E: Easement / lease, non-military (e.g Consumers Power red pine, etc)	Unspecified	Unspecified	Unspecified
	Comments: Fravel corridor and u	ndivided interest.					
26	Unavailable	3L: Other wildlife concerns	23	Unspecified	Unspecified	Unspecified	Unspecified
	Comments: ravel corridor.						

Compartment: 176
Year of Entry: 2015

Dominant Site Conditions

	2A	2G	3G	31	3L	5C
Aspen	49		15	87	86	19
Cedar						
Herbaceous Openland						
Lowland Conifers			93		0	
Lowland Deciduous	26	18	74			
Lowland Spruce/Fir						
Northern Hardwood	39					
Tamarack						
Upland Mixed Forest					17	
Upland Shrub						
Urban						
Total Forested Acres	114	18	181	87	103	19
Relative Percent		-	-	-	-	

Dominant Site Cond Availability	Dominant Site Condition	Acres	Other Site Condition	Other Site Condition	Other Site Condition	Other Site Condition
Unavailable	3I: Historical / archeological (add locked comments)	44	Unspecified	Unspecified	Unspecified	Unspecified
Comments: Needs arch survey.						
Unavailable	3L: Other wildlife concerns	8	3I: Historical / archeological (add locked comments)	2B: Unknown if access through adjacent landowner(s) is possible	Unspecified	Unspecified
Comments:						
	Unavailability Unavailable Comments: Needs arch survey. Unavailable	Unavailable	Unavailable	Unavailable 3I: Historical / archeological (add locked comments) Comments: Needs arch survey. Unavailable 3L: Other wildlife concerns 8 3I: Historical / archeological (add locked comments)	Unavailable 31: Historical / archeological (add locked comments) Comments: Needs arch survey. Unavailable 31: Other wildlife concerns 8 31: Historical / archeological (add locked comments) 2B: Unknown if access through adjacent landowner(s) is possible	Unavailable 31: Historical / archeological (add locked comments) Unavailable 31: Historical / archeological (add locked comments) Comments: Needs arch survey. Unavailable 31: Other wildlife concerns 8 31: Historical / archeological (add locked comments) 2B: Unknown if access through adjacent landowner(s) is possible

Crystal Falls Mgt. Unit

Scott Sebero : Examiner

10	Unavailable	3G: Other Influence zones - See comments	33	2G: Too wet (sensitive soils, does not include access issues)	Unspecified	Unspecified	Unspecified
	Comments: Wet lowland type l	ow volume cedar/tag alder bord	ering B	rule River.			
11	Unavailable	3G: Other Influence zones - See comments	11	2G: Too wet (sensitive soils, does not include access issues)	Unspecified	Unspecified	Unspecified
	Comments: Wet cedar/tag alde	er lowland bordering Brule River					
12	Unavailable	3G: Other Influence zones - See comments	17	2G: Too wet (sensitive soils, does not include access issues)	Unspecified	Unspecified	Unspecified
	Comments: Wet lowland type b	pordering Brule River.					
13	Unavailable	3G: Other Influence zones - See comments	43	2G: Too wet (sensitive soils, does not include access issues)	Unspecified	Unspecified	Unspecified
	Comments: Wet lowland type b	pordering Brule River.					
14	Unavailable	3G: Other Influence zones - See comments	15	1C: Other dept or div proc/practices	Unspecified	Unspecified	Unspecified
	Comments: Most of stand is a	buffer for the Brule River. Rema	ainder (of stand is in the 100 year flo	od plain and Fish Division	n has asked to not harvest	in this area.
15	Available	5C: Delay treatment for age/size class diversity or exceptional site quality	19	Unspecified	Unspecified	Unspecified	Unspecified
	Comments: Hold for ten years.	Trees are in good shape and a	re sma	ıll diameter.			

Crystal Falls Mgt. Unit

Scott Sebero : Examiner

16	Unavailable	1D: Interest Group / Neighbor	5	3D: Recreational / Scenic values	Unspecified	Unspecified	Unspecified
	Comments: Undivided interest.	Neighbor would see cut from	Scott La	ke. Stand still in fairly good	shape. Low acre stand.	May consider cutting in fut	ure.
17	Unavailable	2G: Too wet (sensitive soils, does not include access issues)	18	4A: No Markets Available for these Forest Products	Unspecified	Unspecified	Unspecified
	Comments: Very wet stand with	n low volumes of poor quality tr	ees.				
18	Unavailable	3G: Other Influence zones - See comments	31	2G: Too wet (sensitive soils, does not include access issues)	Unspecified	Unspecified	Unspecified
	Comments:						
20	Unavailable	2A: Adjacent landowner denied access	114	Unspecified	Unspecified	Unspecified	Unspecified
	Comments: access denied in 20	010.					
22	Unavailable	3L: Other wildlife concerns	26	Unspecified	Unspecified	Unspecified	Unspecified
	Comments: Travel corridor.						
23	Unavailable	3L: Other wildlife concerns	5	Unspecified	Unspecified	Unspecified	Unspecified
	Comments: Didn't want it cut.						

Crystal Falls Mgt. Unit

Scott Sebero : Examiner

24	Unavailable	3L: Other wildlife concerns	18	Unspecified	Unspecified	Unspecified	Unspecified
	Comments: Fravel Corridor.						
25	Unavailable	3L: Other wildlife concerns	17	3E: Easement / lease, non-military (e.g Consumers Power red pine, etc)	Unspecified	Unspecified	Unspecified
	Comments: Fravel corridor and u	ndivided interest.					
26	Unavailable	3L: Other wildlife concerns	23	Unspecified	Unspecified	Unspecified	Unspecified
	Comments: ravel corridor.						

Compartment: 176
Year of Entry: 2015

Dominant Site Conditions

	2A	2G	3G	31	3L	5C
Aspen	49		15	87	86	19
Cedar						
Herbaceous Openland						
Lowland Conifers			93		0	
Lowland Deciduous	26	18	74			
Lowland Spruce/Fir						
Northern Hardwood	39					
Tamarack						
Upland Mixed Forest					17	
Upland Shrub						
Urban						
Total Forested Acres	114	18	181	87	103	19
Relative Percent		-	-	-	-	

Dominant Site Cond Availability	Dominant Site Condition	Acres	Other Site Condition	Other Site Condition	Other Site Condition	Other Site Condition
Unavailable	3I: Historical / archeological (add locked comments)	44	Unspecified	Unspecified	Unspecified	Unspecified
Comments: Needs arch survey.						
Unavailable	3L: Other wildlife concerns	8	3I: Historical / archeological (add locked comments)	2B: Unknown if access through adjacent landowner(s) is possible	Unspecified	Unspecified
Comments:						
	Unavailability Unavailable Comments: Needs arch survey. Unavailable	Unavailable	Unavailable	Unavailable 3I: Historical / archeological (add locked comments) Comments: Needs arch survey. Unavailable 3L: Other wildlife concerns 8 3I: Historical / archeological (add locked comments)	Unavailable 31: Historical / archeological (add locked comments) Comments: Needs arch survey. Unavailable 31: Other wildlife concerns 8 31: Historical / archeological (add locked comments) 2B: Unknown if access through adjacent landowner(s) is possible	Unavailable 31: Historical / archeological (add locked comments) Unavailable 31: Historical / archeological (add locked comments) Comments: Needs arch survey. Unavailable 31: Other wildlife concerns 8 31: Historical / archeological (add locked comments) 2B: Unknown if access through adjacent landowner(s) is possible

Crystal Falls Mgt. Unit

Scott Sebero : Examiner

10	Unavailable	3G: Other Influence zones - See comments	33	2G: Too wet (sensitive soils, does not include access issues)	Unspecified	Unspecified	Unspecified
	Comments: Wet lowland type l	ow volume cedar/tag alder bord	ering B	rule River.			
11	Unavailable	3G: Other Influence zones - See comments	11	2G: Too wet (sensitive soils, does not include access issues)	Unspecified	Unspecified	Unspecified
	Comments: Wet cedar/tag alde	er lowland bordering Brule River					
12	Unavailable	3G: Other Influence zones - See comments	17	2G: Too wet (sensitive soils, does not include access issues)	Unspecified	Unspecified	Unspecified
	Comments: Wet lowland type b	pordering Brule River.					
13	Unavailable	3G: Other Influence zones - See comments	43	2G: Too wet (sensitive soils, does not include access issues)	Unspecified	Unspecified	Unspecified
	Comments: Wet lowland type b	pordering Brule River.					
14	Unavailable	3G: Other Influence zones - See comments	15	1C: Other dept or div proc/practices	Unspecified	Unspecified	Unspecified
	Comments: Most of stand is a	buffer for the Brule River. Rema	ainder (of stand is in the 100 year flo	od plain and Fish Division	n has asked to not harvest	in this area.
15	Available	5C: Delay treatment for age/size class diversity or exceptional site quality	19	Unspecified	Unspecified	Unspecified	Unspecified
	Comments: Hold for ten years.	Trees are in good shape and a	re sma	ıll diameter.			

Crystal Falls Mgt. Unit

Scott Sebero : Examiner

16	Unavailable	1D: Interest Group / Neighbor	5	3D: Recreational / Scenic values	Unspecified	Unspecified	Unspecified
	Comments: Undivided interest.	Neighbor would see cut from	Scott La	ke. Stand still in fairly good	shape. Low acre stand.	May consider cutting in fut	ure.
17	Unavailable	2G: Too wet (sensitive soils, does not include access issues)	18	4A: No Markets Available for these Forest Products	Unspecified	Unspecified	Unspecified
	Comments: Very wet stand with	n low volumes of poor quality tr	ees.				
18	Unavailable	3G: Other Influence zones - See comments	31	2G: Too wet (sensitive soils, does not include access issues)	Unspecified	Unspecified	Unspecified
	Comments:						
20	Unavailable	2A: Adjacent landowner denied access	114	Unspecified	Unspecified	Unspecified	Unspecified
	Comments: access denied in 20	010.					
22	Unavailable	3L: Other wildlife concerns	26	Unspecified	Unspecified	Unspecified	Unspecified
	Comments: Travel corridor.						
23	Unavailable	3L: Other wildlife concerns	5	Unspecified	Unspecified	Unspecified	Unspecified
	Comments: Didn't want it cut.						

Crystal Falls Mgt. Unit

Scott Sebero : Examiner

24	Unavailable	3L: Other wildlife concerns	18	Unspecified	Unspecified	Unspecified	Unspecified
	Comments: Fravel Corridor.						
25	Unavailable	3L: Other wildlife concerns	17	3E: Easement / lease, non-military (e.g Consumers Power red pine, etc)	Unspecified	Unspecified	Unspecified
	Comments: Fravel corridor and u	ndivided interest.					
26	Unavailable	3L: Other wildlife concerns	23	Unspecified	Unspecified	Unspecified	Unspecified
	Comments: ravel corridor.						

Compartment: 176
Year of Entry: 2015

Dominant Site Conditions

	2A	2G	3G	31	3L	5C
Aspen	49		15	87	86	19
Cedar						
Herbaceous Openland						
Lowland Conifers			93		0	
Lowland Deciduous	26	18	74			
Lowland Spruce/Fir						
Northern Hardwood	39					
Tamarack						
Upland Mixed Forest					17	
Upland Shrub						
Urban						
Total Forested Acres	114	18	181	87	103	19
Relative Percent		-	-	-	-	

Dominant Site Cond Availability	Dominant Site Condition	Acres	Other Site Condition	Other Site Condition	Other Site Condition	Other Site Condition
Unavailable	3I: Historical / archeological (add locked comments)	44	Unspecified	Unspecified	Unspecified	Unspecified
Comments: Needs arch survey.						
Unavailable	3L: Other wildlife concerns	8	3I: Historical / archeological (add locked comments)	2B: Unknown if access through adjacent landowner(s) is possible	Unspecified	Unspecified
Comments:						
	Unavailability Comments: Needs arch survey. Unavailable	Unavailable	Unavailable	Unavailable 3I: Historical / archeological (add locked comments) Comments: Needs arch survey. Unavailable 3L: Other wildlife concerns 8 3I: Historical / archeological (add locked comments)	Unavailable 31: Historical / archeological (add locked comments) Comments: Needs arch survey. Unavailable 31: Other wildlife concerns 8 31: Historical / archeological (add locked comments) 2B: Unknown if access through adjacent landowner(s) is possible	Unavailable 31: Historical / archeological (add locked comments) Unavailable 31: Historical / archeological (add locked comments) Comments: Needs arch survey. Unavailable 31: Other wildlife concerns 8 31: Historical / archeological (add locked comments) 2B: Unknown if access through adjacent landowner(s) is possible

Crystal Falls Mgt. Unit

Scott Sebero : Examiner

10	Unavailable	3G: Other Influence zones - See comments	33	2G: Too wet (sensitive soils, does not include access issues)	Unspecified	Unspecified	Unspecified
	Comments: Wet lowland type l	ow volume cedar/tag alder bord	ering B	rule River.			
11	Unavailable	3G: Other Influence zones - See comments	11	2G: Too wet (sensitive soils, does not include access issues)	Unspecified	Unspecified	Unspecified
	Comments: Wet cedar/tag alde	er lowland bordering Brule River					
12	Unavailable	3G: Other Influence zones - See comments	17	2G: Too wet (sensitive soils, does not include access issues)	Unspecified	Unspecified	Unspecified
	Comments: Wet lowland type b	pordering Brule River.					
13	Unavailable	3G: Other Influence zones - See comments	43	2G: Too wet (sensitive soils, does not include access issues)	Unspecified	Unspecified	Unspecified
	Comments: Wet lowland type b	pordering Brule River.					
14	Unavailable	3G: Other Influence zones - See comments	15	1C: Other dept or div proc/practices	Unspecified	Unspecified	Unspecified
	Comments: Most of stand is a	buffer for the Brule River. Rema	ainder (of stand is in the 100 year flo	od plain and Fish Division	n has asked to not harvest	in this area.
15	Available	5C: Delay treatment for age/size class diversity or exceptional site quality	19	Unspecified	Unspecified	Unspecified	Unspecified
	Comments: Hold for ten years.	Trees are in good shape and a	re sma	ıll diameter.			

Crystal Falls Mgt. Unit

Scott Sebero : Examiner

16	Unavailable	1D: Interest Group / Neighbor	5	3D: Recreational / Scenic values	Unspecified	Unspecified	Unspecified
	Comments: Undivided interest.	Neighbor would see cut from	Scott La	ke. Stand still in fairly good	shape. Low acre stand.	May consider cutting in fut	ure.
17	Unavailable	2G: Too wet (sensitive soils, does not include access issues)	18	4A: No Markets Available for these Forest Products	Unspecified	Unspecified	Unspecified
	Comments: Very wet stand with	n low volumes of poor quality tr	ees.				
18	Unavailable	3G: Other Influence zones - See comments	31	2G: Too wet (sensitive soils, does not include access issues)	Unspecified	Unspecified	Unspecified
	Comments:						
20	Unavailable	2A: Adjacent landowner denied access	114	Unspecified	Unspecified	Unspecified	Unspecified
	Comments: access denied in 20	010.					
22	Unavailable	3L: Other wildlife concerns	26	Unspecified	Unspecified	Unspecified	Unspecified
	Comments: Travel corridor.						
23	Unavailable	3L: Other wildlife concerns	5	Unspecified	Unspecified	Unspecified	Unspecified
	Comments: Didn't want it cut.						

Crystal Falls Mgt. Unit

Scott Sebero : Examiner

24	Unavailable	3L: Other wildlife concerns	18	Unspecified	Unspecified	Unspecified	Unspecified
	Comments: Fravel Corridor.						
25	Unavailable	3L: Other wildlife concerns	17	3E: Easement / lease, non-military (e.g Consumers Power red pine, etc)	Unspecified	Unspecified	Unspecified
	Comments: Fravel corridor and u	ndivided interest.					
26	Unavailable	3L: Other wildlife concerns	23	Unspecified	Unspecified	Unspecified	Unspecified
	Comments: ravel corridor.						

Compartment: 176
Year of Entry: 2015

Dominant Site Conditions

	2A	2G	3G	31	3L	5C
Aspen	49		15	87	86	19
Cedar						
Herbaceous Openland						
Lowland Conifers			93		0	
Lowland Deciduous	26	18	74			
Lowland Spruce/Fir						
Northern Hardwood	39					
Tamarack						
Upland Mixed Forest					17	
Upland Shrub						
Urban						
Total Forested Acres	114	18	181	87	103	19
Relative Percent		-	-	-	-	

Dominant Site Cond Availability	Dominant Site Condition	Acres	Other Site Condition	Other Site Condition	Other Site Condition	Other Site Condition
Unavailable	3I: Historical / archeological (add locked comments)	44	Unspecified	Unspecified	Unspecified	Unspecified
Comments: Needs arch survey.						
Unavailable	3L: Other wildlife concerns	8	3I: Historical / archeological (add locked comments)	2B: Unknown if access through adjacent landowner(s) is possible	Unspecified	Unspecified
Comments:						
	Unavailability Comments: Needs arch survey. Unavailable	Unavailable	Unavailable	Unavailable 3I: Historical / archeological (add locked comments) Comments: Needs arch survey. Unavailable 3L: Other wildlife concerns 8 3I: Historical / archeological (add locked comments)	Unavailable 31: Historical / archeological (add locked comments) Comments: Needs arch survey. Unavailable 31: Other wildlife concerns 8 31: Historical / archeological (add locked comments) 2B: Unknown if access through adjacent landowner(s) is possible	Unavailable 31: Historical / archeological (add locked comments) Unavailable 31: Historical / archeological (add locked comments) Comments: Needs arch survey. Unavailable 31: Other wildlife concerns 8 31: Historical / archeological (add locked comments) 2B: Unknown if access through adjacent landowner(s) is possible

Crystal Falls Mgt. Unit

Scott Sebero : Examiner

10	Unavailable	3G: Other Influence zones - See comments	33	2G: Too wet (sensitive soils, does not include access issues)	Unspecified	Unspecified	Unspecified
	Comments: Wet lowland type l	ow volume cedar/tag alder bord	ering B	rule River.			
11	Unavailable	3G: Other Influence zones - See comments	11	2G: Too wet (sensitive soils, does not include access issues)	Unspecified	Unspecified	Unspecified
	Comments: Wet cedar/tag alde	er lowland bordering Brule River					
12	Unavailable	3G: Other Influence zones - See comments	17	2G: Too wet (sensitive soils, does not include access issues)	Unspecified	Unspecified	Unspecified
	Comments: Wet lowland type b	pordering Brule River.					
13	Unavailable	3G: Other Influence zones - See comments	43	2G: Too wet (sensitive soils, does not include access issues)	Unspecified	Unspecified	Unspecified
	Comments: Wet lowland type b	pordering Brule River.					
14	Unavailable	3G: Other Influence zones - See comments	15	1C: Other dept or div proc/practices	Unspecified	Unspecified	Unspecified
	Comments: Most of stand is a	buffer for the Brule River. Rema	ainder (of stand is in the 100 year flo	od plain and Fish Division	n has asked to not harvest	in this area.
15	Available	5C: Delay treatment for age/size class diversity or exceptional site quality	19	Unspecified	Unspecified	Unspecified	Unspecified
	Comments: Hold for ten years.	Trees are in good shape and a	re sma	ıll diameter.			

Crystal Falls Mgt. Unit

Scott Sebero : Examiner

16	Unavailable	1D: Interest Group / Neighbor	5	3D: Recreational / Scenic values	Unspecified	Unspecified	Unspecified
	Comments: Undivided interest.	Neighbor would see cut from	Scott La	ke. Stand still in fairly good	shape. Low acre stand.	May consider cutting in fut	ure.
17	Unavailable	2G: Too wet (sensitive soils, does not include access issues)	18	4A: No Markets Available for these Forest Products	Unspecified	Unspecified	Unspecified
	Comments: Very wet stand with	n low volumes of poor quality tr	ees.				
18	Unavailable	3G: Other Influence zones - See comments	31	2G: Too wet (sensitive soils, does not include access issues)	Unspecified	Unspecified	Unspecified
	Comments:						
20	Unavailable	2A: Adjacent landowner denied access	114	Unspecified	Unspecified	Unspecified	Unspecified
	Comments: access denied in 20	010.					
22	Unavailable	3L: Other wildlife concerns	26	Unspecified	Unspecified	Unspecified	Unspecified
	Comments: Travel corridor.						
23	Unavailable	3L: Other wildlife concerns	5	Unspecified	Unspecified	Unspecified	Unspecified
	Comments: Didn't want it cut.						

Crystal Falls Mgt. Unit

Scott Sebero : Examiner

24	Unavailable	3L: Other wildlife concerns	18	Unspecified	Unspecified	Unspecified	Unspecified
	Comments: Fravel Corridor.						
25	Unavailable	3L: Other wildlife concerns	17	3E: Easement / lease, non-military (e.g Consumers Power red pine, etc)	Unspecified	Unspecified	Unspecified
	Comments: Fravel corridor and u	ndivided interest.					
26	Unavailable	3L: Other wildlife concerns	23	Unspecified	Unspecified	Unspecified	Unspecified
	Comments: ravel corridor.						

Compartment: 176
Year of Entry: 2015

Dominant Site Conditions

	2A	2G	3G	31	3L	5C
Aspen	49		15	87	86	19
Cedar						
Herbaceous Openland						
Lowland Conifers			93		0	
Lowland Deciduous	26	18	74			
Lowland Spruce/Fir						
Northern Hardwood	39					
Tamarack						
Upland Mixed Forest					17	
Upland Shrub						
Urban						
Total Forested Acres	114	18	181	87	103	19
Relative Percent						

Site No.	Dominant Site Cond Availability	Dominant Site Condition	Acres	Other Site Condition	Other Site Condition	Other Site Condition	Other Site Condition
3	Unavailable	3I: Historical / archeological (add locked comments)	44	Unspecified	Unspecified	Unspecified	Unspecified
	Comments: Needs arch survey.						
6	Unavailable	3L: Other wildlife concerns	8	3I: Historical / archeological (add locked comments)	2B: Unknown if access through adjacent landowner(s) is possible	Unspecified	Unspecified
	Comments:						

Crystal Falls Mgt. Unit

Scott Sebero : Examiner

10	Unavailable	3G: Other Influence zones - See comments	33	2G: Too wet (sensitive soils, does not include access issues)	Unspecified	Unspecified	Unspecified
	Comments: Wet lowland type l	ow volume cedar/tag alder bord	ering B	rule River.			
11	Unavailable	3G: Other Influence zones - See comments	11	2G: Too wet (sensitive soils, does not include access issues)	Unspecified	Unspecified	Unspecified
	Comments: Wet cedar/tag alde	er lowland bordering Brule River					
12	Unavailable	3G: Other Influence zones - See comments	17	2G: Too wet (sensitive soils, does not include access issues)	Unspecified	Unspecified	Unspecified
	Comments: Wet lowland type b	pordering Brule River.					
13	Unavailable	3G: Other Influence zones - See comments	43	2G: Too wet (sensitive soils, does not include access issues)	Unspecified	Unspecified	Unspecified
	Comments: Wet lowland type b	pordering Brule River.					
14	Unavailable	3G: Other Influence zones - See comments	15	1C: Other dept or div proc/practices	Unspecified	Unspecified	Unspecified
	Comments: Most of stand is a	buffer for the Brule River. Rema	ainder (of stand is in the 100 year flo	od plain and Fish Division	n has asked to not harvest	in this area.
15	Available	5C: Delay treatment for age/size class diversity or exceptional site quality	19	Unspecified	Unspecified	Unspecified	Unspecified
	Comments: Hold for ten years.	Trees are in good shape and a	re sma	ıll diameter.			

Crystal Falls Mgt. Unit

Scott Sebero : Examiner

16	Unavailable	1D: Interest Group / Neighbor	5	3D: Recreational / Scenic values	Unspecified	Unspecified	Unspecified
	Comments: Undivided interest.	Neighbor would see cut from	Scott La	ke. Stand still in fairly good	shape. Low acre stand.	May consider cutting in fut	ure.
17	Unavailable	2G: Too wet (sensitive soils, does not include access issues)	18	4A: No Markets Available for these Forest Products	Unspecified	Unspecified	Unspecified
	Comments: Very wet stand with	n low volumes of poor quality tr	ees.				
18	Unavailable	3G: Other Influence zones - See comments	31	2G: Too wet (sensitive soils, does not include access issues)	Unspecified	Unspecified	Unspecified
	Comments:						
20	Unavailable	2A: Adjacent landowner denied access	114	Unspecified	Unspecified	Unspecified	Unspecified
	Comments: access denied in 20	010.					
22	Unavailable	3L: Other wildlife concerns	26	Unspecified	Unspecified	Unspecified	Unspecified
	Comments: Travel corridor.						
23	Unavailable	3L: Other wildlife concerns	5	Unspecified	Unspecified	Unspecified	Unspecified
	Comments: Didn't want it cut.						

Crystal Falls Mgt. Unit

Scott Sebero : Examiner

24	Unavailable	3L: Other wildlife concerns	18	Unspecified	Unspecified	Unspecified	Unspecified
	Comments: Fravel Corridor.						
25	Unavailable	3L: Other wildlife concerns	17	3E: Easement / lease, non-military (e.g Consumers Power red pine, etc)	Unspecified	Unspecified	Unspecified
	Comments: Fravel corridor and u	ndivided interest.					
26	Unavailable	3L: Other wildlife concerns	23	Unspecified	Unspecified	Unspecified	Unspecified
	Comments: ravel corridor.						

Compartment: 176
Year of Entry: 2015

Dominant Site Conditions

	2A	2G	3G	31	3L	5C
Aspen	49		15	87	86	19
Cedar						
Herbaceous Openland						
Lowland Conifers			93		0	
Lowland Deciduous	26	18	74			
Lowland Spruce/Fir						
Northern Hardwood	39					
Tamarack						
Upland Mixed Forest					17	
Upland Shrub						
Urban						
Total Forested Acres	114	18	181	87	103	19
Relative Percent		-	-	-	-	

Dominant Site Cond Availability	Dominant Site Condition	Acres	Other Site Condition	Other Site Condition	Other Site Condition	Other Site Condition
Unavailable	3I: Historical / archeological (add locked comments)	44	Unspecified	Unspecified	Unspecified	Unspecified
Comments: Needs arch survey.						
Unavailable	3L: Other wildlife concerns	8	3I: Historical / archeological (add locked comments)	2B: Unknown if access through adjacent landowner(s) is possible	Unspecified	Unspecified
Comments:						
	Unavailability Comments: Needs arch survey. Unavailable	Unavailable	Unavailable	Unavailable 3I: Historical / archeological (add locked comments) Comments: Needs arch survey. Unavailable 3L: Other wildlife concerns 8 3I: Historical / archeological (add locked comments)	Unavailable 31: Historical / archeological (add locked comments) Comments: Needs arch survey. Unavailable 31: Other wildlife concerns 8 31: Historical / archeological (add locked comments) 2B: Unknown if access through adjacent landowner(s) is possible	Unavailable 31: Historical / archeological (add locked comments) Unavailable 31: Historical / archeological (add locked comments) Comments: Needs arch survey. Unavailable 31: Other wildlife concerns 8 31: Historical / archeological (add locked comments) 2B: Unknown if access through adjacent landowner(s) is possible

Crystal Falls Mgt. Unit

Scott Sebero : Examiner

10	Unavailable	3G: Other Influence zones - See comments	33	2G: Too wet (sensitive soils, does not include access issues)	Unspecified	Unspecified	Unspecified
	Comments: Wet lowland type l	ow volume cedar/tag alder bord	ering B	rule River.			
11	Unavailable	3G: Other Influence zones - See comments	11	2G: Too wet (sensitive soils, does not include access issues)	Unspecified	Unspecified	Unspecified
	Comments: Wet cedar/tag alde	er lowland bordering Brule River					
12	Unavailable	3G: Other Influence zones - See comments	17	2G: Too wet (sensitive soils, does not include access issues)	Unspecified	Unspecified	Unspecified
	Comments: Wet lowland type b	pordering Brule River.					
13	Unavailable	3G: Other Influence zones - See comments	43	2G: Too wet (sensitive soils, does not include access issues)	Unspecified	Unspecified	Unspecified
	Comments: Wet lowland type b	oordering Brule River.					
14	Unavailable	3G: Other Influence zones - See comments	15	1C: Other dept or div proc/practices	Unspecified	Unspecified	Unspecified
	Comments: Most of stand is a	buffer for the Brule River. Rema	ainder (of stand is in the 100 year flo	od plain and Fish Division	n has asked to not harvest	in this area.
15	Available	5C: Delay treatment for age/size class diversity or exceptional site quality	19	Unspecified	Unspecified	Unspecified	Unspecified
	Comments: Hold for ten years.	Trees are in good shape and a	re sma	ıll diameter.			

Crystal Falls Mgt. Unit

Scott Sebero : Examiner

16	Unavailable	1D: Interest Group / Neighbor	5	3D: Recreational / Scenic values	Unspecified	Unspecified	Unspecified
	Comments: Undivided interest.	Neighbor would see cut from	Scott La	ke. Stand still in fairly good	shape. Low acre stand.	May consider cutting in fut	ure.
17	Unavailable	2G: Too wet (sensitive soils, does not include access issues)	18	4A: No Markets Available for these Forest Products	Unspecified	Unspecified	Unspecified
	Comments: Very wet stand with	n low volumes of poor quality tr	ees.				
18	Unavailable	3G: Other Influence zones - See comments	31	2G: Too wet (sensitive soils, does not include access issues)	Unspecified	Unspecified	Unspecified
	Comments:						
20	Unavailable	2A: Adjacent landowner denied access	114	Unspecified	Unspecified	Unspecified	Unspecified
	Comments: access denied in 20	010.					
22	Unavailable	3L: Other wildlife concerns	26	Unspecified	Unspecified	Unspecified	Unspecified
	Comments: Travel corridor.						
23	Unavailable	3L: Other wildlife concerns	5	Unspecified	Unspecified	Unspecified	Unspecified
	Comments: Didn't want it cut.						

Crystal Falls Mgt. Unit

Scott Sebero : Examiner

24	Unavailable	3L: Other wildlife concerns	18	Unspecified	Unspecified	Unspecified	Unspecified
	Comments: Fravel Corridor.						
25	Unavailable	3L: Other wildlife concerns	17	3E: Easement / lease, non-military (e.g Consumers Power red pine, etc)	Unspecified	Unspecified	Unspecified
	Comments: Fravel corridor and u	ndivided interest.					
26	Unavailable	3L: Other wildlife concerns	23	Unspecified	Unspecified	Unspecified	Unspecified
	Comments: ravel corridor.						

Compartment: 176
Year of Entry: 2015

Dominant Site Conditions

	2A	2G	3G	31	3L	5C
Aspen	49		15	87	86	19
Cedar						
Herbaceous Openland						
Lowland Conifers			93		0	
Lowland Deciduous	26	18	74			
Lowland Spruce/Fir						
Northern Hardwood	39					
Tamarack						
Upland Mixed Forest					17	
Upland Shrub						
Urban						
Total Forested Acres	114	18	181	87	103	19
Relative Percent		-	-	-	-	

Site No.	Dominant Site Cond Availability	Dominant Site Condition	Acres	Other Site Condition	Other Site Condition	Other Site Condition	Other Site Condition
3	Unavailable	3I: Historical / archeological (add locked comments)	44	Unspecified	Unspecified	Unspecified	Unspecified
	Comments: Needs arch survey.						
6	Unavailable	3L: Other wildlife concerns	8	3I: Historical / archeological (add locked comments)	2B: Unknown if access through adjacent landowner(s) is possible	Unspecified	Unspecified
	Comments:						

Crystal Falls Mgt. Unit

Scott Sebero : Examiner

10	Unavailable	3G: Other Influence zones - See comments	33	2G: Too wet (sensitive soils, does not include access issues)	Unspecified	Unspecified	Unspecified
	Comments: Wet lowland type I	ow volume cedar/tag alder bord	ering B	rule River.			
11	Unavailable	3G: Other Influence zones - See comments	11	2G: Too wet (sensitive soils, does not include access issues)	Unspecified	Unspecified	Unspecified
	Comments: Wet cedar/tag alde	er lowland bordering Brule River					
12	Unavailable	3G: Other Influence zones - See comments	17	2G: Too wet (sensitive soils, does not include access issues)	Unspecified	Unspecified	Unspecified
	Comments: Wet lowland type b	oordering Brule River.					
13	Unavailable	3G: Other Influence zones - See comments	43	2G: Too wet (sensitive soils, does not include access issues)	Unspecified	Unspecified	Unspecified
	Comments: Wet lowland type b	oordering Brule River.					
14	Unavailable	3G: Other Influence zones - See comments	15	1C: Other dept or div proc/practices	Unspecified	Unspecified	Unspecified
	Comments: Most of stand is a	buffer for the Brule River. Rema	ainder (of stand is in the 100 year flo	od plain and Fish Division	n has asked to not harvest	in this area.
15	Available	5C: Delay treatment for age/size class diversity or exceptional site quality	19	Unspecified	Unspecified	Unspecified	Unspecified
	Comments: Hold for ten years.	Trees are in good shape and a	re sma	all diameter.			

Crystal Falls Mgt. Unit

Scott Sebero : Examiner

16	Unavailable	1D: Interest Group / Neighbor	5	3D: Recreational / Scenic values	Unspecified	Unspecified	Unspecified
	Comments: Undivided interest.	Neighbor would see cut from	Scott La	ke. Stand still in fairly good	shape. Low acre stand.	May consider cutting in fut	ure.
17	Unavailable	2G: Too wet (sensitive soils, does not include access issues)	18	4A: No Markets Available for these Forest Products	Unspecified	Unspecified	Unspecified
	Comments: Very wet stand with	n low volumes of poor quality tr	ees.				
18	Unavailable	3G: Other Influence zones - See comments	31	2G: Too wet (sensitive soils, does not include access issues)	Unspecified	Unspecified	Unspecified
	Comments:						
20	Unavailable	2A: Adjacent landowner denied access	114	Unspecified	Unspecified	Unspecified	Unspecified
	Comments: access denied in 20	010.					
22	Unavailable	3L: Other wildlife concerns	26	Unspecified	Unspecified	Unspecified	Unspecified
	Comments: Travel corridor.						
23	Unavailable	3L: Other wildlife concerns	5	Unspecified	Unspecified	Unspecified	Unspecified
	Comments: Didn't want it cut.						

Crystal Falls Mgt. Unit

Scott Sebero : Examiner

24	Unavailable	3L: Other wildlife concerns	18	Unspecified	Unspecified	Unspecified	Unspecified			
	Comments: Fravel Corridor.									
25	Unavailable	3L: Other wildlife concerns	17	3E: Easement / lease, non-military (e.g Consumers Power red pine, etc)	Unspecified	Unspecified	Unspecified			
	Comments: Travel corridor and undivided interest.									
26	Unavailable	3L: Other wildlife concerns	23	Unspecified	Unspecified	Unspecified	Unspecified			
	Comments: ravel corridor.									

Compartment: 176
Year of Entry: 2015

Dominant Site Conditions

	2A	2G	3G	31	3L	5C
Aspen	49		15	87	86	19
Cedar						
Herbaceous Openland						
Lowland Conifers			93		0	
Lowland Deciduous	26	18	74			
Lowland Spruce/Fir						
Northern Hardwood	39					
Tamarack						
Upland Mixed Forest					17	
Upland Shrub						
Urban						
Total Forested Acres	114	18	181	87	103	19
Relative Percent						·

Site No.	Dominant Site Cond Availability	Dominant Site Condition	Acres	Other Site Condition	Other Site Condition	Other Site Condition	Other Site Condition
3	Unavailable	3I: Historical / archeological (add locked comments)	44	Unspecified	Unspecified	Unspecified	Unspecified
	Comments: Needs arch survey.						
6	Unavailable	3L: Other wildlife concerns	8	3I: Historical / archeological (add locked comments)	2B: Unknown if access through adjacent landowner(s) is possible	Unspecified	Unspecified
	Comments:						

Crystal Falls Mgt. Unit

Scott Sebero : Examiner

10	Unavailable	3G: Other Influence zones - See comments	33	2G: Too wet (sensitive soils, does not include access issues)	Unspecified	Unspecified	Unspecified
	Comments: Wet lowland type I	ow volume cedar/tag alder bord	ering B	rule River.			
11	Unavailable	3G: Other Influence zones - See comments	11	2G: Too wet (sensitive soils, does not include access issues)	Unspecified	Unspecified	Unspecified
	Comments: Wet cedar/tag alde	er lowland bordering Brule River					
12	Unavailable	3G: Other Influence zones - See comments	17	2G: Too wet (sensitive soils, does not include access issues)	Unspecified	Unspecified	Unspecified
	Comments: Wet lowland type b	oordering Brule River.					
13	Unavailable	3G: Other Influence zones - See comments	43	2G: Too wet (sensitive soils, does not include access issues)	Unspecified	Unspecified	Unspecified
	Comments: Wet lowland type b	oordering Brule River.					
14	Unavailable	3G: Other Influence zones - See comments	15	1C: Other dept or div proc/practices	Unspecified	Unspecified	Unspecified
	Comments: Most of stand is a	buffer for the Brule River. Rema	ainder (of stand is in the 100 year flo	od plain and Fish Division	n has asked to not harvest	in this area.
15	Available	5C: Delay treatment for age/size class diversity or exceptional site quality	19	Unspecified	Unspecified	Unspecified	Unspecified
	Comments: Hold for ten years.	Trees are in good shape and a	re sma	all diameter.			

Crystal Falls Mgt. Unit

Scott Sebero : Examiner

16	Unavailable	1D: Interest Group / Neighbor	5	3D: Recreational / Scenic values	Unspecified	Unspecified	Unspecified
	Comments: Undivided interest.	Neighbor would see cut from	Scott La	ke. Stand still in fairly good	shape. Low acre stand.	May consider cutting in fut	ure.
17	Unavailable	2G: Too wet (sensitive soils, does not include access issues)	18	4A: No Markets Available for these Forest Products	Unspecified	Unspecified	Unspecified
	Comments: Very wet stand with	n low volumes of poor quality tr	ees.				
18	Unavailable	3G: Other Influence zones - See comments	31	2G: Too wet (sensitive soils, does not include access issues)	Unspecified	Unspecified	Unspecified
	Comments:						
20	Unavailable	2A: Adjacent landowner denied access	114	Unspecified	Unspecified	Unspecified	Unspecified
	Comments: access denied in 20	010.					
22	Unavailable	3L: Other wildlife concerns	26	Unspecified	Unspecified	Unspecified	Unspecified
	Comments: Travel corridor.						
23	Unavailable	3L: Other wildlife concerns	5	Unspecified	Unspecified	Unspecified	Unspecified
	Comments: Didn't want it cut.						

Crystal Falls Mgt. Unit

Scott Sebero : Examiner

24	Unavailable	3L: Other wildlife concerns	18	Unspecified	Unspecified	Unspecified	Unspecified			
	Comments: Fravel Corridor.									
25	Unavailable	3L: Other wildlife concerns	17	3E: Easement / lease, non-military (e.g Consumers Power red pine, etc)	Unspecified	Unspecified	Unspecified			
	Comments: Travel corridor and undivided interest.									
26	Unavailable	3L: Other wildlife concerns	23	Unspecified	Unspecified	Unspecified	Unspecified			
	Comments: ravel corridor.									

Crystal Falls Mgt. Unit Scott Sebero : Examiner Compartment: 176
Year of Entry: 2015

Dominant Site Conditions

	2A	2G	3G	31	3L	5C
Aspen	49		15	87	86	19
Cedar						
Herbaceous Openland						
Lowland Conifers			93		0	
Lowland Deciduous	26	18	74			
Lowland Spruce/Fir						
Northern Hardwood	39					
Tamarack						
Upland Mixed Forest					17	
Upland Shrub						
Urban						
Total Forested Acres	114	18	181	87	103	19
Relative Percent		-	-	-	-	

*Due to limitations in the current Site Conditions Analysis tool, all nonforested acres are considered available. Future development will enable analysis of nonforested types.

Dominant Site Cond Availability	Dominant Site Condition	Acres	Other Site Condition	Other Site Condition	Other Site Condition	Other Site Condition
Unavailable	3I: Historical / archeological (add locked comments)	44	Unspecified	Unspecified	Unspecified	Unspecified
Comments: Needs arch survey.						
Unavailable	3L: Other wildlife concerns	8	3I: Historical / archeological (add locked comments)	2B: Unknown if access through adjacent landowner(s) is possible	Unspecified	Unspecified
Comments:						
	Unavailability Unavailable Comments: Needs arch survey. Unavailable	Unavailable	Unavailable	Unavailable 3I: Historical / archeological (add locked comments) Comments: Needs arch survey. Unavailable 3L: Other wildlife concerns 8 3I: Historical / archeological (add locked comments)	Unavailable 31: Historical / archeological (add locked comments) Comments: Needs arch survey. Unavailable 31: Other wildlife concerns 8 31: Historical / archeological (add locked comments) 2B: Unknown if access through adjacent landowner(s) is possible	Unavailable 31: Historical / archeological (add locked comments) Unavailable 31: Historical / archeological (add locked comments) Comments: Needs arch survey. Unavailable 31: Other wildlife concerns 8 31: Historical / archeological (add locked comments) 2B: Unknown if access through adjacent landowner(s) is possible

Crystal Falls Mgt. Unit

Scott Sebero : Examiner

10	Unavailable	3G: Other Influence zones - See comments	33	2G: Too wet (sensitive soils, does not include access issues)	Unspecified	Unspecified	Unspecified
	Comments: Wet lowland type l	ow volume cedar/tag alder bord	ering B	rule River.			
11	Unavailable	3G: Other Influence zones - See comments	11	2G: Too wet (sensitive soils, does not include access issues)	Unspecified	Unspecified	Unspecified
	Comments: Wet cedar/tag alde	er lowland bordering Brule River					
12	Unavailable	3G: Other Influence zones - See comments	17	2G: Too wet (sensitive soils, does not include access issues)	Unspecified	Unspecified	Unspecified
	Comments: Wet lowland type b	pordering Brule River.					
13	Unavailable	3G: Other Influence zones - See comments	43	2G: Too wet (sensitive soils, does not include access issues)	Unspecified	Unspecified	Unspecified
	Comments: Wet lowland type b	pordering Brule River.					
14	Unavailable	3G: Other Influence zones - See comments	15	1C: Other dept or div proc/practices	Unspecified	Unspecified	Unspecified
	Comments: Most of stand is a	buffer for the Brule River. Rema	ainder (of stand is in the 100 year flo	od plain and Fish Division	n has asked to not harvest	in this area.
15	Available	5C: Delay treatment for age/size class diversity or exceptional site quality	19	Unspecified	Unspecified	Unspecified	Unspecified
	Comments: Hold for ten years.	Trees are in good shape and a	re sma	ıll diameter.			

Crystal Falls Mgt. Unit

Scott Sebero : Examiner

16	Unavailable	1D: Interest Group / Neighbor	5	3D: Recreational / Scenic values	Unspecified	Unspecified	Unspecified
	Comments: Undivided interest.	Neighbor would see cut from	Scott La	ke. Stand still in fairly good	shape. Low acre stand.	May consider cutting in fut	ure.
17	Unavailable	2G: Too wet (sensitive soils, does not include access issues)	18	4A: No Markets Available for these Forest Products	Unspecified	Unspecified	Unspecified
	Comments: Very wet stand with	n low volumes of poor quality tr	ees.				
18	Unavailable	3G: Other Influence zones - See comments	31	2G: Too wet (sensitive soils, does not include access issues)	Unspecified	Unspecified	Unspecified
	Comments:						
20	Unavailable	2A: Adjacent landowner denied access	114	Unspecified	Unspecified	Unspecified	Unspecified
	Comments: access denied in 20	010.					
22	Unavailable	3L: Other wildlife concerns	26	Unspecified	Unspecified	Unspecified	Unspecified
	Comments: Travel corridor.						
23	Unavailable	3L: Other wildlife concerns	5	Unspecified	Unspecified	Unspecified	Unspecified
	Comments: Didn't want it cut.						

Crystal Falls Mgt. Unit

Scott Sebero : Examiner

24	Unavailable	3L: Other wildlife concerns	18	Unspecified	Unspecified	Unspecified	Unspecified
	Comments: Fravel Corridor.						
25	Unavailable	3L: Other wildlife concerns	17	3E: Easement / lease, non-military (e.g Consumers Power red pine, etc)	Unspecified	Unspecified	Unspecified
	Comments: Fravel corridor and u	ndivided interest.					
26	Unavailable	3L: Other wildlife concerns	23	Unspecified	Unspecified	Unspecified	Unspecified
	Comments: ravel corridor.						

Crystal Falls Mgt. Unit Scott Sebero : Examiner Compartment: 176
Year of Entry: 2015

Dominant Site Conditions

	2A	2G	3G	31	3L	5C
Aspen	49		15	87	86	19
Cedar						
Herbaceous Openland						
Lowland Conifers			93		0	
Lowland Deciduous	26	18	74			
Lowland Spruce/Fir						
Northern Hardwood	39					
Tamarack						
Upland Mixed Forest					17	
Upland Shrub						
Urban						
Total Forested Acres	114	18	181	87	103	19
Relative Percent		-	-	-	-	

*Due to limitations in the current Site Conditions Analysis tool, all nonforested acres are considered available. Future development will enable analysis of nonforested types.

Dominant Site Cond Availability	Dominant Site Condition	Acres	Other Site Condition	Other Site Condition	Other Site Condition	Other Site Condition
Unavailable	3I: Historical / archeological (add locked comments)	44	Unspecified	Unspecified	Unspecified	Unspecified
Comments: Needs arch survey.						
Unavailable	3L: Other wildlife concerns	8	3I: Historical / archeological (add locked comments)	2B: Unknown if access through adjacent landowner(s) is possible	Unspecified	Unspecified
Comments:						
	Unavailability Unavailable Comments: Needs arch survey. Unavailable	Unavailable	Unavailable	Unavailable 3I: Historical / archeological (add locked comments) Comments: Needs arch survey. Unavailable 3L: Other wildlife concerns 8 3I: Historical / archeological (add locked comments)	Unavailable 31: Historical / archeological (add locked comments) Comments: Needs arch survey. Unavailable 31: Other wildlife concerns 8 31: Historical / archeological (add locked comments) 2B: Unknown if access through adjacent landowner(s) is possible	Unavailable 31: Historical / archeological (add locked comments) Unavailable 31: Historical / archeological (add locked comments) Comments: Needs arch survey. Unavailable 31: Other wildlife concerns 8 31: Historical / archeological (add locked comments) 2B: Unknown if access through adjacent landowner(s) is possible

Crystal Falls Mgt. Unit

Scott Sebero : Examiner

10	Unavailable	3G: Other Influence zones - See comments	33	2G: Too wet (sensitive soils, does not include access issues)	Unspecified	Unspecified	Unspecified
	Comments: Wet lowland type l	ow volume cedar/tag alder bord	ering B	rule River.			
11	Unavailable	3G: Other Influence zones - See comments	11	2G: Too wet (sensitive soils, does not include access issues)	Unspecified	Unspecified	Unspecified
	Comments: Wet cedar/tag alde	er lowland bordering Brule River					
12	Unavailable	3G: Other Influence zones - See comments	17	2G: Too wet (sensitive soils, does not include access issues)	Unspecified	Unspecified	Unspecified
	Comments: Wet lowland type b	pordering Brule River.					
13	Unavailable	3G: Other Influence zones - See comments	43	2G: Too wet (sensitive soils, does not include access issues)	Unspecified	Unspecified	Unspecified
	Comments: Wet lowland type b	pordering Brule River.					
14	Unavailable	3G: Other Influence zones - See comments	15	1C: Other dept or div proc/practices	Unspecified	Unspecified	Unspecified
	Comments: Most of stand is a	buffer for the Brule River. Rema	ainder (of stand is in the 100 year flo	od plain and Fish Division	n has asked to not harvest	in this area.
15	Available	5C: Delay treatment for age/size class diversity or exceptional site quality	19	Unspecified	Unspecified	Unspecified	Unspecified
	Comments: Hold for ten years.	Trees are in good shape and a	re sma	ıll diameter.			

Crystal Falls Mgt. Unit

Scott Sebero : Examiner

16	Unavailable	1D: Interest Group / Neighbor	5	3D: Recreational / Scenic values	Unspecified	Unspecified	Unspecified
	Comments: Undivided interest.	Neighbor would see cut from	Scott La	ke. Stand still in fairly good	shape. Low acre stand.	May consider cutting in fut	ure.
17	Unavailable	2G: Too wet (sensitive soils, does not include access issues)	18	4A: No Markets Available for these Forest Products	Unspecified	Unspecified	Unspecified
	Comments: Very wet stand with	n low volumes of poor quality tr	ees.				
18	Unavailable	3G: Other Influence zones - See comments	31	2G: Too wet (sensitive soils, does not include access issues)	Unspecified	Unspecified	Unspecified
	Comments:						
20	Unavailable	2A: Adjacent landowner denied access	114	Unspecified	Unspecified	Unspecified	Unspecified
	Comments: access denied in 20	010.					
22	Unavailable	3L: Other wildlife concerns	26	Unspecified	Unspecified	Unspecified	Unspecified
	Comments: Travel corridor.						
23	Unavailable	3L: Other wildlife concerns	5	Unspecified	Unspecified	Unspecified	Unspecified
	Comments: Didn't want it cut.						

Crystal Falls Mgt. Unit

Scott Sebero : Examiner

24	Unavailable	3L: Other wildlife concerns	18	Unspecified	Unspecified	Unspecified	Unspecified
	Comments: Fravel Corridor.						
25	Unavailable	3L: Other wildlife concerns	17	3E: Easement / lease, non-military (e.g Consumers Power red pine, etc)	Unspecified	Unspecified	Unspecified
	Comments: Fravel corridor and u	ndivided interest.					
26	Unavailable	3L: Other wildlife concerns	23	Unspecified	Unspecified	Unspecified	Unspecified
	Comments: ravel corridor.						

Crystal Falls Mgt. Unit Scott Sebero : Examiner Compartment: 176
Year of Entry: 2015

Dominant Site Conditions

	2A	2G	3G	31	3L	5C
Aspen	49		15	87	86	19
Cedar						
Herbaceous Openland						
Lowland Conifers			93		0	
Lowland Deciduous	26	18	74			
Lowland Spruce/Fir						
Northern Hardwood	39					
Tamarack						
Upland Mixed Forest					17	
Upland Shrub						
Urban						
Total Forested Acres	114	18	181	87	103	19
Relative Percent		-	-	-	-	

*Due to limitations in the current Site Conditions Analysis tool, all nonforested acres are considered available. Future development will enable analysis of nonforested types.

Dominant Site Cond Availability	Dominant Site Condition	Acres	Other Site Condition	Other Site Condition	Other Site Condition	Other Site Condition
Unavailable	3I: Historical / archeological (add locked comments)	44	Unspecified	Unspecified	Unspecified	Unspecified
Comments: Needs arch survey.						
Unavailable	3L: Other wildlife concerns	8	3I: Historical / archeological (add locked comments)	2B: Unknown if access through adjacent landowner(s) is possible	Unspecified	Unspecified
Comments:						
	Unavailability Unavailable Comments: Needs arch survey. Unavailable	Unavailable	Unavailable	Unavailable 3I: Historical / archeological (add locked comments) Comments: Needs arch survey. Unavailable 3L: Other wildlife concerns 8 3I: Historical / archeological (add locked comments)	Unavailable 31: Historical / archeological (add locked comments) Comments: Needs arch survey. Unavailable 31: Other wildlife concerns 8 31: Historical / archeological (add locked comments) 2B: Unknown if access through adjacent landowner(s) is possible	Unavailable 31: Historical / archeological (add locked comments) Unavailable 31: Historical / archeological (add locked comments) Comments: Needs arch survey. Unavailable 31: Other wildlife concerns 8 31: Historical / archeological (add locked comments) 2B: Unknown if access through adjacent landowner(s) is possible

Crystal Falls Mgt. Unit

Scott Sebero : Examiner

10	Unavailable	3G: Other Influence zones - See comments	33	2G: Too wet (sensitive soils, does not include access issues)	Unspecified	Unspecified	Unspecified
	Comments: Wet lowland type I	ow volume cedar/tag alder bord	ering B	rule River.			
11	Unavailable	3G: Other Influence zones - See comments	11	2G: Too wet (sensitive soils, does not include access issues)	Unspecified	Unspecified	Unspecified
	Comments: Wet cedar/tag alde	er lowland bordering Brule River					
12	Unavailable	3G: Other Influence zones - See comments	17	2G: Too wet (sensitive soils, does not include access issues)	Unspecified	Unspecified	Unspecified
	Comments: Wet lowland type b	oordering Brule River.					
13	Unavailable	3G: Other Influence zones - See comments	43	2G: Too wet (sensitive soils, does not include access issues)	Unspecified	Unspecified	Unspecified
	Comments: Wet lowland type b	oordering Brule River.					
14	Unavailable	3G: Other Influence zones - See comments	15	1C: Other dept or div proc/practices	Unspecified	Unspecified	Unspecified
	Comments: Most of stand is a	buffer for the Brule River. Rema	ainder (of stand is in the 100 year flo	od plain and Fish Division	n has asked to not harvest	in this area.
15	Available	5C: Delay treatment for age/size class diversity or exceptional site quality	19	Unspecified	Unspecified	Unspecified	Unspecified
	Comments: Hold for ten years.	Trees are in good shape and a	re sma	all diameter.			

Crystal Falls Mgt. Unit

Scott Sebero : Examiner

16	Unavailable	1D: Interest Group / Neighbor	5	3D: Recreational / Scenic values	Unspecified	Unspecified	Unspecified			
	Comments: Undivided interest. Neighbor would see cut from Scott Lake. Stand still in fairly good shape. Low acre stand. May consider cutting in future.									
17	Unavailable	2G: Too wet (sensitive soils, does not include access issues)	18	4A: No Markets Available for these Forest Products	Unspecified	Unspecified	Unspecified			
	Comments: Very wet stand with low volumes of poor quality trees.									
18	Unavailable	3G: Other Influence zones - See comments	31	2G: Too wet (sensitive soils, does not include access issues)	Unspecified	Unspecified	Unspecified			
	Comments:									
20	Unavailable	2A: Adjacent landowner denied access	114	Unspecified	Unspecified	Unspecified	Unspecified			
	Comments: access denied in 20	010.								
22	Unavailable	3L: Other wildlife concerns	26	Unspecified	Unspecified	Unspecified	Unspecified			
	Comments: Travel corridor.									
23	Unavailable	3L: Other wildlife concerns	5	Unspecified	Unspecified	Unspecified	Unspecified			
	Comments: Didn't want it cut.									

Crystal Falls Mgt. Unit

Scott Sebero : Examiner

24	Unavailable	3L: Other wildlife concerns	18	Unspecified	Unspecified	Unspecified	Unspecified
	Comments: Fravel Corridor.						
25	Unavailable	3L: Other wildlife concerns	17	3E: Easement / lease, non-military (e.g Consumers Power red pine, etc)	Unspecified	Unspecified	Unspecified
	Comments: Fravel corridor and u	ndivided interest.					
26	Unavailable	3L: Other wildlife concerns	23	Unspecified	Unspecified	Unspecified	Unspecified
	Comments: ravel corridor.						

Crystal Falls Mgt. Unit

Compartment: 176 Year of Entry: 2015



Report 6 - PROPOSED SPECIAL CONSERVATION AREA* (SCA) DETAILS

* This is a partial list of SCAs for this compartment. Not included are those areas identified under other Department initiatives (Natural Rivers, Deer Wintering Areas, etc.). Those will be identified in separate, future map and report products.

SCA Name	SCA Category	Detail Type	Recommendation	Acres
176 removal Comments	Other SCA		SCA Removal	66

Crystal Falls Mgt. Unit Compartment: 176
Year of Entry 2015



Report 7 – EXISTING SPECIAL CONSERVATION AREA DETAILS

* This is a list of SCA's for this compartment along with a 1/4 mile buffer surrounding the compartment. Refer to the Special Conservation Area Map for locations of the below listed Conservation Areas.

Conservati Area	on Type	Description	ERA = Ecological Reference Area HCVA = High Conservation Value Area SCA = Special Conservation Area
SCA	Cold Water Lake	A coldwater lake has temperature and dissolved oxygen constocked trout populations and those of other coldwater fish conditions for coldwater fishes may occur in Michigan lakes groundwater inflows, or are located in colder (northern) are Director's action and designated as trout resources by Fisher	species to persist from year to year. Suitable s if they are relatively deep, have substantial eas of the state. Such lakes are established by
SCA	Cold Water Stream	A coldwater stream has temperature and dissolved oxygen stocked trout populations and those of other coldwater fish year to year. Coldwater streams in Michigan typically provide contributions of groundwater to their stream flows. Such streaming designated as trout resources by Fisheries Order 210.	species (e.g., slimy sculpin) to persist from de these conditions due to substantial
SCA	Riparian Area	A transitional area between aquatic and terrestrial ecosyste influences the aquatic ecosystem and vice-versa. Because streams and open water wetlands, riparian areas harbor a communities are ecologically and socially significant in the as aesthetics, habitat, bank stability, timber production, and	of the unique conditions adjacent to lakes, high diversity of plants and wildlife. Riparian ir effects on water quality and quantity, as well

s t	Crystal Falls Mgt. Unit			Report 8 – Forested Stands			Compartment: 176 Year of Entry: 2015	DNR DINGE
a n d	Level 4 Cover Type	Size Density	Acres	Stand Age	BA Range		General Comments:	MICHIGAN
1	4110 - Sugar Maple Association	Poletimber Well	39.1	87	111-140			
2	4134 - Aspen, Spruce/Fir	Sawtimber Well	48.7	87	51-80			
3	6117 - Lowland Deciduous, Mixed Coniferous	Poletimber Medium	25.8	87	1-50			
4	4134 - Aspen, Spruce/Fir	Poletimber Well	25.6	85	81-110			
5	4130 - Aspen	Sapling Well	24.7	6	Unspecified			
6	4130 - Aspen	Poletimber Well	5.4	85	81-110		two aged aspen.	
7	4319 - Mixed Upland Forest	Poletimber Well	18.6	85	81-110			
9	6120 - Lowland Cedar	Sawtimber Well	4.6	101	111-140			
10	4130 - Aspen	Sapling Well	16.6	6	Unspecified			
11	6128 - Lowland Coniferous, Mixed Deciduous	Poletimber Poor	33.0	85	1-50			
11	6128 - Lowland Coniferous, Mixed Deciduous	Poletimber Poor	33.0	85	1-50			
12	6121 - Tamarack	Sawtimber Well	14.7	85	81-110			
13	6120 - Lowland Cedar	Sawtimber Medium	9.4	101	51-80			
14	4130 - Aspen	Sapling Well	32.8	3	Unspecified			
16	4134 - Aspen, Spruce/Fir	Poletimber Well	22.6	85	81-110			
17	4134 - Aspen, Spruce/Fir	Poletimber Well	85.0	40	51-80			
18	6120 - Lowland Cedar	Poletimber Well	19.6	101	81-110			
19	4134 - Aspen, Spruce/Fir	Poletimber Well	16.4	88	81-110			

S t	Crystal Falls	s Mgt. Unit		Report 8	Report 8 – Forested Stands		Compartment: 176 Year of Entry: 2015	DNR DRATURAL PROBLEM
a n d	Level 4 Cover Type	Size Density	Acres	Stand Age	BA Range		General Comments:	MICHIGAN .
20	6120 - Lowland Cedar	Sawtimber Well	9.5	101	81-110			
21	6128 - Lowland Coniferous, Mixed Deciduous	Poletimber Medium	10.7	85	1-50			
22	6124 - Lowland Spruce- Fir	Poletimber Medium	16.8	87	1-50			
23	4134 - Aspen, Spruce/Fir	Poletimber Well	51.6	87	81-110			
23	4134 - Aspen, Spruce/Fir	Poletimber Well	51.6	87	81-110			
25	4110 - Sugar Maple Association	Poletimber Well	7.1	88	81-110			
28	4130 - Aspen	Poletimber Well	31.9	55	81-110			
29	4130 - Aspen	Sapling Well	89.9	8	Unspecified			
30	4130 - Aspen	Poletimber Well	6.9	55	81-110			
31	6117 - Lowland Deciduous, Mixed Coniferous	Poletimber Medium	43.0	88	1-50			
32	4110 - Sugar Maple Association	Poletimber Well	13.9	88	81-110			
34	4130 - Aspen	Poletimber Well	18.7	55	51-80			
35	4130 - Aspen	Sapling Well	36.5	8	Unspecified			
37	4110 - Sugar Maple Association	Poletimber Well	284.7	88	81-110			
38	6121 - Tamarack	Poletimber Well	5.4	88	81-110			
39	4130 - Aspen	Sapling Well	5.8	8	Unspecified			
40	4134 - Aspen, Spruce/Fir	Poletimber Well	14.7	88	81-110			
41	4130 - Aspen	Sapling Well	9.8	28	Unspecified		trespass	_

S t	Crystal Fall	Crystal Falls Mgt. Unit			- Forested Stands	Compartment: 176 Year of Entry: 2015
a n d	Level 4 Cover Type	Size Density	Acres	Stand Age	BA Range	General Comments:
42	6117 - Lowland Deciduous, Mixed Coniferous	Poletimber Medium	18.4	88	1-50	
44	4130 - Aspen	Poletimber Well	55.8	45	81-110	
45	6117 - Lowland Deciduous, Mixed Coniferous	Poletimber Well	31.0	88	51-80	
47	4130 - Aspen	Poletimber Well	15.3	45	81-110	
48	4130 - Aspen	Poletimber Well	24.0	88	81-110	
49	4110 - Sugar Maple Association	Poletimber Well	36.5	88	111-140	
50	4110 - Sugar Maple Association	Poletimber Well	70.5	88	111-140	
51	4134 - Aspen, Spruce/Fir	Poletimber Well	15.2	45	51-80	
52	4134 - Aspen, Spruce/Fir	Poletimber Well	4.1	88	81-110	
53	6122 - Black Spruce	Poletimber Medium	2.7	88	1-50	



Stand	Cover Type	Acres	Managed Site	General Comments:
8	3205 - Mixed Upland Shrub	4.5	No	
15	3102 - Grass	0.7	No	
24	3102 - Grass	6.5	No	
26	3205 - Mixed Upland Shrub	2.4	No	
27	3205 - Mixed Upland Shrub	4.7	No	
33	3205 - Mixed Upland Shrub	10.2	No	
36	122 - Road/Parking Lot	86.1	No	
43	3205 - Mixed Upland Shrub	2.0	No	
46	3205 - Mixed Upland Shrub	13.0	No	