

Compartment Review Presentation

Gwinn Forest Management Unit Compartment 32223 Entry Year 2016 Acreage: 956.91060000 County Marquette Management Area: Chain Lakes Moraine

Revision Date: 2014-09-18

Stand Examiner: Jason Caron

Legal Description:

T46N R29W, Sections 13 & 14.

Identified Planning Goals:

Focus on regenerating short lived species such as aspen, birch, spruce and fir. Promote pine regeneration on upland sites.

Soil and topography:

Surface sediments consist of coarse-textured glacial till. The topography ranges from level swamps with islands of rock outcrop/highlands within, level wetland drainages and creek bottoms, to rolling or only slightly hilly upland terrain.

Ownership Patterns, Development, and Land Use in and Around the Compartment:

State ownership within this area is a scattered checkerboard arrangement. Corporate forest holdings surround state land along with some large blocks of private ownership as well. Development is very limited with a few seasonal hunting camps here and there. Production of forest products along with recreational activities such as hunting, trapping and snowmobiling make up the land uses in the compartment.

Unique Natural Features:

The large treed bog complex within Section 13 is very unique with numerous rock outcrop islands scattered throughout.

Archeological, Historical, and Cultural Features:

No Archeological, Historical, or Cultural Features known.

Special Management Designations or Considerations:

Stand 36 has been labeled as a Type 1 old growth stand. Very large white and red pine scattered throughout the stand.

Watershed and Fisheries Considerations:

No fisheries concerns within this compartment. Apply best management practices when cutting near any water body or stream.

Wildlife Habitat Considerations:

Compartment 223 is found within the Chain Lakes Moraine Management Area; on a Disintegration Moraine in Southwestern Marquette County. The dominant Natural Communities are dry mesic northern forests, poor conifer swamps, and mesic northern forests. This management area offers opportunities to increase diversity and perhaps long-term oak sustainability through under planting white and red pine. Another priority is to maintain or increase wildlife corridors especially along riparian corridors. Wildlife management issues in the management area are: mast (hard and soft); habitat fragmentation; mature forest conditions; mesic conifer; course woody debris; and retention or development of large living and dead standing trees (for cavities). This management area represents approximately ¼ of the oak resource on WUP state forest.

The following have been identified as featured species for Chain Lakes Management Area: black bear, gray jay, pileated woodpecker, Northern goshawk, red crossbill.

Mineral Resource and Development Concerns and/or Restrictions

Surface sediments consist of coarse-textured glacial till. The glacial drift thickness varies between 50 and 100 feet. The Precambrian Archean Granite/Gneiss subcrops below the glacial drift. This rock could be used as a building or dimension stone. Gravel pits are not located in the area, but potential may be good. The abandoned Republic iron mine is located to the west. This compartment has not been leased for metallic exploration recently. There is no economic oil and gas production in the UP.

Vehicle Access:

The only vehicle access that exists is an gated two track off from County Road FF that heads into the southwest part of the compartment. The gate was installed in the early '90's. A management easement is needed to ensure future access.

Survey Needs:

No survey needs are required for this year of entry.

Recreational Facilities and Opportunities:

No developed recreational facilities exist within this compartment. Activities that do occur within this compartment include hunting, berry picking, hiking, fishing and trapping.

Fire Protection:

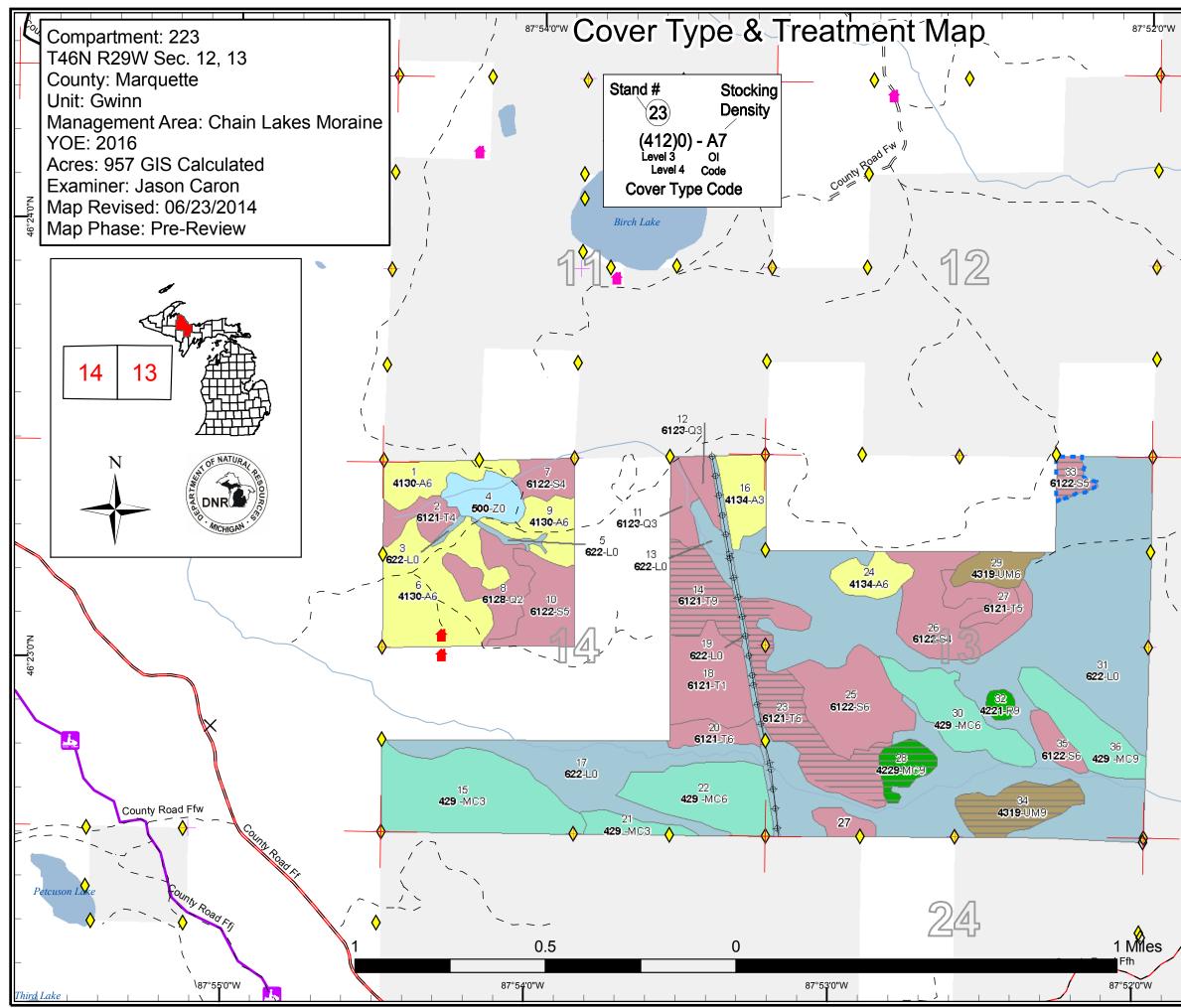
This compartment is included within the "581 Zone Dispatch" area which provides for a pre-planned dispatch of specified fire equipment from within the Gwinn and Crystal Falls Management Units. This dispatch is dependent on the severity of forecast burning conditions for the specified day. Areas of jack pine and red pine cover types with the encroachment of recreational seasonal dwellings have warranted this pre-planning. Mutual aide agreements with local township volunteer fire departments also provide critical fire suppression response, especially in the area of structure fire and/or protection, and evacuations. It is worth mentioning that the numerous islands within the treed bog complex have a fire history as evidenced by old lightning scars, charred stumps and the prescense of paper birch.

Additional Compartment Information:

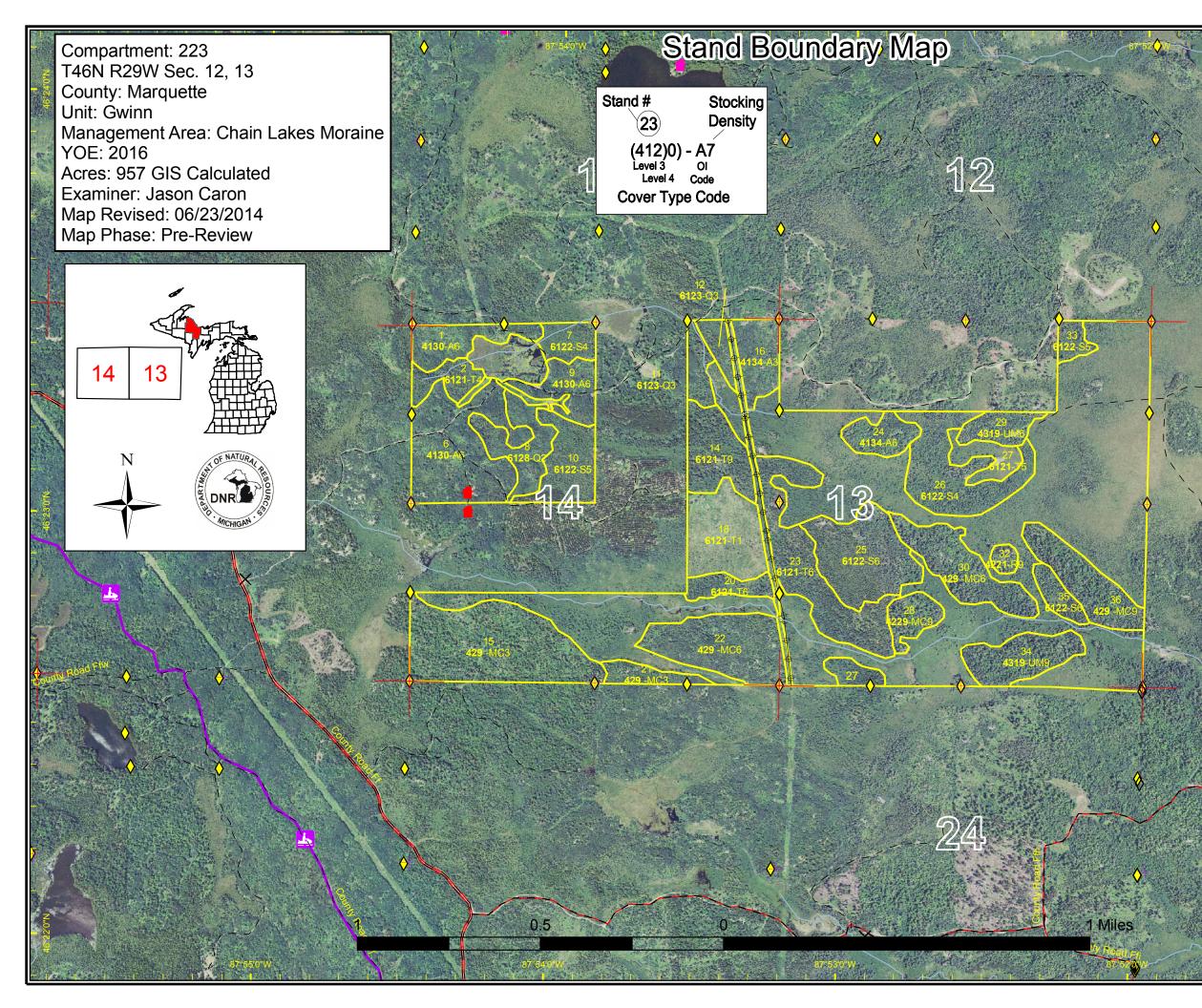
The following reports from the Inventory are attached: Total Acres by Cover Type and Age Class Cover Type by Harvest Method Proposed Treatments – No Limiting Factors Proposed Treatments – With Limiting Factors Stand Details (Forested and Nonforested) Dedicated and Proposed Special Conservation Areas Site Condition Details

The following information is displayed, where pertinent, on the attached compartment maps:

Base feature information, stand boundaries, cover types, and numbers Proposed treatments Site condition boundaries Details on the road access system



	87°51'0"W	、
-		``
	Legend	
	Remonumented Section Corners	/ -
	— Miris Corners	
	PLSS Corner	
~	Highway	• • r -
	County Paved Roads	♦′_
	Paved Roads County Croud Roads	$/ \overline{\langle}$
	 County Gravel Roads Gravel Roads 	Z_
、 、	 – Poor Dirt Roads 	24.0
1	County Poor Dirt Roads	♦
\mathbf{i}	Trail (Non-Recreation)	 –
	X Gate	\sim
	+ + Powerline	\ <u>\</u> _
	Snowmobile Trail	
	🚣 Snowmobile Trails	♦ ^
	🕇 Cabin	Ì
	 Seasonal Dwelling 	
	Stream	
	Intermittent Stream	x
	Lakes and Rivers	
	State Forest Land	
/ -	Treatments w/ Site Condition	_
	Treatments w/ Site Condition	
	Treatments	♦ -
	Clearcut (w/Reserves, Patch/Strip)	,
	Forest Stands	_
\mathbf{X}	Level 3	
١.	413 - Aspen Types	
١	422 - Natural Pines	_
	429 - Mixed Upland Conifers	t6°23'0"N
	 431 - Upland Mixed Forest 612 - Lowland Coniferous Forest 	46°2
	Non-Forest Stands	
	Level 3	
	500 - Water	
	622 - Lowland Shrub	
$\overline{}$		
_		
	\diamond	
		-
		_
Co	ing Q	>
	¹ /1/1 Ro ³⁴ Ccr 87°51'0"W	-
	C _C , 87°51'0"W	



Legend

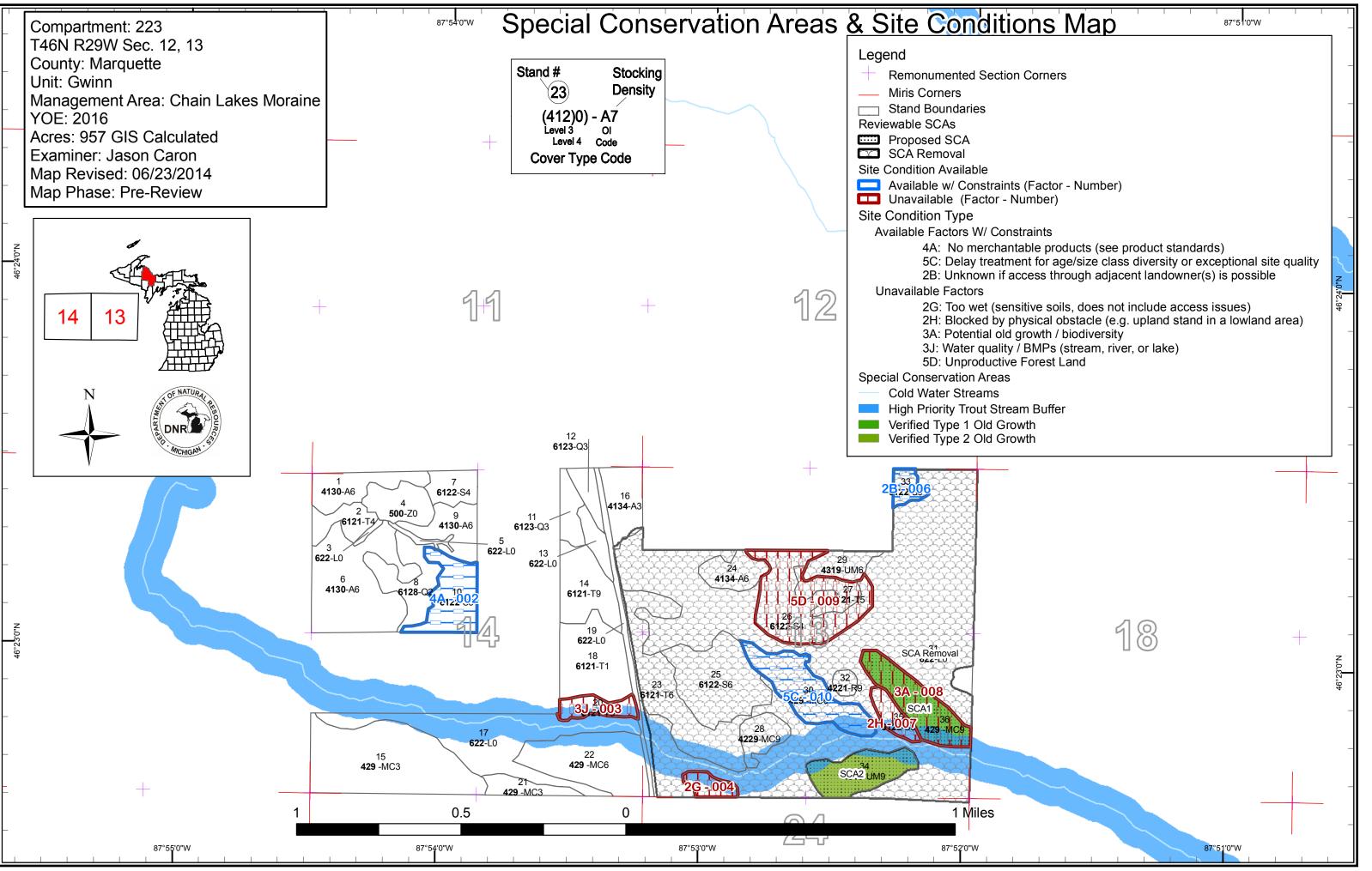
- Miris Corners
- Remonumented Section Corners
- PLSS Corner
- Highway
- County Paved Roads
- Paved Roads
- County Gravel Roads
- = = Gravel Roads
- – Poor Dirt Roads
- --- County Poor Dirt Roads
- Trail (Non-Recreation)
- X Gate
- ↔ Powerline
 - Snowmobile Trail
- Legislation Snowmobile Trails
- Cabin
- Seasonal Dwelling
- Stream
- Intermittent Stream
- Stand Boundaries

Forest Stands

- Level 3
- 413 Aspen Types
- 422 Natural Pines
- 429 Mixed Upland Conifers
- 431 Upland Mixed Forest
- 612 Lowland Coniferous Forest

Non-Forest Stands

- Level 3
- 500 Water
- 622 Lowland Shrub



itions Map	87°51'0"W	
ection Corners		

fire equipment from within the Gwinn and Crystal Falls Management Units. This dispatch is dependent on the severity of forecast burning conditions for the specified day. Areas of jack pine and red pine cover types with the encroachment of recreational seasonal dwellings have warranted this pre-planning. Mutual aide agreements with local township volunteer fire departments also provide critical fire suppression response, especially in the area of structure fire and/or protection, and evacuations. It is worth mentioning that the numerous islands within the treed bog complex have a fire history as evidenced by old lightning scars, charred stumps and the prescense of paper birch.

Additional Compartment Information:

The following reports from the Inventory are attached: Total Acres by Cover Type and Age Class Cover Type by Harvest Method Proposed Treatments – No Limiting Factors Proposed Treatments – With Limiting Factors Stand Details (Forested and Nonforested) Dedicated and Proposed Special Conservation Areas Site Condition Details

The following information is displayed, where pertinent, on the attached compartment maps: Base feature information, stand boundaries, cover types, and numbers Proposed treatments Site condition boundaries Details on the road access system

Report 1 – Total Acres by Cover Type and Age Class

Gwinn Mgt. Unit Jason Caron : Examiner

Compartment 223 Year of Entry 2016



Age Class

		a.o	^{Ta} zo	1222	and and a second	10 ⁴⁹	30.30	80 00 00 00 00 00 00 00 00 00 00 00 00 0	10 10	\$0 ³⁸ 6	0 ⁰	001.001	10,179	100× 150	AS AS	
Aspen	0	0	15	80	11	0	0	0	0	0	0	0	0	0	107	
Lowland Conifers	0	0	15	19	0	0	0	0	0	0	0	0	0	0	33	
Lowland Shrub	358	0	0	0	0	0	0	0	0	0	0	0	0	0	358	
Lowland Spruce/Fir	0	0	0	0	10	0	0	37	49	21	0	0	0	0	116	
Natural Mixed Pines	0	0	0	0	0	0	0	0	0	0	0	0	10	0	10	
Red Pine	0	0	0	0	0	0	0	0	3	0	0	0	0	0	3	1
Tamarack	30	0	0	0	10	0	0	16	51	0	0	22	0	0	129	1
Upland Conifers	0	61	44	0	0	0	0	27	0	0	0	0	24	0	156	1
Upland Mixed Forest	0	0	0	0	10	0	0	0	0	0	21	0	0	0	31	1
Water	14	0	0	0	0	0	0	0	0	0	0	0	0	0	14]
Total	402	61	73	99	41	0	0	80	103	21	21	22	34	0	957]



MICHIGAN .	Gwinn Mgt. Unit						Compartment	223
	Year of Entry 2016						Total Compartment Acres:	
			Acre	es by Treatr	nent Type			
	Commercial Harvest - 95	Tree Planting - 0	(Other - 0				
	Habitat Cut - 0	Opening Maintena	ance - 0					
			Cov	ver Type by	Harvest Me	thod		
			Central C	Section 1	Store Contraction	Not Log Contraction of the second		
	Lowland Coniferous	Forest	64 0	0 0	0 0	64		
	Natural Pines		10 0	0 0	0 0	10		
	Linland Mixed Feren	ł	21 0	0 0	0 0	21		
	Upland Mixed Forest		v	ů ů	• •	21		

••								ting Factor		Year of Entry 2016	DNR DNR
d	Treatn Nam		Acres	CoverType	Size Density	Stand Age	BA Range	Treatment Type	Treatment Method	Cover Type Objective	Approval Status
14 33	222301	4-Cut	22.4	6121 - Tamarack	High Density Log	110 I		Harvest	Clearcut with Reserves	6117 - Lowland Deciduous, Mixed Coniferous	Cmpt. Review Proposal
Prescrip Specs:				es. Do not cut pine, purposes. Include ta						boundary to retain a pa w.	atch of mature
<u>Other</u> Comme			•	d is falling apart. Sta ration due to 3' of sn		ith of thi	s was cut i	in 2008 and has r	egenerated back f	airly well although I car	n only see
<u>Next</u> Steps:	F	ollow-up	treatment	with a regeneration	survey as pe	r the wo	ork instructi	ons. Acceptable	regeneration includ	les: fir, spruce and tam	arack.
roposed tart Dat)/01/2015	5								
23 32	222302	3-Cut	36.7	6121 - Tamarack	High Density Pole	85		Harvest	Clearcut with Reserves	6117 - Lowland Deciduous, Mixed Coniferous	Cmpt. Review Proposal
Prescrip Specs:				es. Do not cut pine, purposes. Include ta						boundary to retain a pa w.	atch of mature
<u>Other</u> Comme	<u>ents:</u> a		1.8 acre							d was split due to age, Creek and will be part o	
<u>Next</u> Steps:				with a regeneration	survey as pe	r the wo	ork instructi	ons. Acceptable	regeneration includ	les: fir, spruce and tar	arack.
roposed)/01/2015	5								
28 32	222302	8-Cut	10.0	42290 - Natural Mixed Pine	High Density Log	180 I	81-110	Harvest	Clearcut with Reserves	429 - Mixed Upland Conifers	Cmpt. Reviev Proposal
Prescrip Specs:				es. Do not cut white e edges of stand if r					pecies to try and pr	omote pine regeneratio	on. Include win
<u>Other</u> Comme		tand cor	sists of a	small pine island. By	y removing al	l species	s except th	e pine I am hopin	ig to get some pine	e to regenerate within t	he understory.
<u>Next</u> Steps:				with a regeneration ruce, red and white p		r the wo	ork instructi	ons. Acceptable	regeneration incluc	les: oak, aspen, maple	, cherry, birch,
roposed start Dat)/01/2015	5								
34 32	222303	4-Cut	21.0	4319 - Mixed Upland Forest	High Density Log	100	81-110	Harvest	Clearcut with Reserves	4319 - Mixed Upland Forest	Cmpt. Reviev Proposal
Prescrip Specs:				res. Do not cut pine, nd. Include white sp					. Red line buffer al	ong the wetland edge	will serve as
<u>Other</u> Comme	ents:			tered white pine with				0	,		
	tł	hat heads	NW from	n a grass opening ar	nd ends 700+	feet fror	n the stand	d boundary.		3/224. A haul road exis	
<u>Vext</u> Steps:	b			with a regeneration ruce, red and white p		r the wo	ork instructi	ons. Acceptable	regeneration incluc	les: aspen, maple, che	rry, birch,
roposed	<u>d</u>)/01/2015	_								

S t		Gwin	nn Mgt. Unit	Report 4		eatment Site Con	ts Prescribed	l with	Compartment: 223 Year of Entry 2016	DRR PRODUCT
a n d	Treatment Name	Acres	CoverType	Size Density	Stand Age	BA Range	Treatment Type	Treatment Method	Cover Type Objective	Approval Status
33	32223033-Cut	5.4 6	122 - Black Spruce	Medium Density Pole	83		Harvest	Clearcut with Reserves	6124 - Lowland Spruce-Fir	Cmpt. Review Proposal
Presc Spec:			s. Retention will inclu vildlife). Do not cut p			•		•	nd. Ensure buffer includ	es tamarack
<u>Other</u> Comr	. ,	acre stand o	of poorer quality timb	er.						
<u>Next</u> Steps			with a regeneration s d, balsam fir, white a					regeneration inclu	des: aspen, maple, che	rry, yellow and
Propo Start		15								
<u>Limiti</u>	ng Factor	2B: Ur	nknown if access thr	ough adjac	ent lando	wner(s) is	possible			
Ac	Total Treatmer creage Propose									

-

 \sim

Report 5 – Site Conditions

Gwinn Mgt. Unit

Jason Caron : Examiner

Compartment 223 Year of Entry 2016

Availability for Management

Total	Acres	Acres		Domina	nt Site	e Conc	dition	5				
Acres	Available	Not Available		No	5D	5C	4A	ЗJ	3A	2H	2G	2B
107	107		Aspen	107								
33	33		Lowland Conifers	33								
116	73	43	Lowland Spruce/Fir	46	36		21			7		5
10	10		Natural Mixed Pines	10								
3	3		Red Pine	3								
129	105	24	Tamarack	105	10			8			6	
156	132	24	Upland Conifers	104		27			24			
31	31		Upland Mixed Forest	31								
585	494	91	Total Forested Acres	440	46	27	21	8	24	7	6	5
	84%	16%	Relative Percent									

*Due to limitations in the current Site Conditions Analysis tool, all nonforested acres are considered available. Future development will enable analysis of nonforested types.

	Dominant Site Cond Availability	Dominant Site Condition	Acres	Other Site Condition	Other Site Condition	Other Site Condition	Other Site Condition
002	Available	4A: No merchantable products (see product standards)	21	No Limiting Factor			
(Comments:						
003	Not Available	3J: Water quality / BMPs (stream, river, or lake)	8				
(Comments:						
004	Not Available	2G: Too wet (sensitive soils, does not include access issues)	6				
(Comments:						

		Gwinn Mgt. Unit Caron : Examiner		Report 5 – Site Conditions	Compartment 223 Year of Entry 2016
006	Available	2B: Unknown if access through adjacent landowner(s) is possible	5		
С	omments:				
007	Not Available	2H: Blocked by physical obstacle (e.g. upland stand in a lowland area)	7	2E: Road needed	
	omments: /ould have to free	ze across stagnant black spruc	e type	ground.	
008	Not Available	3A: Potential old growth / biodiversity	24		
-	omments: ype 1 old growth.				
009	Not Available	5D: Unproductive Forest Land	46	2G: Too wet (sensitive soils, does not include access issues)	
-	omments: tagnant black spr	uce and tamarack. Very wet sta	nd.		
010	Available	5C: Delay treatment for age/size class diversity or exceptional site quality	27	2E: Road needed	
-	omments: elay treatment un	til the spruce stand to the West	(stand	25) is harvested. Access from the South is diffice	ult due to the crossing of West Branch Creek.



Report 6 – PROPOSED SPECIAL CONSERVATION AREA* (SCA) DETAILS

* This is a partial list of SCAs for this compartment. Not included are those areas identified under other Department initiatives (Natural Rivers, Deer Wintering Areas, etc.). Those will be identified in separate, future map and report products.

SCA Name	SCA Category	Detail Type	Recommendation	Acres
SCA2	Type 1 or Type 2 Old Growth	Verified Type 2 Old Growth Area	SCA	21.0
Comments				
It appears stand may ha some large red pine as v	0 1	hard to tell with so much snow. Large	white pine scattered thro	ughout with
SCA1	Type 1 or Type 2 Old Growth	Verified Type 1 Old Growth Area	SCA	24.0
Comments				
Type 1 Old Growth. No e	evidence of logging and large white pir	he and red pine throughout.		
SCA Removal	Potential Old Growth		SCA Removal	543.5
Comments				



Report 7 – EXISTING SPECIAL CONSERVATION AREA DETAILS

* This is a list of SCA's for this compartment along with a 1/4 mile buffer surrounding the compartment. Refer to the Special Conservation Area Map for locations of the below listed Conservation Areas.

Conservatio Area	on Type	Description	ERA = Ecological Reference Area HCVA = High Conservation Value Area SCA = Special Conservation Area
SCA	Archaeological Site	An aquatic or terrestrial area of the State that contains physical sites of cultural and historical significance that may occur upon bottomlands. They include thousands of Native American settle and British outposts, nineteenth century logging camps, mines the Great Lakes, there are shipwrecks and other remains docur be identified by Natural heritage data from the State Historic Pre this compartment will be implemented in such a manner as to m the sensitive nature of this information, no further detail about lo	terrestrial areas and Great Lakes ments and burial sites, as well as French and homesteads. Beneath the waters of nenting the maritime trade. Such sites may eservation Office. Proposed treatments in naintain the integrity of these sites. Due to
SCA	Cold Water Stream	A coldwater stream has temperature and dissolved oxygen con- stocked trout populations and those of other coldwater fish spec year to year. Coldwater streams in Michigan typically provide th contributions of groundwater to their stream flows. Such stream designated as trout resources by Fisheries Order 210.	cies (e.g., slimy sculpin) to persist from ese conditions due to substantial
SCA	Riparian Area	A transitional area between aquatic and terrestrial ecosystems influences the aquatic ecosystem and vice-versa. Because of the streams and open water wetlands, riparian areas harbor a high communities are ecologically and socially significant in their effect as aesthetics, habitat, bank stability, timber production, and the	ne unique conditions adjacent to lakes, diversity of plants and wildlife. Riparian ects on water quality and quantity, as well

S	Gwin	n Mgt. Unit		Report 8	– Forested	Stands Compartment: 223	NATURAL RESOUR
t a n d	Level 4 Cover Type	Size Density	Acres	Stand Age	BA Range	General Comments:	CHIGAN .
1	4130 - Aspen	High Density Pole	16.1	31		Stand cut in 1982. Stand of poorer quality aspen, Hypoxylon killed some of the aspen within the stand. East finger of sta consists of tamarack, red pine and balsam fir.	
2	6121 - Tamarack	Low Density Pole	9.8	40		Stand of low quality tamarack and black spruce, wet groun Estimated age due to frozen trees.	ıd.
6	4130 - Aspen	High Density Pole	48.7	31		Stand was cut in 1982. Poorer quality stand of aspen. Hypoxylon is killing a few trees here and there. Some pock decline as well. Large white pine scattered within the stand Timber gets poorer within the stand as you head west.	
7	6122 - Black Spruce	Low Density Pole	9.6	40		Tag alder swamp with scattered tamarack and black spruc Low, wet ground. A small patch of decent black spruce exist the east corner but otherwise poorly stocked wet ground	s on
8	6128 - Lowland Coniferous, Mixed Deciduous	Medium Density	19.0	31		Lowland stand of nice black spruce,tamarack,white pine an balsam fir regeneration. Thick tag alder throughout.	nd
9	4130 - Aspen	High Density Pole	15.4	31		Cut in 1982. Aspen is ok quality, some hypoxylon within th stand but it is holding up fairly well.	ne
10	6122 - Black Spruce	Medium Density Pole	21.1	90		Stand of stagnant black spruce mixed with a few tamarack a cedar. Wet ground, thick tag alder and american holly within understory. Depending on what corners I find this spring the may be a small strip of red pine in the SW corner of this sta	the ere
11	6123 - Lowland Fir	High Density Sapling	8.2	20		Stand may have been picked through years ago. What rema are a few mature black spruce with thick balsam fir and ta alder regeneration underneath.	
12	6123 - Lowland Fir	High Density Sapling	6.3	26		Stand cut in 1987. Nice lowland regeneration throughout th stand.	ne
14	6121 - Tamarack	High Density Log	22.4	110		Stand of lowland black spruce and tamarack. Timber is old areas of old blowdown exist throughout the stand. Areas th have blowndown are regenerating to back to balsam fir. Th tag alder understory, Tamarack is declining within the star	at ick
15	429 - Mixed Upland Conifers	High Density Sapling	60.7	13		Stand was cut in 2001. A mix of balsam fir and red maple haregenerated back. Scattered large diameter white pine and pine left as residual. Haul road has filled in with nice red pi and white pine.	red
16	4134 - Aspen, Spruce/Fir	High Density Sapling	15.4	26		Cut in 1987. Nice regeneration throughout. A good mix of conifer and deciduous within the stand.	f
18	6121 - Tamarack	Low Density Sapling	30.3	7		Cut in 2006. Tamarack and black spruce regeneration is pol through the snow but hard to see if there is smaller regeneration. Overall it looks like stand is forested. Tag alde pretty thick. A few remnant pole sized black spruce and tamarack scattered throughout the stand. Northeast corner the stand has filled in with poorer quality quaking aspen.	er is

Gwin	Gwinn Mgt. Unit			– Forested	Stands Compartment: 223 Year of Entry: 2016	
Level 4 Cover Type	Size Density	Acres	Stand Age	BA Range	General Comments:	
6121 - Tamarack	High Density Pole	8.4	85		Mixed stand of black spruce and tamarack. Stand was left as a buffer along west branch creek.	
429 - Mixed Upland Conifers	High Density Sapling	7.8	27		Mixed stand of conifer, aspen and red maple. Stand has good stocking of decent quality.	
429 - Mixed Upland Conifers	High Density Pole	35.8	27		Stand of mixed species of decent quality. Some areas of high ground, some low ground. Aspen is poorer quality. Budworm damage on balsam fir. Most of the young white pine has been damaged by weevil.	
6121 - Tamarack	High Density Pole	42.5	85		Stand is old and in tough shape. Pockets of blowndown exist throughout. I also noticed some dead tamarack and black spruce.	
4134 - Aspen, Spruce/Fir	High Density Pole	11.3	40		Stand of maturing quaking aspen and balsam fir with some scattered red maple within the stand. Aspen and balsam fir are good quality. The north side of the stand contains smaller diameter timber.	
6122 - Black Spruce	High Density Pole	36.7	75		Stand is slightly younger than the spruce and tamarack to the West of it. Stand is dense and smaller diameter. Very little blowdown within this stand.	
6122 - Black Spruce	Low Density Pole	36.0	83	Stand of stagnant tamarack, trees are stunted and small. Thick tag alder within the understory.		
6121 - Tamarack	Medium Density Pole	15.5	72	Stand of lower density tamarack. A high water table exists. Thick tag alder underneath.		
42290 - Natural Mixed Pine	High Density Log	10.0	180	81-110	10 Stand with massive scattered red pine and white pine throughout, Measured a white pine within the stand at 40" DBH. The white spruce and balsam are falling out of the stand. Red maple is decent within the stand.	
4319 - Mixed Upland Forest	High Density Pole	10.0	40		Cut sometime between 1977 thru 1980. Stand is a mix of fir, aspen and red maple.	
429 - Mixed Upland Conifers	High Density Pole	27.3	73		A fair amount of dead white spruce and balsam on the ground. Stand is a mix of numerous species. White spruce, balsam and aspen is in tough shape. The red maple, red pine and white birch is in good condition.	
42210 - Natural Red Pine	High Density Log	3.2	85	81-110	Stand consists of a small rock island with log sized white pine and red pine of decent quality.	
6122 - Black Spruce	Medium Density Pole	5.4	83		Small stand of lowland black spruce mixed with balsam fir. Stand is very small.	
	Level 4 Cover Type6121 - Tamarack429 - Mixed Upland Conifers429 - Mixed Upland Conifers6121 - Tamarack4134 - Aspen, Spruce/Fir6122 - Black Spruce6122 - Black Spruce6121 - Tamarack42290 - Natural Mixed Pine4319 - Mixed Upland Forest429 - Mixed Upland Pine429 - Mixed Upland Pine	Level 4 Cover TypeSize Density6121 - TamarackHigh Density Pole429 - Mixed Upland ConifersHigh Density Pole429 - Mixed Upland ConifersHigh Density Pole6121 - TamarackHigh Density Pole6121 - TamarackHigh Density Pole6122 - Black SpruceLow Density Pole6122 - Black SpruceLow Density Pole6121 - TamarackMedium Density Pole6122 - Black SpruceLow Density Pole6121 - TamarackMedium Density Pole6122 - Black SpruceLow Density Pole42290 - Natural Mixed PineHigh Density Pole4210 - Natural Mixed PineHigh Density Pole42210 - Natural Red PineHigh Density Pole42210 - Natural Red PineHigh Density Pole42210 - Natural Red PineHigh Density Pole	Level 4 Cover TypeSize DensityAcres6121 - TamarackHigh Density Pole8.4429 - Mixed Upland ConifersHigh Density Pole7.8429 - Mixed Upland ConifersHigh Density 	Level 4 Cover TypeSize DensityAcresStand Age6121 - TamarackHigh Density Pole8.485429 - Mixed Upland ConifersHigh Density Sapling7.827429 - Mixed Upland ConifersHigh Density Pole35.8276121 - TamarackHigh Density Pole42.5856121 - TamarackHigh Density Pole42.5854134 - Aspen, Spruce/FirHigh Density Pole11.3406122 - Black SpruceLow Density Pole36.7756122 - Black SpruceLow Density Pole36.0836121 - TamarackMedium Density Pole15.5726122 - Black SpruceLow Density Pole36.0836121 - TamarackMedium Density Pole10.04042290 - Natural Mixed PineHigh Density Pole10.0404319 - Mixed Upland ForestHigh Density Pole27.37342210 - Natural Red PineHigh Density Pole3.2856122 - Black SpruceMedium So3.285	Level 4 Cover TypeSize DensityAcresStand AgeBA Range6121 - TamarackHigh Density Pole8.485429429 - Mixed Upland ConifersHigh Density Sapling7.827429429 - Mixed Upland ConifersHigh Density Pole35.8274296121 - TamarackHigh Density Pole35.8274206121 - TamarackHigh Density Pole42.5854134 - Aspen, Pole11.3406122 - Black SpruceHigh Density Pole36.775756122 - Black SpruceLow Density Pole36.08341106121 - TamarackMedium Density Pole15.57242290 - Natural Mixed4139 - Mixed Upland PineHigh Density Pole10.040429 - Mixed Upland41319 - Mixed Upland ForestHigh Density Pole27.37342210 - Natural Red PoleHigh Density Pole3.28581-11042210 - Natural Red PineHigh Density Pole3.28581-110	

S t a n d	Gwinn Mgt. Unit			Report 8	– Forested	Stands Compartment: 223 Year of Entry: 2016
	Level 4 Cover Type	Size Density	Acres	Stand Age	BA Range	General Comments:
34	4319 - Mixed Upland Forest	High Density Log	21.0	100	81-110	Scattered large white pine and red pine throughout the stand. White birch is in tough condition and is falling apart. A thick understory of balsam fir exists.
35	6122 - Black Spruce	High Density Pole	7.2	85		Stand of decent quality black spruce and tamarack. A few pockets of old blowdown exist, these areas are already starting to regenerate back to a mix of tamarack, black spruce and tag alder.
36	429 - Mixed Upland Conifers	High Density Log	24.0	180	111-140	A very unique stand of super canopy white pine and red pine scattered throughout. Alot of balsam fir blown down. A few large red pine and white pine blown over as well. A thick balsam fir understory exists within the stand. Some very impressive white and red pine within this stand.

Gwinn Mgt. Unit

Compartment: 223



Year of Entry: 2016

Stand	Cover Type	Acres	Managed Site	Management Priority (Objective)	General Comments:
3	6220 - Alder/willow	1.1	No	Unspecified	
4	50 - Water	13.7	No	Unspecified	
5	6220 - Alder/willow	2.2	No	Unspecified	
13	6220 - Alder/willow	6.4	No	Unspecified	
17	6220 - Alder/willow	54.0	No	Unspecified	Scattered large tamarack scattered on the west side of this stand.
19	6220 - Alder/willow	9.7	No	Unspecified	
31	6220 - Alder/willow	284.7	No	Unspecified	Some areas have scattered mature tamarack within this stand.