

Revision Date: September 1, 2011

Stand Examiner: Tori Irving

Legal Description: T49N, R9W, Sect. 13, 14, 23-25, 27

RMU (if applicable): Deer Park Management Area

Management Goals: Vegetative management for the Deer Park Management Area will emphasize balancing the age classes of jack pine and red pine, and provide various timber products. Management will maintain or enhance wildlife habitat.

Soil and Topography: About half of the compartment is Rubicon-Spot complex. Other types include: Rubicon sand, Carbondale, Lupton, and Tawas soils; Dawson, Greenwood, and Loxley soils; Rousseau-Spot complex, Spot-Dawson complex, Spot-Dawson peats, Paquin-Finch sands, Croswell-Spot complex, and Wallace sand.

Ownership Patterns, Development, and Land Use in and Around the Compartment: The main portion of this compartment is a large block of state land. There are three outlying parcels that are surrounded by private land. Some of the private parcels have seasonal cabins and posted no trespassing signs. There are many opportunities for recreation, including, but not limited to, hunting, ORV, snowmobiling, hiking, fishing, and berry-picking, within and surrounding the compartment. Much of the surrounding land is also state-owned, which provides additional opportunities for timber harvests.

Unique, Natural Features: Michigan Natural Features Inventory (MNFI) notes the occurrence of Dry Northern Forest, Bog, Dry-mesic northern forest, muskeg, intermittent wetland. Potential for English sundew, northern prostrate clubmoss, small yellow pond lily, lake cress, alternate-leaved water-milfoil, American shore-grass, moor rush, Hill's pondweed, and panicled screw-stem along shorelines, bogs and marshes. Potential for goshawk, osprey, eagle, and great blue heron rookery. Potential for Blanding's turtle. Potential for incurvate emerald, ebony boghaunter, Frigga fritallry and Freija fritillary in bogs

Archeological, Historical, and Cultural Features: None listed.

Special Management Designations or Considerations: Special consideration should be given to the Dry Northern Forest in the northern part of the compartment. This natural community was last observed by the MNFI on 7/16/2010.

Watershed and Fisheries Considerations:

Fisheries Values: Excellent

Fisheries Concerns: The Little Two-hearted River has an excellent native brook trout population and receives a run of steelhead in the spring. Being a coldwater stream with excellent fisheries values, a 200' buffer should be maintained adjacent to the river, consistent with BMP's. If crossing the river for access, bank erosion should be kept minimal to none. The sand load in the river has increased and cannot withstand additional loads.

Wildlife Habitat Considerations: Compartment 41 lies in north eastern Luce county in the Grand Marais Sandy End Moraine and Outwash ecological sub-subsection. It lies in the swamp lakes complex with numerous bogs and small lakes with forested ridges extending between the water bodies. The compartment is transitional between the pine dominated country to the north and the hardwood lands to the south, thus the species composition of the compartment and individual stands is quite high. The compartment is varied with a mixture of red, white and jack pine types, mixed conifer, lowland mixed, hemlock, treed bogs, upland mixed types, lowland conifer and aspen.

Red crossbills (featured species) will benefit from scattered red and white pine left in harvested stands. Retention pockets left in harvested stands will contain as much species diversity as exists in the stand to benefit a suite of wildlife species and provide den and nest sites, foraging sites and resting trees. Marten (featured species) will benefit from scattered trees as resting sites and from coarse woody debris that results as retained trees fall over and provide small mammal habitat and marten hunting sites.

Mineral Resource and Development Concerns and/or Restrictions: Luce County Surface sediments consist of lacustrine (lake) sand and gravel. There is insufficient data to determine the Glacial Drift thickness. The Cambrian Munising Formation and the Precambrian Jacobsville Sandstone subcrop below the glacial drift. The Jacobsville has been used as a building stone in the past. Gravel pits are located three miles to the southeast, but potential appears to be limited. There is no economic oil and gas production in the UP.

Vehicle Access: The compartment can be accessed by County Road 500, Country Road 414, Swamp Lakes Road, and Culhane Grade.

Survey Needs: None.

Recreational Facilities and Opportunities: The North Country Trail runs through the middle of the compartment.

Fire Protection: The compartment is part of the Two Hearted Zone Dispatch Area. The potential for large fire growth is good. The mixture of upland and lowland types will challenge suppression activities.

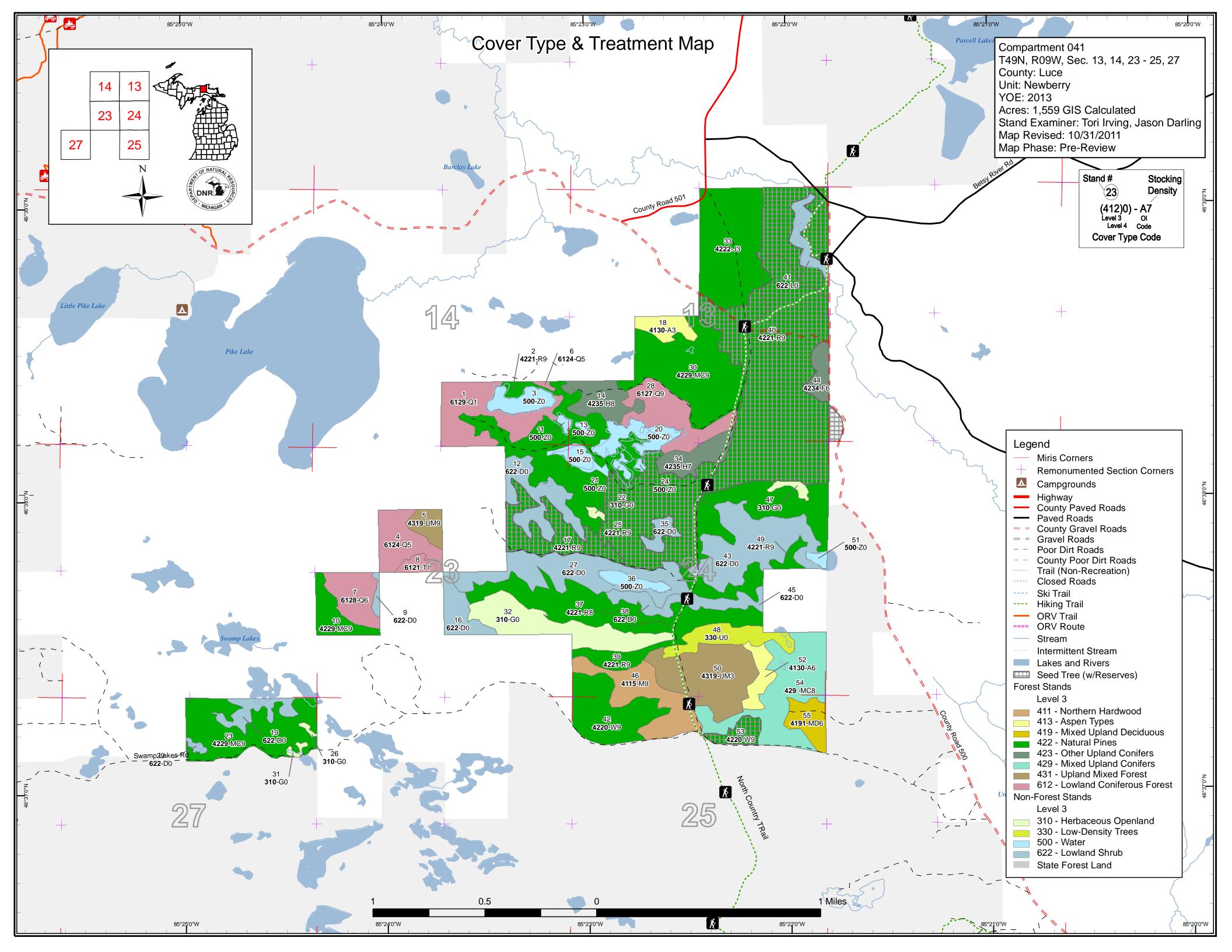
Additional Compartment Information:

- > The following reports from the Inventory are attached:
 - Total Acres by Cover Type and Age Class
 - Proposed Treatment Summary
 - Proposed Treatments No Limiting Factors
 - Proposed Treatments With Limiting Factors
 - Stand Details (Forested and Nonforested)
 - Dedicated and Proposed Special Conservation Areas

> The following information is displayed, where pertinent, on the attached compartment maps:

- Base feature information, stand boundaries, cover types, and numbers
- Proposed treatments
- Details on the road access system

 \triangleright



13 14 €ľ 23 24 27 25 Ν

Stand Boundary Map

14

23

the free

Legend

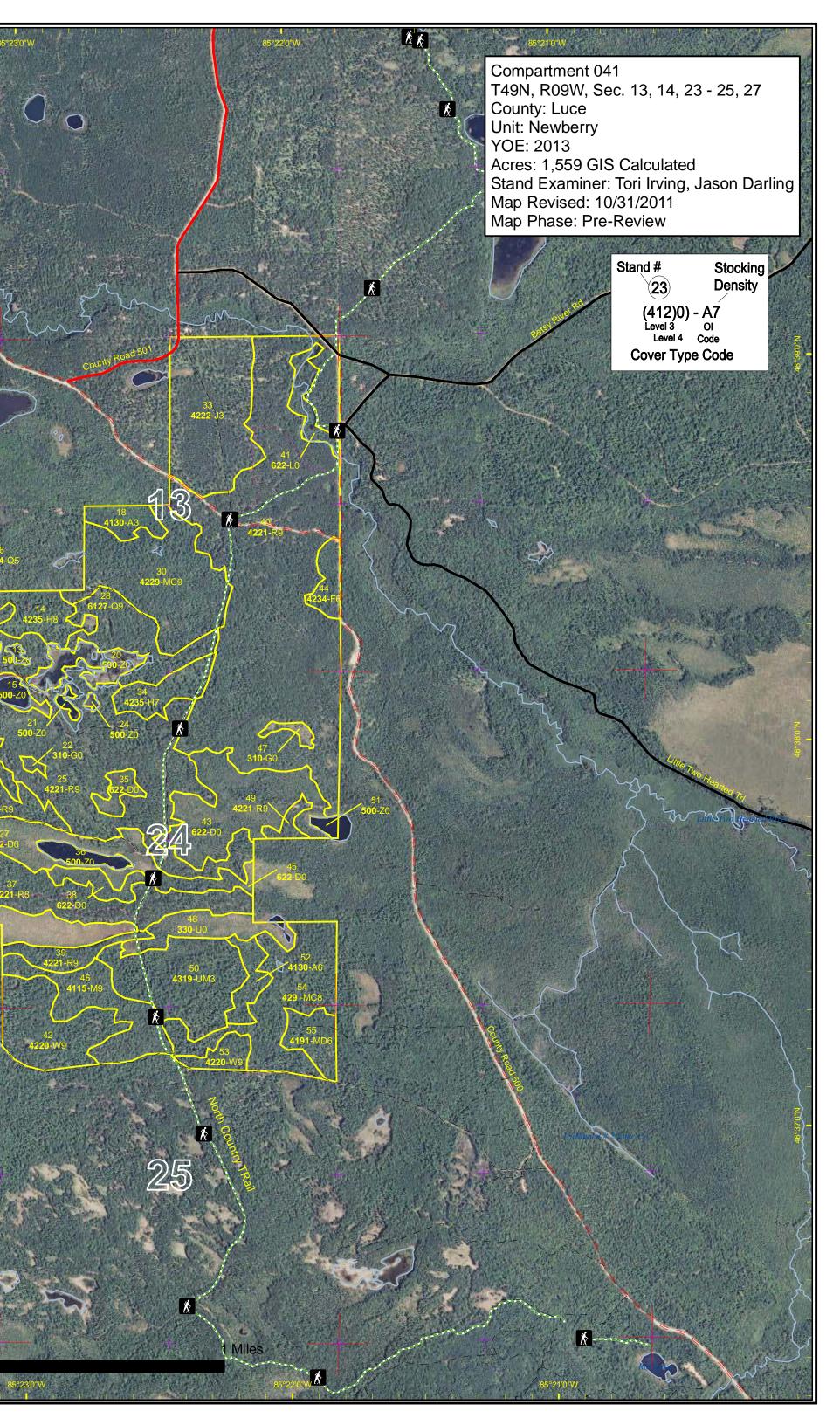
Miris Corners

Remonumented Section Corners Campgrounds Highway County Paved Roads Paved Roads County Gravel Roads _ _ Gravel Roads _ _ Poor Dirt Roads County Poor Dirt Roads Trail (Non-Recreation) Closed Roads Ski Trail Hiking Trail ----ORV Trail ---- ORV Route Stream Intermittent Stream Stand Boundaries Forest Stands Level 3 411 - Northern Hardwood 411 - Northern Hardwood
413 - Aspen Types
419 - Mixed Upland Deciduous
422 - Natural Pines
423 - Other Upland Conifers
429 - Mixed Upland Conifers
431 - Upland Mixed Forest
612 - Lowland Coniferous Forest Non-Forest Stands Level 3 310 - Herbaceous Openland 330 - Low-Density Trees 500 - Water

Q.

27

- 622 Lowland Shrub



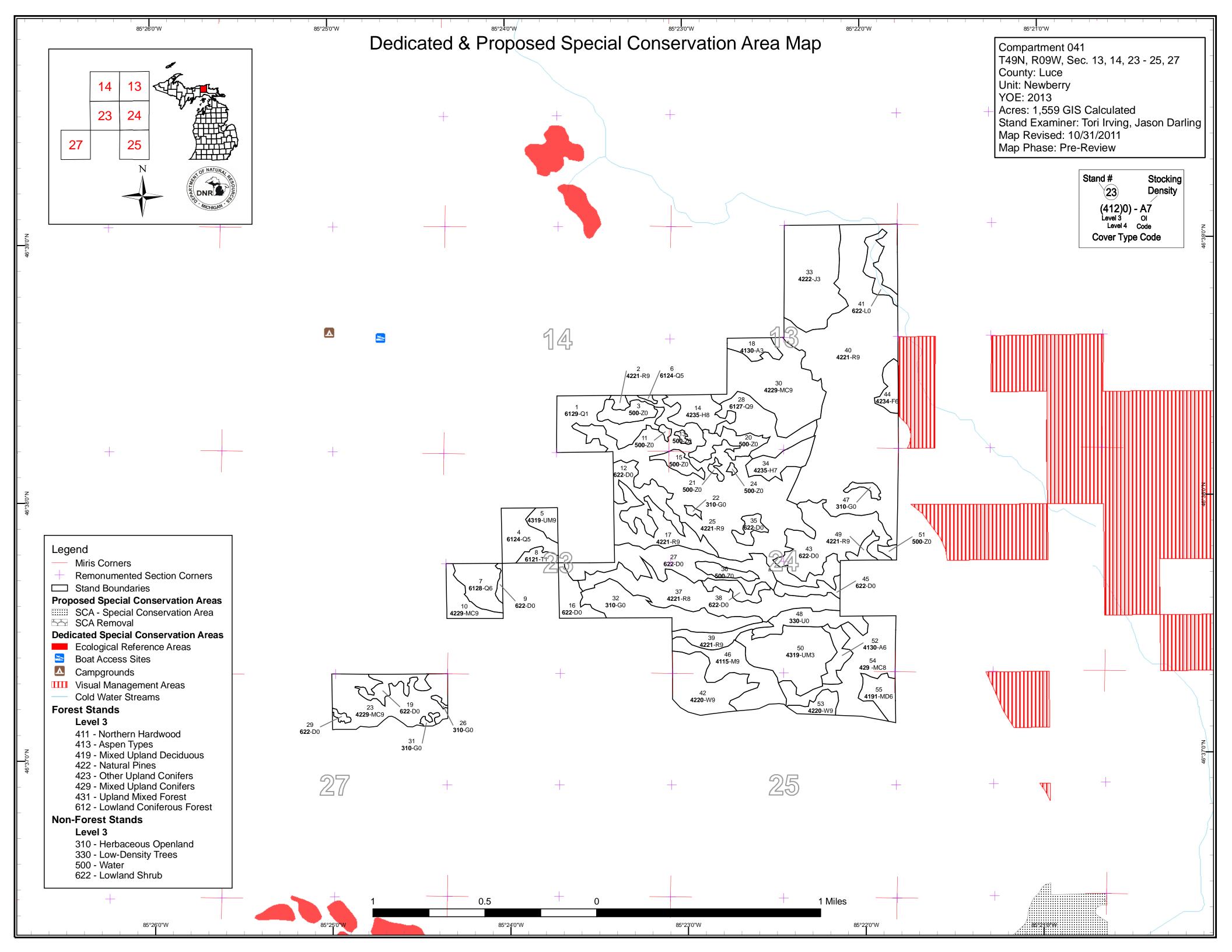


Table 1 – Total Acres by Cover Type and Age Class

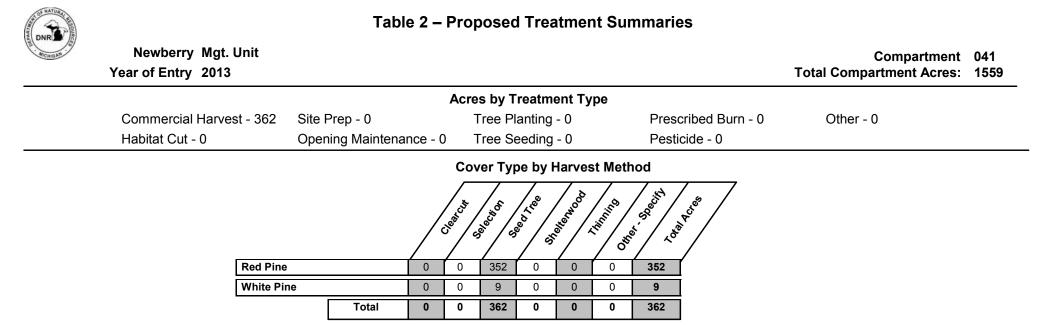
Newberry Mgt. Unit

Tori Irving : Examiner

Compartment 041 Year of Entry 2013



		$\overline{\ }$	<u> </u>	<u> </u>		7		7		_	<u> </u>	7	<u> </u>	7		<u> </u>
	/	eeleeleeleeleeleeleeleeleeleeleeleeleel		2	a	/ 	2		8	les 1	 		001 001 2	⁶ 1,01,	/ /	AS LOP
		40° /	°.	\$ \$ \$	12 ⁻²²		AD AD		\$ \$ }	1 ⁰	\$ ⁸		,° / ,'	ĕ /		Set Lor
	/ 201		/	/		/	/	/	/	/	/	/		/	/ 5	
Aspen	0	0	0	23	0	0	0	0	0	0	0	0	0	0	0	23
Hemlock	0	0	0	0	0	0	0	0	0	0	0	20	0	17	0	38
Herbaceous Openland	53	0	0	0	0	0	0	0	0	0	0	0	0	0	0	53
Jack Pine	0	0	0	71	0	0	0	0	0	0	0	0	0	0	0	71
Low-Density Trees	21	0	0	0	0	0	0	0	0	0	0	0	0	0	0	21
Lowland Conifers	0	0	0	0	41	1	0	0	0	0	0	0	0	80	0	121
Lowland Shrub	12	0	0	0	0	0	0	0	0	0	0	0	0	0	0	12
Mixed Upland Deciduous	0	0	0	15	0	0	0	0	0	0	0	0	0	0	0	15
Natural Mixed Pines	0	0	0	0	0	0	0	0	0	0	0	16	58	73	0	147
Northern Hardwood	0	0	0	0	0	0	0	0	38	0	0	0	0	0	0	38
Red Pine	0	0	0	0	0	0	0	0	0	0	3	86	33	456	0	579
Tamarack	0	0	0	0	0	0	6	0	0	0	0	0	0	0	0	6
Treed Bog	200	0	0	0	0	0	0	0	0	0	0	0	0	0	0	200
Upland Conifers	0	0	0	0	0	0	0	0	0	60	0	0	0	0	0	60
Upland Mixed Forest	0	0	0	54	0	0	0	0	0	0	0	0	10	0	0	63
Upland Spruce/Fir	0	0	0	0	10	0	0	0	0	0	0	0	0	0	0	10
Water	52	0	0	0	0	0	0	0	0	0	0	0	0	0	0	52
White Pine	0	0	0	0	0	0	0	0	0	0	9	0	42	0	0	51
Total	338	0	0	162	51	1	6	0	38	60	12	123	143	626	0	1559



S t						atments Pres _imiting Fact		Compartment: 041 Year of Entry 2013	TOT NATURAL OR NATURAL OF	
a n d	Treatmen Name	Acres	Stage1 CoverType	Size Density	Stand Age	Treatment Type	Treatment Method	Cover Type Objective	Approval Status	
17	42041017 Pine-Cut	33.3	42210 - Natural Red Pine	High Density Log	110	Harvest	Seed Tree with Reserves	42210 - Natural Red Pine	Cmpt. Review Proposal	
Presci Specs	•	Tree: remo	ve red pine to a targe	et residual BA of 10-	20.					
<u>Other</u> Comm		ect advanced	d regeneration during	harvest.						
<u>Next</u> Steps:		ptable reger	neration mix of red pi	ne with a small com	ponent o	f white pine. If re	generation fails hand p	lant with red pine.		
25	42041025 C	ut 82.4	42210 - Natural Red Pine	High Density Log	128	Harvest	Seed Tree with Reserves	42210 - Natural Red Pine	Cmpt. Review Proposal	
Presci Specs	· · · ·	est red pine. nent bounda		20-30. Per FSH: Se	t a minin	num 50' to tree le	ength buffer around the	small ponds to the nort	h of the	
<u>Other</u> Comm										
<u>Next</u> Steps:			ce RM competition. I neration is mixed red		broadlea	f herbidice to pro	tet any advanced coni	fer regeneration and spr	ing ephemerals.	
40	42041040 Pine-Cut	236.8	42210 - Natural Red Pine	High Density Log	125	Harvest	Seed Tree	42210 - Natural Red Pine	Cmpt. Review Proposal	
Presci Specs	<u>:</u> (MNI	I). Focus or	n the removal of the t	rees in the 8-18 inch	i DBH cla	ass. Residual BA	20-30 to allow for suc	clumps of trees to serve cessful pine regeneratio er along the Two-Hearte	n. Leave some	
<u>Other</u> Comm	This nents: rege			Dry Northern Forest.	Move so	ome of the Hemlo	ock and Yellow Birch lo	ogs into stand 34 for Her	nlock	
<u>Next</u> Steps:	years	after the co		esting activities. If the	ne site is	not burned within	n the time frame, scari	oil. This should be done fy site to promote pine r		
53	42041053 V Pine-Cut		42200 - Natural White Pine	High Density Log	92	Harvest	Seed Tree with Reserves	42200 - Natural White Pine	Cmpt. Review Proposal	
Drasci		VP and mer	chantable Red Maple	e. Target BA of 10-20).					
Specs	-									
-										

Total Treatment Acreage Proposed: 361.8

S t a		Newb	erry Mgt. Unit	Table 4		ents Prescrib ng Factor	Compartment: 041 Year of Entry 2013	OF NATURAL	
n d	Treatment Name	Acres	Stage1 CoverType	Size Density	Stand Age	Treatment Type	Treatment Method	Cover Type Objective	Approval Status
			#Error						
Presc Specs	ription S:								
<u>Other</u> <u>Comn</u>									
<u>Next</u> <u>Steps</u>	<u>.</u>								
	ng Factor and No ment Reason	<u>)</u>							
Ac	Total Treatmen reage Propose		0						

Out of YOE -- Treatments Prescribed with No Limiting Factor



Treatment	Acres	Stage1	Size	Stand	Treatment	Treatment	Cover Type	Approval
Name		CoverType	Density	Age	Type	Method	Objective	Status
42045001-Cut	3.9	42210 - Natural Red Pine	High Density Log	89	Harvest	Seed Tree	42210 - Natural Red Pine	Cmpt. Review Proposal

Prescription Harvest site to imitate a catastrophic crown fire by "clear-cutting all but a patchy mosaic of pine trees and clumps of trees to serve as seed trees" <u>Specs:</u> (MNFI). Focus on the 8-18 inch DBH class. Residual BA 10-20 to allow for successful pine regeneration.

Other Comments: This stand is identified by MNFI as a Dry Northern Forest. Move some of the Hemlock and Yellow Birch logs into stand 34 for Hemlock regeneration nurse logs.

 Next
 Burn the harvested area in the spring to reduce slash, hardwood competition, and to expose the mineral soil. This should be done within 2-3

 Steps:
 years after the completion of any harvesting activities. If the site is not burned within the time frame, scarify site to promote pine regeneration. If scarification fails, plant red pine. Acceptable regeneration mix is RP and a small component of WP.

Total Treatment Acreage Proposed:

3.9

S t	Newberry	v Mgt. Unit		5 – Fo	prested Sta	nds Compartment: 041 Year of Entry: 2013
a n d	Level 4 Cover Type	Size Density	Acres	Stand Age	BA Range	General Comments:
1	6129 - Mixed Coniferous Lowland Forest	Low Density Sapling	40.8	30		Mostly forested bog. Scattered tamarack and ceder. Stand has some open pockets. Some red pine along the edges of the stand.
2	42210 - Natural Red Pine	High Density Log	2.7	94	51-80	Canopy closure is at the low end of 75%. There is some white pine regeneration started. The red pine is tall and bushy.
4	6124 - Lowland Spruce- Fir	Medium Density Pole	24.2	147		
5	4319 - Mixed Upland Forest	High Density Log	9.5	111		
6	6124 - Lowland Spruce- Fir	Medium Density Pole	1.0	40	1-50	
7	6128 - Lowland Coniferous, Mixed Deciduous	High Density Pole	21.4	122		
8	6121 - Tamarack	Low Density Sapling	5.9	50		
10	42290 - Natural Mixed Pine	High Density Log	15.8	101	81-110	Stand was cut as part of sale# 48-79.
14	42350 - Upland Hemlock	Medium Density Log	20.4	100	51-80	Hemlock is big and old. Some have a DBH of more than 20 inches. There is some good hemlock regeneration in some areas. This stand was harvested as part of Sale # 23-93-1.
17	42210 - Natural Red Pine	High Density Log	33.3	110	81-110	Very little red pine regeneration in the understory. Stand was thinned as Culhane Grade Pine, sale #42-03-01. Completed 7/31/2007.
						Summer 2011 Regen Check: RP 239 t/ac, WP 16 t/ac, RM 223 t/ac, Hen 58 t/ac, WS 6 t/ac.
18	4130 - Aspen	High Density Sapling	11.1	28		Cut as part of sale # 21-83-01. Thick aspen stand.
23	42290 - Natural Mixed Pine	High Density Log	58.2	111	81-110	Rolling topography throughout the stand with scattered lowland pockets.
25	42210 - Natural Red Pine	High Density Log	183.4	128	81-110	This stand was thinned as part of the Culhane Grade Sale # 42- 03-01, Sale completed 7/31/07. Understory is covered with red maple seedings/saplings. Very little red pine regeneration.
						Summer 2011 Regen Check: RP 239 t/ac, WP 16 t/ac, RM 223 t/ac, Hen 58 t/ac, WS 6 t/ac.
28	6127 - Lowland Pine	High Density Log	34.0	121	81-110	JP/RP/WP ridges. Scattered lowland leatherleaf pockets. Some areas are boggy and some have standing water.

S t	Newberry Mgt. Unit			5 – Fo	prested Sta	Inds Compartment: 041 Year of Entry: 2013
a n d	Level 4 Cover Type	Size Density	Acres	Stand Age	BA Range	General Comments:
30	42290 - Natural Mixed Pine	High Density Log	72.7	121	81-110	There are some lowland leatherleaf pockets scattered through the stand.
33	42220 - Natural Jack Pine	High Density Sapling	70.8	26		
34	42350 - Upland Hemlock	Low Density Log	17.2	120	1-50	The understory of this stand is loaded with red maple regeneration.
37	42210 - Natural Red Pine	Medium Density Log	68.7	104	51-80	Stand was harvested as part of the Culhane Grade Pine, Sale # 42-03-01. Sale was completed in 7/31/2011. There is a small amount of RP/WP regeneration present. There are good regeneration pockets where the skid trails were. Aspen is regenerating nicely. The west end of the stand turns into smaller red pine/confiner mix. Jack pine is present in a small portion of the stand but does not make up enough to be a canopy species. This part of the stand was not harvested as part of the sale. Summer 2011 Regen Check:
	42210 - Natural Red	High Dopoity		400	54.00	RP 239 t/ac, WP 16 t/ac, RM 223 t/ac, Hen 58 t/ac, WS 6 t/ac.
39	Pine	High Density Log	13.1	103	51-80	Stand is very steep and wet.
40	42210 - Natural Red Pine	High Density Log	272.9	125	141-170	Stand was pruned and thinned in 1959 and 1960, respectively. The majority of the volume is in the 10-16 inch DBH classes. The crowns of the trees are large and there is no red pine regeneration in the understory.
42	42200 - Natural White Pine	High Density Log	41.8	111	81-110	
44	42340 - Upland Spruce/Fir	High Density Pole	10.1	30		The northern edge of the stand has large log/pole sized trees. The middle is pole/sap sized aspen. Red and white pine are scattered through the stand. Aspen is about 20-30 years old. Subcanopy is mostly 10-20 feet tall, sapling sized trees. Most of the RP and WP is super canopy.
46	4115 - Y.Birch, Hemlock NH	High Density Log	38.0	70	51-80	
49	42210 - Natural Red Pine	High Density Log	4.7	103		
50	4319 - Mixed Upland Forest	High Density Sapling	53.9	27		Stand was harvested as part of Sale #2-82-01 and #08-94-01. Overstory of RP/WP. Thick understory of aspen, red maple, and balsam fir.
52	4130 - Aspen	High Density Pole	11.4	22		Part of this stand was cut as Sale #17-87-01. Good stocking.
53	42200 - Natural White Pine	High Density Log	9.4	92	81-110	Stand was thinned as part of Sale # 08-94-01. A lot of red maple in the understory.
54	429 - Mixed Upland Conifers	Medium Density Log	60.1	80		

S t	Newberry	Newberry Mgt. Unit			prested Stands	Compartment: 041 Year of Entry: 2013	DNR DNR
a n d	Level 4 Cover Type	Size Density	Acres	Stand Age	BA Range	General Comments:	MICHIGAN
55	4191 - Mixed Upland Deciduous with Conifer	High Density Pole	14.7	27		Stand was part of sale # 20-84-1.	

Newberry Mgt. Unit

6 – Nonforested Stands

Compartment: 041

Year of Entry: 2013

NATURA

Cover Type	Acres	Managed Site	Management Priority (Objective)	General Comments:
50 - Water	12.0	N\A	Unspecified	
6224 - Treed Bog	2.3	N\A	Unspecified	
50 - Water	1.5	N\A	Unspecified	
6224 - Treed Bog	28.3	No	Unspecified	
50 - Water	1.5	No	Unspecified	
50 - Water	8.1	No	Unspecified	
6224 - Treed Bog	15.4	No	Unspecified	
6224 - Treed Bog	12.4	No	Unspecified	
50 - Water	16.4	N\A	Unspecified	
50 - Water	2.0	N\A	Unspecified	
310 - Herbaceous Openland	1.5	N\A	Unspecified	
50 - Water	0.9	No	Unspecified	
310 - Herbaceous Openland	1.0	N\A	Unspecified	
6224 - Treed Bog	54.2	No	Unspecified	Boggy, some exposed water, grass-pink orchids.
6224 - Treed Bog	1.7	No	Unspecified	
310 - Herbaceous Openland	1.7	N\A	Unspecified	
310 - Herbaceous Openland	45.0	N\A	Unspecified	
6224 - Treed Bog	7.0	No	Unspecified	
	50 - Water6224 - Treed Bog50 - Water6224 - Treed Bog50 - Water6224 - Treed Bog6224 - Treed Bog50 - Water50 - Water50 - Water310 - Herbaceous Openland50 - Water310 - Herbaceous Openland6224 - Treed Bog310 - Herbaceous Openland310 - Herbaceous Openland310 - Herbaceous Openland6224 - Treed Bog310 - Herbaceous Openland310 - Herbaceous Openland	50 - Water 12.0 6224 - Treed Bog 2.3 50 - Water 1.5 6224 - Treed Bog 28.3 50 - Water 1.5 50 - Water 8.1 6224 - Treed Bog 15.4 6224 - Treed Bog 15.4 6224 - Treed Bog 12.4 50 - Water 16.4 50 - Water 16.4 50 - Water 10.4 50 - Water 0.9 310 - Herbaceous Openland 1.5 6224 - Treed Bog 1.2 50 - Water 0.9 310 - Herbaceous Openland 1.0 6224 - Treed Bog 54.2 6224 - Treed Bog 1.7 310 - Herbaceous Openland 1.7	AcresSite50 - Water12.0NVA6224 - Treed Bog2.3NVA50 - Water1.5NVA6224 - Treed Bog28.3No50 - Water1.5No50 - Water1.5No6224 - Treed Bog15.4No6224 - Treed Bog12.4No6224 - Treed Bog12.4No50 - Water16.4NVA50 - Water2.0NVA50 - Water2.0NVA50 - Water1.5NVA50 - Water0.9No310 - Herbaceous Openland1.0NVA6224 - Treed Bog1.7No310 - Herbaceous Openland1.7NVA6224 - Treed Bog1.7No310 - Herbaceous Openland1.7NVA6224 - Treed Bog1.7NVA6224 - Treed Bog1.7NVA610 - Herbaceous Openland1.7NVA610 - Herbaceous Openland1.7NVA61	Cover typeAcresSite(Objective)50 - Water12.0NVAUnspecified6224 - Treed Bog2.3NVAUnspecified6224 - Treed Bog28.3NoUnspecified6224 - Treed Bog28.3NoUnspecified50 - Water1.5NoUnspecified6224 - Treed Bog15.4NoUnspecified6224 - Treed Bog15.4NoUnspecified6224 - Treed Bog12.4NoUnspecified6224 - Treed Bog12.4NoUnspecified6224 - Treed Bog12.4NoUnspecified50 - Water16.4NVAUnspecified50 - Water0.9NoUnspecified50 - Water0.9NoUnspecified50 - Water0.9NoUnspecified50 - Water0.9NoUnspecified6224 - Treed Bog1.0NVAUnspecified6224 - Treed Bog54.2NoUnspecified6224 - Treed Bog1.7NoUnspecified6224 - Treed Bog1.7NAUnspecified6224 - Treed Bog1.7NAUnspecified610 - Herbaceous Openland1.7NAUnspecified6110 - Herbaceous Openland1.7NAUnspecified610 - Herbaceous Openland1.7NAUnspecified6110 - Herbaceous Openland1.7NAUnspecified

Newberry Mgt. Unit

6 – Nonforested Stands

Compartment: 041 Year of Entry: 2013



						CHIGA
Stand	Cover Type	Acres	Managed Site	Management Priority (Objective)	General Comments:	
36	50 - Water	7.6	N\A	Unspecified		
38	6224 - Treed Bog	9.6	No	Unspecified		
41	6229 - Mixed lowland shrub	11.7	No	Unspecified		
43	6224 - Treed Bog	59.6	No	Unspecified		
45	6224 - Treed Bog	9.3	No	Unspecified		
47	310 - Herbaceous Openland	3.3	N\A	Unspecified		
48	330 - Low-Density Trees	21.3	N\A	Unspecified		
51	50 - Water	2.4	N\A	Unspecified		



7 – PROPOSED SPECIAL CONSERVATION AREA* (SCA) DETAILS

* This is a partial list of SCAs for this compartment. Not included are those areas identified under other Department initiatives (Natural Rivers, Deer Wintering Areas, etc.). Those will be identified in separate, future map and report products.

Stand	SCA Type	SCA Name	Acres	Comments



8 – DEDICATED CONSERVATION AREA DETAILS

* This is a list of Dedicated Biodiversity Areas for this compartment along with a 1/4 mile buffer surrounding the compartment. Refer to Dedicated Conservation Area Map for areas that the below listed Conservation Areas are located.

Conservation Area	Туре	Description	ERA = Ecological Reference Area HCVA = High Conservation Value Area SCA = Special Conservation Area
SCA C	Cold Water Stream	A coldwater stream has temperature and dissolved oxygen condit stocked trout populations and those of other coldwater fish specie year to year. Coldwater streams in Michigan typically provide thes contributions of groundwater to their stream flows. Such streams designated as trout resources by Fisheries Order 210.	es (e.g., slimy sculpin) to persist from se conditions due to substantial
	Ecological erence Areas	Ecological Reference Areas (ERAs) are high quality examples of identified as Element Occurrences (EOs) by the Michigan Natural context of their natural community classification system. Element (Excellent) or B (Good) and a Global (G) or State (S) element (rar threatened (2), or rare (3) serve as an initial base of ERAs. They the State. The system is comprised of individual or associations of managed for restoration and maintenance of natural ecological po- submit recommendations for lands as ERAs using the DNR Cons	Features Inventory (MNFI) within the Occurrences with viability ranks of A rity) ranking of endangered (1), may be located upon any ownership in of natural community types that are rocesses and values. The public may
SCA Man	Visual agement Area	An area of general social appreciation that is managed to recogni Examples of these areas include scenic vistas, scenic or natural l	