

Compartment Review Presentation

Newberry Forest Management Unit

Compartment 116 Entry Year 2016

Acreage: 2,452

County Luce

Management Area: Tahquamenon River Patterned Fen

Revision Date:

Stand Examiner: Ryan Mattila

Legal Description:

T46N R9W Sections 1-4, 10-13

Identified Planning Goals:

Recreation, timber, and wildlife are the main uses of this area. The goal is to manage for all of these simultaneously and to provide, enhance and perpetuate their uses.

Soil and topography:

The soil in this compartment is mostly made up of a complex of sandy soils mixed in with level lowland peat soils. The southeastern portion of the compartment is a complex of sand/clay soils. The compartment is mostly comprised of low, wet cover types varying from treed bogs and lowland brush to cedar and swamp conifer. Most of the uplands in this compartment are on sand ridges that support jack pine, spruce, and white/red pine or aspen stands. Some of the richer upland sand/clay type soils support maple, beech, yellow birch, hemlock and white pine associations. Current day vegetation patterns mimic those recorded during pre-settlement times.

Ownership Patterns, Development, and Land Use in and Around the Compartment:

The compartment has a mix of ownership within its boundaries. The land is predominately state owned with inclusions of private land ownership. Land surrounding the compartment has mixed ownership as well. It is predominantly state owned on the south side while being mixed on the north on east sides. Large corporate land owners, as well as other private ownership, predominately hold the land along the north and east boundaries. The compartment is currently used for an assortment of recreational opportunities such as hunting, snowmobiling and wildlife viewing. There are a fair amount of camps on the private land in and around the compartment. The corporate private land is primarily used for timber production. Much of the area within the compartment is difficult to access due to remoteness and lowland nature.

Unique Natural Features:

Great Blue Heron rookeries have been noted within the compartment by MNFI in 1978.

Archeological, Historical, and Cultural Features:

No Archeological, Historical, or Cultural Features known.

Special Management Designations or Considerations:

The wildlife habitat lends itself to high use for various types of hunting in the compartment. Management decisions should promote and enhance characteristics such as age class diversity and species diversity to sustain these recreational opportunities in the compartment.

Watershed and Fisheries Considerations:

Fisheries Values: Moderate

Fisheries Concerns: The Auger River bordering the southern edge of the compartment is primarily a warmwater stream providing nursery areas for game fish and forage species of the Tahquamenon River. Erosion control should be a high priority near the river. Standard BMP's should be applied.

Wildlife Habitat Considerations:

Compartment 116 lies in the Seney Sand Lake Plain ecological sub-subsection. The compartment is within the Taqhuamenon River Patterned Fen Management Area and black bear, moose Blackburnian warbler, red crossbill, snowshoe hare and spruce grouse are featured species. Auger Creek makes up the southern border of the compartment. The compartment is mostly comprised of low, wet cover types varying from treed bogs and lowland brush to cedar and swamp conifer. A few drier spots and ridges support jack pine, spruce, and white pine or aspen stands. Excellent wildlife travel corridors exist along lowlands and streams. Current day vegetation patterns mimic those recorded during presettlement times.

Forested corridors should be maintained to facilitate ease of movement between upland and lowland areas. Buffer zones

along streams and rivers should be sustained to preserve travel corridors and wetland wildlife values and habitats. Wildlife objectives will be achieved by the retention of hard and soft mast producing trees, wildlife den and nest trees and snags in harvested stands and the preservation of conifer components in aspen stands. White-tailed deer, fisher, black bear, American marten, snowshoe hare, moose, and gray wolf are noteworthy wildlife species using this compartment.

Mineral Resource and Development Concerns and/or Restrictions

Surface sediments consist of peat and muck. There is insufficient data to determine the glacial drift thickness. The Ordovician Trenton Group subcrops below the glacial drift. The Trenton is quarried for stone in the UP. Gravel pits are not located in the area and potential is limited. There is no economic oil and gas production in the UP.

Vehicle Access:

Access is very limited due to private land ownership, gates and the minimal amount of roads within the compartment. The main access to this compartment is the Charcoal Grade. It is gated on the north and south ends of the compartment on the borders of the private land ownership. The Charcoal Grade is a major snowmobile trail leading to and from Newberry. During snowmobile season, the private landowners open the gates to allow access for snowmobiling.

Survey Needs:

Corners are needed around the private 40's on section's 3 and 4, as well as in section 1 and around the private 80 in section 12, to complete all of the prescribed timbersale work. The north side of the private 40 in section 2 may have a small trespass but needs corners to conferm.

Recreational Facilities and Opportunities:

Trail #45 (The Falls Snowmobile Trail) runs along the Charcoal Grade through the compartment. Other recreational opportunities would include hunting, hiking and wildlife viewing.

Fire Protection:

Fires in this compartment should remain small except in times of increased drought because of lowland cover types. Access to fires will be poor because of lack of roads, soft ground and swamp conifer types. Risk to private property should be low.

Additional Compartment Information:

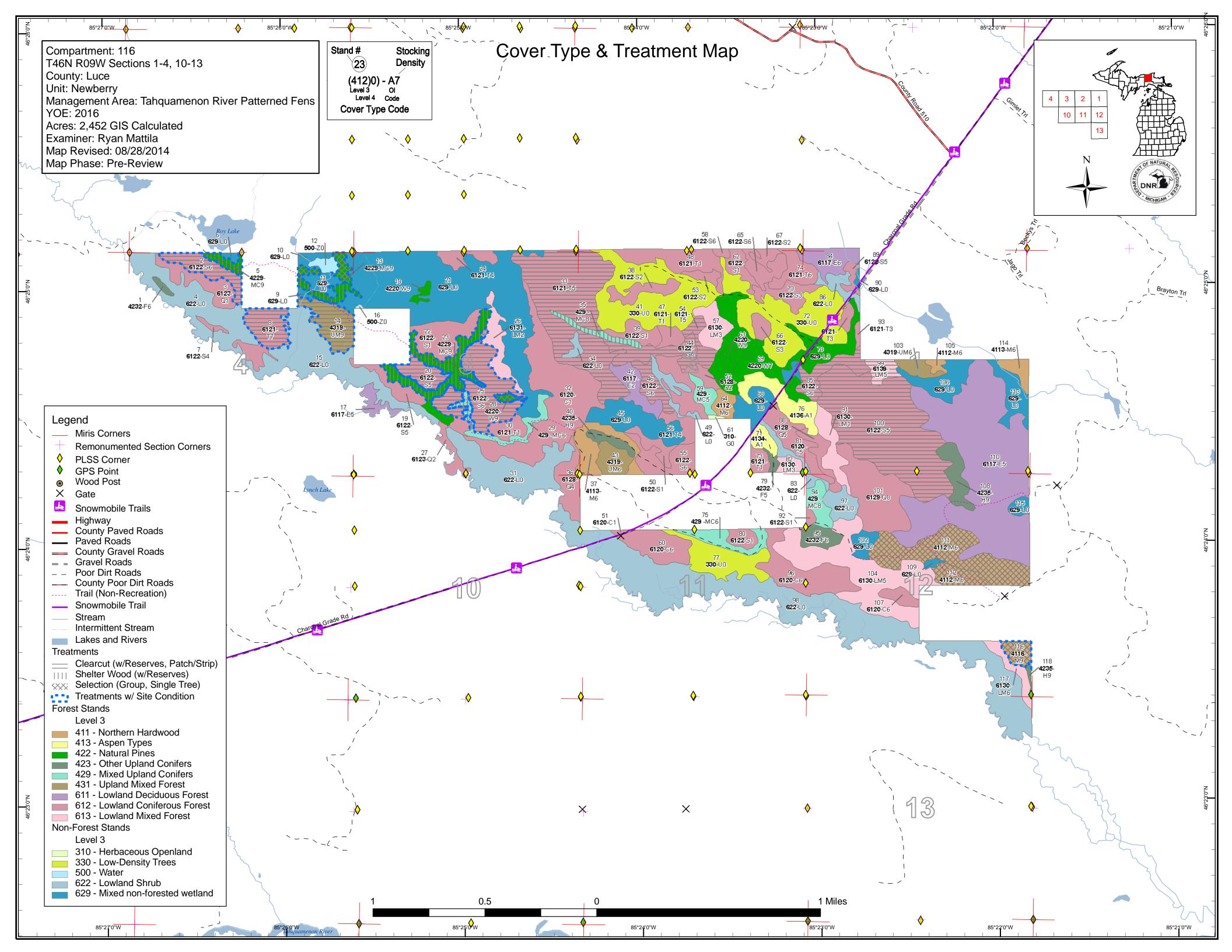
The following reports from the Inventory are attached:

Total Acres by Cover Type and Age Class Cover Type by Harvest Method Proposed Treatments – No Limiting Factors Proposed Treatments – With Limiting Factors Stand Details (Forested and Nonforested) Dedicated and Proposed Special Conservation Areas Site Condition Details

The following information is displayed, where pertinent, on the attached compartment maps: Base feature information, stand boundaries, cover types, and numbers

Proposed treatments Site condition boundaries

Details on the road access system



Compartment: 116 T46N R09W Sections 1-4, 10-13 County: Luce Unit: Newberry Management Area: Tahquamenon River Patterned Fens YOE: 2016 Acres: 2,452 GIS Calculated Examiner: Ryan Mattila Map Revised: 08/28/2014 Map Phase: Pre-Review

Stand # Stocking 23 Density (412)0) - A7 Level 3 Ol Level 4 Code Cover Type Code

Stand Boundary Map

3

10

0.5

0

Legend

- Miris Corners
- Remonumented Section Corners
- PLSS Corner \diamond
- GPS Point \diamond Wood Post
- \odot × Gate
- <u>_</u> Snowmobile Trails
- Highway
- County Paved Roads Paved Roads
- County Gravel Roads ____
- Gravel Roads _ =
- Poor Dirt Roads
- County Poor Dirt Roads
- Trail (Non-Recreation)
- Snowmobile Trail
- Stream
- Intermittent Stream
- **Stand Boundaries**

Forest Stands

Level 3

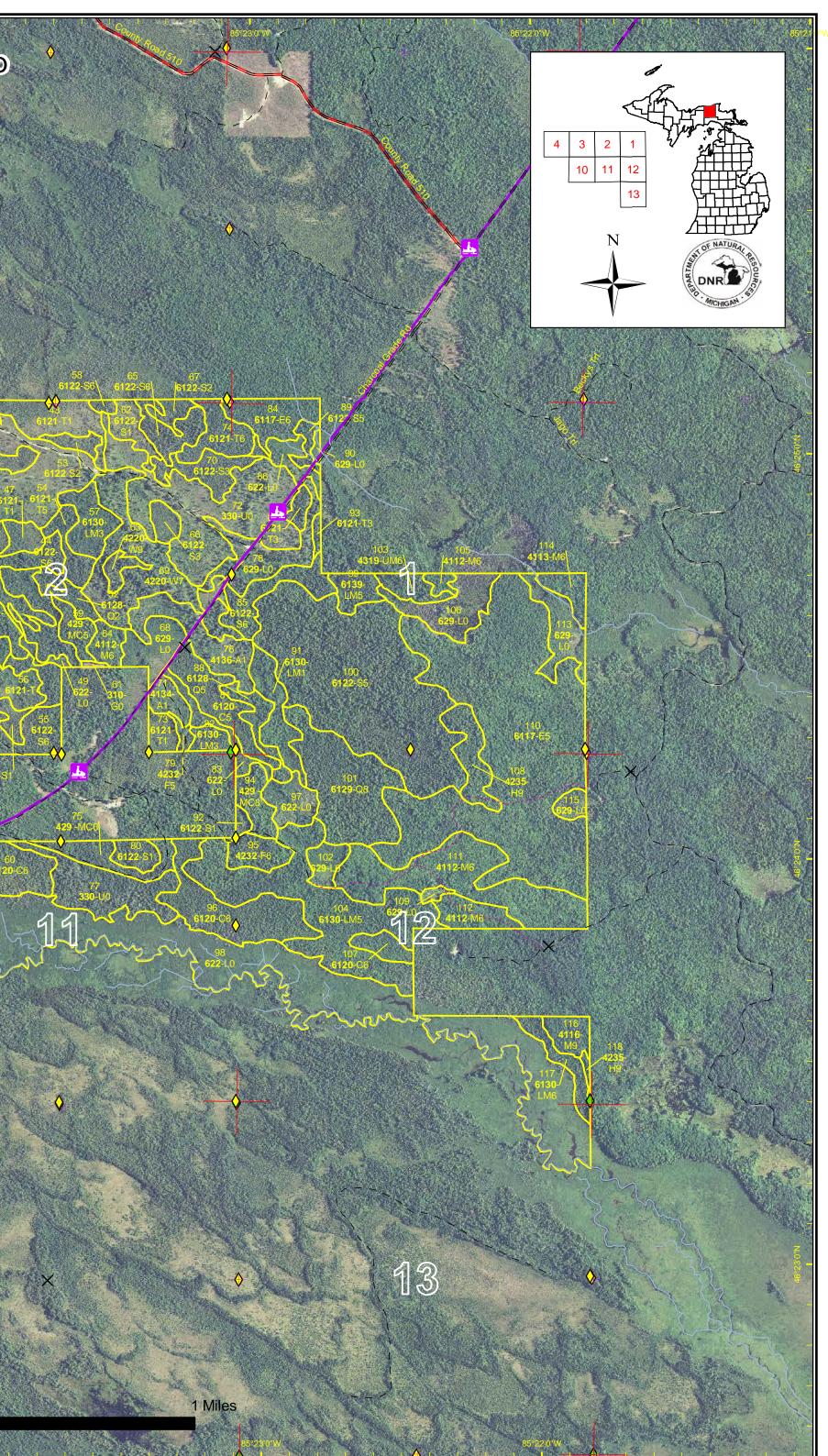
- 411 Northern Hardwood 413 Aspen Types 422 Natural Pines 423 Other Upland Conifers 429 Mixed Upland Conifers 431 Upland Mixed Forest 611 Lowland Deciduous Forest 612 Lowland Coniferous Forest 613 Lowland Mixed Forest

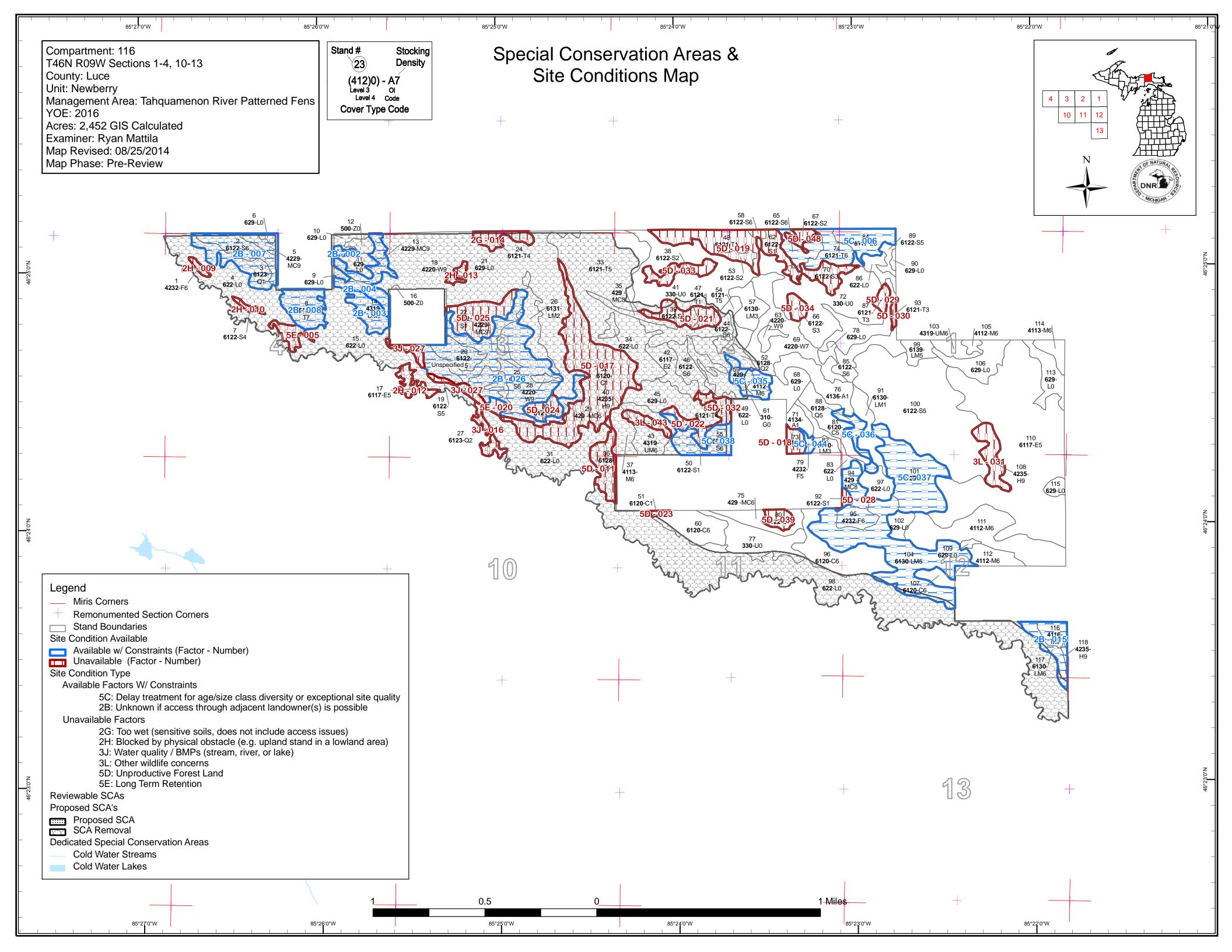
Non-Forest Stands

Level 3

- 310 Herbaceous Openland
 330 Low-Density Trees
 500 Water
 622 Lowland Shrub
 629 Mixed non-forested wetland

at sure





Report 1 – Total Acres by Cover Type and Age Class

Newberry Mgt. Unit Ryan Mattila : Examiner

Compartment 116 Year of Entry 2016



Age Class

	/	6.0	10.7g	67-10-1-10-1-10-1-10-1-10-1-10-1-10-1-10	30. 30. 30. 30. 30. 30. 30. 30. 30. 30.	03-10-10-1	SC.	60.00	10 10	60.00 69.00	66:0	00 ¹ .00	617.01.	120×131	all
Aspen	28	0	0	0	0	0	0	0	0	0	0	0	0	0	28
Cedar	0	0	0	0	0	84	0	0	0	0	59	22	0	0	165
Hemlock	0	0	0	0	0	0	0	0	0	0	6	0	15	0	21
Herbaceous Openland	1	0	0	0	0	0	0	0	0	0	0	0	0	0	1
Low-Density Trees	165	0	0	0	0	0	0	0	0	0	0	0	0	0	165
Lowland Conifers	0	0	0	7	37	0	0	0	54	0	0	16	0	0	114
Lowland Deciduous	0	0	0	0	200	0	0	7	16	0	0	0	0	0	223
_owland Mixed Forest	0	0	0	20	28	0	0	9	83	0	0	0	0	0	140
owland Shrub	648	0	0	0	0	0	0	0	0	0	0	0	0	0	648
_owland Spruce/Fir	0	0	0	0	0	23	48	18	262	33	7	0	0	0	391
Natural Mixed Pines	0	0	0	0	0	0	0	0	32	19	0	0	0	0	51
Northern Hardwood	0	0	0	0	10	0	0	0	26	0	73	0	0	0	108
Tamarack	0	0	0	0	0	14	35	0	24	0	0	0	113	32	218
Upland Conifers	0	0	0	0	0	0	0	13	17	19	0	0	0	0	49
Upland Mixed Forest	0	0	0	0	7	0	0	0	11	0	22	0	0	0	40
Upland Spruce/Fir	0	0	0	0	0	0	0	2	2	10	0	0	0	0	14
Water	4	0	0	0	0	0	0	0	0	0	0	0	0	0	4
White Pine	0	0	0	0	0	0	0	0	0	69	3	0	0	0	72
Total	846	0	0	26	281	120	83	48	528	150	170	38	128	32	2452



- Africhigan	Newberry Mgt. Unit Year of Entry 2016										Compartment Total Compartment Acres:	
				Acre	es by T	reatm	ent Ty	pe				
	Commercial Harvest - 545	Tree Planti	ng - 0		Other -	0						
	Habitat Cut - 0	Opening M	aintenance -	0								
				Co	ver Ty	pe by I	Harves	st Meth	od			
	Lowland Coniferous	Forest	383				otornoo	Criminos 0	383	Se de la constante de la const		
	Lowland Mixed Fores	st	8	0	0	0	0	0	8	ĺ		
	Mixed Upland Conife	rs	0	0	0	10	0	0	10			
	Natural Pines		0	9	0	41	0	0	50			
	Northern Hardwood		0	73	0	0	0	0	73]		
	Upland Mixed Forest		22	0	0	0	0	0	22			
		Т	otal 412	82	0	51	0	0	545			

S t		Newbe	erry Mgt. Unit	Repo			nents Prescr ting Factor	ibed	Compartment: 116 Year of Entry 2016	TO NATURAL PRODUCT
a n d	Treatment Name	Acres	CoverType	Size Density	Stand Age	BA Range	Treatment Type	Treatment Method	Cover Type Objective	Approval Status
33	42116033-Cut	104.6	6121 - Tamarack	Medium Density Pole	125		Harvest	Clearcut with Reserves	613 - Lowland Mixed Forest	Cmpt. Review Proposal
Prese Spec		to regenera	ate, leave pockets of c	onifer for r	etention	that might	benefit moose (ł	hemlock, fir spruce	, white pine).	
<u>Othe</u> Com	<u>er</u> ments:									
<u>Next</u> Step		n check per	work instructions, any	mix of tree	e species	s is acepta	ble.			
<u>Propo</u> <u>Start I</u>		15								
35	42116035-Cut	6.2	429 - Mixed Upland Conifers I	Medium Density Log	90 g	51-80	Harvest	Shelter Wood with Reserves	42290 - Natural Mixed Pine	Cmpt. Review Proposal
Prese Spec			d maple, black spruce, naneuverability.	aspen, an	d birch.	Exclude in	operable slopes	for retention. Lea	ve red and white pine a	nd spruce
<u>Othe</u> Com	<u>r</u> ments:									
<u>Next</u> Step:		n check per	work instructions, any	mix of tree	e species	s is acepta	ble.			
Propo Start I	<u>osed</u>	15								
44	42116044-Cut	16.6	6122 - Black Spruce	High Density Pole	90		Harvest	Clearcut with Reserves	612 - Lowland Coniferous Forest	Cmpt. Review Proposal
Prese Spec		to regenera	ate, leave any hemlock	k and a poo	cket for re	etention wi	th maximum spe	ecies diversity.		
<u>Othe</u> Com	<u>r</u> ments:									
<u>Next</u> Step:		n check per	work instructions, any	mix of tree	e species	s is acepta	ble.			
<u>Propo</u> Start I		15								
46	42116046-Cut	11.1	6122 - Black Spruce	High Density Pole	85		Harvest	Clearcut with Reserves	6122 - Black Spruce	Cmpt. Review Proposal
Prese Spec		to regenera	ate, leave any hemlock	k and a poo	cket for re	etention wi	th maximum spe	ecies diversity.		
<u>Othe</u> Com	<u>r</u> ments:									
<u>Next</u> <u>Step</u> :		n check per	work instructions, any	mix of tree	e species	s is acepta	ble.			
<u>Propo</u> Start I		15								

S t			Newbe	erry Mgt. Unit	Repo			ients Prescri ting Factor	ibed	Compartment: 116 Year of Entry 2016	AT THE NATURAL PRODUCTS
a n d	Treat Nar		Acres	CoverType	Size Density	Stand Age	BA Range	Treatment Type	Treatment Method	Cover Type Objective	Approval Status
54	421160	54-Cut	11.4	6121 - Tamarack	Medium Density Pole	86		Harvest	Clearcut with Reserves	6121 - Tamarack	Cmpt. Review Proposal
Preso Spec	•	Clearcut	to regenera	ate, leave any hemloc	k and a poo	cket for re	etention wi	th maximum spe	ecies diversity.		
<u>Other</u> Comr	<u>r</u> ments:										
<u>Next</u> Steps		Do regen	check per	work instructions, any	y mix of tree	e species	s is acepta	ble.			
<u>Propos</u> Start [0/01/201	5								
85	421160	85-Cut	15.7	6122 - Black Spruce	High Density Pole	86		Harvest	Clearcut with Reserves	6122 - Black Spruce	Cmpt. Review Proposal
Preso Spec:		Clearcut	to regenera	ate, leave a few pocke	ets of conife	er, all hen	nlock and s	some white pine	for retention		
<u>Other</u> Comr	<u>r</u> ments:										
<u>Next</u> Steps		Do regen	check per	work instructions, any	y mix of tree	e species	s is acepta	ble.			
Propos Start [sed	0/01/201	5								
99	421160	99-Cut	7.7	6139 - Mixed Lowland Forest	Medium Density Pole	80		Harvest	Clearcut	6139 - Mixed Lowland Forest	Cmpt. Review Proposal
Preso Spec		Clearcut	to regenera	ate, no retention do to	small acra	ge excep	t leave an <u>y</u>	hemlock if it ex	ists.		
<u>Other</u> Comr	<u>r</u> ments:										
<u>Next</u> Steps		Do regen	check per	work instructions, an	y mix of tree	e species	s is acepta	ble.			
<u>Propo</u> Start [0/01/201	5								
100	421161	00-Cut	128.5	6122 - Black Spruce	Medium Density Pole	85		Harvest	Clearcut with Reserves	6122 - Black Spruce	Cmpt. Review Proposal
Preso Spec		Clearcut and 108.	to regenera	ate, leave any hemloc		entrated	conifer poo	ckets for retentio	n. Retention pock	ets should be left near s	tands 76, 99
<u>Other</u> Comr	<u>r</u> ments:										
<u>Next</u> Steps		Do regen	check per	work instructions, any	y mix of tree	e species	s is acepta	ble.			
Propos Start [0/01/201	5								

S t		Newbe	rry Mgt. Unit	Repo			ents Prescri ing Factor	bed	Compartment: 116 Year of Entry 2016	DRR DR
a n d	Treatment Name	Acres	CoverType	Size Density	Stand Age	BA Range	Treatment Type	Treatment Method	Cover Type Objective	Approval Status
111	42116111-Cut	54.5	4112 - Maple, Beech, Cherry Association	High Density Pole	100	111-140	Harvest	Single Tree Selection	411 - Northern Hardwood	Cmpt. Review Proposal
Preso Spece		harvest star	nd to app 80 BA, leav	ve any hemlo	ock, cut a	aspen/birch	only where it ca	n be regenerated,	stand wetter to east.	
<u>Other</u> Comr Next	<u>ments:</u>									
Steps Propos Start [s: sed_	·	4112 - Maple,	High	species	111-140	e. Harvest	Single Tree	411 - Northern	Cmpt. Review
Steps Propos Start [<u>s:</u> sed Date: 10/01/207	15			·			Single Tree Selection	411 - Northern Hardwood	Cmpt. Review Proposal
Steps Propos Start [112 Presc	<u>sed</u> <u>Date:</u> 10/01/20 42116112-Cut <u>cription</u> Mark to I	15	4112 - Maple, Beech, Cherry	High Density Pole	100	111-140	Harvest	Selection		
Steps Propos Start I 112 Presc Spec: Other	<u>sed</u> Date: 10/01/20 42116112-Cut <u>cription</u> Mark to I <u>s:</u>	15	4112 - Maple, Beech, Cherry Association	High Density Pole	100	111-140	Harvest	Selection		
Steps Propos Start I 112 Presc Spec: Other	<u>sed</u> <u>Date:</u> 10/01/20 42116112-Cut <u>cription</u> Mark to I <u>s:</u> <u>ments:</u> Do reger	15 10.7 harvest to a	4112 - Maple, Beech, Cherry Association	High Density Pole hemlock, cut	100 : aspen/l	111-140 birch only w	Harvest here it can be re	Selection		

Acreage Proposed: 367.0

S t		Newberry	Mgt. Unit	Report 4		eatment Site Con	s Prescribed dition	d with	Compartment: 116 Year of Entry 2016	DNR DNR
a n Treati d Nar		Acres	CoverType	Size Density	Stand Age	BA Range	Treatment Type	Treatment Method	Cover Type Objective	Approval Status
2 421160	02-Cut	16.5 612	2 - Black Spruce	High Density Pole	90		Harvest	Clearcut with Reserves	6122 - Black Spruce	Cmpt. Review Proposal
Prescription Specs:	Clearcut	to regenerate	leave pocket(s) for	retention, p	place poo	cket(s) in a	areas with high s	pecies diversity.		
<u>Other</u> Comment:										
<u>Next</u> Steps:	Do regen	i check per wo	rk instructions, any	mix of tree	species	is acepta	ble.			
Proposed Start Date:	10/01/20	15								
Limiting Facto	<u>or</u>	2B: Unk	nown if access thro	ough adjace	ent lando	wner(s) is	possible			
5 421160	05-Cut	5.0 4	2290 - Natural Mixed Pine I	High Density Log	90	141- 170	Harvest	Shelter Wood with Reserves	42290 - Natural Mixed Pine	Cmpt. Review Proposal
			es to cut, cut all jac je diameter white p					pirch. Exclude inope	eratable slopes for reten	tion, leave all
<u>Other</u> Comment:										
<u>Next</u> Steps:	Do regen	i check per wo	rk instructions, any	mix of tree	species	is acepta	ble.			
Proposed Start Date:	10/01/20	15								
Limiting Facto	<u>or</u>	2B: Unk	nown if access thro	ough adjace	ent lando	wner(s) is	possible			
8 421160	08-Cut	18.4 6 ⁻	121 - Tamarack I	Low Density Log	90 I		Harvest	Clearcut with Reserves	6121 - Tamarack	Cmpt. Review Proposal
Prescription Specs:	Clearcut	to regenerate	leave southern por	tion of stan	d neer cr	reek for re	tention (treatme	nt boundary modifie	ed to exclude retention)	
<u>Other</u> <u>Comment:</u>										
<u>Next</u> <u>Steps:</u>	Do regen	i check per wo	rk instructions, any	mix of tree	species	is acepta	ble			
Proposed Start Date:	10/01/20	15								
Limiting Facto	<u>or</u>	2B: Unk	nown if access thro	ough adjace	ent lando	wner(s) is	possible			
13 421160	13-Cut	7.3 4	2290 - Natural Mixed Pine I	High Density Log	90	141- 170	Harvest	Shelter Wood with Reserves	42290 - Natural Mixed Pine	Cmpt. Review Proposal
			es to cut, cut all jac ge diameter white p					pirch. Exclude inope	eratable slopes for reten	tion, leave all
<u>Other</u> Comment:										
<u>Next</u> Steps:	Do regen	i check per wo	rk instructions, any	mix of tree	species	is acepta	ble.			
Proposed Start Date:	10/01/20	15								
Limiting Facto	or	2B: Unk	nown if access thro	ough adjace	ent lando	wner(s) is	possible			

S t		Newbo	erry Mgt. Unit	Report 4		eatment Site Con	s Prescribec dition	d with	Compartment: 116 Year of Entry 2016	DNR DNR
a n d	Treatmer Name	nt Acres	CoverType	Size Density	Stand Age	BA Range	Treatment Type	Treatment Method	Cover Type Objective	Approval Status
13	4211601 Cut_sma		42290 - Natural Mixed Pine	High Density Log	90	141- 170	Harvest	Single Tree Selection	42290 - Natural Mixed Pine	Cmpt. Review Proposal
<u>Prescri</u> Specs:									pine, red maple, black s , buffer the low areas ap	
<u>Other</u> Comme	ent:									
<u>Next</u> Steps:	Do	egen check per	r work instructions, ar	ny mix of tree	species	s is aceptal	ole.			
Propos Start Da		1/2015								
Limiting	g Factor	2B:	Unknown if access th	rough adjace	nt lando	owner(s) is	possible			
14 4	42116014-	Cut 22.0	4319 - Mixed Upland Forest	High Density Log	107	141- 170	Harvest	Clearcut with Reserves	4319 - Mixed Upland Forest	Cmpt. Review Proposal
Prescri Specs:		arcut to regener	ate, leave all hemlocl	k and pocket(s) with o	conifer for	retention.			
<u>Other</u>										
<u>Comme</u> <u>Next</u>		egen check per	r work instructions, ar	ny mix of tree	species	s is aceptal	ole.			
<u>Steps:</u> Propos	ed									
Start D	ate: 10/0)1/2015 2D:	Unknown if access th	rough adiago	nt lands		naasihla			
	g Factor			0 ,		5 miei (5) 15				
20 4	42116020-	Cut 12.1	6122 - Black Spruce	Medium Density Pole	82		Harvest	Clearcut with Reserves	6122 - Black Spruce	Cmpt. Review Proposal
Prescri Specs:		arcut to regener	ate, leave pocket(s) f	or retention, p	place po	ocket(s) in a	areas with high s	species diversity.		
<u>Specs:</u> Other		arcut to regener	ate, leave pocket(s) f	or retention, p	place po	ocket(s) in a	areas with high s	species diversity.		
Specs: Other Comme Next	ent:	Ū	ate, leave pocket(s) f r work instructions, ar		·		Ū	species diversity.		
Specs: Other Comme Next Steps: Propos	ent: Do t	regen check per			·		Ū	species diversity.		
Specs: Other Comme Next Steps: Propos Start Di	ent: Do t	regen check per		ny mix of tree	species	s is aceptal	ole.	species diversity.		
Specs: Other Comme Next Steps: Propos Start D Limiting	<u>ent:</u> Do i <u>eed</u> <u>ate:</u> 10/0	regen check per 01/2015 2B:	r work instructions, ar	ny mix of tree	species	s is aceptal	ole.	species diversity. Shelter Wood with Reserves	42290 - Natural Mixed Pine	Cmpt. Review Proposal
Specs: Other Comme Next Steps: Propos Start D: Limiting 23	ent: Do i ate: 10/0 g Factor 42116023- 1 ption Mar resi	regen check per 01/2015 2B: Cut 28.6 k red and white dual is an avera	r work instructions, ar Unknown if access th 42290 - Natural Mixed Pine pines to cut, cut all ja age BA of 60 with the	ny mix of tree nrough adjace High Density Log ack pine, red BA throughou	species nt lando 88 maple, I	s is aceptal owner(s) is 141- 170 black sprud and being	ole. possible Harvest ce, aspen, and b highly variable b	Shelter Wood with Reserves birch. Exclude inope because of current s		Proposal on. Target me areas of
Specs: Other Comme Next Steps: Propos Start D: Limiting 23 4 Prescription	ent: Do i ate: 10/0 g Factor 42116023- 42116023- iption Mar resi con	regen check per 01/2015 2B: Cut 28.6 k red and white dual is an avera	r work instructions, ar Unknown if access th 42290 - Natural Mixed Pine pines to cut, cut all ja age BA of 60 with the	ny mix of tree nrough adjace High Density Log ack pine, red BA throughou	species nt lando 88 maple, I	s is aceptal owner(s) is 141- 170 black sprud and being	ole. possible Harvest ce, aspen, and b highly variable b	Shelter Wood with Reserves birch. Exclude inope because of current s	Mixed Pine rable slopes for retentic species composition; so	Proposal on. Target me areas of
Specs: Other Comme Next Steps: Propos Start D: Limiting 23 4 Prescrii Specs: Other	ent: Do i ate: 10/0 g Factor 42116023- iption Mar resi con ent:	regen check per 01/2015 2B: Cut 28.6 k red and white dual is an avera fers will need to	r work instructions, ar Unknown if access th 42290 - Natural Mixed Pine pines to cut, cut all ja age BA of 60 with the	ny mix of tree arough adjace High Density Log ack pine, red BA throughou et the averag	species nt lando 88 maple, I ut the st e BA, b	bwner(s) is 141- 170 black sprud and being e sure whe	ole. possible Harvest ce, aspen, and b highly variable b m marking to lea	Shelter Wood with Reserves birch. Exclude inope because of current s	Mixed Pine rable slopes for retentic species composition; so	Proposal on. Target me areas of
Specs: Other Comme Next Steps: Propos Start D: Limiting 23 4 Prescrii Specs: Other Comme Next	ent: Do n ate: 10/0 g Factor 42116023- 42116023- iption Mar resi con ent: Do n	regen check per 01/2015 2B: Cut 28.6 k red and white dual is an avera fers will need to	r work instructions, ar Unknown if access th 42290 - Natural Mixed Pine pines to cut, cut all ja ge BA of 60 with the b be left heaver to me	ny mix of tree arough adjace High Density Log ack pine, red BA throughou et the averag	species nt lando 88 maple, I ut the st e BA, b	bwner(s) is 141- 170 black sprud and being e sure whe	ole. possible Harvest ce, aspen, and b highly variable b m marking to lea	Shelter Wood with Reserves birch. Exclude inope because of current s	Mixed Pine rable slopes for retentic species composition; so	Proposal on. Target me areas of

S t		Newber	rry Mgt. Unit	Report 4		eatment Site Con	s Prescribed dition	l with	Compartment: 116 Year of Entry 2016	DNR
a n d	Treatment Name	Acres	CoverType	Size Density	Stand Age	BA Range	Treatment Type	Treatment Method	Cover Type Objective	Approval Status
25	42116025-Cut	47.8 6	122 - Black Spruce	High Density Pole	88		Harvest	Clearcut with Reserves	6122 - Black Spruce	Cmpt. Review Proposal
Preso Spec		t to regenera	te, leave a patch for	retention be	tween st	tand 23 an	d 29, area remov	ved from treatment	shape.	
<u>Othei</u> Comi	<u>r</u> ment:									
<u>Next</u> Steps		n check per	work instructions, an	y mix of tree	species	s is acepta	ble.			
	<u>osed</u> Date: 10/01/20	015								
<u>imiti</u>	ing Factor	2B: U	Inknown if access thi	rough adjace	ent lando	owner(s) is	possible			
28	42116028-Cut	2.2	42200 - Natural White Pine	High Density Log	90	141- 170	Harvest	Single Tree Selection	42290 - Natural Mixed Pine	Cmpt. Review Proposal
Preso Spec			pines to cut to target	BA of 80, cu	it all jack	k pine, red	maple, black spr	ruce, aspen, and b	irch. Exclude inoperatab	le slopes for
)thei	<u>r</u> ment:									
					anaoiaa	, io oconto	blo			
		п спеск рег	work instructions, an	y mix of tree	species	s is acepia	DIC.			
Steps Prop	<u>s:</u> osed	·	work instructions, an	y mix of tree	species	s is acepta	DIE.			
Start	<u>s:</u>	015	work instructions, an Inknown if access thi		·	·				
<u>Propo</u> Start	<u>s:</u> <u>osed</u> <u>Date:</u> 10/01/20	015 2B: U			·	·		Shelter Wood with Reserves	42290 - Natural Mixed Pine	Cmpt. Review Proposal
Steps Propo Start Limiti 29	s: Date: 10/01/20 ing Factor 42116029-Cut	015 2B: U 3.8 4	Inknown if access thi 129 - Mixed Upland Conifers	rough adjace High Density Pole	ent lando 90	owner(s) is 111- 140	possible Harvest	with Reserves		Proposal
Steps Propo Start imiti 29 Preso Spec	s: <u>Date:</u> 10/01/20 ing Factor 42116029-Cut cription Mark re- s:	015 2B: U 3.8 4	Inknown if access thi 129 - Mixed Upland Conifers	rough adjace High Density Pole	ent lando 90	owner(s) is 111- 140	possible Harvest	with Reserves	Mixed Pine	Proposal
Steps Propo Start Limiti 29 Presc Spec Dtheir Comm	s: <u>osed</u> <u>Date:</u> 10/01/20 ing Factor 42116029-Cut cription Mark re- s: <u>r</u> ment: Do rege	015 2B: U 3.8 4 d and white p	Inknown if access thi 129 - Mixed Upland Conifers	rough adjace High Density Pole ck pine, red	90 maple, I	owner(s) is 111- 140 black spru	Harvest Ce, aspen, and b	with Reserves	Mixed Pine	Proposal
Steps Propo Start Limiti 29 Presc Spec Dtheir Comin Lext Steps Propo	s: <u>osed</u> <u>Date:</u> 10/01/20 ing Factor 42116029-Cut cription Mark re- s: <u>r</u> ment: Do rege	015 2B: U 3.8 d and white p	Inknown if access thi 129 - Mixed Upland Conifers bines to cut, cut all ja	rough adjace High Density Pole ck pine, red	90 maple, I	owner(s) is 111- 140 black spru	Harvest Ce, aspen, and b	with Reserves	Mixed Pine	Proposal
Steps Propo Start Limiti 29 Presc Spec Dthe Comr Vext Steps Propo Start	s: <u>Date:</u> 10/01/20 ing Factor 42116029-Cut 42116029-Cut cription Mark re- s: <u>criment:</u> Do rege <u>s:</u> <u>osed</u>	D15 2B: U 3.8 d and white p n check per 1	Inknown if access thi 129 - Mixed Upland Conifers bines to cut, cut all ja	rough adjace High Density Pole ck pine, red y mix of tree	90 maple, l	owner(s) is 111- 140 black sprud	Harvest Harvest ce, aspen, and b ble.	with Reserves	Mixed Pine	·
Steps Propo Start Limiti Limiti Press Spec Dtheir Comin Lext Steps Propo Start	s: osed Date: 10/01/20 ing Factor 42116029-Cut 42116029-Cut cription Mark res s: r ment: Do rege s: Date: 10/01/20	015 2B: U 3.8 d and white p n check per 1 015 2B: U 7.9	Inknown if access thr 129 - Mixed Upland Conifers bines to cut, cut all ja work instructions, an	rough adjace High Density Pole ck pine, red y mix of tree rough adjace	ent lando 90 maple, l species ent lando 100	owner(s) is 111- 140 black sprud	Harvest Harvest ce, aspen, and b ble.	with Reserves	Mixed Pine	Proposal ntion
Steps Propo Start imiti 29 Presc Spec Dtheir Steps Propo Start imiti Iff Presc Presc Presc Propo Start Imiti Imiti Presc Propo Start Propo Start Propo Start Presc Propo Start Presc	s: osed Date: 10/01/24 ing Factor 42116029-Cut 42116029-Cut Cription Mark res r ment: Do rege S: Osed Date: 10/01/24 ing Factor 42116116-Cut cription Mark sta	015 2B: U 3.8 d and white p n check per 015 2B: U 7.9	Inknown if access the 129 - Mixed Upland Conifers bines to cut, cut all ja work instructions, an Inknown if access the 4116 - Mixed N. Hardwood - Aspen	rough adjace High Density Pole ck pine, red y mix of tree rough adjace High Density Log	ent lando 90 maple, l species ent lando	owner(s) is 111- 140 black sprud s is acepta owner(s) is 111- 140	boossible Harvest ce, aspen, and b ble. possible Harvest	with Reserves irch. Exclude inop Single Tree Selection	Mixed Pine eratable slopes for reter 411 - Northern	Proposal ntion Cmpt. Reviev
Steps Propor Start imiti 29 Presc Spec Dthen Commission Vext Steps Propor Start Initia Presc Spec Dthen Propor Spec Dthen Propor Spec Dthen Propor Spec Dthen Propor Spec Dthen Propor Spec Dthen Propor Spec Dthen Propor Spec Dthen Propor Spec Dthen Propor Spec Dthen Propor Spec Dthen Propor Spec Dthen Propor Spec Dthen Propor Spec Dthen Propor Spec Dthen Propor Spec Dthen Propor Start Dthen Propor Spec Dthen Propor Start Dthen Propor Start Dthen Propor Start Dthen Propor Start Dthen Propor Start Dthen Dthen Propor Spec Dthen	s: osed Date: 10/01/20 ing Factor 42116029-Cut 42116029-Cut cription Mark res r ment: Do rege S: osed Date: 10/01/20 ing Factor 42116116-Cut cription Mark sta s:	015 2B: U 3.8 d and white p n check per 015 2B: U 7.9	Inknown if access the 129 - Mixed Upland Conifers bines to cut, cut all ja work instructions, an Inknown if access the 4116 - Mixed N. Hardwood - Aspen	rough adjace High Density Pole ck pine, red y mix of tree rough adjace High Density Log	ent lando 90 maple, l species ent lando	owner(s) is 111- 140 black sprud s is acepta owner(s) is 111- 140	boossible Harvest ce, aspen, and b ble. possible Harvest	with Reserves irch. Exclude inop Single Tree Selection	Mixed Pine eratable slopes for reter 411 - Northern Hardwood	Proposal ntion Cmpt. Review
Crope Crope Crope Crant imiti 29 Cress Cres	s: osed Date: 10/01/20 ing Factor 42116029-Cut cription Mark ress: r ment: Do rege s: osed Date: 10/01/20 ing Factor 42116116-Cut cription Mark sta s: r ment: Do rege	2B: U 3.8 4 d and white p n check per 015 2B: U 7.9 and to harves	Inknown if access the 129 - Mixed Upland Conifers bines to cut, cut all ja work instructions, an Inknown if access the 4116 - Mixed N. Hardwood - Aspen	rough adjace High Density Pole ck pine, red y mix of tree rough adjace High Density Log et larger saw	ent lando 90 maple, l species ent lando 100 logs. Le	owner(s) is 111- 140 black spru- s is acepta owner(s) is 111- 140 eave all he	 possible Harvest ce, aspen, and b ble. possible Harvest mlock, cut asper 	with Reserves irch. Exclude inop Single Tree Selection	Mixed Pine eratable slopes for reter 411 - Northern Hardwood	Proposal ntion Cmpt. Review
Steps Propo Start imiti 29 Presc Spec Dthen Comm Vext Steps Propo Start If Presc Steps Propo Start Initi Presc Spec Dthen Comm Vext Steps Propo Start Presc Spec Propo Start Presc Spec Propo Start Presc Spec Propo Start Presc Spec Propo Start Initi Presc Spec Propo Start Initi Presc Start Presc Start Presc Start Presc Start Presc Start Presc Start Presc Start Presc Start Presc Propo Propo Propo Start Initi Presc	s: osed Date: 10/01/20 ing Factor 42116029-Cut cription Mark ress: r ment: Do rege s: osed Date: 10/01/20 ing Factor 42116116-Cut cription Mark sta s: r ment: Do rege	2B: U 3.8 4 d and white p n check per 2B: U 7.9 and to harves n check per	Inknown if access the 129 - Mixed Upland Conifers bines to cut, cut all ja work instructions, an Inknown if access the 4116 - Mixed N. Hardwood - Aspen st to app 80 ba, targe	rough adjace High Density Pole ck pine, red y mix of tree rough adjace High Density Log et larger saw	ent lando 90 maple, l species ent lando 100 logs. Le	owner(s) is 111- 140 black spru- s is acepta owner(s) is 111- 140 eave all he	 possible Harvest ce, aspen, and b ble. possible Harvest mlock, cut asper 	with Reserves irch. Exclude inop Single Tree Selection	Mixed Pine eratable slopes for reter 411 - Northern Hardwood	Proposal ntion Cmpt. Reviev

Report 5 – Site Conditions

Newberry Mgt. Unit

Ryan Mattila : Examiner

Availability for Management

Total	Acres	Acres	I	Domina	nt Site	e Cono	dition	S				
Acres	Available	Not Available		No	5E	5D	5C	3L	3J	2H	2G	2B
28	28		Aspen	28								
165	81	84	Cedar	81		84						
21	1	20	Hemlock					20				1
114	91	23	Lowland Conifers	20		16	54		7			17
223	216	7	Lowland Deciduous	200			16			7		
140	140		Lowland Mixed Forest	55			75					9
391	287	104	Lowland Spruce/Fir	176	3	94	30		5	2		81
51	48	3	Natural Mixed Pines						3			48
108	108		Northern Hardwood	94			6					8
218	147	70	Tamarack	116	6	55	13				9	18
49	49		Upland Conifers	19			17					13
40	40		Upland Mixed Forest	18								22
14	12	2	Upland Spruce/Fir				12			2		
72	69	3	White Pine	67						3		2
1,633	1,317	315	Total Forested Acres	874	10	249	224	20	15	13	9	219
	81%	19%	Relative Percent									

*Due to limitations in the current Site Conditions Analysis tool, all nonforested acres are considered available. Future development will enable analysis of nonforested types.

Site No.	Dominant Site Cond Availability	Dominant Site Condition	Acres	Other Site Condition	Other Site Condition	Other Site Condition	Other Site Condition
002	Available	2B: Unknown if access through adjacent landowner(s) is possible	2	No Limiting Factor			
	Comments: access not posible t	hrough state land					
003	Available	2B: Unknown if access through adjacent landowner(s) is possible	13	No Limiting Factor			
	Comments: access not posible t	hrough state land					

Compartment 116 Year of Entry 2016

		vberry Mgt. Unit Aattila : Examiner		Report 5 – Site Cor	nditions	Compartment 116 Year of Entry 2016
004	Available	2B: Unknown if access through adjacent landowner(s) is possible	22	No Limiting Factor		
	omments: ccess not posible	through state land				
005	Not Available	5E: Long Term Retention	6	3J: Water quality / BMPs (stream, river, or lake)	2G: Too wet (sensitive soils, does not include access issues)	
C	omments:					
006	Available	5C: Delay treatment for age/size class diversity or exceptional site quality	40			
C	omments:					
007	Available	2B: Unknown if access through adjacent landowner(s) is possible	40	No Limiting Factor		
	omments: ccess not posible	through state land				
008	Available	2B: Unknown if access through adjacent landowner(s) is possible	18	No Limiting Factor	No Limiting Factor	
	omments: ccess not posible	through state land				
009	Not Available	2H: Blocked by physical obstacle (e.g. upland stand in a lowland area)	2			
C	omments:					

		berry Mgt. Unit lattila : Examiner		Report 5 – Site Conditions	Compartment 116 Year of Entry 2016
010	Not Available	2H: Blocked by physical obstacle (e.g. upland stand in a lowland area)	2		
C	omments:				
011	Not Available	5D: Unproductive Forest Land	16		
C	omments:				
012	Not Available	2H: Blocked by physical obstacle (e.g. upland stand in a lowland area)	7	3J: Water quality / BMPs (stream, river, or lake)	
C	omments:				
013	Not Available	2H: Blocked by physical obstacle (e.g. upland stand in a lowland area)	3		
C	omments:				
014	Not Available	2G: Too wet (sensitive soils, does not include access issues)	9		
C	omments:				
015	Available	2B: Unknown if access through adjacent landowner(s) is possible	18		
C	omments:				

Compartment 116	
Year of Entry 2016	

	Ryan M	lattila : Examiner			Year of Entry 2016
016	Not Available	3J: Water quality / BMPs (stream, river, or lake)	7		
C	Comments:				
017	Not Available	5D: Unproductive Forest Land	83		
C	Comments:				
018	Not Available	5D: Unproductive Forest Land	6		
C	Comments:				
019	Not Available	5D: Unproductive Forest Land	50		
C	Comments:				
020	Not Available	5E: Long Term Retention	3		
C	Comments:				
021	Not Available	5D: Unproductive Forest Land	15		
C	Comments:				
022	Not Available	5D: Unproductive Forest Land	7		
C	Comments:				

Report 5 – Site Conditions

Compartment 116 Year of Entry 2016

Newberry Mgt. Unit Ryan Mattila : Examiner

023	Not Available	5D: Unproductive Forest Land	1	
С	omments:			
024	Not Available	5D: Unproductive Forest Land	8	
С	omments:			
025	Not Available	5D: Unproductive Forest Land	23	
С	omments:			
026	Available	2B: Unknown if access through adjacent landowner(s) is possible	110	
С	omments:			
027	Not Available	3J: Water quality / BMPs (stream, river, or lake)	8	
С	omments:			
028	Not Available	5D: Unproductive Forest Land	2	
С	omments:			

Report 5	– Site Co	onditions
----------	-----------	-----------

Compartment 116 Year of Entry 2016

Ryan Mattila : Examiner

029	Not Available	5D: Unproductive Forest Land	4	
С	omments:			
030	Not Available	5D: Unproductive Forest Land	2	
С	omments:			
031	Not Available	3L: Other wildlife concerns	14	5A: Not able to obtain desirable regeneration
С	omments:			
032	Not Available	5D: Unproductive Forest Land	7	
С	omments:			
033	Not Available	5D: Unproductive Forest Land	11	
С	omments:			
034	Not Available	5D: Unproductive Forest Land	5	
С	Comments:			

				Report 5 – Site Cor	nditions	
		/berry Mgt. Unit				Compartment 116 Year of Entry 2016
	Ryan N	lattila : Examiner				
)35	Available	5C: Delay treatment for age/size class diversity or exceptional site quality	14			
С	omments:					
)36	Available	5C: Delay treatment for age/size class diversity or exceptional site quality	9			
С	omments:					
)37	Available	5C: Delay treatment for age/size class diversity or exceptional site quality	140			
С	omments:					
)38	Available	5C: Delay treatment for age/size class diversity or exceptional site quality	19			
С	omments:					
)39	Not Available	5D: Unproductive Forest Land	6			
С	omments:					
)43	Not Available	3L: Other wildlife concerns	6	5A: Not able to obtain desirable regeneration		
С	omments:					

		/berry Mgt. Unit /attila : Examiner		Report 5 – Site Conditions	Compartment 116 Year of Entry 2016		
044	Available	5C: Delay treatment for age/size class diversity or exceptional site quality	2				
C	omments:						
048	Not Available	5D: Unproductive Forest Land	4				
C	omments:						



Report 6 – PROPOSED SPECIAL CONSERVATION AREA* (SCA) DETAILS

* This is a partial list of SCAs for this compartment. Not included are those areas identified under other Department initiatives (Natural Rivers, Deer Wintering Areas, etc.). Those will be identified in separate, future map and report products.

SCA Name	SCA Category	Detail Type	Recommendation	Acres
Unspecified	Other SCA		SCA Removal	1213.2
Comments				

Remove SCA most of area is non forested low ground the forested areas are difficult access but have evidence of previous cuttings (old road being used as a 4 wheeler trail)



Report 7 – EXISTING SPECIAL CONSERVATION AREA DETAILS

* This is a list of SCA's for this compartment along with a 1/4 mile buffer surrounding the compartment. Refer to the Special Conservation Area Map for locations of the below listed Conservation Areas.

Conservation Type Description	ERA = Ecological Reference Area HCVA = High Conservation Value Area SCA = Special Conservation Area
-------------------------------	---

S t				Report 8 –	Forested S	itands	Compartment: 116 Year of Entry: 2016		
a n d	Level 4 Cover Type	Size Density	Acres	Stand Age	BA Range		General Comments:	B. MICHIGAN	
1	42320 - Upland Spruce	High Density Pole	1.9	75					
2	6122 - Black Spruce	High Density Pole	16.5	90					
3	6123 - Lowland Fir	Low Density Sapling	16.7	40					
5	42290 - Natural Mixed Pine	High Density Log	5.0	90	141-170				
7	6122 - Black Spruce	Low Density Pole	1.9	75					
8	6121 - Tamarack	Low Density Log	24.8	Uneven Age					
13	42290 - Natural Mixed Pine	High Density Log	13.8	90	141-170				
14	4319 - Mixed Upland Forest	High Density Log	22.0	107	141-170	Stand younger and s	maler with more red maple	to south	
17	6117 - Lowland Deciduous, Mixed Coniferous	Medium Density Pole	6.8	70					
18	42200 - Natural White Pine	High Density Log	2.9	107	141-170				
19	6122 - Black Spruce	Medium Density Pole	10.0	82					
20	6122 - Black Spruce	Medium Density Pole	12.1	82					
22	6122 - Black Spruce	Low Density Sapling	23.2	50					
23	42290 - Natural Mixed Pine	High Density Log	32.2	88	141-170				
24	6121 - Tamarack	Low Density Pole	8.5	125					
25	6122 - Black Spruce	High Density Pole	50.9	88					
26	6131 - Hemlock, White Pine, Maple, Birch	Medium Density	14.6	40		large mature Tar	narack along east edge of s	tand	
27	6123 - Lowland Fir	Medium Density	6.8	30					

S t	Newberry	Newberry Mgt. Unit			– Forested Stands	Compartment: 116 Year of Entry: 2016	RESOURCE
a n d	Level 4 Cover Type	Size Density	Acres	Stand Age	BA Range	General Comments:	JAN .
28	42200 - Natural White Pine	High Density Log	2.2	90	141-170		
29	429 - Mixed Upland Conifers	High Density Pole	13.2	90	111-140		
30	6121 - Tamarack	Low Density Sapling	8.1	50			
32	6120 - Lowland Cedar	Low Density Sapling	82.5	50			
33	6121 - Tamarack	Medium Density Pole	104.6	125			
35	429 - Mixed Upland Conifers	Medium Density Log	6.2	90	51-80		
36	6128 - Lowland Coniferous, Mixed Deciduous	Low Density Pole	16.2	115			
37	4113 - R.Maple, Conifer	High Density Pole	19.1	85	81-110		
38	6122 - Black Spruce	Medium Density	10.6	65			
39	6122 - Black Spruce	Low Density Sapling	9.7	60			
40	42350 - Upland Hemlock	High Density Log	5.6	107			
42	6117 - Lowland Deciduous, Mixed Coniferous	Medium Density	13.5	40			
43	4319 - Mixed Upland Forest	High Density Pole	11.3	85			
44	6122 - Black Spruce	High Density Pole	16.6	90			
46	6122 - Black Spruce	High Density Pole	11.1	85			_
47	6121 - Tamarack	Low Density Sapling	5.7	60			
48	6121 - Tamarack	Low Density Sapling	24.2	60			
50	6122 - Black Spruce	Low Density Sapling	7.3	100			

S t	Newberry	ry Mgt. Unit F		Report 8 –	Forested	Stands	Compartment: 116 Year of Entry: 2016	DR. NATURAL AREBOURC
a n d	Level 4 Cover Type	Size Density	Acres	Stand Age	BA Range		General Comments:	A. MICHIGAN
51	6120 - Lowland Cedar	Low Density Sapling	1.0	50				
52	6128 - Lowland Coniferous, Mixed Deciduous	Medium Density	20.1	47				
53	6122 - Black Spruce	Medium Density	4.1	60				
54	6121 - Tamarack	Medium Density Pole	11.4	86				
55	6122 - Black Spruce	High Density Pole	18.8	84				
56	6121 - Tamarack	Low Density Pole	6.8	Uneven Age		multi aged stand, scat pockets of Black Spruce	red mature Tamarack ap20 of varuable aged with BF a) BA with ns BS regen
57	6130 - Fir, Aspen, Maple	High Density Sapling	13.4	45				
58	6122 - Black Spruce	High Density Pole	1.6	80				
59	429 - Mixed Upland Conifers	Medium Density Pole	7.1	86	81-110			
60	6120 - Lowland Cedar	High Density Pole	22.1	110				
62	6122 - Black Spruce	Low Density Sapling	8.0	60				
63	42200 - Natural White Pine	High Density Log	4.2	90	171-200			
64	4112 - Maple, Beech, Cherry Association	High Density Pole	6.5	86	111-140			
65	6122 - Black Spruce	High Density Pole	11.3	80				
66	6122 - Black Spruce	High Density Sapling	5.0	65				
67	6122 - Black Spruce	Medium Density	4.4	60				
69	42200 - Natural White Pine	Low Density Log	62.5	90	1-50			
70	6122 - Black Spruce	High Density Sapling	12.2	74				

S t	Newberry	ry Mgt. Unit		Report 8 – Forested Stands		Compartment: 116 Year of Entry: 2016	DRR DRR
a n d	Level 4 Cover Type	Size Density	Acres	Stand Age	BA Range	General Comments:	B. MICHIGAN .
71	4134 - Aspen, Spruce/Fir	Low Density Sapling	6.6	3			
73	6121 - Tamarack	Low Density Sapling	5.6	50			
74	6121 - Tamarack	High Density Pole	13.1	84			
75	429 - Mixed Upland Conifers	High Density Pole	12.7	79			
76	4136 - Aspen, Mixed Conifer	Low Density Sapling	21.7	3			
79	42320 - Upland Spruce	Medium Density Pole	2.2	84			
80	6122 - Black Spruce	Low Density Sapling	6.3	60			
81	6120 - Lowland Cedar	Medium Density Pole	19.4	100			
82	6130 - Fir, Aspen, Maple	High Density Sapling	4.6	30			
84	6117 - Lowland Deciduous, Mixed Coniferous	High Density Pole	16.0	84			
85	6122 - Black Spruce	High Density Pole	15.7	86			
87	6121 - Tamarack	High Density Sapling	3.5	62			
88	6128 - Lowland Coniferous, Mixed Deciduous	Medium Density Pole	8.5	85			
89	6122 - Black Spruce	Medium Density Pole	3.8	75			
91	6130 - Fir, Aspen, Maple	Low Density Sapling	15.0	35			
92	6122 - Black Spruce	Low Density Sapling	1.9	85			
93	6121 - Tamarack	High Density Sapling	1.6	62			
94	429 - Mixed Upland Conifers	Medium Density Log	9.8	82			

S t	Newberry Mgt. Unit			Report 8	– Forested	rested Stands Compartment: 116 Year of Entry: 2016		
a n d	Level 4 Cover Type	Size Density	Acres	Stand Age	BA Range		General Comments:	Michigan .
95	42320 - Upland Spruce	High Density Pole	9.6	94				
96	6120 - Lowland Cedar	High Density Pole	33.6	100		Stand can	not be cut with out cutting ceda	ar
99	6139 - Mixed Lowland Forest	Medium Density Pole	7.7	80				
100	6122 - Black Spruce	Medium Density Pole	128.5	85				
101	6129 - Mixed Coniferous Lowland Forest	Medium Density Log	45.4	82		primarly WP with a cedar, bs with some	land and lowlands. the higher BF understory the lower areas wp with bf in the understory. In xed through out the stand	are hem,
103	4319 - Mixed Upland Forest	High Density Pole	7.0	40				
104	6130 - Fir, Aspen, Maple	Medium Density Pole	75.5	85				
105	4112 - Maple, Beech, Cherry Association	High Density Pole	2.6	40	81-110			
107	6120 - Lowland Cedar	High Density Pole	6.2	100				
108	42350 - Upland Hemlock	High Density Log	14.1	150				
110	6117 - Lowland Deciduous, Mixed Coniferous	Medium Density Pole	186.5	40		using a shelterwood h	appers to have been harvester narvest the resulting stand is or es and good stocking of small p rm and bf	ne with a low
111	4112 - Maple, Beech, Cherry Association	High Density Pole	54.5	100	111-140			
112	4112 - Maple, Beech, Cherry Association	High Density Pole	10.7	100	111-140			
114	4113 - R.Maple, Conifer	High Density Pole	6.9	40	1-50	stand harvested hard are left are sawlog si	in the 70's the pockets of the c ize. stand can be accessed fro through the private	ld stand that m the north
116	4116 - Mixed N. Hardwood - Aspen	High Density Log	7.9	100	111-140	have regenerated fr	uality sawlogs over small poles om a harvest in the 70's there i center of the stand alonge the	s a vane of
117	6130 - Fir, Aspen, Maple	High Density Pole	8.9	78				

S t	Newberry Mgt. Unit		Report 8 – Forested Stands			Compartment: 116 Year of Entry: 2016	DNR DNR
a n d	Level 4 Cover Type	Size Density	Acres	Stand Age	BA Range	General Comments:	A. MICHIGAN . S
118	42350 - Upland Hemlock	High Density Log	1.1	150			

Report 9 – Nonforested Stands

Compartment: 116 Year of Entry: 2016



Stand	Cover Type	Acres	Managed Site	Management Priority (Objective)	General Comments:	MICHIGAN
4	622 - Lowland Shrub	51.0	Unspecified	Unspecified		
6	629 - Mixed non-forested wetland	1.6	Unspecified	Unspecified		
9	629 - Mixed non-forested wetland	1.5	Unspecified	Unspecified		
10	629 - Mixed non-forested wetland	4.2	Unspecified	Unspecified		
11	629 - Mixed non-forested wetland	7.5	Unspecified	Unspecified		
12	50 - Water	4.1	Unspecified	Unspecified		
15	622 - Lowland Shrub	63.1	Unspecified	Unspecified		
16	50 - Water	0.3	Unspecified	Unspecified		
21	629 - Mixed non-forested wetland	157.9	Unspecified	Unspecified		
31	622 - Lowland Shrub	50.6	Unspecified	Unspecified		
34	622 - Lowland Shrub	3.1	Unspecified	Unspecified		
41	3302 - Low Density Conifer Trees	70.8	Natural Regen	Upland Conifers		
45	629 - Mixed non-forested wetland	27.9	Unspecified	Unspecified		
49	622 - Lowland Shrub	8.3	Unspecified	Unspecified		
61	310 - Herbaceous Openland	0.7	Unspecified	Unspecified		
68	629 - Mixed non-forested wetland	13.0	Unspecified	Unspecified		
72	3302 - Low Density Conifer Trees	66.1	Natural Regen	Upland Conifers		
77	3303 - Mixed Low Density Trees	28.3	Natural Regen	Upland Mixed Forest		

Report 9 – Nonforested Stands

Compartment: 116 Year of Entry: 2016



Stand	Cover Type	Acres	Managed Site	Management Priority (Objective)	General Comments:	MICHIGAN
78	629 - Mixed non-forested wetland	3.0	Unspecified	Unspecified		
83	622 - Lowland Shrub	7.4	Unspecified	Unspecified		
86	622 - Lowland Shrub	8.0	Unspecified	Unspecified		
90	629 - Mixed non-forested wetland	1.2	Unspecified	Unspecified		
97	622 - Lowland Shrub	10.7	Unspecified	Unspecified		
98	622 - Lowland Shrub	181.9	Unspecified	Unspecified		
102	629 - Mixed non-forested wetland	6.8	Unspecified	Unspecified		
106	629 - Mixed non-forested wetland	18.4	Unspecified	Unspecified		
109	629 - Mixed non-forested wetland	1.6	Unspecified	Unspecified		
113	629 - Mixed non-forested wetland	14.7	Unspecified	Unspecified		
115	629 - Mixed non-forested wetland	4.1	Unspecified	Unspecified		