

SAULT FOREST MANAGEMENT UNIT COMPARTMENT REVIEW PRESENTATION

COMPARTMENT # 158 ENTRY YEAR: 2014

Compartment Acreage: 2,153 County: Mackinac

Revision Date: 07/05/2012

Stand Examiner: Josh Brinks

Legal Description: Hudson Township T44N-R8W, Sections 33 – 35; T43N-R8W, Section 2

RMU: Mackinac Mix

Management Goals: The compartment is located in Garnet. Many of red pine, aspen and hardwood stands were treated within the last decade. The red pine stands which were not treated last decade will be thinned this decade to remove jack pine and lower the red pine basal area. Two stands will not be treated along the Borgstrom Road to allow the adjacent stands treated to regenerate to a desired height for visual management. The hardwood stands not treated in the last twenty years will be harvested by a thinning and selection harvests.

Soil and Topography: The terrain is level to rolling with a few short ridges and rock at the surface or near the surface. The soils in the upland area is primarily Springlake loam course sand, Batty Doe fine sandy loam, Longrie-Batty Doe, stony complex, GuardLake fine sandy loam, Greylock fine sandy loam, Wallace sand, Alcona fine sandy loam, Heinz sandy loam, Wallace-Alcona complex, Ingalls fine sand, Batty Doe, stony-Wallace complex, Solona loam. The transition zone and in the lowland, the soils are primarily Paquin-Finch complex, Spot-Finch complex, Markey and Carbondale muck, Dawson and Loxley peats, Spot mucks, Beavertail muck and Histosols and Aquests, ponded.

Ownership Patterns, Development, and Land Use in and Around the Compartment: The village of Garnet is within and surrounds the compartment. Within Section 33 is 46 acres of private lands with small tracts. Section 35 has 240 acres of private lands and Section 2 has 120 acres of private land. North of the compartment, the adjoining land is in state ownership. One private 40 adjoins the east side of the compartment in Section 35. Section 2 has state ownership surrounding the 3 sides outside of the compartment. South of Section 34 is all state ownership except for the Hudson Township parcel. The Hudson Township parcel is the Hudson Township Volunteer Fire Hall and recreation site. Section 33 has private ownership along the south line and on west line one private 40 adjoins to the south west with the rest in state ownership.

Unique, Natural Features: There is a potential for Red Shouldered Hawks and Goshawks in the hardwood, red pine and aspen stands in the compartment. There is a potential for many plants and animal species to be present in the mesic and wetland types and in the ecotone between the hardwood and cedar types. Walking fern has been found in the area. Archeological, Historical, and Cultural Features: None known at this time.

Archeological, Historical, and Cultural Features (include only non-site specific and non-sensitive information): The old Rexton Airport is located in Section 2 with the wind sock circle still on the ground. The airstrip is unusable because of the Jack Pine and other trees which have grown in to area. The area has been prescribed to do opening maintenance to eliminate the jack pine regeneration on the old airstrip. Old

logging camps are found within the compartment. The Canadian National tracks run east and west through the lower quarter of Sections 33, 34 and 35. Stand 67 is a Daughters of the American Revolution plantation planted in 1930. A stone with a plaque and DNR sign can be viewed along the H-40 Hiawatha Trail. The stand was thinned last decade and more trees removed along the road to allow for the sun to melt off the road in the winter.

Special Management Designations or Considerations: Boulders within the stands to be treated will be checked for walking fern and appropriate measures will be taken to protect it. Thornapple, apple, juneberry, and cherry trees will be retained in all the red pine stands to be thinned. The stands treated with the ORV trail running through them will have cutting specifications to maintain the trail brush free, not to remove the trail marker trees and place signs to warn ORV riders of harvesting operations. Trees cut along the Dollar Lake Road snowmobile trail will have the stumps cut to ground level or removed within 10 feet of the trail to eliminate the hazard.

Watershed and Fisheries Considerations: This compartment contains several small bodies of water known as the Seven Lakes. Very little file information exists and their shallow water depth provides very little to offer for recreational fisheries values. However, they do provide important aquatic habitat for amphibians and reptiles. All Best Management Practices (BMP's) should be adhered to around these lakes to preserve water quality and habitat.

Wildlife Habitat Considerations: Compartment 158 is located in the Mackinac Mix Management Area, and lies within the St. Ignace sub-subsection that is typified by sandy lake plain and limestone bedrock at or near the surface. Beech-sugar maple forest dominated the compartment prior to European settlement, and remains a major component covering nearly 40% of the compartment. Hardwoods continue north of the compartment. Pine was planted in some areas, creating the stands of red and jack pine common in the west and southeast portions of the compartment. Both of these forest types in and near the compartment have received treatments in previous years. Hardwoods have been thinned on rotation to encourage age class and structural diversity, while pines have undergone varying treatments depending on stage. The state-threatened walking fern (Asplenium rhizophyllum) has been found within this compartment. Any occurrence of this species will be buffered appropriately and nearby management practices adjusted accordingly. Wildlife habitat management will be accomplished by encouraging diversity within northern hardwoods, protecting wetlands, providing some young forest habitat, and maintaining forest openings primarily during forest management activities. Thinning of some dense hardwoods will encourage multiple age classes, while retaining others will provide more closed canopy structure. Although most beech are being impacted by beech bark disease, a component of beech will remain to maintain a source of hard mast where possible and future cavity trees and coarse woody debris. Representation of other mast producers such as cherry will also be retained. Snags and coarse woody debris will be left during harvest in hardwood stands. In pine stands, a representation of mature trees will remain after harvest in final harvest stands, and hardwoods and other nontarget species will be left where possible to maintain diversity and encourage wildlife use. Wetlands will be buffered to maintain wetland integrity. Use by wildlife species including white-tailed deer, black bear, pileated woodpecker, hawks, ruffed grouse, American marten, and numerous neotropical migratory birds will be encouraged from these activities.

Mineral Resource and Development Concerns and/or Restrictions: Surface sediments consist of lacustrine (lake) sand and gravel and coarse-textured glacial till. The glacial drift thickness varies between 10 and 50 feet. The Silurian Engadine and Manistique Groups subcrop below the glacial drift. The Engadine is quarried for stone/limestone elsewhere in the UP. The Dollar Lake pit is located one mile to the north and there appears to be good gravel potential. There is no economic oil and gas production in the UP.

Vehicle Access: The vehicular access into the compartment is very good. Borgstrom Road runs along the
west side which is a paved county maintained road. H-40 Hiawatha Trail is a paved county maintained road
Compartment 158Page 2 of 3

providing access into all sections within the compartment. Little Dollar Lake Road is a good gravel county maintained road and the Airport Road is a good dirt county maintained road. Dollar Lake Road and Crawfin Lake Road are poor dirt state maintained roads. The other roads are poor dirt roads with little maintenance except for when harvesting occurs. All new harvest roads will be blocked off after the completion of hauling from the timber sale.

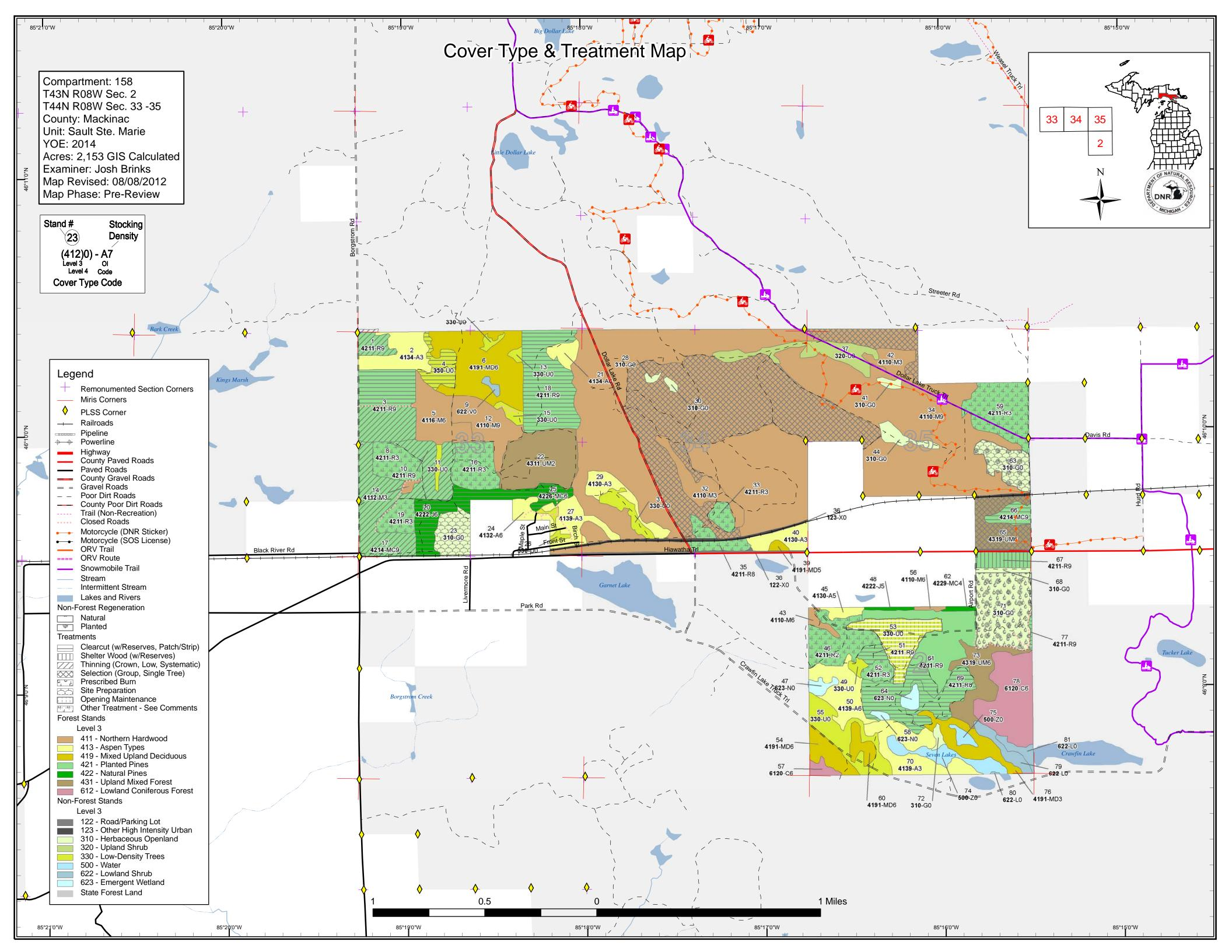
Survey Needs: None at this time.

Recreational Facilities and Opportunities: The snowmobile trail runs down the Dollar Lake Road from the Borgstrom Road east across the Streeter Road to the Hurd Road. The ORV trail runs from the Streeter Road all over in Section 35 to north out of the compartment in the northeast corner of Section 34. The other activities in the area are hunting, trapping, mushroom, leek, and berry picking, bird watching, firewood collection, and sightseeing.

Fire Protection: The fire potential is moderate to high with amount of wildland and urban interface in this compartment. The hardwood stands do have a lower potential for higher intensity fire. The red pine plantations do have a potential for a more intense fire. The amount of activity within the compartment should allow for the quick discovery of a start. The Hudson Township Volunteer Fire Department Hall is across the road from the center of the compartment. The proximity of the fire hall should provide a quick response time to a fire.

Additional Compartment Information:

- > Cover Type details, Proposed Treatments, and Stand listings are listed in the attached reports:
 - Proposed Treatments No Limiting Factors
 - Proposed Treatments With Limiting Factors
 - Stand Listing Forested
 - Stand Listing Non Forested
 - Special Conservation Area (SCA) Details
- > The following information is displayed, where pertinent, on the attached compartment maps:
 - Base feature information, stand numbers, cover types
 - Proposed treatments
 - Proposed road access system
 - ♦ SCA Special Conservation Areas



Compartment: 158 T43N R08W Sec. 2 T44N R08W Sec. 33 -35 County: Mackinac Unit: Sault Ste. Marie YOE: 2014 Acres: 2,153 GIS Calculated Examiner: Josh Brinks Map Revised: 08/08/2012 Map Phase: Pre-Review



1 4211-R9

4211-R9

17 2**14**-MC9 33

4226

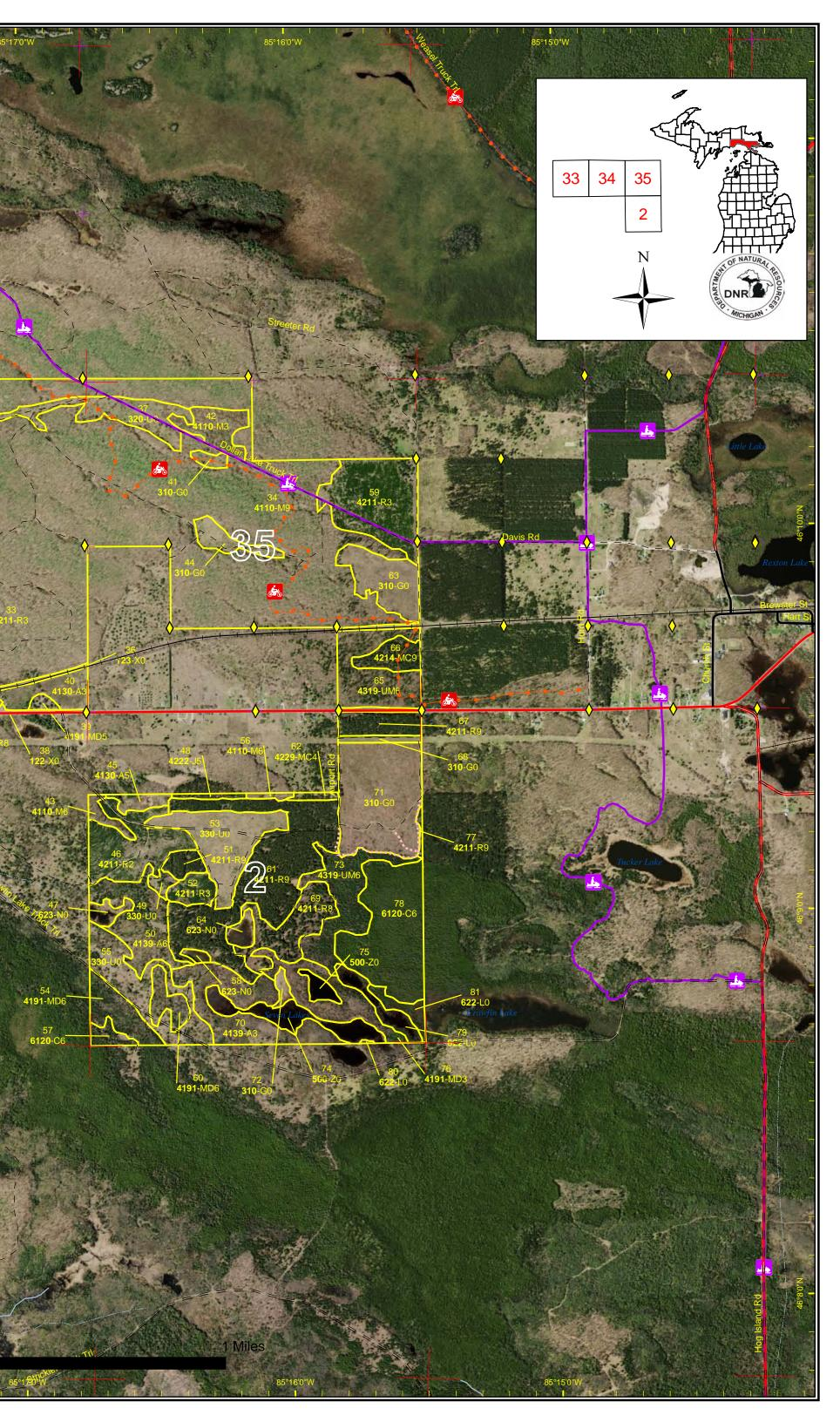
Legend

+	Remonumented Section Corners Miris Corners
<u> </u>	
V	PLSS Corner
—	Railroads
•••••	Pipeline Powerline
* *	Highway
	County Paved Roads
	Paved Roads
	County Gravel Roads
= =	Gravel Roads
	Poor Dirt Roads
	County Poor Dirt Roads Trail (Non-Recreation)
	Closed Roads
	Stream
	Intermittent Stream
	Motorcycle (DNR Sticker)
• •	Motorcycle (SOS License)
	ORV Trail
====	ORV Route
	Snowmobile Trail
	Stand Boundaries
Forest	Stands
L	_evel 3
	411 - Northern Hardwood
	413 - Aspen Types
	419 - Mixed Upland Deciduous
	421 - Planted Pines
	422 - Natural Pines 431 - Upland Mixed Forest
	612 - Lowland Coniferous Forest
Non-F	orest Stands
-	_evel 3
L	122 - Road/Parking Lot
	310 - Herbaceous Openland
	320 - Upland Shrub
	330 - Low-Density Trees
	500 - Water
	622 - Lowland Shrub
	623 - Emergent Wetland



34

18 **4211-R**9



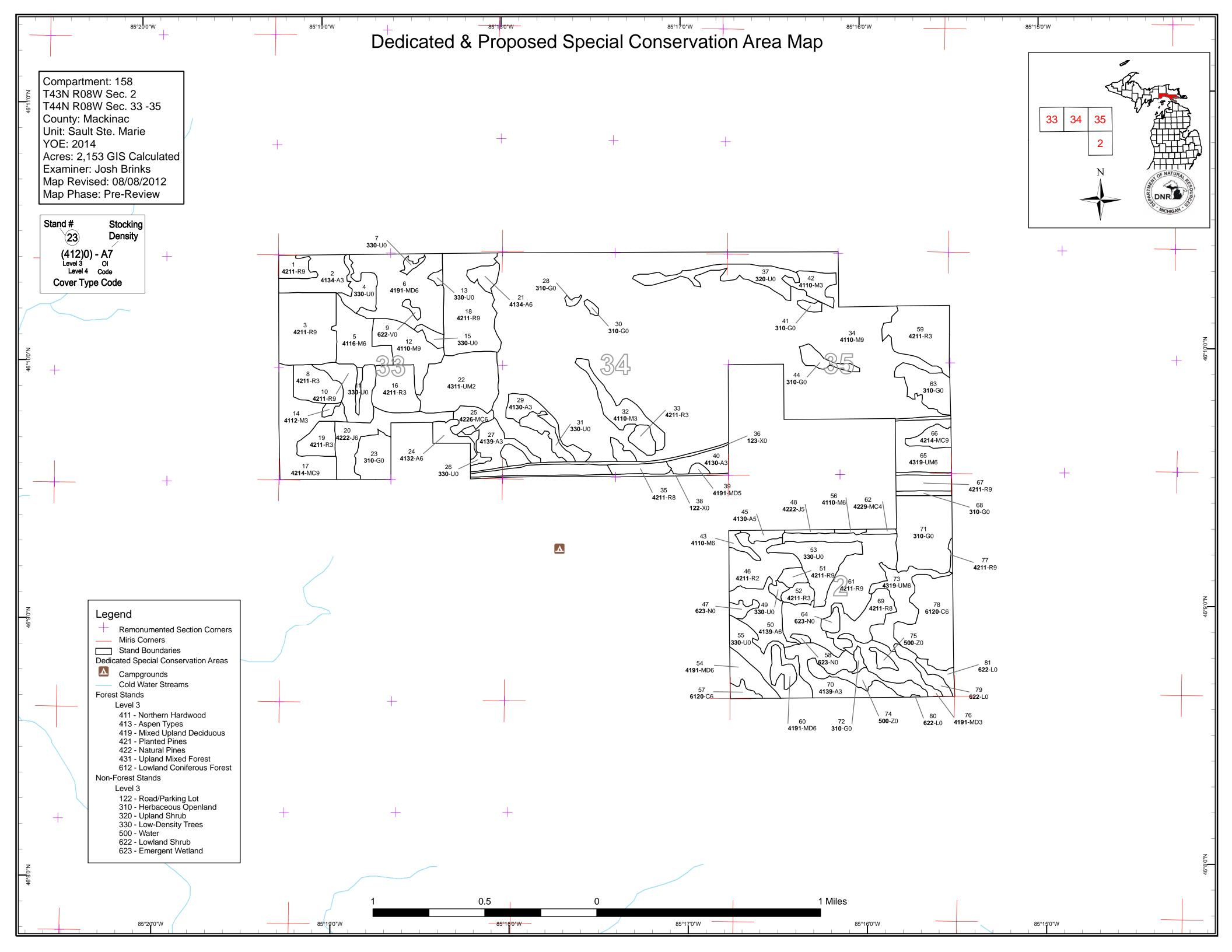


Table 1 – Total Acres by Cover Type and Age Class

Sault Ste. Marie Mgt. Unit Joshua Brinks : Examiner

Compartment 158 Year of Entry 2014



Age	Class
-----	-------

		0°0	⁷ 0,70	67-10-10-10-10-10-10-10-10-10-10-10-10-10-		02 04	S. S.	00,00	10,10,10,00	40 40 40 40	63	601.001	0110L	120× 170	40 L.C.	/ /es
Aspen	0	38	117	0	0	0	0	0	0	0	0	0	0	0	154	
Bog	2	0	0	0	0	0	0	0	0	0	0	0	0	0	2	
Cedar	0	0	0	0	0	0	0	0	0	0	0	0	54	0	54	
Herbaceous Openland	111	0	0	0	0	0	0	0	0	0	0	0	0	0	111	
Jack Pine	0	0	0	2	0	0	32	0	0	0	0	0	0	0	34	
Low-Density Trees	101	0	0	0	0	0	0	0	0	0	0	0	0	0	101	
Lowland Shrub	14	0	0	0	0	0	0	0	0	0	0	0	0	0	14	
Marsh	10	0	0	0	0	0	0	0	0	0	0	0	0	0	10	
Mixed Upland Deciduous	0	0	45	63	0	0	0	0	0	0	0	0	0	0	108	
Natural Mixed Pines	0	0	2	0	0	0	9	0	0	0	0	0	0	0	11	
Northern Hardwood	0	15	51	0	0	2	0	35	0	805	0	0	0	0	907	
Planted Mixed Pines	0	0	0	0	0	0	0	59	0	0	0	0	0	0	59	
Red Pine	0	149	0	0	0	0	61	84	121	0	0	0	0	0	415	
Upland Mixed Forest	0	51	28	0	0	0	0	28	0	0	0	0	0	0	108	
Upland Shrub	26	0	0	0	0	0	0	0	0	0	0	0	0	0	26	
Urban	18	0	0	0	0	0	0	0	0	0	0	0	0	0	18	
Water	20	0	0	0	0	0	0	0	0	0	0	0	0	0	20	
Total	302	253	244	65	0	2	102	207	121	805	0	0	54	0	2153	



Table 2 – Proposed Treatment Summaries

MICHIGAN .	Sault Ste. Marie Mgt. Unit Year of Entry 2014								Compartment Total Compartment Acres:	
			Ac	res by]	reatmen	Туре				
	Commercial Harvest - 620	Site Prep - 40		Tree P	lanting - C		Pres	cribed Burn - 52	Other - 157	
	Habitat Cut - 0	Opening Maintena	nce - 31	Tree S	eeding - (Pesti	cide - 0		
			С	over Ty	pe by Ha	vest N	lethod			
	Jack Pi	ne	32 0		<u>/ ° /</u>		5. 53 53 53 53 10 50 10 50 10 50 10 50 10 50 10 50 10 50 10 50 10 50 50 10 50 10 50 10 50 10 50 10 50 10 50 10 50 10 50 10 50 10 50 10 50 10 50 10 50 10 50 10 50 10 50 10 50 10 50 10 50 10 50 10 50 10 50 10 50 10 50 10 50 10 50 10 50 10 50 10 50 10 50 10 50 10 50 10 50 10 50 10 50 10 50 10 50 10 50 10 50 10 50 10 50 10 50 10 50 10 50 10 50 10 50 10 50 10 50 10 50 10 50 10 50 10 50 10 50 10 50 10 50 10 50 10 50 10 50 10 50 10 50 10 50 10 10 50 10 50 10 50 10 50 10 50 10 50 10 50 10 10 10 10 10 10 10 10 10 10 10 10 10	Se Contraction of the second s		
		nsity Trees	14 0	0	0	0	0 14	ļ		
	Natural	Mixed Pines	9 0	0	0	0	0 9			
	Norther	n Hardwood	0 26	3 0	0	0	0 263	l		
	Planted	Mixed Pines	9 0	0	0	50	0 59	I		
	Red Pin	e	145 0	0	11	59	0 215	Ι		
	Upland	Mixed Forest	0 28	0	0	0	D 28	Ι		
		Total	209 29	1 0	11 1	08	0 620			

Table 3 -- Treatments Prescribed

Compartment: 158 Year of Entry 2014 OF NATURAL PLEND

S t				J	140	with	No Limi	ting Factor	4	Year of Entry 2014	DNR DNR
a n d	Treatr Nan		Acres	CoverType	Size Density	Stand Age	BA Range	Treatment Type	Treatment Method	Cover Type Objective	Approval Status
	45158_0 OE-0		2.5					Harvest	Single Tree Selection	4110 - Sugar Maple Association	Fld. Tr. Bdy Incomplete
<u>Pres</u> Spec				90 Basal Area. Retain ced regeneration pres		ch with t	the smooth	bark and wildlife	e trees. Some large	r canopy gaps may be	desirable to
<u>Othe</u> Com	er iments:										
<u>Next</u> <u>Step</u>				t with a regeneration and the solution of the s					regeneration is as	pen, maple, cherry, bee	ech, yellow and
Propo Start		0/01/201	2								
1	4515800	01-Cut	9.2	42110 - Planted Red Pine	High Density Log	63 g	111-140	Harvest	Low Thinning	42110 - Planted Red Pine	Cmpt. Review Proposal
<u>Pres</u> Spec	•	Thin to a	round 120	Basal Area. Leave sp	becies divers	sity withi	n the stand	where present.			
<u>Othe</u> Com	e <u>r</u> C nments:	Cut with	stand to th	e North in Comp. 157	7 .						
<u>Next</u> Step											
Propo Start		0/01/201	3								
3	45158 Cut_		26.4	42110 - Planted Red Pine	High Density Log	63 g	171-200	Harvest	Clearcut with Reserves	42110 - Planted Red Pine	Cmpt. Review Proposal
<u>Pres</u> Spec				retention of live trees ad for release and pes						er harvest create a haz	ard for aerial
Othe	<u>er</u>							-	-		
<u>Com</u> <u>Next</u> <u>Step</u>	0 <u>s:</u> T F	Trenchin Report d	g and hand ate. After e	d planting of red pine establishment of red p	seedling to a	acceptat ation, re	ole regener	ration levels will n	need to be complete	ling on amount of slasl ed within 2 years of the year and 3 years for n	Timber Cutting
<u>Propo</u> Start	<u>osed</u>	egenera 0/01/201		ase as necessary dete	ermined by 1	ſMS					
3	45158	003-	25.8	42110 - Planted Red Pine	High Density Lo	63	171-200	Harvest	Low Thinning	42110 - Planted Red Pine	Cmpt. Review Proposal
<u>Pres</u> Spec			round 120	Basal Area. Leave sp			n the stand	d where present.		Red Fille	Floposai
<u>Othe</u> Com	er iments:										
<u>Next</u> Step	-										
Propo Start		0/01/201	3								
10	451580 ⁻	10-Cut	23.6	42110 - Planted Red Pine	High Density Log	72 g	171-200	Harvest	Low Thinning	42110 - Planted Red Pine	Cmpt. Review Proposal
<u>Pres</u> Spec		Thin to a	round 120	Basal Area. Leave sp	pecies divers	sity withi	n the stand	where present.			
<u>Othe</u> Com	er iments:										
<u>Next</u> Step	-										
Propo Start		0/01/201	3								
00/00	0040 4.5	0. 47 DN	Dogo 1	-60			lated bafa	ro 2:00 BM			

S t a		Sa	ult Ste. Ma	rie Mgt. Unit	Tab			ents Prescrik ting Factor	bed	Compartment: 158 Year of Entry 2014	DIR NATURAL REMOVED
n d	Treatm Nam		Acres	CoverType	Size Density	Stand Age	BA Range	Treatment Type	Treatment Method	Cover Type Objective	Approval Status
17	4515801	7-Cut	49.7	42140 - Planted Mixed Pine	High Density Log	72	171-200	Harvest	Low Thinning	42110 - Planted Red Pine	Cmpt. Review Proposal
Presc Specs	-	ut all Ja	ack Pine an	d leave species dive	rsity where p	present.					
<u>Other</u> Comn	nents:										
<u>Next</u> <u>Steps</u>	<u>:</u>										
Propos Start D		/01/201	3								
18	4515801	8-Cut	59.7	42110 - Planted Red Pine	High Density Log	73 J	111-140	Harvest	Clearcut with Reserves	42110 - Planted Red Pine	Cmpt. Review Proposal
Presc Specs				retention of live trees of boulders with pote						vood stand and/or do n g.	ot treat in areas
<u>Other</u> Comn	nents:										
<u>Next</u> <u>Steps</u>	<u>:</u> Ti R	renchin eport d	g and hand ate. After e	planting of red pine	seedling to a bine regenera	acceptat ation, reg	ole regener	ation levels will n	eed to be complet	ding on amount of slash ed within 2 years of the year and 3 years for n	Timber Cutting
Propos Start D		/01/201	3								
20	4515802	0-Cut	31.6	42220 - Natural Jack Pine	High Density Pole	62		Harvest	Clearcut with Reserves	42220 - Natural Jack Pine	Cmpt. Review Proposal
Presc Specs				e down to 2" in diamond now free conditions				ne. Leave pocke	ets of aspen in the	stand and some scatte	red black
<u>Other</u> Comn	_ nents:										
<u>Next</u> Steps				with a regeneration and paper birch. S						udes jack pine, red pine	e, white pine,
Propos Start D		/01/201	3								
25	4515802	5-Cut	9.1	42260 - Natural Pine, Mixed Deciduous	High Density Pole	63		Harvest	Clearcut with Reserves	42290 - Natural Mixed Pine	Cmpt. Review Proposal
Presc Specs	•			e down to 2" in diam now free conditions it				ne. Leave pocke	ets of aspen in the	stand and some scatte	red black
<u>Other</u> Comn	nents:										
<u>Next</u> Steps				with a regeneration birch and maple.	survey as pe	er the wo	ork instructi	ions. Scarify if ne	eeded. Acceptable	e regeneration includes	jack pine, red
Propos Start D		/01/201	3								

Table 3 -- Treatments Prescribed

Compartment: 158

TOP NATURAL PLEASE
Vala . MICHIGAN
Approval

S t							e 3 with	No Limit	Year of Entry 2014	DNR DNR		
a n d		tment Ime	Acres	Co	verType	Size Density	Stand Age	BA Range	Treatment Type	Treatment Method	Cover Type Objective	Approval Status
34	45158	034-Cut	25.7		Sugar Maple sociation	High Density Log	92 J	81-110	Harvest	Single Tree Selection	4110 - Sugar Maple Association	Cmpt. Review Proposal
Presc Spece		gaps ma present.	y be desir	able arou me large	und the cherry wolfy trees, a	y and yellow	birch if p	possible to	regenerate those	species and enha	should be left. Some lar ance the advanced rege r more) representative o	neration
<u>Other</u> Comr	nents:	Look for	T&E spec	ies. Marl	k with stand ir	n the compar	tment to	o the north.				
<u>lext</u> Steps		Follow-u paper bir	•	nt with a	regeneration	survey as pe	r the wo	ork instruction	ons. Acceptable r	regeneration is ma	aple, basswood, cherry,	yellow and
ropos tart D		10/01/201	12									
34	45158	034-Cut	25.7		Sugar Maple sociation	High Density Log	92 J	81-110	Harvest	Single Tree Selection	4110 - Sugar Maple Association	Cmpt. Review Proposal
Presc Specs		gaps ma present. where it	y be desir Leave so occurs. L	able arou me large eave all (und the cherry wolfy trees, a	y and yellow any healthy b ed T/E survey	birch if p beech, a	oossible to and a sampl	regenerate those e of mature beec	species and enha	should be left. Some lar ance the advanced rege r more) representative o er all occurrences by 10	neration f the stand
<u>Other</u> Comr	nents:	Look for	T&E spec	ies.								
		Follow-u										
	<u>s:</u>	paper bi		nt with a	regeneration	survey as pe	r the wo	ork instructio	ons. Acceptable r	regeneration is ma	aple, basswood, cherry,	yellow and
<u>Vext</u> Steps ropos tart D	sed		rch.	nt with a	regeneration	survey as pe	r the wo	ork instructio	ons. Acceptable r	regeneration is ma	aple, basswood, cherry,	yellow and
Steps ropos tart D	<u>sed</u> Date:	paper bir	rch. 13	4110 - 3	regeneration Sugar Maple sociation	survey as pe High Density Log	92	ork instructio 81-110	ons. Acceptable r Harvest	regeneration is ma Single Tree Selection	aple, basswood, cherry, 4110 - Sugar Maple Association	
Steps ropos tart D 34 Presc	sed Date: 45158 cription	paper bir 10/01/201 034-Cut Mark sta gaps ma present.	rch. 13 237.5 nd to 80 to y be desir	4110 - S As o 90 Bas able arou me large	Sugar Maple sociation al Area. Reta und the chern e wolfy trees, a	High Density Log in some bee y and yellow	92) ch with t birch if p	81-110 he smooth	Harvest bark and wildlife regenerate those	Single Tree Selection trees. All conifer	4110 - Sugar Maple	Cmpt. Reviev Proposal ger canopy ineration
Steps ropos tart D 34 Presc Specs	sed Date: 45158 cription s:	paper bir 10/01/201 034-Cut Mark sta gaps ma present. where it	237.5 nd to 80 to y be desir Leave so occurs. Li	4110 - S As o 90 Bas able arou me large eave all o	Sugar Maple sociation al Area. Reta und the chern e wolfy trees, a	High Density Log in some bee y and yellow any healthy t	92 ch with t birch if p beech, a	81-110 the smooth possible to ind a sampl	Harvest bark and wildlife regenerate those	Single Tree Selection trees. All conifer	4110 - Sugar Maple Association should be left. Some lar ance the advanced rege	Cmpt. Reviev Proposal ger canopy ineration
Steps ropos tart D 34 Presc Specs Other Comm	sed Date: 45158 sription s: nents:	paper bin 10/01/201 034-Cut Mark sta gaps ma present. where it Look for	237.5 nd to 80 tr y be desir Leave so occurs. L T&E spec p treatmer	4110 - { As: o 90 Bas able arou me large eave all ies. Marl	Sugar Maple sociation al Area. Reta und the chern e wolfy trees, a conifers. k with stand ir	High Density Log in some bee y and yellow any healthy t n the compar	92 ch with t birch if p beech, a tment to	81-110 the smooth possible to ind a sampl to the north.	Harvest bark and wildlife regenerate those e of mature beec	Single Tree Selection trees. All conifer species and enh ch (3-5 per acre of	4110 - Sugar Maple Association should be left. Some lar ance the advanced rege	Cmpt. Reviev Proposal ger canopy neration f the stand
Steps ropos tart D 34 Presc Specs	sed Date: 45158 cription s: ments: s: sed	paper bin 10/01/201 034-Cut Mark sta gaps ma present. where it Look for Follow-u	237.5 237.5 nd to 80 to y be desir Leave so occurs. L T&E spec p treatmer rch.	4110 - { As: o 90 Bas able arou me large eave all ies. Marl	Sugar Maple sociation al Area. Reta und the chern e wolfy trees, a conifers. k with stand ir	High Density Log in some bee y and yellow any healthy t n the compar	92 ch with t birch if p beech, a tment to	81-110 the smooth possible to ind a sampl to the north.	Harvest bark and wildlife regenerate those e of mature beec	Single Tree Selection trees. All conifer species and enh ch (3-5 per acre of	4110 - Sugar Maple Association should be left. Some lar ance the advanced rege more) representative o	Cmpt. Review Proposal ger canopy neration f the stand
Communication of the second start E Communication of the second st	45158 45158 cription s: ments: sed Sed Date:	paper bin 10/01/201 034-Cut Mark sta gaps ma present. where it Look for Follow-u paper bin	237.5 nd to 80 to y be desir Leave so occurs. Li T&E spec p treatmer rch.	4110 - 3 As: 0 90 Bas able arou me large eave all o ities. Mart nt with a 4110 - 3	Sugar Maple sociation al Area. Reta und the chern e wolfy trees, a conifers. k with stand ir	High Density Log in some bee y and yellow any healthy t n the compar	92 ch with t birch if p beech, a tment to er the wo	81-110 the smooth possible to ind a sampl to the north.	Harvest bark and wildlife regenerate those e of mature beec	Single Tree Selection trees. All conifer species and enh ch (3-5 per acre of	4110 - Sugar Maple Association should be left. Some lar ance the advanced rege more) representative o	Cmpt. Reviev Proposal ger canopy neration f the stand yellow and
Steps ropos tart E 34 Presc Specs Dther Comm Vext Steps ropos tart E 34 Presc	45158 45158 cription s: nents: sed Date: 45158 cription	paper bin 10/01/201 034-Cut Mark sta gaps ma present. where it Look for Follow-u paper bin 10/01/201 034-Cut Mark sta gaps ma present. where it	237.5 nd to 80 to y be desir Leave so occurs. Li T&E spec p treatmer rch. 12 237.5 nd to 80 to y be desir Leave so occurs. Li	4110 - 3 As: 0 90 Bas able arou me large eave all o ities. Mart nt with a 4110 - 3 As: 0 90 Bas able arou me large eave all o	Sugar Maple sociation al Area. Reta und the cherry wolfy trees, a conifers. k with stand in regeneration Sugar Maple sociation al Area. Reta und the cherry wolfy trees, a	High Density Log in some bee y and yellow any healthy b n the compar survey as pe High Density Log in some bee y and yellow any healthy b ad T/E survey	92 ch with t birch if p beech, a tment to er the wo 92 ch with t birch if p beech, a	81-110 the smooth possible to and a sample to the north. ork instruction 81-110 the smooth possible to and a sample	Harvest bark and wildlife regenerate those e of mature beec ons. Acceptable r Harvest bark and wildlife regenerate those e of mature beec	Single Tree Selection trees. All conifer a species and enha- th (3-5 per acre of regeneration is ma Single Tree Selection trees. All conifer a species and enha- th (3-5 per acre of	4110 - Sugar Maple Association should be left. Some lar ance the advanced rege more) representative o aple, basswood, cherry, 4110 - Sugar Maple	Cmpt. Reviev Proposal ger canopy neration f the stand yellow and Cmpt. Reviev Proposal ger canopy ineration f the stand
Steps Steps Coposition Start E Start E Steps Commission Steps Steps Steps Steps Steps Steps Steps Steps Steps Steps Steps Steps Steps Steps Steps Steps Steps Steps Steps Steps Steps Steps Steps Steps Steps Steps Steps Steps Steps Steps Steps Steps Steps Steps Steps Steps Steps Steps Steps Steps Steps Steps Steps Steps Steps Steps Steps Steps Steps Steps Steps Steps Steps Steps Steps Steps Steps Steps Steps Steps Steps Steps Steps Steps Steps Steps Steps Steps Steps Steps Steps Steps Steps Steps Steps Steps Steps Steps Steps Steps Steps Steps Steps Steps Steps Steps Steps Steps Steps Steps Steps Steps Steps Steps Steps Steps Steps Steps Steps Steps Steps Steps Steps Steps Steps Steps Steps Steps Steps Steps Steps Steps Steps Steps Steps Steps Steps Steps Steps Steps Steps Steps Steps Steps Steps Steps Steps Steps Steps Steps Steps Steps Steps Steps Steps Steps Steps Steps Steps Steps Steps Steps Steps Steps Steps Steps Steps Steps Steps Steps Steps Steps Steps Steps Steps Steps Steps Steps Steps Steps Steps Steps Steps Steps Steps Steps Steps Steps Steps Steps Steps Steps Steps Steps Steps Steps Steps Steps Steps Steps Steps Steps Steps Steps Steps Steps Steps Steps Steps Steps Steps Steps Steps Steps Steps Steps Steps Steps Steps Steps Steps Steps Steps Steps Steps Steps Steps Steps Steps Steps Steps Steps Steps Steps Steps Steps Steps Steps Steps Steps Steps Steps Steps Steps Steps Steps Steps Steps Steps Steps Steps Steps Steps Steps Steps Steps Steps Steps Steps Steps Steps Steps Steps Steps Steps Steps Steps Steps Steps Steps Steps Steps Steps Steps Steps Steps Steps Steps Steps Steps Steps Steps Steps Steps Steps Steps Steps Steps Steps Steps Steps Steps Steps Steps Steps Steps Steps Steps Steps Steps Steps Steps Steps St	45158 45158 cription s: ments: sed Date: 45158 cription s: cription s:	paper bin 10/01/201 034-Cut Mark sta gaps ma present. where it Look for Follow-u paper bin 10/01/201 034-Cut Mark sta gaps ma present. where it Consider	237.5 nd to 80 to y be desir Leave so occurs. Li T&E spec p treatmer rch. 12 237.5 nd to 80 to y be desir Leave so occurs. Li	4110 - 3 As: o 90 Bas able arou me large eave all ies. Marl ht with a t with a 4110 - 3 As: o 90 Bas able arou me large eave all o oak or di	Sugar Maple sociation al Area. Reta und the cherry wolfy trees, a conifers. k with stand ir regeneration Sugar Maple sociation al Area. Reta und the cherry wolfy trees, a conifers. Nee	High Density Log in some bee y and yellow any healthy b n the compar survey as pe High Density Log in some bee y and yellow any healthy b ad T/E survey	92 ch with t birch if p beech, a tment to er the wo 92 ch with t birch if p beech, a	81-110 the smooth possible to and a sample to the north. ork instruction 81-110 the smooth possible to and a sample	Harvest bark and wildlife regenerate those e of mature beec ons. Acceptable r Harvest bark and wildlife regenerate those e of mature beec	Single Tree Selection trees. All conifer a species and enha- th (3-5 per acre of regeneration is ma Single Tree Selection trees. All conifer a species and enha- th (3-5 per acre of	4110 - Sugar Maple Association should be left. Some lar ance the advanced rege more) representative o aple, basswood, cherry, 4110 - Sugar Maple Association should be left. Some lar ance the advanced rege	Cmpt. Reviev Proposal ger canopy neration f the stand yellow and Cmpt. Reviev Proposal ger canopy ineration f the stand
Steps ropos tart E 34 Presc Steps Comm Vext Steps tart E Steps 34 Presc Steps 34 Presc Steps 20 20 20 20 20 20 20 20 20 20	sed Date: 45158 cription s: ments: sed Date: 45158 cription s: cription s:	paper bin 10/01/201 034-Cut Mark sta gaps ma present. where it Look for Follow-u paper bin 10/01/201 034-Cut Mark sta gaps ma present. where it Consider Look for	237.5 nd to 80 tr y be desir Leave so occurs. Li T&E spec p treatmer rch. 237.5 nd to 80 tr y be desir Leave so occurs. Li 237.5 nd to 80 tr y be desir Leave so occurs. Li r planting o T&E spec p treatmer	4110 - 3 As: o 90 Bas able arou me large eave all o ies. Mart ht with a 4110 - 3 As: o 90 Bas able arou me large eave all o oak or di ies.	Sugar Maple sociation al Area. Reta und the cherry wolfy trees, a conifers. k with stand in regeneration Sugar Maple sociation al Area. Reta und the cherry wolfy trees, a conifers. Nee sease resista	High Density Log in some bee y and yellow any healthy b n the compar survey as pe High Density Log in some bee y and yellow any healthy b ed T/E survey nt beech.	92 ch with t birch if j beech, a trment to er the wo or the wo g2 ch with t birch if j beech, a <i>i</i> in boul	81-110 the smooth possible to nd a sampl to the north. ork instruction 81-110 the smooth nd a sampl der areas o	Harvest bark and wildlife regenerate those e of mature beec ons. Acceptable r Harvest bark and wildlife regenerate those e of mature beec n west side of thi	Single Tree Selection trees. All conifer a species and enha- th (3-5 per acre of regeneration is ma Single Tree Selection trees. All conifer a species and enha- th (3-5 per acre of is stand, and buffe	4110 - Sugar Maple Association should be left. Some lar ance the advanced rege more) representative o aple, basswood, cherry, 4110 - Sugar Maple Association should be left. Some lar ance the advanced rege	Cmpt. Review Proposal ger canopy ineration f the stand yellow and Cmpt. Review Proposal ger canopy ineration f the stand 0' or more.

Table 3 -- Treatments Prescribed with No Limiting Factor

Compartment: 158 Year of Entry 2014

DNR DNR	
Approval	

a n d	Treatment Name	Acres	CoverType	Size Density	Stand Age	BA Range	Treatment Type	Treatment Method	Cover Type Objective	Approval Status
51	45158051-Cut	5.2	42110 - Planted Red Pine	High Density Log	82	111-140	Harvest	Clearcut with Reserves	42110 - Planted Red Pine	Cmpt. Review Proposal

Prescription Clearcut stand with retention of live trees on the edges of the treatment. Standing trees within the stand after harvest create a hazard for aerial spraying of the stand for release and pest management so all retention must be along the edges.

<u>Other</u>

S t

Comments:

 Next
 After harvest treatment is completed, the stand may be prescribed burned if necessary for site prep depending on amount of slash left on site.

 Steps:
 Trenching and hand planting of red pine seedling to acceptable regeneration levels will need to be completed within 2 years of the Timber Cutting Report date. After establishment of red pine regeneration, regeneration surveys need to be scheduled for 1 year and 3 years for monitoring of regeneration. Release as necessary determined by TMS.

Proposed

Start Date: 10/01/2013

61	45158061	Cut	29.8	42110 - Planted Red Pine	High Density Log	82	81-110	Harvest	Clearcut with Reserves	42110 - Planted Red Pine	Cmpt. Review Proposal
<u>Pres</u> Spe	<u>cs:</u> spr	aying	of the stan		st managemer	nt so a	Il retention	0		r harvest create a haza in this treatment shoul	
<u>Othe</u> Com	er_ hments:										
<u>Next</u> Step	<u>s:</u> Tre Re	nching port da	g and hand ate. After e	planting of red pine	seedling to ac pine regeneration	cepta ion, re	ble regener	ation levels will r	need to be complete	ing on amount of slash d within 2 years of the year and 3 years for m	Timber Cutting
Prope Start		1/201	3								
65	45158065	Cut	28.0	4319 - Mixed Upland Forest	High Density Pole	75	111-140	Harvest	Single Tree Selection	4119 - Mixed Northern Hardwoods	Cmpt. Review Proposal
<u>Pres</u> Spe				n to 80-90 BA remo few scattered jack p		ne bef	ore it dies.	Leave a compo	nent of Red pine in t	he canopy.	

Other This stand was previously set up and marked in yellow paint, mark stand in a different color.

Comments:

 Next
 Follow-up treatment with a regeneration survey as per the work instructions. Acceptable regeneration is maple, cherry, beech, yellow and paper

 Steps:
 birch, ironwood, balsam fir, white spruce red pine and white pine.

Proposed

Start Date: 10/01/2013

66 4515	8066-Cut	9.3	42140 - Planted Mixed Pine	High Density Log	75	171-200	Harvest	Clearcut	42110 - Planted Red Pine	Cmpt. Review Proposal
Prescription Specs:			no retention of live t nd for release and pe			ess trees. Sta	nding trees wit	hin the stand after ha	arvest create a hazar	d for aerial
<u>Other</u> Comments		is starting	g to die in the stand l	be sure to notic	e this	when cruisir	g.			
<u>Next</u> <u>Steps:</u>	Trenching Report da	and hand	d planting of red pine	e seedling to ac pine regenerati	cepta ion, re	ble regenera	ion levels will r	need to be completed	ng on amount of slas d within 2 years of the vear and 3 years for n	Timber Cutting
Proposed Start Date:	10/01/2013	3								

Table 3 -- Treatments Prescribed with No Limiting Factor

Compartment: 158 Year of Entry 2014



S t		02			Tabi		No Limi	Jeu	Year of Entry 2014	DNR DNR	
a n d		itment ame	Acres	CoverType	Size Density	Stand Age	BA Range	Treatment Type	Treatment Method	Cover Type Objective	Approval Status
67	45158	067-Cut	11.2	42110 - Planted Red Pine	High Density Log	82 I	111-140	Harvest	Shelter Wood with Reserves	42110 - Planted Red Pine	Cmpt. Review Proposal
Presc Specs		Shelterw pine.	rood red pir	ne leaving 30-50 sq/f	t of basal are	a. Reta	iin scattere	d hardwoods in tl	he canopy. Chip to	ps to allow for hand p	lanting of red
<u>Other</u> Comn	nents:	DAR pla	ntation.								
<u>Next</u> <u>Steps</u>	<u>:</u>	After est	ablishment		tion, regener					s of the Timber Cuttin ears for monitoring of	
Propos Start D		10/01/201	13								
69	45158	069-Cut	22.7	42110 - Planted Red Pine	Medium Density Log	82 I	51-80	Harvest	Clearcut with Reserves	42110 - Planted Red Pine	Cmpt. Review Proposal
Presc Specs		spraying	of the star		st manageme	ent so a	Il retention	must be along th		er harvest create a haz n in this treatment sho	
<u>Other</u> Comn	nents:		nd contains d is getting		ourn experime	ent site.	Very Very	/ little red pine re	generation occured	so the study is being	abandoned and
<u>Next</u> <u>Steps</u>	<u>:</u>	Trenchin Report d	ng and hand late. After e	d planting of red pine	seedling to a bine regenera	acceptal ation, re	ble regener	ation levels will n	need to be complete	ling on amount of slas ad within 2 years of the year and 3 years for r	e Timber Cutting
Propos Start D		10/01/20 ²	13								
77	45158	077-Cut	1.1	42110 - Planted Red Pine	High Density Log	75 I	81-110	Harvest	Clearcut with Reserves	42110 - Planted Red Pine	Cmpt. Review Proposal
Presc Specs		spraying	of the star		st manageme	ent so a				er harvest create a haz leaving this portion of	
<u>Other</u> Comn	nents:			on of a stand that co cut until mega mule						iinning but was switch ged.	ed to a
<u>Next</u> <u>Steps</u>	<u>:</u>	Trenchin Report d	ng and hand late. After e	d planting of red pine	seedling to a bine regenera	acceptal ation, re	ble regener	ation levels will n	need to be complete	ing on amount of slas ed within 2 years of the year and 3 years for r	e Timber Cutting
Propos Start D		10/01/20 ²	15								
4	_	5158004- Cut	14.3	3303 - Mixed Low Density Trees				Harvest	Clearcut	3105 - Mixed Upland Herbaceous	Cmpt. Review Proposal
Presc Specs		The ope	ning had fil	led in trees. A comm	ercial harves	t was pr	escribed to	o clear the area. (Cut all trees 2" or m	ore and chip all the tro	ees.
<u>Other</u> Comn	_ nents:										
<u>Next</u> Steps	<u>:</u>	Check st	tand after h	arvest to see if follow	v-up treatmer	nt is neo	cessary to r	maintain the oper	ning.		
Propos Start D		10/01/20 <i>1</i>	13								

Table 3 -- Treatments Prescribed

Compartment: 158



S t	t						ting Factor	, u	Year of Entry 2014	DNR DNR
	eatment Name	Acres	CoverType	Size Density	Stand Age	BA Range	Treatment Type	Treatment Method	Cover Type Objective	Approval Status
_	15158023- Prep	19.1	310 - Herbaceous Openland				Site Prep	Trenching	42110 - Planted Red Pine	Cmpt. Review Proposal
Prescription Specs:	n_ Trench t	his site for	prep for planting of rec	d pine.						
<u>Other</u> Comments			ntly an open field growi	ng a mix of	f grass a	nd weeds.	The thought is to	plant this field to	offset the lose of planta	ation acres in
<u>Next</u> <u>Steps:</u>	regener		lant red pine seedling t neration surveys need S.							
Proposed Start Date:	Unspecif	ied								
_	15158063- Prep	21.2	310 - Herbaceous Openland				Site Prep	Trenching	42110 - Planted Red Pine	Cmpt. Review Proposal
Prescription Specs:	n_ Trench	he stand f	or planting of red pine.							
<u>Other</u> Comments	FTP-44- <u>:</u>	546								
<u>Next</u> <u>Steps:</u>	•	0	ed pine seedling to acce ys need to be schedule							•
Proposed Start Date:	Unspecif	ied								
_	15158071- Burn	52.0	3105 - Mixed Upland Herbaceous				Prescribed Burn	Unspecified	42110 - Planted Red Pine	Cmpt. Review Proposal
		sh so site	can be trenched. ASAF	þ						
<u>Other</u> Comments	FTP C-4	4-545								
<u>Next</u> <u>Steps:</u>	regener		d planting of red pine s neration surveys need S.							
Proposed Start Date:	Unspecif	ied								
_	15158053- IonFor	31.4	3302 - Low Density Conifer Trees				Non-Forest Management	Brush Cutting	3105 - Mixed Upland Herbaceous	Cmpt. Review Proposal
Prescription	<u>n_</u> Chip jac	k pine that	is encroaching on the	weather sta	ation. No	o retention	of trees or woody l	biomass in this st	and.	
<u>Other</u> Comments		possible to	get cut with adjacent s	stands.						
<u>Next</u> <u>Steps:</u>	Burn if r	eeded.								
Proposed Start Date:	Unspecif	ied								

S t	Sault Ste. Marie Mgt. Unit S t						ents Prescrik ing Factor	bed	Compartment: 158 Year of Entry 2014	TOP NATURAL PRODUCES
a n d	Treatment Name	Acres	CoverType	Size Density	Stand Age	BA Range	Treatment Type	Treatment Method	Cover Type Objective	Approval Status
8	45158008- Other	19.4	42110 - Planted Red Pine	High Density Sapling	12		Other	Unspecified	42110 - Planted Red Pine	Cmpt. Review Proposal
Presc Specs		for RHPS	or other pests							
<u>Other</u> Comm										
<u>Next</u> Steps:			and if monitoring shov Forest Health Speciali		nent is re	ecommend	ed, then spray w	hen/if necessary w	rith appropriate insection	ide
Propos Start D		fied								
16	45158016- Other	25.1	42110 - Planted Red Pine	High Density Sapling	13		Other	Unspecified	42110 - Planted Red Pine	Cmpt. Review Proposal
Presci Specs	•	for RHPS	or other pests							
<u>Other</u> Comr										
<u>Next</u> Steps:	Monitor		and if monitoring shov Forest Health Speciali		nent is re	ecommend	ed, then spray w	hen/if necessary w	ith appropriate insection	ide
Propos Start D	sed	-	orest rieattr opecial	30 1100.						
19	45158019- Other	13.5	42110 - Planted Red Pine	High Density Sapling	12		Other	Unspecified	42110 - Planted Red Pine	Cmpt. Review Proposal
Presc Specs		for RHPS	or other pests							
<u>Other</u> Comr	-									
Next Steps:	Monitor		and if monitoring shov Forest Health Speciali		nent is re	ecommend	ed, then spray w	hen/if necessary w	vith appropriate insection	ide
Propos Start D	sed									
33	45158033- Other	11.3	42110 - Planted Red Pine	High Density Sapling	13		Other	Unspecified	42110 - Planted Red Pine	Cmpt. Review Proposal
Presc Specs	•	for RHPS	or other pests	e apinig						
<u>Other</u> Comm										
<u>Next</u> Steps:			and if monitoring shov Forest Health Speciali		nent is re	ecommend	ed, then spray w	hen/if necessary w	rith appropriate insection	ide

Table 3 -- Treatments Prescribed

Compartment: 158



S t				Tab		No Limit	leu	Year of Entry 2014	DNR DNR	
a n d	Treatment Name	Acres	CoverType	Size Density	Stand Age	BA Range	Treatment Type	Treatment Method	Cover Type Objective	Approval Status
35	45158035- Other	7.8	42110 - Planted Red Pine	Medium Density Log	82 9	1-50	Other	Unspecified	42110 - Planted Red Pine	Cmpt. Review Proposal
Prescrip Specs:	<u>tion</u> Monitor	planted un	derstory for RHPS or	other pests.	•					
<u>Other</u> Comme	<u>nts:</u>									
<u>lext</u> Steps:			and if monitoring show Forest Health Speciali		nent is re	ecommend	ed, then spray wł	nen/if necessary v	vith appropriate insection	ide
roposed tart Dat		ied								
46	45158046- Other	30.8	42110 - Planted Red Pine	Medium Density Sapling	14		Other	Unspecified	42110 - Planted Red Pine	Cmpt. Review Proposal
Prescrip Specs:	<u>tion</u> Monitor	for RHPS	or other pests							
<u>)ther</u> Comme	nts:									
lext teps:			and if monitoring show Forest Health Speciali		nent is re	ecommend	ed, then spray wł	nen/if necessary v	vith appropriate insection	ide
oposeo		ied								
52	45158052- Other	7.1	42110 - Planted Red Pine	High Density Sapling	14		Other	Unspecified	42110 - Planted Red Pine	Cmpt. Review Proposal
<u>rescrip</u> pecs:	<u>tion</u> Monitor	for RHPS	or other pests.							
<u>)ther</u> Comme	nts:									
<u>lext</u> Steps:			and if monitoring show Forest Health Speciali		nent is re	ecommend	ed, then spray wł	hen/if necessary v	vith appropriate insection	side
roposec tart Dat		ied								
59	45158059- Other	41.6	42110 - Planted Red Pine	High Density Sapling	13		Other	Unspecified	42110 - Planted Red Pine	Cmpt. Review Proposal
Prescrip Specs:	<u>tion</u> Monitor	for RHPS	or other pests							
<u>)ther</u> Comme	<u>nts:</u>									
<u>lext</u> Steps:			and if monitoring show Forest Health Speciali		nent is re	ecommende	ed, then spray wł	hen/if necessary v	vith appropriate insection	ide
roposed art Dat		ied								
	otal Treatme age Propose		5.0							

S t		Sault Ste. Mari	ie Mgt. Unit	Mgt. Unit Table 4 Treatments Prescribed with a Limiting Factor Compartment: 158 Year of Entry 201								
a n d	Treatment Name	Acres	CoverType	Size Density	Stand Age	BA Range	Treatment Type	Treatment Method	Cover Type Objective	Approval Status		
			#Error									
Presc Spece	ription <u>s:</u>											
<u>Other</u> Comr												
<u>Next</u> Steps	<u>:</u>											
Propos Start D												
	ng Factor and ment Reason	<u>l No</u>										
Ac	Total Treatn creage Propo											

Out of YOE -- Treatments Prescribed with No Limiting Factor

Year of Entry: 2014

Approval

	tment ame	Acres	CoverType	Size Density	Stand Age	BA Range	Treatment Type	Treatment Method	Cover Type Objective	Approval Status
	_OutOfY -Cut	19.8					Harvest	Crown Thinning	42110 - Planted Red Pine	Cmpt. Review Proposal
Prescription Specs:	Thin to a	round 120 l	Basal Area. Leave sj	pecies divers	ity withir	n the stand	were present.			
<u>Other</u> Comments:	This was	a buffer lei	ft along the creek fro	m a sale cal	ed Gold	en Eagle.				
<u>Next</u> <u>Steps:</u>										
Proposed Start Date:	10/01/20	13								
45152	062-Cut	5.5	4115 - Y.Birch, Hemlock NH	High Density Log	76 9		Harvest	Clearcut with Reserves	4115 - Y.Birch, Hemlock NH	Cmpt. Review Proposal
Prescription Specs:			leaving all white pine maple in order to re					one healthy, mature	red maple, black che	erry, spruce, fir,
<u>Other</u> Comments:	cut with a	adjacent co	mpartment.							
<u>Next</u> <u>Steps:</u>			ion in 4-5 years. Acc beech, and balsam f		eneration	will include	e red maple, yell	ow birch, hemlock, v	white pine, black che	rry, sugar
Proposed Start Date:	10/01/20	11								
	_OutOfY -Cut	0.7					Harvest	Low Thinning	42110 - Planted Red Pine	Cmpt. Review Proposal
Prescription Specs:	Thin to a	round 120 l	Basal Area. Leave si	pecies divers	ity withir	n the stand	where present.			
<u>Other</u> <u>Comments:</u>	cut with	stand 1 in c	omp 158.							
<u>Next</u> <u>Steps:</u>										
Proposed Start Date:	10/01/20	13								
	_OutOfY -Cut	27.3					Harvest	Single Tree Selection	4111 - S.Maple, Hard Mast Association	Cmpt. Review Proposal
Prescription Specs:	Cut all of	f the beech	in the stand. Mark 2-	-3 beech to I	eave wh	en cruising	l.			
<u>Other</u> Comments:	Beech ba	ark disease	is affecting the beec	ch within this	stand.					
<u>Next</u> <u>Steps:</u>			with a regeneration od, balsam fir, white s				ons. Acceptable	regeneration is aspe	en, maple, cherry, be	ech, yellow and
Proposed Start Date:	10/01/20	13								
	_OutOfY -Cut	449.6					Harvest	Single Tree Selection	4111 - S.Maple, Hard Mast Association	Cmpt. Review Proposal
Prescription Specs:	Cut all b	eech in the	stand. While cruising	g mark 2-3 b	eech pei	r acre to lea	ave.			
<u>Other</u> Comments:	Beech ba	ark disease	is present in the sta	nd.						
<u>Next</u> <u>Steps:</u>			with a regeneration od, balsam fir, white s				ons. Acceptable	regeneration is aspe	en, maple, cherry, be	ech, yellow and
Proposed Start Date:	10/01/20	12								

	DNR DNR	Year of Entry: 2014	eatments miting Factor				
Treatment Acres CoverType Size Stand BA Treatment Treatment Cover Type Appro	pproval Status			 	 CoverType	Acres	

Total Treatment Acreage Proposed: 502.9

S	Sault Ste. Marie	e Mgt. Unit		5 – Fe	prested Sta	nds Compartment: 158 Year of Entry: 2014
t a n d	Level 4 Cover Type	Size Density	Acres	Stand Age	BA Range	General Comments:
1	42110 - Planted Red Pine	High Density Log	9.2	63	111-140	Log sized red pine stand thats BA is ready to be cut but has smaller diameters. Medium to heavy underbrush. Decent quality and looks healthy.
2	4134 - Aspen, Spruce/Fir	High Density Sapling	24.4	17		A young aspen stand with a mix of spruce, fir and paper birch. Stand has scattered red pine and jack pine. Great regeneration in a 17 year old clearcut.
3	42110 - Planted Red Pine	High Density Log	52.2	63	171-200	Log sized red pine stand. The north half has been thinned once before the south half has only been third row thinned with the jack pine also taken out. Scattered black cherry in the canopy. Thornapple present around the edge of the stand. Med. density of whips.
5	4116 - Mixed N. Hardwood - Aspen	High Density Pole	30.6	22	81-110	Very poor quality sugar maple stand with pockets of aspen and a mix of other species. Need to determine managment goals for the site to determine how to treat the stand.
6	4191 - Mixed Upland Deciduous with Conifer	High Density Pole	63.1	30		Highly variable stand with some areas heavy to white pine other aspen or maple. Scattered areas of grassy opening in the stand. Serviceberry and thornapple present in stand.
8	42110 - Planted Red Pine	High Density Sapling	19.4	12		Young red pine plantation with lots of regeneration that looks healthy. Hardwood whips scattered throughout stand and jack pine saplings along the edges.
10	42110 - Planted Red Pine	High Density Log	23.6	72	171-200	Nice red pine stand with trees that have clean boles and large diameters. Scattered black cherry and low-med. density whips.
12	4110 - Sugar Maple Association	High Density Log	31.2	79	81-110	Hardwood stand that was thinned in 2006. Stand has a nice component of paper birch. Not the greatest qualtiy maple in this stand. There are a few scattered white pine. Lots of regeneration.
14	4112 - Maple, Beech, Cherry Association	High Density Sapling	1.9	13		A sapling sized mixed deciduous stand. A pocket of good hardwood regen in the middle of red pine plantations.
16	42110 - Planted Red Pine	High Density Sapling	25.1	13		Young red pine plantation with excellant regeneration. Stand has some scattered jack pine. Grasses growing under the red pine.
17	42140 - Planted Mixed Pine	High Density Log	49.7	72	171-200	A mix of log sized red pine and jack pine. Jack pine is quite large in the stand and needs to be taken out of the stand before it dies. There are some small areas of relatively low basal area. Lots of hardwood whips.
18	42110 - Planted Red Pine	High Density Log	59.7	73	111-140	Red pine plantation that looks to have been thinned in the recent past. A fair amount of slash is present in the stand. Nice trees mostly log sized with a few scattered poles. Lots of boulders.
19	42110 - Planted Red Pine	High Density Sapling	13.5	12		Young red pine stand with some scattered jack pine. Very thick regeneration.

S t	Sault Ste. Marie	e Mgt. Unit		5 – Fo	prested Sta	inds Compartment: 158 Year of Entry: 2014
a n d	Level 4 Cover Type	Size Density	Acres	Stand Age	BA Range	General Comments:
20	42220 - Natural Jack Pine	High Density Pole	31.6	62		Pole sized jack pine stand with a large component of red pine and a mix of other species. A few patches of aspen mixed into the stand.
21	4134 - Aspen, Spruce/Fir	High Density Pole	7.5	28		Mixed aspen stand that has a lot of conifer scattered throughout the stand. The stand also has a few scattered yellow birch and super canopy white pine
22	4311 - Pine, Aspen Mix	Medium Density	51.5	12		This is a failed red pine plantation that was planted in 2000. The stand was not trenched because it is too rocky. It was planted twice and failed. We are removing this stand from plantation status and letting it revert back to a more natural state. Portions of the stand may come back to red pine where the pine is thicker.
24	4132 - Aspen, Jack Pine	High Density Pole	8.6	22		This is an aspen stand that has scattered jack pine. There are illegal 4-wheeler trail and brush piles in the stand.
25	42260 - Natural Pine, Mixed Deciduous	High Density Pole	9.1	63		A mix of jack pine and red pine with deciduos trees. Some pockets of aspen growing in the stnad. Most open areas have black cherry growing in and around them. Conifer understory.
27	4139 - Aspen, Mixed Deciduous	High Density Sapling	19.5	22		Sapling aspen stand with scattered white pine and black cherry. Good regeneration after harvest.
29	4130 - Aspen	High Density Sapling	14.9	27		Sapling sized aspen stand around the edge of an opening. Good regeneration. Scattered conifers.
32	4110 - Sugar Maple Association	High Density Sapling	20.6	26		Young maple stand with lots of black cherry regeneration and scattered conifers.
33	42110 - Planted Red Pine	High Density Sapling	11.3	13		Nice sapling red pine stand with scattered jack pine and black cherry. Raspberry and grasses growing under the pine.
34	4110 - Sugar Maple Association	High Density Log	804.6	92	81-110	This is a large hardwood stand that runs across the center of the compartment. About half of the stand was harvested last year of entry as part of Double Fork Hardwoods. What was not harvested is ready to be thinned. Has a low-medium density understory. BA of 120,60,150,110,100,120.120.80,60,160,90,100,130,110,170.
35	42110 - Planted Red Pine	Medium Density Log	7.8	82	1-50	This stand has 40-50 BA of log sized red pine in the canopy and was under planted with red pine in 2000. The red pine in the sub canopy looks healthy with good stocking levels. Continue to monitor the health of the young red pine.
39	4191 - Mixed Upland Deciduous with Conifer	Medium Density Pole	2.0	25	1-50	A matrix of maple and white pine with grassy openings. Some conifers along the road are yellowing.
40	4130 - Aspen	High Density Sapling	13.2	15		This stand is a combination of two aspen clear cuts that are less then ten years apart. Both portions of the stand have excellant regeneration and are doing well. Scattered conifers present in stand.

S

5 – Forested Stands

Compartment: 158 Year of Entry: 2014



					Year of Entry: 2014
Level 4 Cover Type	Size Density	Acres	Stand Age	BA Range	General Comments:
4110 - Sugar Maple Association	High Density Sapling	12.7	18		Young hardwoods stand that is mix of sugar maple and black cherry.
4110 - Sugar Maple Association	High Density Pole	4.0	73	81-110	Pole size maple standthat has some scattered super canopy white pine and large yellow birch. There is a pocket of large aspen. Thick brush in the sub canopy.
4130 - Aspen	Medium Density Pole	4.7	28		This is a pole size stand that is mostly aspen. The west end of the stand is dominated by white pine and black cherry. There is a wetland that runs into the stand on the east end. Aspen is growing all along the edges of the wetland.
42110 - Planted Red Pine	Medium Density	30.8	14		Young red pine plantation. In the middle of the stand the plantation has failed and aspen, black cherry and jack pine are growing in along with scattered red pine that survived.
42220 - Natural Jack Pine	Medium Density Pole	2.2	31		Mixed pine stand that is mostly jack pine with red pine mixed in. Stand contains patches of young aspen. Stand continues onto private to the North.
4139 - Aspen, Mixed Deciduous	High Density Pole	26.9	25		Aspen stand with scattered conifers. Some scattered red and white pine in the stand. As you go further north inthe stand conifers make up a larger component.
42110 - Planted Red Pine	High Density Log	5.2	82	111-140	Log size red pine stand with scattered paper birch. Decent quality pine.
42110 - Planted Red Pine	High Density Sapling	7.1	14		Young red pine plantation with good regeneration. Stand has some scattered jack pine growing.
4191 - Mixed Upland Deciduous with Conifer	High Density Pole	14.0	29		Young Mackinac Mix stand. Along the road it is heavy to aspen as you get further south there is a larger component of spruce and fir. Scattered black cherry.
4110 - Sugar Maple Association	High Density Pole	1.6	55	81-110	Narrow sliver of a pole sized maple stand that continues onto private to the North. Some scattered black cherry.
6120 - Lowland Cedar	High Density Pole	4.3	123		Wet cedar stand that has balsam fir around on the north edge.
42110 - Planted Red Pine	High Density Sapling	41.6	13		Young red pine stand with scattered jack pine, maples and black cherry. Good regeneration taht looks healthy.
4191 - Mixed Upland Deciduous with Conifer	High Density Pole	8.0	27		A patch of aspen growing in a opening. Stand has a good mix of species in with the aspen including larger white pine and black cherry along with some scattered serviceberry.
42110 - Planted Red Pine	High Density Log	73.5	82	81-110	Nice red pine stand that is ready to be clear cut. Scattered black cherry and paper birch in the canopy.
	Cover Type 4110 - Sugar Maple Association 4110 - Sugar Maple Association 4130 - Aspen 42110 - Planted Red Pine 42220 - Natural Jack Pine 42220 - Natural Jack Pine 4139 - Aspen, Mixed Deciduous 42110 - Planted Red Pine 42110 - Planted Red Pine 42110 - Planted Red Pine 42110 - Sugar Maple Association 6120 - Lowland Cedar 42110 - Planted Red Pine 4110 - Sugar Maple Association 6120 - Lowland Cedar 42110 - Planted Red Pine	Cover TypeDensity4110 - Sugar Maple AssociationHigh Density Sapling4110 - Sugar Maple AssociationHigh Density Pole4130 - AspenMedium Density Pole42110 - Planted Red PineMedium Density Pole42220 - Natural Jack PineMedium Density Pole4139 - Aspen, Mixed DeciduousHigh Density Pole42110 - Planted Red PineHigh Density Pole42110 - Planted Red PineHigh Density Pole42110 - Planted Red PineHigh Density Pole42110 - Planted Red PineHigh Density Pole4110 - Sugar Maple AssociationHigh Density Pole4110 - Sugar Maple AssociationHigh Density Pole4110 - Sugar Maple AssociationHigh Density Pole4110 - Planted Red PoleHigh Density Pole4110 - Sugar Maple AssociationHigh Density Pole4110 - Densitd Cedar PoleHigh Density Pole4110 - Planted Red PineHigh Density Pole	Cover TypeDensityAcres4110 - Sugar Maple AssociationHigh Density Sapling12.74110 - Sugar Maple AssociationHigh Density Pole4.04130 - AspenMedium Density Pole4.742110 - Planted Red PineMedium Density Pole30.842220 - Natural Jack PineMedium Density Pole2.24139 - Aspen, Mixed DeciduousHigh Density Pole26.942110 - Planted Red PineHigh Density Pole5.242110 - Planted Red PineHigh Density Pole7.142110 - Planted Red PineHigh Density Pole14.042110 - Planted Red PineHigh Density Pole14.04110 - Sugar Maple AssociationHigh Density Pole1.66120 - Lowland Cedar PineHigh Density Pole4.342110 - Planted Red PineHigh Density Pole4.34110 - Sugar Maple PineHigh Density Pole4.342110 - Planted Red PineHigh Density Pole4.342110 - Planted Red PineHigh Density Pole8.042110 - Planted Red PineHigh Density Pole8.042110 - Planted Red PineHigh Density Pole8.0	Cover TypeDensityAcresAge4110 - Sugar Maple AssociationHigh Density12.7184110 - Sugar Maple AssociationHigh Density4.0734130 - AspenMedium Density Pole4.72842110 - Planted Red PineMedium Density Pole30.81442220 - Natural Jack PineMedium Density Pole2.2314139 - Aspen, Mixed PineHigh Density Pole26.92542110 - Planted Red PineHigh Density Pole5.28242110 - Planted Red PineHigh Density Pole7.1144139 - Aspen, Mixed PineHigh Density Pole7.1144110 - Planted Red PineHigh Density Pole7.1144110 - Planted Red PineHigh Density Pole1.6556120 - Lowland Cedar PineHigh Density Pole4.31234110 - Sugar Maple PoleHigh Density Pole4.312342110 - Planted Red PineHigh Density Pole1.6556120 - Lowland Cedar PineHigh Density Pole4.31234191 - Mixed Upland PineHigh Density Pole4.31234191 - Mixed Upland PineHigh Density Pole8.02742110 - Planted Red PineHigh Density Pole73.582	Cover TypeDensityAcresAcresAgeRange4110 - Sugar Maple AssociationHigh Density Saping12.7184110 - Sugar Maple AssociationHigh Density Pole4.07381-1104130 - AspenMedium Density Pole4.7282842110 - Planted Red PineMedium Density Pole30.81442220 - Natural Jack PoleMedium Density Pole2.2314139 - Aspen, Mixed PineHigh Density Pole26.925111-14042110 - Planted Red PineHigh Density Pole5.282111-14042110 - Planted Red PineHigh Density Pole7.1144111-1404110 - Sugar Maple PineHigh Density Pole14.0294110-1404110 - Planted Red PineHigh Density Pole1.65581-1104110 - Sugar Maple PoleHigh Density Pole1.6134110-1404110 - Sugar Maple PineHigh Density Pole1.6134110-1404110 - Sugar Maple PineHigh Density Pole1.6134110-1404110 - Planted Red PineHigh Density Pole8.0274110-1404110 - Planted Red PineHigh Density Pole7.58281.110

S t	Sault Ste. Marie	e Mgt. Unit		5 – Fo	prested Sta	nds Compartment: 158 Year of Entry: 2014
a n d	Level 4 Cover Type	Size Density	Acres	Stand Age	BA Range	General Comments:
62	42290 - Natural Mixed Pine	Low Density Pole	2.1	24		Mixed stand of red pine and jack pine that continues onto the private to the North. Stand containes pcokets of grassy opening.
65	4319 - Mixed Upland Forest	High Density Pole	28.0	75	111-140	This stand is part of a failed planataion. Poor quality hardwood stand that was marked to be cut withthe adjacent pine. The stand contains some scattered log size red pine and pole size jack pine.
66	42140 - Planted Mixed Pine	High Density Log	9.3	75	171-200	Mix of red pine and jack pine that was soold once before but never cut. Jack pine is starting to die and needs to be harvested soon. Med. density understory.
67	42110 - Planted Red Pine	High Density Log	11.2	82	111-140	Nice stand of large log size red pine. This stand was not cut last time due to the politics involved with it being planted by the Daughters of the Revolution. The stand has medium density brush growing in it.
69	42110 - Planted Red Pine	Medium Density Log	22.7	82	51-80	This is a large log red pine stand. Part of a study area to regenerate red pine naturally. Stand was burnt twice and parts were scarifyied. There is very very little red pine actually regenerating in the stand. Some areas of the stand have a lot of brush growing in. Getting a mix of hardwood joining the canopy layer.
70	4139 - Aspen, Mixed Deciduous	High Density Sapling	34.8	20		Aspen stand that has regenerated nicely. Stand has scattered yellow birch, red pine and white pine. Lots of cherry regeneration mixed in.
73	4319 - Mixed Upland Forest	High Density Pole	28.2	24		Mackinac Mix stand taht is mostly pole size but contains some pockets of saplings. Scattered white pine and cedar. This stand is a transitional stand from upland to lowland cedar and contains some low wet spots.
76	4191 - Mixed Upland Deciduous with Conifer	High Density Sapling	21.2	22		Young aspen stand that borders the wetland. Stand contains scattered cedar and a decent amount of conifer.
77	42110 - Planted Red Pine	High Density Log	1.1	75	81-110	Log size red pine stand that is part of a larger stand in the adjacent compartment. This stand is going to be clearcut with the adjacent stand after mega mule is greened up. Good quality stand with lots of conifer brush.
78	6120 - Lowland Cedar	High Density Pole	50.1	134		This is a pole size cedar stand that is pretty wet. Fair of amount of deer activity in this stand.

Compartment: 158 Year of Entry: 2014



Stand	Cover Type	Acres	Managed Site	Management Priority (Objective)	General Comments:
4	3303 - Mixed Low Density Trees	14.3	Yes	Medium (NonForested)	This stand is an opening that is filling in with a mixture of hardwood and conifer trees. Consider treating the stand to maintain the opening.
7	330 - Low-Density Trees	2.2	N\A	Unspecified	
9	6225 - Bog	1.9	N\A	Unspecified	
11	330 - Low-Density Trees	2.7	N\A	Unspecified	
13	330 - Low-Density Trees	1.9	N\A	Unspecified	
15	330 - Low-Density Trees	4.2	N\A	Unspecified	
23	310 - Herbaceous Openland	19.1	N\A	Unspecified	
26	330 - Low-Density Trees	3.5	N\A	Unspecified	
28	310 - Herbaceous Openland	1.3	N\A	Unspecified	
30	310 - Herbaceous Openland	1.6	N\A	Unspecified	
31	330 - Low-Density Trees	9.7	N\A	Unspecified	
36	123 - Other High Intensity Urban	9.6	N\A	Unspecified	
37	320 - Upland Shrub	26.0	N\A	Unspecified	
38	122 - Road/Parking Lot	8.0	N\A	Unspecified	
41	310 - Herbaceous Openland	2.6	N\A	Unspecified	
44	310 - Herbaceous Openland	7.8	N\A	Unspecified	
47	623 - Emergent Wetland	4.1	N\A	Unspecified	
49	330 - Low-Density Trees	2.7	N\A	Unspecified	

6 – Nonforested Stands

Compartment: 158 Year of Entry: 2014



Stand	Cover Type	Acres	Managed Site	Management Priority (Objective)	General Comments:
53	3302 - Low Density Conifer Trees	31.4	Yes	High (NonForested)	
55	330 - Low-Density Trees	28.6	N\A	Unspecified	
58	623 - Emergent Wetland	1.6	N\A	Unspecified	
63	310 - Herbaceous Openland	21.2	Planted	Red Pine	This stand is supposed to be trenched and planted in the near future. FTP # C44-546
64	623 - Emergent Wetland	4.2	N\A	Unspecified	
68	310 - Herbaceous Openland	3.3	N\A	Unspecified	
71	3105 - Mixed Upland Herbaceous	52.0	Planted	Red Pine	
72	310 - Herbaceous Openland	2.3	N\A	Unspecified	
74	50 - Water	16.0	N\A	Unspecified	
75	50 - Water	3.6	N\A	Unspecified	
79	622 - Lowland Shrub	8.6	N\A	Unspecified	
80	622 - Lowland Shrub	0.2	N\A	Unspecified	
81	622 - Lowland Shrub	5.3	N\A	Unspecified	



7 - PROPOSED SPECIAL CONSERVATION AREA* (SCA) DETAILS

* This is a partial list of SCAs for this compartment. Not included are those areas identified under other Department initiatives (Natural Rivers, Deer Wintering Areas, etc.). Those will be identified in separate, future map and report products.

Stand	SCA Туре	SCA Name	Acres	Comments



8 – DEDICATED CONSERVATION AREA DETAILS

* This is a list of Dedicated Biodiversity Areas for this compartment along with a 1/4 mile buffer surrounding the compartment. Refer to Dedicated Conservation Area Map for areas that the below listed Conservation Areas are located.

			ERA = Ecological Reference Area
Conservation	Туре	Description	HCVA = High Conservation Value Area
Area			SCA = Special Conservation Area