

Compartment Review Presentation

Atlanta Forest Management Unit Compartment 58 Entry Year 2015 Acreage: 1,702 County Montmorency Management Area: Thunder Bay Outwash

Revision Date: 06/18/2013

Stand Examiner: Richard Barber

Legal Description:

T31N, R04E, Sec. 29, 30, 31 & 32

Identified Planning Goals:

State forest management.

Soil and topography:

The bulk of soil is Grayling sand. This produces PVCd and PArVHa habitat types. The east, west and south sides of the compartment are often PArVCo and wetland.

Ownership Patterns, Development, and Land Use in and Around the Compartment:

Land to the west is mostly farms. To the east are hunting camps, farms and private residences. North and south are other state land.

Unique Natural Features:

Archeological, Historical, and Cultural Features:

There are known concerns within the compartment. All proposed management activities have taken these concerns into consideration.

Special Management Designations or Considerations:

Watershed and Fisheries Considerations:

Miller Creek is a cold water stream.

Wildlife Habitat Considerations:

Though not part of the Kirtland's warbler management area, potential exists for the species to be present in spring and summer. Other featured species in this compartment include white-tailed deer, wild turkey, and ruffed grouse. The forests in this compartment are relatively young and provide habitat for early-successional species. Openings should be maintained to provide variety of habitat types.

Mineral Resource and Development Concerns and/or Restrictions

Surface sediments consist of glacial outwash sand and gravel and postglacial alluvium and coarse-textured glacial till. Glacial drift thickness varies between 200 and 600 feet. Beneath the glacial drift are the Mississippian Coldwater and Sunbury Shales and the Devonian Berea Sandstone and Bedford and Antrim Shales. The Antrim is quarried for clay/shale elsewhere in the State. The nearest gravel pit is located just to the northeast and potential appears to be good on upland areas. The compartment has been drilled and is producing from the Antrim Shale.

Vehicle Access:

Roads to be closed are shown on the compartment map as closed or abandoned.

Survey Needs:

Surveys may be needed for treatments in stands 55, 63 and 73.

Recreational Facilities and Opportunities:

This compartment provides access to Sucker Lake.

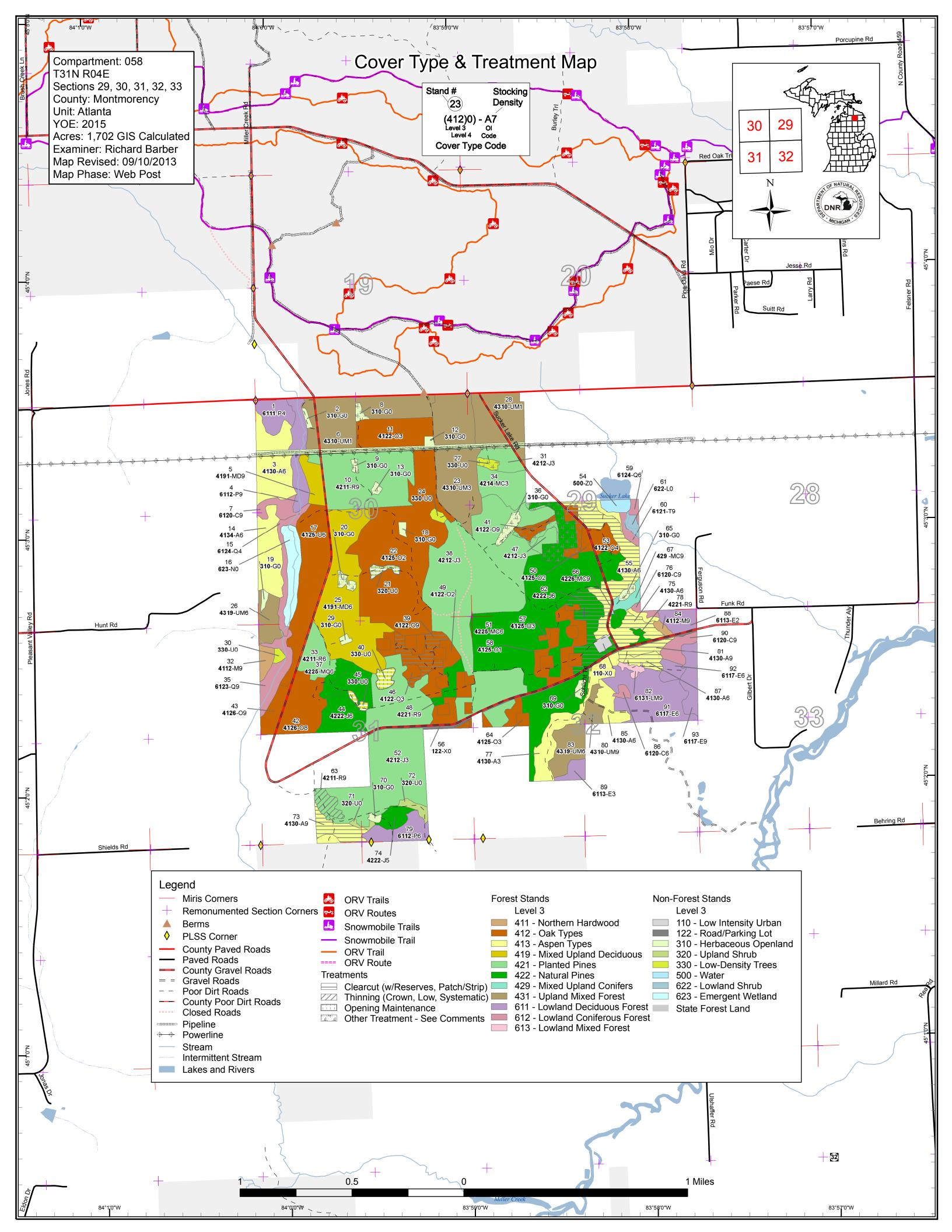
Fire Protection:

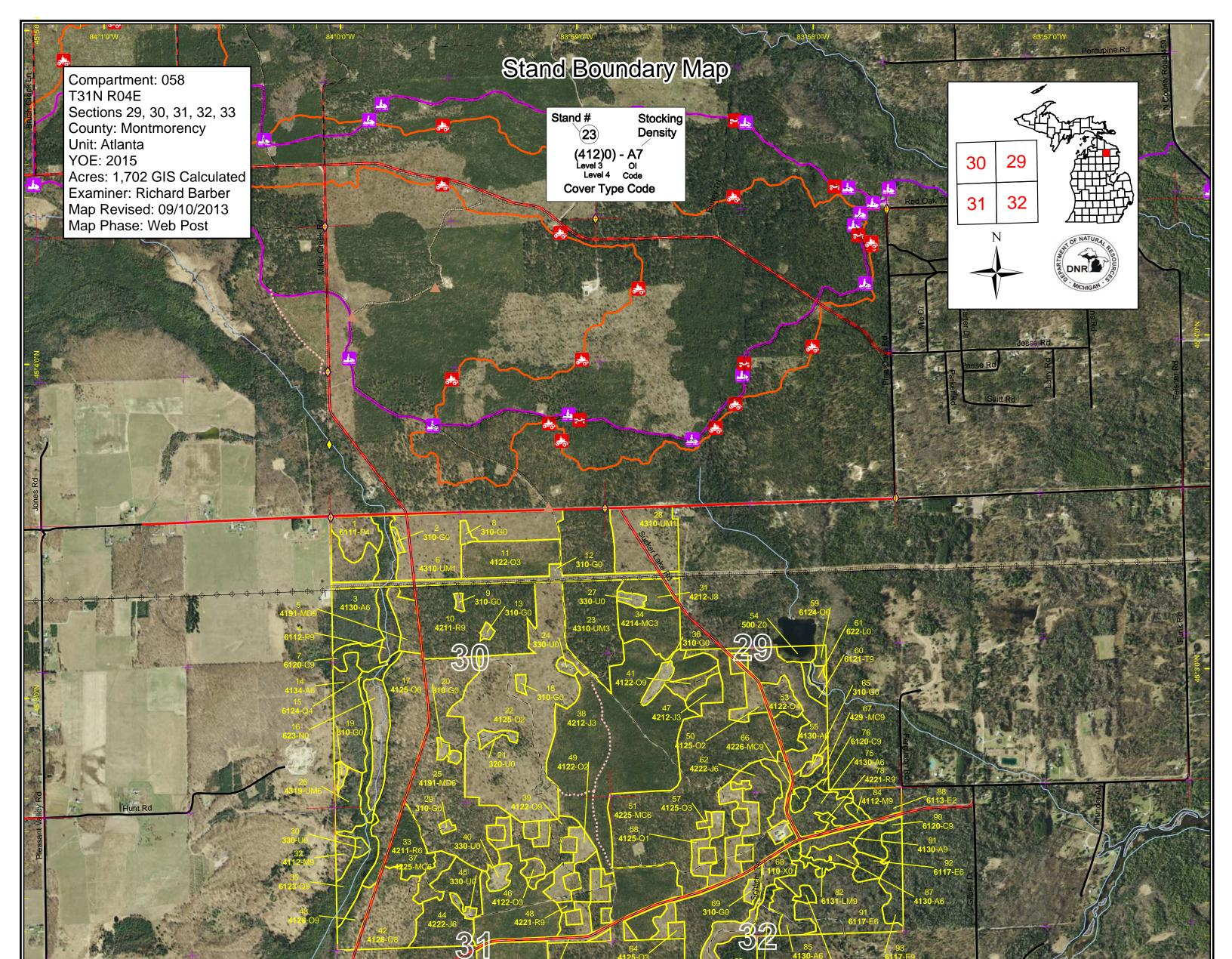
Adequate.

Additional Compartment Information:

The following reports from the Inventory are attached: Total Acres by Cover Type and Age Class Cover Type by Harvest Method Proposed Treatments – No Limiting Factors Proposed Treatments – With Limiting Factors Stand Details (Forested and Nonforested) Dedicated and Proposed Special Conservation Areas Site Condition Details

The following information is displayed, where pertinent, on the attached compartment maps: Base feature information, stand boundaries, cover types, and numbers Proposed treatments Site condition boundaries Details on the road access system





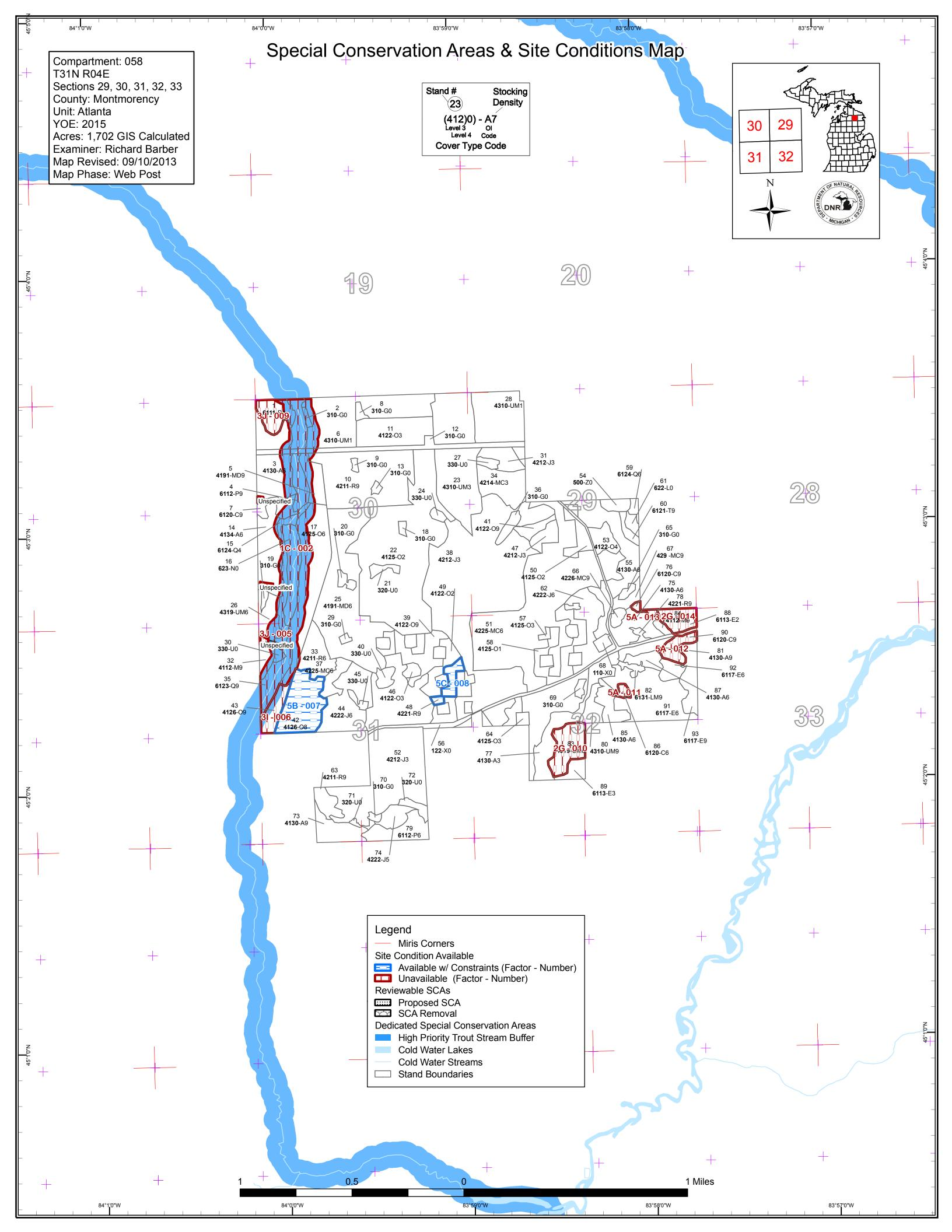
Legend

hields R

- Miris Corners _____
- Remonumented Section Corners 🐱 ORV Routes +
- Berms
- PLSS Corner \diamond
- County Paved Roads
- ____
- = =
- _ _
- Paved Roads Paved Roads County Gravel Roads Gravel Roads Poor Dirt Roads County Poor Dirt Roads Closed Roads ____
-
- Pipeline _____
- Powerline \$--\$
- Stream
 - Intermittent Stream
- 😹 ORV Trails <u>4</u> Snowmobile Trails Snowmobile Trail _____ **ORV** Trail ____ ---- ORV Route
- Stand Boundaries

83°58'0"W

Millard Rd



Report 1 – Total Acres by Cover Type and Age Class

Atlanta Mgt. Unit

Richard Barber : Examiner

Compartment 058 Year of Entry 2015



Age	Class
-----	-------

			<u> </u>		7	<u> </u>	7	<u> </u>		<u> </u>	7		<u> </u>			7
		60	2	୍ଚ /	୍ଲ ଜୁନ୍ଦୁ	s /	 ନ		10	a	/ & /	001 001 001	170,179	/ * /	Jer L	~
		° /	\$ \$ 2	292 /	~~~~~~~~~~~~~~~~~~~~~~~~~~~~~~~~~~~~~~	LO AR	~~~~~~~~~~~~~~~~~~~~~~~~~~~~~~~~~~~~~~	88 / S	1 ⁸ /	\$ ^{\$}	, 8 ⁸	, ⁶	ž /	20 [×]	se / L	, de la companya de
														/ 5		
Aspen	25	0	0	24	108	0	6	0	0	0	0	0	0	0	163	/
Cedar	0	0	0	0	0	0	0	0	7	2	0	10	0	0	19	
Herbaceous Openland	38	0	0	0	0	0	0	0	0	0	0	0	0	0	38	
Jack Pine	0	110	185	30	0	7	0	0	20	0	0	0	0	0	352	
Low-Density Trees	12	0	0	0	0	0	0	0	0	0	0	0	0	0	12	
Lowland Aspen/Balsam Poplar	0	0	0	0	15	0	0	12	17	0	0	0	0	0	44	
Lowland Conifers	0	0	0	0	2	0	15	0	10	0	0	0	0	0	27	
_owland Deciduous	0	0	0	5	50	0	18	0	0	0	0	0	0	0	74	
Lowland Mixed Forest	0	0	0	0	3	0	0	0	0	0	0	0	0	0	3	
Lowland Shrub	3	0	0	0	0	0	0	0	0	0	0	0	0	0	3	
Marsh	16	0	0	0	0	0	0	0	0	0	0	0	0	0	16	
Mixed Upland Deciduous	0	0	0	0	79	0	10	0	0	0	0	0	0	0	90	
Natural Mixed Pines	0	0	0	7	159	0	3	0	0	0	0	0	0	0	169	
Northern Hardwood	0	0	0	0	2	0	5	0	0	0	0	0	0	0	7	
Oak	183	51	0	0	8	0	49	0	58	0	0	0	0	0	349	
Planted Mixed Pines	0	0	19	0	0	0	0	0	0	0	0	0	0	0	19	
Red Pine	0	0	0	0	0	23	0	62	7	2	0	0	0	0	94	
Tamarack	0	0	0	0	0	0	0	0	3	0	0	0	0	0	3	
Upland Conifers	0	0	0	0	0	0	5	0	0	0	0	0	0	0	5	
Upland Mixed Forest	86	0	0	75	0	0	0	0	24	0	0	0	0	0	185	
Upland Shrub	8	0	0	0	0	0	0	0	0	0	0	0	0	0	8	
Urban	20	0	0	0	0	0	0	0	0	0	0	0	0	0	20	
Water	4	0	0	0	0	0	0	0	0	0	0	0	0	0	4	
Total	395	160	204	142	425	30	111	74	147	4	0	10	0	0	1702	



MICHIGAN	Atlanta Mgt. Unit Year of Entry 2015							Compartment Total Compartment Acres:	
			Acr	es by T	reatmer	nt Type			
	Commercial Harvest - 110	Tree Planting - 0		Other -	27				
	Habitat Cut - 0	Opening Maintena	nce - 24						
			Co	over Typ	be by Ha	rvest M	ethod		
			Contraction of the second seco	Constanting of the second	ALLO STORES	CHOOL THING	Not the second s		
					8		Ser No		
	Aspen Types		67 0	0	_ &	0 0	67		
	Aspen Types Natural Pines								
			67 0	0	0	0 0	67		
	Natural Pines		67 0 20 0	0	0	0 0 0 0	67 20		

S t a		Atla	nta Mgt. Unit	Repo			nents Prescri ting Factor	ibed	Compartment: 058 Year of Entry 2015	DR NATURE CONTRACTOR
n d	Treatment Name	Acres	CoverType	Size Density	Stand Age	BA Range	Treatment Type	Treatment Method	Cover Type Objective	Approval Status
39	54058039- CCR	15.2	4122 - Oak, Pine	High Density Log	82 g	81-110	Harvest	Clearcut with Reserves	412 - Oak	Cmpt. Review Proposal
Spece	s: forward and will	ed concurrer		ain 3 to 10 p	ercent of	stand area			adjacent stands. Tops (s) will be determined c	
<u>Other</u> Comr	nents:									
<u>Next</u> <u>Steps</u>	•		eptable regeneration	n is any comb	pination of	of aspen, o	oak, fir, jack pine,	red pine, or white	pine resulting in a med	um or well
Propos Start D)14								
55	54058055- CCR	31.8	4130 - Aspen	High Density Pole	41		Harvest	Clearcut with Reserves	413 - Aspen	Cmpt. Review Proposal
Presc Specs			k. Retain 3 to 10 pe stand's species mi	ercent of star					termined during sale pr water.	ep and will be
<u>Other</u> Comr	nents:									
<u>Next</u> Steps	0		eptable regeneration	n is any comb	pination of	of aspen, o	oak, fir, jack pine,	red pine, or white	pine resulting in a med	um or well
Propos Start D)14								
62	54058062- CCR	20.2	42220 - Natural Jack Pine	High Density Pole	83		Harvest	Clearcut with Reserves	4212 - Planted Jack Pine	Cmpt. Review Proposal
Presc Specs) percent of stand a mix as a whole.	rea in one or	more pa	atches. Lo	cation(s) will be o	determined during	sale prep and will be re	presentative of
<u>Other</u> Comr	nents:									
<u>Next</u> <u>Steps</u>		ck pine.								
Propos Start D)14								
63	54058063-3rd	7.1	42110 - Planted Red Pine	High Density Log	52 g	141-170	Harvest	Systematic Thinning	4211 - Planted Red Pine	Cmpt. Review Proposal
Presc Spece	<u>ription</u> Remov	e every 3rd r	ow.							
<u>Other</u> Comr	nents:									
<u>Next</u> <u>Steps</u>	<u>::</u>									

Proposed Start Date: 10/01/2014

S t			Atlan	ta Mgt.Un	iit	Repo			nents Presci iting Factor	ribed	Compartment: 058 Year of Entry 2015	TOP NATURAL AND DURCH
a n d	Treatme Name		res	CoverTy	ре	Size Density	Stand Age	BA Range	Treatment Type	Treatment Method	Cover Type Objective	Approval Status
73	540580 CCR	73-	11.3	4130 - As		High Density Loo	47		Harvest	Clearcut with Reserves	413 - Aspen	Cmpt. Review Proposal
Presc Specs				te. Retain 3 stand's spe				in one or	more patches.	Location(s) will be o	determined during sale	prep and will be
<u>Other</u> Comm	-											
<u>Next</u> Steps		gen surve Il stocked		otable reger	neration is	s any comb	ination o	of aspen,	oak, spruce, fir, j	ack pine, red pine,	or white pine resulting	in a medium or
<u>Propos</u> <u>Start D</u>		01/2014										
75	540580 CCR	75-	12.1	4130 - As	pen	High Density Pole	48		Harvest	Clearcut with Reserves	413 - Aspen	Cmpt. Review Proposal
Presc Specs											Retain 3 to 10 percen tand's species mix as a	
<u>Other</u> Comm		ave 1 chaiı	n to 100'	buffer agai	nst cedar	stand to th	ne north.					
<u>Next</u> Steps		gen surve		otable reger	neration is	s any comb	ination o	of aspen,	oak, spruce, fir, j	ack pine, red pine,	or white pine resulting	in a medium or
Propos Start D		01/2014										
81	540580 CCR	31-	6.2	4130 - As	•	High Density Log	61 9		Harvest	Clearcut with Reserves	413 - Aspen	Cmpt. Review Proposal
Presc Specs									0 percent of star pecies mix as a v		ore patches. Location	(s) will be
<u>Other</u> Comm												
<u>Next</u> <u>Steps</u>		gen surve		otable reger	neration is	s any comb	ination o	of aspen,	oak, spruce, fir, j	ack pine, red pine,	or white pine resulting	in a medium or
<u>Propos</u> <u>Start D</u>		01/2014										
87	540580 CCR	37-	6.0	4130 - As	pen	High Density Pole	42		Harvest	Clearcut with Reserves	413 - Aspen	Cmpt. Review Proposal
Presc Specs											Retain 3 to 10 percen tand's species mix as a	
<u>Other</u> Comm												
<u>Next</u> Steps		gen surve		otable reger	neration is	s any comb	ination o	of aspen,	oak, spruce, fir, j	ack pine, red pine,	or white pine resulting	in a medium or
<u>Propos</u> <u>Start D</u>)1/2014										
8	NF_54058 NonFo		1.8	3102 - Gr	ass				Non-Forest Management	Other - Specify	3102 - Grass	Cmpt. Review Proposal
Presc Specs		iintain ope	ning usir	ng mechanio	cal metho	ods or plant	ing to fo	od and co	over crops for wild	dlife		
<u>Other</u> Comm	nents:											
<u>Next</u> <u>Steps</u>		nitor and t	reat on i	otation.								
<u>Propos</u> <u>Start D</u>		pecified										

09/12/2013 8:30:42 AM - Page 2 of 5

Report 3 -- Treatments Prescribed with No Limiting Factor

Compartment: 058 Year of Entry 2015 OF NATURAL

S t		Atla	nta Mgt. Unit	кер			ting Factor	bed	Year of Entry 2015	DNR MICHING AN
a n d	Treatment Name	Acres	CoverType	Size Density	Stand Age	BA Range	Treatment Type	Treatment Method	Cover Type Objective	Approval Status
9	NF_54058009- NonFor	1.0	3102 - Grass				Non-Forest Management	Other - Specify	310 - Herbaceous Openland	Cmpt. Review Proposal
Preso Spec		pening to foo	od and cover crops fo	r wildlife						
<u>Other</u> Comr	r_ Knapwe ments:	ed present								
<u>Next</u> Steps		and treat on	rotation							
Propos Start [ied								
13	NF_54058013- NonFor	1.2	3102 - Grass				Non-Forest Management	Other - Specify	310 - Herbaceous Openland	Cmpt. Review Proposal
Preso Spec		food and co	over crops for wildlife							
<u>Other</u> Comr	r_ Knapwe ments:	ed present								
<u>Next</u> Steps		and treat on	rotation							
Propos Start [ïed								
20	NF_54058020- NonFor	2.6	3102 - Grass				Non-Forest Management	Other - Specify	310 - Herbaceous Openland	Cmpt. Review Proposal
Preso Spec		food and co	over crops for wildlife							
<u>Other</u> Comr	r_ Knapwe ments:	ed present								
<u>Next</u> Steps		and treat on	rotation							
Propos Start [ied								
21	NF_54058021- NonFor	2.9	320 - Upland Shrub				Non-Forest Management	Brush Cutting	3102 - Grass	Cmpt. Review Proposal
Preso Spec		e encroachin	ig jack pine to mainta	in opening	using me	chanical m	nethods.			
<u>Other</u> Comr	<u>r</u> ments:									
<u>Next</u> Steps		and treat on	rotation							
Propos Start [ied								
27	NF_54058027- NonFor	2.5	330 - Low-Density Trees				Non-Forest Management	Other - Specify	3102 - Grass	Cmpt. Review Proposal
Preso Spec		n opening us	sing fire and/or mecha	anical meth	ods					
<u>Other</u> Comr	<u>r</u> ments:									
<u>Next</u> Steps		and treat on	rotation							
<u>Propo</u> Start [ïed								

S t		Atlar	nta Mgt. Unit	Repo			ents Prescril ting Factor	bed	Compartment: 058 Year of Entry 2015	DR NATURAL PHENOLOGICAL
a n d	Treatment Name	Acres	CoverType	Size Density	Stand Age	BA Range	Treatment Type	Treatment Method	Cover Type Objective	Approval Status
36	NF_54058036- NonFor	4.2	3102 - Grass				Non-Forest Management	Other - Specify	3102 - Grass	Cmpt. Review Proposal
Prese Spec		maintain ope	ening. If burning is n	ot possible, (use med	hanical me	thods.			
<u>Othe</u> Com	<u>r</u> ments:									
<u>Next</u> Steps		and treat on	rotation							
<u>Propo</u> <u>Start I</u>		ied								
40	NF_54058040- NonFor	4.0	330 - Low-Density Trees				Non-Forest Management	Brush Cutting	3102 - Grass	Cmpt. Review Proposal
Prese Spec	cription Cut brus	sh using med	chanical methods to	maintain op	ening					
<u>Othe</u> Com	r_ ments:									
<u>Next</u> <u>Steps</u>		and treat on	rotation							
<u>Propo</u> <u>Start I</u>		ied								
45	NF_54058045- NonFor	2.0	330 - Low-Density Trees				Non-Forest Management	Brush Cutting	3102 - Grass	Cmpt. Review Proposal
<u>Prese</u> Spec		sh (JP) using	g mechanical metho	ds to maintai	n openii	ng				
<u>Othe</u> Com	<u>r</u> ments:									
<u>Next</u> <u>Steps</u>		and treat on	rotation							
<u>Propo</u> <u>Start I</u>		ied								
65	NF_54058065- NonFor	1.9	3102 - Grass				Non-Forest Management	Other - Specify	3103 - Rubus-Fern	Cmpt. Review Proposal
Prese Spec		sh (cherry) u	sing mechanical me	thods or bur	n to redu	uce brush o	vertopping black	berry		
<u>Othe</u> Com	<u>r</u> ments:									
<u>Next</u> Steps		and treat on	rotation							
<u>Propo</u> <u>Start I</u>		ied								
12	C58_S29_Reg en_Survey	26.2	42110 - Planted Red Pine	High Density Pole	40	141-170	Other	Unspecified	Unspecified	Fld. Tr. Bdy Incomplete
Prese Spec	<u>cription</u> <u>s:</u>			1 010						
<u>Othe</u> Com	<u>r</u> ments:									
<u>Next</u> Steps										
Propo Start I		09								

S t		Atl	anta Mgt. Unit	Repo			ents Prescri ing Factor	bed	Compartment: 058 Year of Entry 2015	DNR NATURA
a n d	Treatment Name	Acres	CoverType	Size Density	Stand Age	BA Range	Treatment Type	Treatment Method	Cover Type Objective	Approval Status
67 Pres Spec Othe		0.9	4110 - Sugar Maple Association	High Density Log	94 1	111-140	Other	Unspecified	Unspecified	Fld. Tr. Bdy Incomplete
	ments:									
Propo Start		9								
A	Total Treatmen creage Proposed).9							

S t		Atlar	nta Mgt. Unit	Report 4		eatment imiting	Compartment: 058 Year of Entry 2015	DR NATURAL REMOUNDER		
a n d	Treatment Name	Acres	CoverType	Size Density	Stand Age	BA Range	Treatment Type	Treatment Method	Cover Type Objective	Approval Status
		#Type!	#Type!							
Presc Specs Other Comn										
<u>Next</u> Steps	<u>.</u>									
<u>Propo</u> Start I										
<u>Limitir</u>	ng Factor									
Ac	Total Treatme creage Propose)							

Report 5 – Site Conditions

Atlanta Mgt. Unit

Richard Barber : Examiner

Availability for Management

	-	-									
Total	Acres	Acres	D	ominaı	nt Site	e Con	dition	S			
Acres	Available	Not Available		No	5C	5B	5A	3J	31	2G	1C
163	153	10	Aspen	153				1			9
19	4	15	Cedar	4			12				3
352	352		Jack Pine	352							
44	15	29	Lowland Aspen/Balsam Poplar	15				9			20
27	2	24	Lowland Conifers	2				0			24
74	64	10	Lowland Deciduous	64						10	
3	3		Lowland Mixed Forest	3							
90	85	4	Mixed Upland Deciduous	85							4
169	169		Natural Mixed Pines	169							
7	5	2	Northern Hardwood	5							2
349	318	31	Oak	290		29			9		22
19	19		Planted Mixed Pines	19							
94	93	0	Red Pine	86	7						0
3	3		Tamarack	3							
5	5		Upland Conifers	5							
185	159	27	Upland Mixed Forest	159				0		17	9
1,602	1,450	152	Total Forested Acres	1,414	7	29	12	11	9	27	93
	90%	10%	Relative Percent								

*Due to limitations in the current Site Conditions Analysis tool, all nonforested acres are considered available. Future development will enable analysis of nonforested types.

Site No.	Dominant Site Cond Availability	Dominant Site Condition	Acres	Other Site Condition	Other Site Condition	Other Site Condition	Other Site Condition
002	Not Available	1C: Other dept or div proc/practices	114	2F: Too steep	2G: Too wet (sensitive soils, does not include access issues)	3J: Water quality / BMPs (stream, river, or lake)	
	comments: C: Trout stream ha	bitat buffer. Miller Creek.					
003	Not Available	3J: Water quality / BMPs (stream, river, or lake)	1	2G: Too wet (sensitive soils, does not include access issues)			
	comments: Spring or seep.						

Compartment 058 Year of Entry 2015

Report 5 – Site Conditions

Atlanta Mgt. Unit

Richard Barber : Examiner

Compartment 058 Year of Entry 2015

Comme Spring of 006 Not Comme 007 Av Recent	or seep. Available ents:	3J: Water quality / BMPs (stream, river, or lake) 3I: Historical /	1	2G: Too wet (sensitive soils, does not include access issues)	
Comme Spring of 006 Not Comme 007 Av Recent	ents: or seep.	(stream, river, or lake) 3I: Historical /	1	soils, does not include	
Spring of 1006 Not 1000 Not 10	or seep.				
Comme 007 Av Comme Recent	Available				
007 Av Comme Recent		archeological (add locked comments)	9		
Comme Recent	ents:				
Recent	vailable	5B: Retention for regeneration purposes	29		
008 A V	ents: shelterwood	I.			
	vailable	5C: Delay treatment for age/size class diversity or exceptional site quality	7		
Comme	ents:				
009 Not	Available	3J: Water quality / BMPs (stream, river, or lake)	9	2G: Too wet (sensitive soils, does not include access issues)	
Comme Wetland		lping to filter runoff from barnya	rd to tr	out stream.	

Compartment 058 Year of Entry 2015

Richard Barber : Examiner

010	Not Available	2G: Too wet (sensitive soils, does not include access issues)	17	
С	omments:			
011	Not Available	5A: Not able to obtain desirable regeneration	2	2G: Too wet (sensitive soils, does not include access issues)
С	omments:			
012	Not Available	5A: Not able to obtain desirable regeneration	8	2G: Too wet (sensitive soils, does not include access issues)
С	omments:			
013	Not Available	5A: Not able to obtain desirable regeneration	2	2G: Too wet (sensitive soils, does not include access issues)
С	omments:			
014	Not Available	2G: Too wet (sensitive soils, does not include access issues)	10	
С	omments:			



Report 6 – PROPOSED SPECIAL CONSERVATION AREA* (SCA) DETAILS

* This is a partial list of SCAs for this compartment. Not included are those areas identified under other Department initiatives (Natural Rivers, Deer Wintering Areas, etc.). Those will be identified in separate, future map and report products.

SCA Name	SCA Category	Detail Type	Recommendation	Acres
Unspecified Comments	Spring-Seeps, Riparian Areas	Spring Seep	SCA	0.5
Unspecified Comments	Spring-Seeps, Riparian Areas	Spring Seep	SCA	1.0
Unspecified Comments permanent stream + springs	Spring-Seeps, Riparian Areas	Riparian Area	SCA	1.8



Report 7 – DEDICATED CONSERVATION AREA DETAILS

* This is a list of Dedicated Biodiversity Areas for this compartment along with a 1/4 mile buffer surrounding the compartment. Refer to Dedicated Conservation Area Map for areas that the below listed Conservation Areas are located.

Conservatio Area	on Type	Description	ERA = Ecological Reference Area HCVA = High Conservation Value Area SCA = Special Conservation Area
SCA	Archaeological Site	An aquatic or terrestrial area of the State that contains physical is sites of cultural and historical significance that may occur upon to bottomlands. They include thousands of Native American settler and British outposts, nineteenth century logging camps, mines a the Great Lakes, there are shipwrecks and other remains docum be identified by Natural heritage data from the State Historic Pre this compartment will be implemented in such a manner as to ma the sensitive nature of this information, no further detail about log	errestrial areas and Great Lakes nents and burial sites, as well as French and homesteads. Beneath the waters of nenting the maritime trade. Such sites may servation Office. Proposed treatments in aintain the integrity of these sites. Due to
SCA	Cold Water Stream	itions that allow naturally-reproduced or ies (e.g., slimy sculpin) to persist from se conditions due to substantial are established by Director's action and	
SCA	Riparian Area	A transitional area between aquatic and terrestrial ecosystems in influences the aquatic ecosystem and vice-versa. Because of the streams and open water wetlands, riparian areas harbor a high of communities are ecologically and socially significant in their effe as aesthetics, habitat, bank stability, timber production, and their	e unique conditions adjacent to lakes, liversity of plants and wildlife. Riparian cts on water quality and quantity, as well

S t				Report 8 – Forested Stands			Compartment: 058 Year of Entry: 2015	DR NATURAL RESOURCE
a n d	Level 4 Cover Type	Size Density	Acres	Stand Age	BA Range		General Comments:	E. MICHIGAN
1	6111 - Lowland Balsam Poplar	Low Density Pole	12.3	73				
3	4130 - Aspen	High Density Pole	31.3	42				
4	6112 - Lowland Aspen	High Density Log	17.2	89				
5	4191 - Mixed Upland Deciduous with Conifer	High Density Log	10.3	68	51-80			
6	4310 - Pine, Oak Mix	Low Density Sapling	52.3	5				
7	6120 - Lowland Cedar	High Density Log	7.4	89				
10	42110 - Planted Red Pine	High Density Log	62.0	75	111-140			
11	4122 - Oak, Pine	High Density Sapling	26.4	17				
14	4134 - Aspen, Spruce/Fir	High Density Pole	24.1	37				
15	6124 - Lowland Spruce- Fir	Low Density Pole	10.2	89				
17	4125 - Black, N. Pin Oak	High Density Pole	49.1	68	51-80			
22	4125 - Black, N. Pin Oak	Medium Density	126.9	5				
23	4310 - Pine, Oak Mix	High Density Sapling	63.4	37				
25	4191 - Mixed Upland Deciduous with Conifer	High Density Pole	79.3	46				
26	4319 - Mixed Upland Forest	High Density Pole	11.7	37				
28	4310 - Pine, Oak Mix	Low Density Sapling	33.9	5				
31	42120 - Planted Jack Pine	High Density Sapling	8.9	21				
32	4112 - Maple, Beech, Cherry Association	High Density Log	5.0	68				

S t	Atlanta Mgt. Unit			Report 8	– Forested Stands	Compartment: 058 Year of Entry: 2015
a n d	Level 4 Cover Type	Size Density	Acres	Stand Age	BA Range	General Comments:
33	42110 - Planted Red Pine	High Density Pole	15.9	52	111-140	
34	42141 - Planted Mixed Pine, Mixed Deciduous	High Density Sapling	18.7	21		
35	6123 - Lowland Fir	High Density Log	14.7	68		
37	42250 - Pine, Oak	High Density Pole	7.0	39		
38	42120 - Planted Jack Pine	High Density Sapling	169.8	21		
39	4122 - Oak, Pine	High Density Log	15.2	82	81-110	
41	4122 - Oak, Pine	High Density Log	4.9	84	51-80	
42	4126 - White, Black, N. Pin Oak	Medium Density Log	28.8	83	51-80	
43	4126 - White, Black, N. Pin Oak	High Density Log	9.3	83	1-50	
44	42220 - Natural Jack Pine	High Density Pole	30.5	39		
46	4122 - Oak, Pine	High Density Sapling	14.2	16		
47	42121 - Planted Jack Pine, Mixed Deciduous	High Density Sapling	6.4	21		
48	42210 - Natural Red Pine	High Density Log	6.8	82	81-110	
49	4122 - Oak, Pine	Medium Density	29.5	7		
50	4125 - Black, N. Pin Oak	Medium Density	8.5	7		
51	42250 - Pine, Oak	High Density Pole	158.9	40		
52	42121 - Planted Jack Pine, Mixed Deciduous	High Density Sapling	109.5	15		
53	4122 - Oak, Pine	Low Density Pole	7.7	43	1-50	

S t	Atlanta Mgt. Unit			Report 8	– Forested Stands	Compartment: 058 Year of Entry: 2015
a n d	Level 4 Cover Type	Size Density	Acres	Stand Age	BA Range	General Comments:
55	4130 - Aspen	High Density Pole	34.1	41		
57	4125 - Black, N. Pin Oak	High Density Sapling	8.0	16		
58	4125 - Black, N. Pin Oak	Low Density Sapling	18.6	7		
59	6124 - Lowland Spruce- Fir	High Density Pole	2.0	40		
60	6121 - Tamarack	High Density Log	3.1	80		
62	42220 - Natural Jack Pine	High Density Pole	20.2	83		
63	42110 - Planted Red Pine	High Density Log	7.1	52	141-170	
64	4125 - Black, N. Pin Oak	High Density Sapling	2.1	16		
66	42260 - Natural Pine, Mixed Deciduous	High Density Log	2.8	68	81-110	
67	429 - Mixed Upland Conifers	High Density Log	4.8	68		
73	4130 - Aspen	High Density Log	13.4	47		
74	42220 - Natural Jack Pine	Medium Density Pole	7.2	50		
75	4130 - Aspen	High Density Pole	14.2	48		
76	6120 - Lowland Cedar	High Density Log	2.1	110		
77	4130 - Aspen	High Density Sapling	25.1	7		
78	42210 - Natural Red Pine	High Density Log	1.7	91	111-140	
79	6112 - Lowland Aspen	High Density Pole	14.5	47		
80	4310 - Pine, Oak Mix	High Density Log	6.9	86	51-80	

S t	Atlanta	a Mgt. Unit		Report 8	 Forested Stands 	Compartment: 058 Year of Entry: 2015	TOP NATURAL PRESOURCE
a n d	Level 4 Cover Type	Size Density	Acres	Stand Age	BA Range	General Comments:	MICHIGAN .
81	4130 - Aspen	High Density Log	6.2	61			
82	6131 - Hemlock, White Pine, Maple, Birch	High Density Log	2.5	42	1-50		
83	4319 - Mixed Upland Forest	High Density Pole	17.1	84			
84	4112 - Maple, Beech, Cherry Association	High Density Log	1.9	48			
85	4130 - Aspen	High Density Pole	9.3	42			
86	6120 - Lowland Cedar	High Density Pole	2.0	93			
87	4130 - Aspen	High Density Pole	6.0	42			
88	6113 - Lowland Maple	Medium Density	9.7	48			
89	6113 - Lowland Maple	High Density Sapling	5.2	39			
90	6120 - Lowland Cedar	High Density Log	7.7	110			
91	6117 - Lowland Deciduous, Mixed Coniferous	High Density Pole	40.7	42			
92	6117 - Lowland Deciduous, Mixed Coniferous	High Density Pole	5.3	61			
93	6117 - Lowland Deciduous, Mixed Coniferous	High Density Log	12.8	61			

Report 9 – Nonforested Stands

Compartment: 058

Year of Entry: 2015

FNATURA

						MICHIGAN
Stand	Cover Type	Acres	Managed Site	Management Priority (Objective)	General Comments:	
2	3102 - Grass	1.2	Unspecified	Unspecified		
8	3102 - Grass	1.8	Unspecified	Unspecified		
9	3102 - Grass	1.0	Unspecified	Unspecified		
12	310 - Herbaceous Openland	17.4	Unspecified	Unspecified		
13	3102 - Grass	1.2	Unspecified	Unspecified		
16	623 - Emergent Wetland	15.6	Unspecified	Unspecified		
18	3102 - Grass	1.3	Unspecified	Unspecified		
19	3102 - Grass	1.3	Unspecified	Unspecified		
20	3102 - Grass	2.6	Unspecified	Unspecified		
21	320 - Upland Shrub	2.9	Unspecified	Unspecified		
24	330 - Low-Density Trees	1.9	Unspecified	Unspecified		
27	330 - Low-Density Trees	2.5	Unspecified	Unspecified		
29	3102 - Grass	1.1	Unspecified	Unspecified		
30	330 - Low-Density Trees	1.6	Unspecified	Unspecified		
36	3102 - Grass	4.2	Unspecified	Unspecified		
40	330 - Low-Density Trees	4.0	Unspecified	Unspecified		
45	330 - Low-Density Trees	2.0	Unspecified	Unspecified		
54	50 - Water	4.3	Unspecified	Unspecified		

Report 9 – Nonforested Stands

Compartment: 058

Year of Entry: 2015



Stand	Cover Type	Acres	Managed Site	Management Priority (Objective)	General Comments:
56	122 - Road/Parking Lot	17.0	Unspecified	Unspecified	
61	622 - Lowland Shrub	2.8	Unspecified	Unspecified	
65	3102 - Grass	1.9	Unspecified	Unspecified	
68	11 - Low Intensity Urban	2.5	Unspecified	Unspecified	
69	3102 - Grass	1.8	Unspecified	Unspecified	
70	3102 - Grass	1.2	Unspecified	Unspecified	
71	320 - Upland Shrub	1.3	Unspecified	Unspecified	
72	320 - Upland Shrub	3.4	Unspecified	Unspecified	