

Compartment Review Presentation

Traverse City Forest Management Unit Compartment 7 Entry Year 2016 Acreage: 2,605 County Benzie Management Area: Benzie Moraines

Revision Date: 02/21/2014

Stand Examiner: Tim Webb

Legal Description:

T26N R14W Sec. 6 T26N R15W Sec. 1, 12 T27N R14W Sec. 21, 28-33

Identified Planning Goals:

This compartment falls within the Benzie Moraines Management Area (MA). The plan for this MA lists objectives for forest cover type management, featured wildlife species, rare species & special resource areas, etc. In brief, cover type management calls for uneven-aged management of northern hardwoods with some limited clearcutting on lower quality sites; balancing of stand age classes for even-aged types such as aspen and red pine; and opportunistic harvesting of minor cover types, including lowland forest.

In 2013, several harvests were set up in this compartment out of the normal year-of-entry primarily to remove pestthreatened ash and beech. These harvests, along with those completed in the previous inventory cycle, cover almost all the northern hardwood stands in the compartment, leaving very little acreage of this type that could be prescribed in the present cycle.

Current harvesting guidance for the MA suggests final harvest of all aspen stands in this compartment that are over 42 years old. Several small stands meet this criterion, but they all have issues with terrain, access, or proximity to other vulnerable natural resources. Some limited harvesting may be accomplished where these issues can be overcome; otherwise these stands will be allowed to succeed naturally, or slated for non-commercial habitat cuts where appropriate.

No red pine plantations meet the guidance for final harvest during this inventory cycle, but all have potential for thinning prescriptions.

The MA plan guidance calls for some harvesting in lowlands. However, the majority of such stands within the compartment are being proposed for Special Conservation Area (SCA) status for reasons given in the "Proposed SCA Details" part of this package (Report 8). A second SCA is being proposed for a remote area of northern hardwoods in combination with a lowland conifer swamp southeast of Hooker Road. Management in both proposed SCAs should be limited to fish & wildlife habitat improvement, exotic species control, or minimal improvement for recreational access.

Soil and topography:

Flat, poorly drained lowlands occupy the southwest part of the compartment along the Platte River, the North Branch of the Platte, and their tributaries. State lands abut the eastern shores of Platte and Little Platte Lakes. Lowlands are primarily Houghton-Adrian and Dair-Adrian mucks, with some histosols. Upland moraine areas in the northeast part of the compartment are gently to steeply rolling with Benzonia, Fogg-Benzonia, and Kaleva sand types. The North Branch of the Platte River drains this moraine area through a northeast-southwest oriented valley.

Ownership Patterns, Development, and Land Use in and Around the Compartment:

The compartment has a mixture of state and private land parcels. State land predominates to the east, with mostly private lands north, south, and west. Sleeping Bear Dunes National Lakeshore lies just to the northwest. Surrounding private lands are generally rural, with low density housing. Lake frontage on Platte and Little Platte Lakes is heavily developed. The village of Honor is just south of the compartment.

Unique Natural Features:

Much of the lowland area in the southwest part of the compartment coincides with two MNFI element occurrences, namely a rich conifer swamp and a northern fen. This area harbors an unusually high concentration of tamarack for this part of the state. Large areas of floating bog abut the lakes and water courses. The Platte River and its tributaries form a complex, braided drainage network through these lowlands.

Archeological, Historical, and Cultural Features:

There are known concerns within the compartment. All proposed management activities have taken these concerns into consideration.

Special Management Designations or Considerations:

Two blocks of land within the compartment are being proposed as Special Conservation Areas, one covering the lowlands in the southwest part of the compartment, the other covering a remote northern hardwood/lowland conifer area in the middle of the compartment.

Watershed and Fisheries Considerations:

This compartment contains portions of the Platte River, Deadstream Swamp, and the North Branch of the Platte River. The Platte River watershed is a high quality, naturally reproducing brown trout, steelhead, and coho salmon stream, with generally very high water quality. Suitable buffers (as outlined in Water Quality Management Practices on Forest Land) appear to be appropriate for the proposed treatments.

Wildlife Habitat Considerations:

Compartment 7 straddles the boundary between two glacial land types, a flat lake plain (LTA 6149) and moraine ridges (LTA 2211). State land is evenly distributed between the two land types. Habitat types found on the lake plain consist mainly of various wetlands, including stands of cedar, tamarack, lowland hardwoods, lowland brush, bogs, and a portion of Little Platte Lake. State ownership on the lake plain is mostly contiguous, whereas, state ownership on the moraine ridges is somewhat fragmented. Cover types on the ridges are predominately northern hardwoods, with several red pine plantations and a couple of small openings.

Little management has been done on state forest land situated on the lake plain for several reasons, including limited access because of high water tables and stream crossings, lack of necessity for treatment, and the fragile nature of these wetland communities. Most of this area is left to the natural processes that occur here. These include hydrologic fluctuation, wind throw, and succession. Some wildlife species associated with these ecosystems include four-toed salamander, blacked-backed woodpecker, American woodcock, bobcat, and black bear.

Management practices on the moraine ridges have been, and should continue to be, designed to perpetuate northern hardwood forests. A number of wildlife species require large acreages of contiguous northern hardwood forest to complete their life cycle. Several wildlife habitat components to look for and promote in northern hardwoods are vertical structure, standing snags, dead and down logs, diversity of tree species, and a conifer component. Some wildlife species found in this ecosystem include red-eyed vireo, broad-winged hawk, gray fox, massasauga rattlesnake, and eastern gray squirrel.

Mineral Resource and Development Concerns and/or Restrictions

Surface sediments consist of glacial outwash sand and gravel and postglacial alluvium, lacustrine (lake) sand and gravel and an end moraine of coarse-textured till. The glacial drift thickness varies between 400 and 800 feet. Beneath the glacial drift is the Devonian Antrim Shale and Traverse Group. The Traverse is used for stone and both are quarried for cement products. The nearest gravel pit is located in Section 30 and potential should be good on the uplands. This area is located northwest of the Antrim Shale gas play. The Antrim Shale appears to be pinching out and may have limited potential.

Vehicle Access:

Access is sufficient in the upland areas of this compartment off county roads. A constructed loop road through the large hardwood tract west of Ely Road requires periodic maintenance. An isolated 40-acre parcel in section 29 abuts Gudemoos Road, but timber harvesting access would likely need to be through private land. There is one gated trail in the lowland portion of the compartment accessing Platte Lake; otherwise vehicle access is limited to Platte and Indian Hill roads on the periphery, and Deadstream Road through the middle of the swamp.

Survey Needs:

Survey corners may be needed in the north part of the state ownership in section 1 to define a private inholding, and abutting private land in section 31 for potential timber harvest. Otherwise, existing corners are adequate.

Recreational Facilities and Opportunities:

There are no designated recreational facilities within this compartment. Boaters and anglers frequently access the North Branch of the Platte River where it crosses Deadstream Road. Numerous vehicles are often parked along the road shoulders and on a short spur leading to an unofficial access on the river. The remainder of the lowland forest area has difficult access, but may be used by some hunters and trappers, especially closer to county roads. Upland forests are used for mushroom picking, hunting, and other dispersed recreation. (T.M.N. 4/14/14)

Fire Protection:

This area is protected by the Traverse City Field office, with staffing at the Platte River DNR office on high fire danger days, as well as the Benzonia Fire Department.

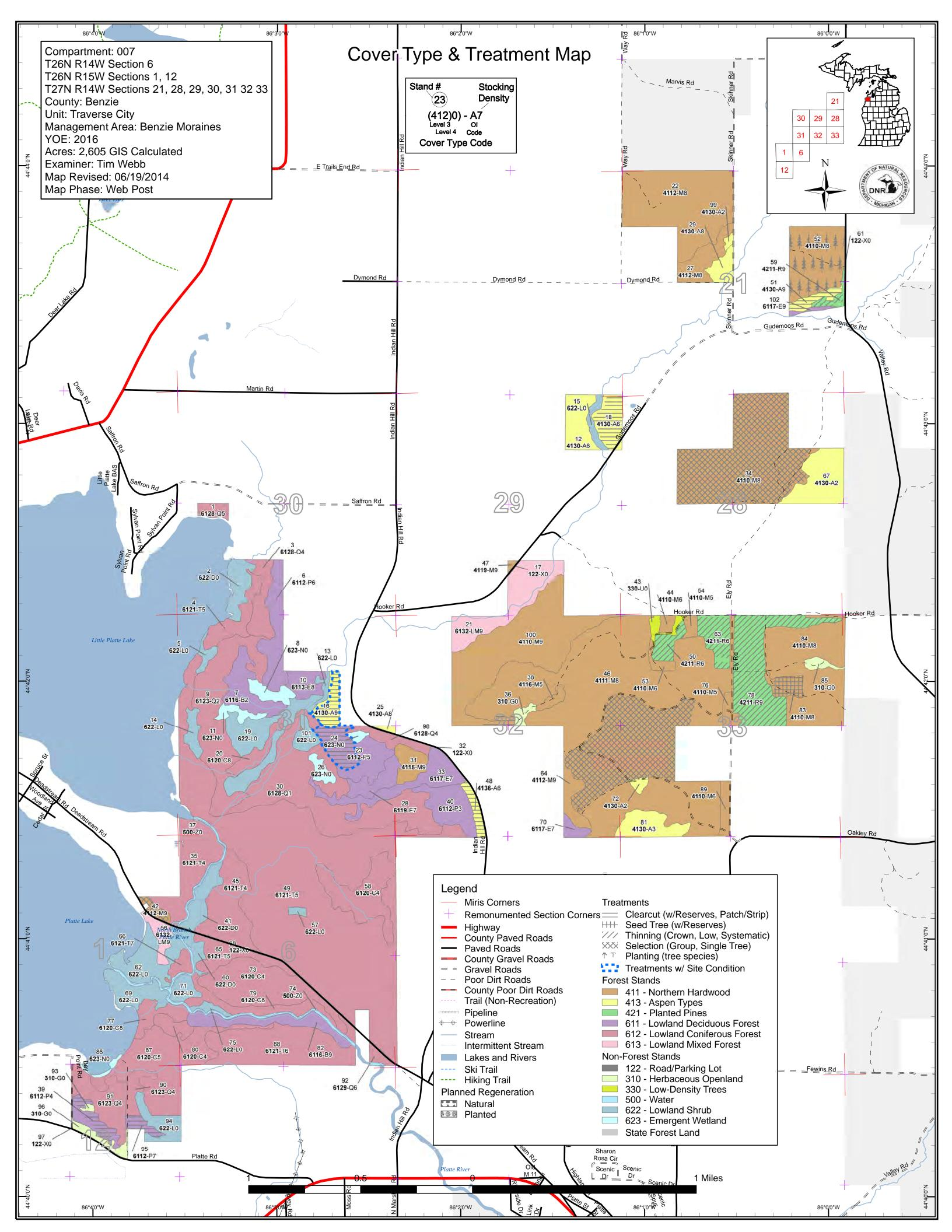
Additional Compartment Information:

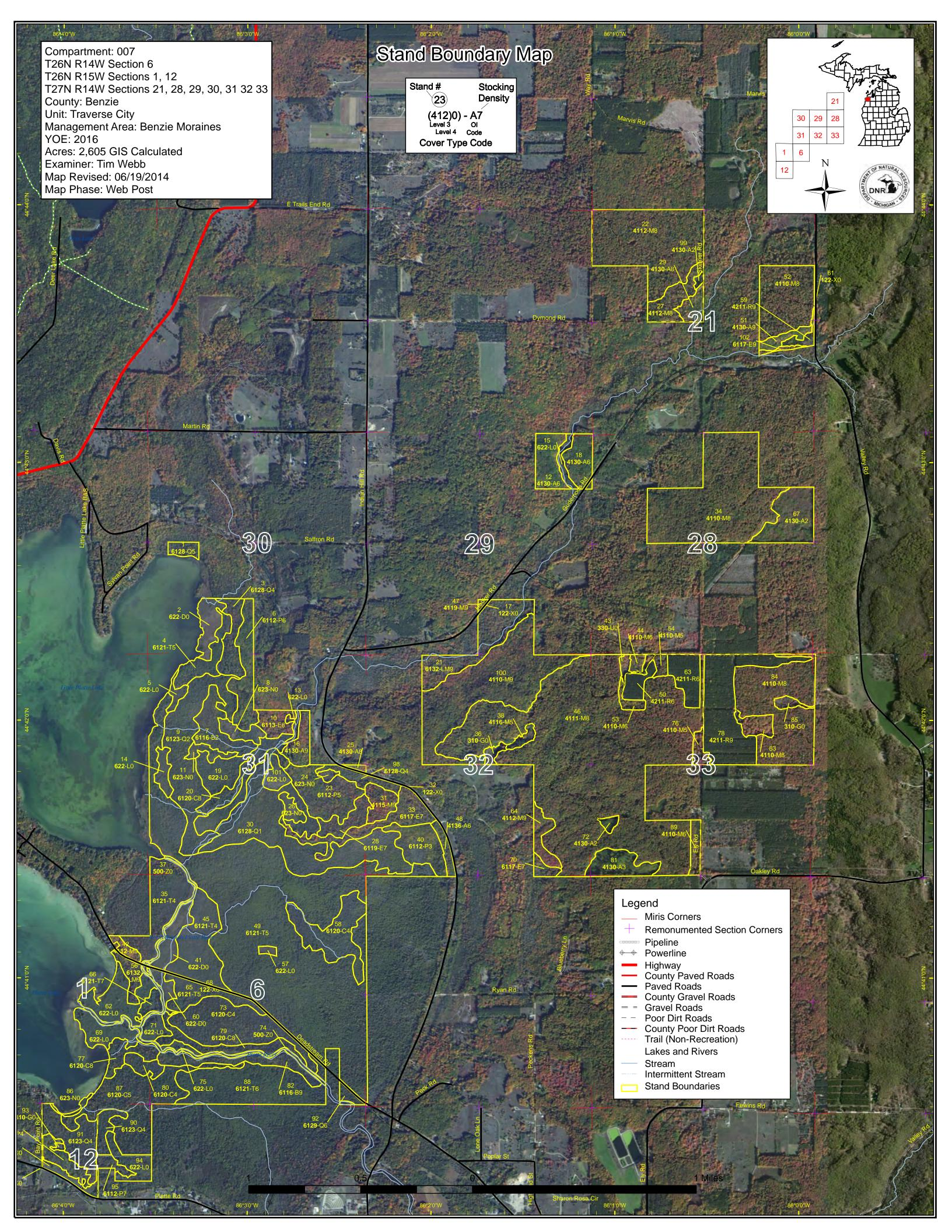
An old cabin and outhouse in disrepair are located near the southeast corner of Platte Lake on land acquired by the state in 1994.

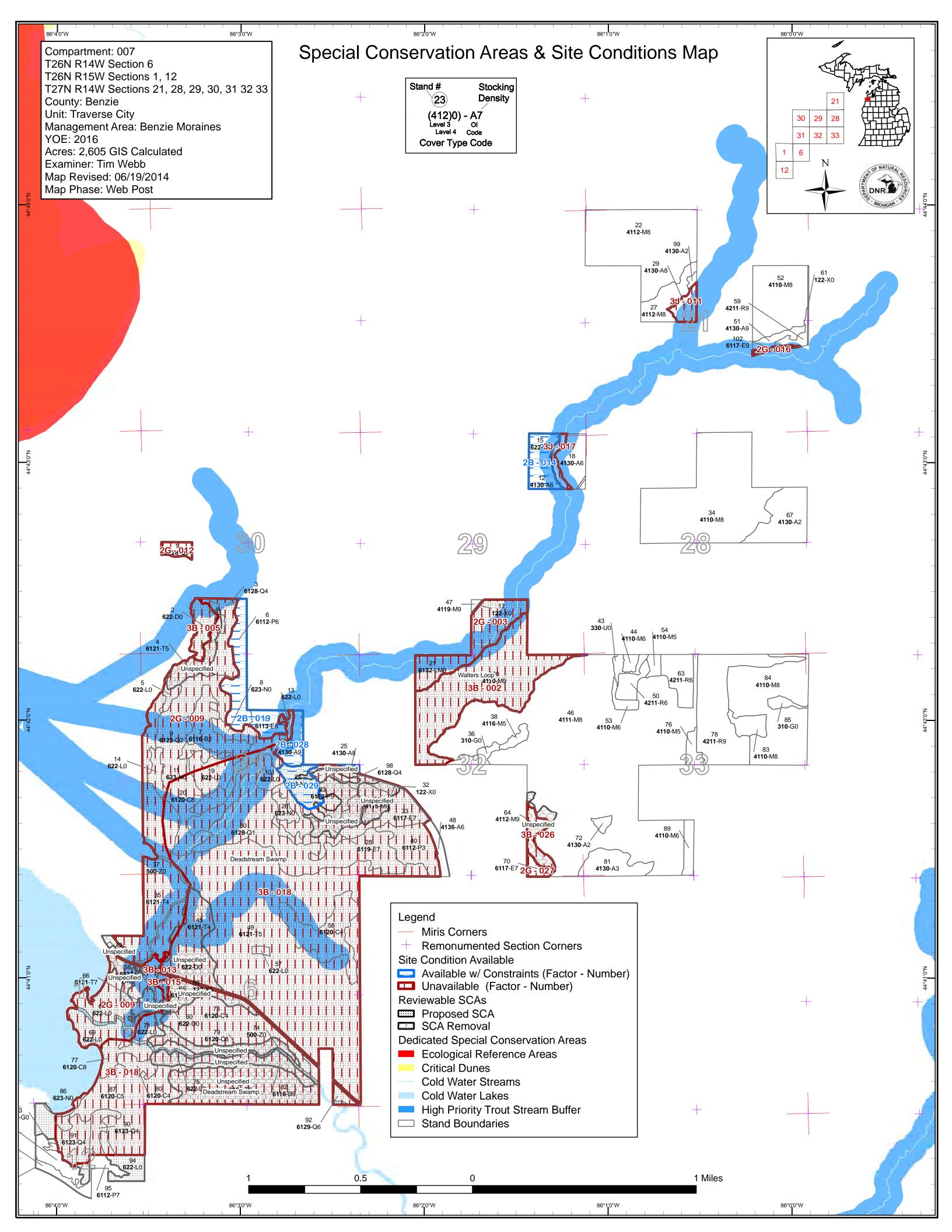
The E1/2 W1/2 SESE fo T26N R14W Section 6 (10 acres) is desirable to acquire should it come up for sale or exchange.

The following reports from the Inventory are attached: Total Acres by Cover Type and Age Class Cover Type by Harvest Method Proposed Treatments – No Limiting Factors Proposed Treatments – With Limiting Factors Stand Details (Forested and Nonforested) Dedicated and Proposed Special Conservation Areas Site Condition Details

The following information is displayed, where pertinent, on the attached compartment maps: Base feature information, stand boundaries, cover types, and numbers Proposed treatments Site condition boundaries Details on the road access system







Report 1 – Total Acres by Cover Type and Age Class

Traverse City Mgt. Unit

Tim Webb : Examiner

Compartment 007 Year of Entry 2016



Age	Class
-----	-------

	/	ag	⁷ <i>a</i> ⁷ 9	22 P	20.00 00.00	AD DE	Sec. Sec.	89 69	100	400 C	69. 99.	100,100 ,	12 12 12 12 12 12 12 12 12 12 12 12 12 1	ND X 100	AND A
Aspen		52	0	0	41	26			0		0	0			122
Cedar	0	0	0	0	0	0	0	0	0	139	0	0	22	44	205
Herbaceous Openland	14	0	0	0	0	0	0	0	0	0	0	0	0	0	14
Low-Density Trees	4	0	0	0	0	0	0	0	0	0	0	0	0	0	4
Lowland Aspen/Balsam Poplar	0	0	0	50	33	17	0	0	0	0	0	0	0	0	100
Lowland Conifers	0	0	0	104	27	8	0	0	0	0	0	0	0	104	242
Lowland Deciduous	0	0	0	0	0	0	0	5	2	13	0	0	0	39	58
Lowland Mixed Forest	0	0	0	0	0	0	0	0	0	41	0	8	0	0	49
Lowland Shrub	131	0	0	0	0	0	0	0	0	0	0	0	0	0	131
Marsh	23	0	0	0	0	0	0	0	0	0	0	0	0	0	23
Northern Hardwood	0	0	0	0	20	8	0	0	193	55	631	0	0	16	922
Paper Birch	0	0	0	22	0	0	0	0	0	22	0	0	0	0	44
Red Pine	0	0	0	0	25	65	0	0	0	0	0	0	0	0	91
Tamarack	0	0	0	0	0	0	0	0	373	87	0	41	0	38	539
Treed Bog	33	0	0	0	0	0	0	0	0	0	0	0	0	0	33
Urban	11	0	0	0	0	0	0	0	0	0	0	0	0	0	11
Water	17	0	0	0	0	0	0	0	0	0	0	0	0	0	17
Total	235	52	0	176	145	124	1	5	568	357	631	49	22	240	2605



MICHIGAN	Traverse City Mgt. Unit Year of Entry 2016										Compartment Total Compartment Acres:	
				Acres	by Tre	eatm	ent Ty	pe				
	Commercial Harvest - 374 Tree	e Planting - 46		Ot	ther - 0)						
	Habitat Cut - 21 Ope	ening Maintenand	ce - 0									
				Cove	er Type	e by H	larves	st Metl	nod			
		{	/	124	Contraction of the second	14.00 K	00 C	Citating Of	59 59 124	4 CC		
	(Habitat Cut)Lowland Decidu	uous Forest	21	0	0	0	0	0	21			
	Aspen Types		37	0	0	0	0	0	37			
	Lowland Deciduous Forest		7	0	0	0	0	0	7			
	Northern Hardwood		3	108	8	0	0	0	119			
	Diserts d Divers		0	0	0	0	87	0	87			
	Planted Pines		•	÷	-	-	-	-	•.	i i i i i i i i i i i i i i i i i i i		

S t a n d

18 6⁻

Report 3 -- Treatments Prescribed with No Limiting Factor

Pole

Compartment: 007 Year of Entry 2016 OF NATURA

~

				with I	No Limit	ing Factor		Year of Entry 2016	DNR BE	
Treatment Name	Acres	CoverType	Size Density	Stand Age	BA Range	Treatment Type	Treatment Method	Cover Type Objective	Approval Status	
61007018-Cut	14.4	4130 - Aspen	High Density	42		Harvest	Clearcut with Reserves	413 - Aspen	Cmpt. Review Proposal	

Prescription Clearcut the stand, removing the aspen and leaving everything else. Leave a small retention island and/or riparian buffer. Would need specs to prevent rutting. Specs: Other Consider a winter only harvest to minimize rutting risk and to provide deer browse from slash. Seasonally wet, high water table: short frontage on road. Access issues: ditch, powerline R.O.W. and shallow drainage separate bulk of the stand from the road. Comments: Stand should regenerate adequately with aspen sprouts. Conduct regen checks at appropriate intervals. Next Steps: Proposed 10/01/2015 Start Date: 6112 - Lowland 59 39 61007039-cut 7.4 6112 - Lowland Low Harvest Clearcut with Cmpt. Review Aspen Density Reserves Aspen Proposal Pole Prescription Clearcut to a 2" diameter. Retain conifers & hawthorn. Consider winter only harvest to minimize rutting risk and to provide deer browse from tops. Specs: <u>Other</u> Lower area at west end of stand will be left out of the sale area. Comments: <u>Next</u> Stand should regenerate adequately with aspen sprouts. Conduct regen checks at appropriate intervals. Steps: Proposed Start Date: 10/01/2015 42 61007042-Cut 3.9 4112 - Maple, High 83 171-200 Harvest Single Tree 4112 - Maple, Cmpt. Review Beech, Cherry Density Log Selection Beech, Cherry Proposal Association Association Prescription Mark to reduce BA by about 1/3. Avoid cutting hemlock unless necessary for harvesting operation. Shortwood harvest in winter to avoid rutting risk, to provide browse from slash, and to minimize spread of garlic mustard. Create some small gaps and leave some CWD to promote hemlock Specs: regeneration. Other Small existing opening can be used for a small landing. Comments: Next Check at appropriate intervals for regeneration, which should include red maple seedlings, hemlock, balsam fir, and maybe some birch. Steps: Proposed Start Date: 10/01/2015 48 61007048-Cut 5.9 4136 - Aspen, Mixed High 44 Harvest Clearcut with 413 - Aspen Cmpt. Review Conifer Density Reserves Proposal Pole Prescription Cut all aspen, red maple, birch, and >5" fir; leave the rest. Leave a retention strip along the stream. Shortwood harvest in winter to provide browse and to minimize rutting risk. Specs: Other Comments: Stand should regenerate adequately with aspen sprouts. Conduct regen checks at appropriate intervals. <u>Next</u> Steps: Proposed Start Date: 10/01/2015

Report 3 -- Treatments Prescribed with No Limiting Factor

Compartment: 007 Year of Entry 2016 OF NATURA

S t			ing ing one	Kept			ting Factor	ibeu	Year of Entry 2016	DNR
a n T d	reatment Name	Acres	CoverType	Size Density	Stand Age	BA Range	Treatment Type	Treatment Method	Cover Type Objective	Approval Status
50 610	007050-thin	8.5	42110 - Planted Red Pine	High Density Pole	45	171-200	Harvest	Crown Thinning	4211 - Planted Red Pine	Cmpt. Review Proposal
Prescription Specs:	on Mark for	thinning dov	vn to a residual BA c	of about 120.	No spe	cific retentic	on needed.			
<u>Other</u> Comment		ific retention	needed.							
<u>Next</u> Steps:	None.									
Proposed Start Date:	<u>10/01/20</u>	15								
51 610	007051-Cut	6.5	4130 - Aspen	High Density Log	56 g		Harvest	Clearcut with Reserves	413 - Aspen	Cmpt. Review Proposal
<u>Prescriptions Specs:</u>			neter; mark a few mi ut of adjacent strear		trees to r	etain, plus l	leave an island u	ncut on steepest slo	pe above red pine plan	tation. Specify
<u>Other</u> Comment	:S:									
<u>Next</u> Steps:			on at appropriate int	ervals. Stand	d should	regenerate	well with aspen	sprouts; some mixed	d hardwood regeneratio	on is also
Proposed Start Date:	10/01/20	15								
55 610	007055-Cut	123.5					Harvest	Single Tree Selection	4110 - Sugar Maple Association	Fld. Tr. Bdy.
Prescription Specs:	resistant quality b	trees (i.e. si asswood, ov	mooth-barked, scale	-free). Mark nd forked or n	other sp	ecies in ado	dition to ash and	beech to result in a	r habitat/mast or potent residual BA of +/- 80, f specially around aspen	ocusing on poor
<u>Other</u> Comment		already dea	d or dying; beech sca	ale is present	through	out the stan	nd.			
<u>Next</u> Steps:	Recheck	at next reg	ular inventory for qua	lity of regene	eration ar	nd condition	of older residua	l maple, basswood,	etc.	
Proposed Start Date:	<u>12/03/20</u>	12								
59 610	007059-thin	2.7	42110 - Planted Red Pine	High Density Log	52 g	171-200	Harvest	Crown Thinning	4211 - Planted Red Pine	Cmpt. Review Proposal
<u>Prescriptions Prescriptions P</u>	on Mark tre	es to remov	e in swaths up & dov	vn hill; remov	e about	1/3 of trees				
<u>Other</u> Comment	<u>s:</u>									
<u>Next</u> Steps:	None ne	eded.								
Proposed Start Date:	10/01/20	15								

S t		Traverse (City Mgt. Unit	Repo			ents Prescri ing Factor	ibed	Compartment: 007 Year of Entry 2016	DNR DI NATURAL ANA
a n d	Treatment Name	Acres	CoverType	Size Density	Stand Age	BA Range	Treatment Type	Treatment Method	Cover Type Objective	Approval Status
63	61007063-thi	n 15.1	42110 - Planted Red Pine	High Density Pole	45	141-170	Harvest	Crown Thinning	4211 - Planted Red Pine	Cmpt. Review Proposal
Presc Specs		or thinning do	wn to a residual BA o	f about 110-1	20. Fo	cus removal	on red pine tree	es that are bent, dar	naged, small dbh, doub	les, etc.
<u>Other</u> Comn										
<u>Next</u> <u>Steps</u>		needed.								
<u>Propos</u> Start D		015								
78	61007078-thi	n 61.2	42110 - Planted Red Pine	High Density Log	54	171-200	Harvest	Crown Thinning	4211 - Planted Red Pine	Cmpt. Review Proposal
Presc Specs		or a thinning d	lown to a residual BA	of about 120	. Retai	n scattered	cherry as much	as possible.		
<u>Other</u> Comn	-									
<u>Next</u> <u>Steps</u>		needed.								
Propos Start D		015								
83	61007083-Cu	it 7.7	4110 - Sugar Maple Association	Medium Density Log	92	81-110	Harvest	Seed Tree with Reserves	411 - Northern Hardwood	Cmpt. Review Proposal
Presc Specs		cattered hard	woods of good qualit	y to retain as	seed tre	ees, about 1	0-20 BA. Other	wise cut all trees >2	" dbh. Create some C	ND during
<u>Other</u> Comn		vest part of ma	apped stand is an op	ening left out o	of the p	rescribed cu	ut area.			
-	<u>nents:</u> Check	for regenerat	ion at appropriate inte	ervals. A mix	of hard	wood specie	es is desirable, ir		ngs and stump sprouts. open habitat or red pine	
<u>Comn</u> <u>Next</u>	<u>nents:</u> Check <u>:</u> regene <u>sed</u>	for regenerat eration is domi	ion at appropriate inte	ervals. A mix	of hard	wood specie	es is desirable, ir			
Comn Next Steps Propos	nents: Check <u>sed</u> Date: 10/01/2 61007095-	for regenerat eration is domi	ion at appropriate inte inated by beech and 6112 - Lowland	ervals. A mix ironwood, with Low	of hard	wood specie	es is desirable, ir	nsider converting to o	open habitat or red pine 6112 - Lowland	Cmpt. Review
Comn Next Steps Propos Start D 95	nents: Check <u>sed</u> Date: 10/01/2 61007095- habitat cut ription_ Cut in	for regenerat eration is domi 2015 4.8	ion at appropriate inte inated by beech and	ervals. A mix ironwood, with Low Density Log	of hard very lit	wood specie	es is desirable, ir r basswood, con	nsider converting to o	open habitat or red pine	
Comn Next Steps Propos Start D 95 Presc	nents: Check sed Date: 10/01/2 61007095- habitat cut ription Cut in S:	for regenerat eration is domi 2015 4.8	ion at appropriate inte inated by beech and 6112 - Lowland Aspen	ervals. A mix ironwood, with Low Density Log	of hard very lit	wood specie	es is desirable, ir r basswood, con	nsider converting to o	open habitat or red pine 6112 - Lowland	Cmpt. Review
Comn Next Steps Propos Start D 95 Presc Specs Other	nents: Check sed Date: 10/01/2 61007095- habitat cut rription Cut in S: nents: Check	for regenerat eration is domi 015 4.8 winter and lea	ion at appropriate inte inated by beech and 6112 - Lowland Aspen	Low Density Log	of hard o very lit	wood specie	es is desirable, ir r basswood, con	nsider converting to o	open habitat or red pine 6112 - Lowland	Cmpt. Review
Comn Next Steps Propos Start D 95 95 Presc Specs Other Comn Next	nents: Check regend Sed Date: 10/01/2 61007095- habitat cut ription Cut in S: nents: Check Sed	for regenerat eration is domi 2015 4.8 winter and lea for adequate	ion at appropriate inte inated by beech and 6112 - Lowland Aspen ave felled trees on site	Low Density Log	of hard o very lit	wood specie	es is desirable, ir r basswood, con	nsider converting to o	open habitat or red pine 6112 - Lowland	Cmpt. Review
Comn Next Steps Propos Start D 95 95 Presc Specs Other Comn Next Steps Propos	nents: Check regend Sed Date: 10/01/2 61007095- habitat cut ription Cut in S: nents: Check Sed	for regenerat eration is domi 2015 4.8 winter and lea for adequate 2015	ion at appropriate inte inated by beech and 6112 - Lowland Aspen ave felled trees on site	Low Density Log	of hard o very lit	wood specie	es is desirable, ir r basswood, con	nsider converting to o	open habitat or red pine 6112 - Lowland	Cmpt. Review
Comn Next Steps Propos Start D 95 Presc Specs Other Comn Next Steps Start D 100	nents: Check sed Date: 10/01/2 61007095- habitat cut ription Cut in check sed Date: 10/01/2 61007100-cu	for regenerat eration is domi 2015 4.8 winter and lea for adequate 2015 t 2.8	ion at appropriate inte inated by beech and 6112 - Lowland Aspen ave felled trees on site aspen regeneration a 4110 - Sugar Maple	Ervals. A mix ironwood, with Low Density Log e. At appropriate High Density Log	of hard very lit 50 interva	wood specie ttle maple of ls. 81-110	es is desirable, ir r basswood, con Harvest Harvest	Clearcut with Reserves	open habitat or red pine 6112 - Lowland Aspen	Cmpt. Review Proposal
Comn Next Steps Propos Start D 95 95 Presc Specs Other Comn Next Steps Start D 100 Presc	nents: Check regend Sed Date: 10/01/2 61007095- habitat cut ription Cut in Check Sed Date: 10/01/2 61007100-cu ription Cleard Standi	for regenerat eration is domi 2015 4.8 winter and lea for adequate 2015 t 2.8 ut to a 2" dbh	ion at appropriate inte inated by beech and 6112 - Lowland Aspen ave felled trees on site aspen regeneration a 4110 - Sugar Maple Association	ervals. A mix ironwood, with Low Density Log e. at appropriate High Density Log I hardwoods.	of hard very lit 50 interva	wood specie ttle maple of ls. 81-110	es is desirable, ir r basswood, con Harvest Harvest	Clearcut with Reserves	open habitat or red pine 6112 - Lowland Aspen	Cmpt. Review Proposal
Comn Next Steps Propos Start D 95 Presc Specs Other Comn Next Steps Start D 100 Presc Specs Other Comn	nents: Check sed Date: 10/01/2 61007095- habitat cut ription Cut in s: Check sed Date: 10/01/2 61007100-cu ription Cleard S: Standi nents: Check	for regenerat eration is domi 2015 4.8 winter and lea for adequate 2015 t 2.8 ut to a 2" dbh ng dead/dying for regenerat	ion at appropriate inte inated by beech and 6112 - Lowland Aspen ave felled trees on site aspen regeneration a 4110 - Sugar Maple Association limit; retain scattered g ash will serve as sna	ervals. A mix ironwood, with Low Density Log e. at appropriate High Density Log I hardwoods. ags.	of hard very lit 50 interva 103 Create	wood specie ttle maple of ls. 81-110 some CWE	es is desirable, ir r basswood, con Harvest Harvest	Clearcut with Reserves Clearcut with Reserves operations.	open habitat or red pine 6112 - Lowland Aspen	Cmpt. Review Proposal

Report 3 -- Treatments Prescribed

S t		Traverse (City Mgt. Unit	Repo			nents Prescrik iting Factor	bed	Compartment: 007 Year of Entry 2016	DIR NATURAL PRODUCT
a n d	Treatment Name	Acres	CoverType	Size Density	Stand Age	BA Range	Treatment Type	Treatment Method	Cover Type Objective	Approval Status
46	ash salvage- north	104.2	4119 - Mixed Northern Hardwoods	High Density Log	87	81-110	Harvest	Single Tree Selection	4110 - Sugar Maple Association	Fld. Tr. Bdy.
Presci Specs		all ash. Add	d spec to leave obviou	us cavity trees	S.					
<u>Other</u> Comm	nents:									
<u>Next</u> Steps:	None.									
<u>Propos</u> Start D)12								
47	61007047- Cut_Plant	6.8	4119 - Mixed Northern Hardwoods	High Density Log	87	81-110	Tree Planting	Unspecified	4110 - Sugar Maple Association	Fld. Tr. Bdy.
Presci Specs										
<u>Other</u> Comm		TLW: large,	older hardwoods. St	teeper slopes	in place	es.				
<u>Next</u> <u>Steps</u> :	Timothy	/Webb:03/		ollow-up if pc	ssible w	ith WP un	derplanting. This w	vill likely be a low	lock if feasible, and/or wh priority FTP, given limited See FTP #C-61-574.	
<u>Propos</u> <u>Start D</u>)11								
52	61007052- Cut_Plant	39.4	4110 - Sugar Maple Association	Medium Density Log	98	51-80	Tree Planting	Hand Plant	4110 - Sugar Maple Association	Fld. Tr. Bdy.
Presci Specs										
<u>Other</u> Comm										
<u>Next</u> <u>Steps</u> :	Timothy	/ Webb : 03/		ollow-up if pc	ssible w	ith WP un	derplanting. This w	vill likely be a low	lock if feasible, and/or wh priority FTP, given limiteo See FTP #C-61-574.	
<u>Propos</u> <u>Start D</u>)11			-	,				
	Total Treatme	nt								

Total Treatment 414.8 Acreage Proposed:

S t		Traverse C	City Mgt. Unit	Repor			ents Prescribe Condition	d	Compartment: 007 Year of Entry 2016	TOP NATURAL WILLOUNDCOM
a n d	Treatment Name	Acres	CoverType	Size Density	Stand Age	BA Range	Treatment Type	Treatment Method	Cover Type Objective	Approval Status
16	61007016-cut	10.3	4130 - Aspen	High Density Log	59 I	81-110	Harvest	Clearcut with Reserves	413 - Aspen	Cmpt. Review Proposal
Presc Spece			and maple; cut all Bl nd is insufficient.	⁼ >5" dbh, lea	ive all sr	naller BF a	as much as possible	. May need an ur	cut buffer adjacent to	stream valley if
<u>Other</u> Comr		ly viable acce	ss is across private l	and. Winter s	shortwoo	od harvest	may be best to prev	vent rutting and to	provide deer browse fr	om slash.
<u>Next</u> Steps		ck stand post- stump sprouts		tion success.	Stand s	should reg	enerate adequately	with aspen sprout	s, balsam fir volunteers	s, and some red
Propo Start		2015								
Limitir	ng Factor	2B: l	Jnknown if access th	rough adjace	nt lando	wner(s) is	possible			
23	61007023- habitat cut	15.7	6112 - Lowland Aspen	Medium Density Pole	45		Harvest	Clearcut with Reserves	6112 - Lowland Aspen	Cmpt. Review Proposal
Presc Spece		pen and balsa s standing.	ım fir >5" dbh, prefer	ably in winter	, to provi	ide browse	e from tree tops as v	vell as future root	sprouts. Leave fir <5"	and all other
<u>Other</u> Comr	nent: limited)								nt to an adjacent poten e, cut non-commercial	
<u>Next</u> Steps		for expected	aspen/fir regeneratio	n at appropria	ate interv	vals.				
Propo Start		2015								
Limitir	ng Factor	2B: l	Jnknown if access th	rough adjace	nt lando	wner(s) is	possible			
Ad	Total Treatmo creage Propos		0							

Compartment 007 Year of Entry 2016

Tim Webb : Examiner

Availability for Management

Total	Acres	Acres	D	omina	nt Site	e Con	dition	s		
Acres	Available	Not Available		Un	No	4A	ЗJ	3B	2G	2B
121	113	8	Aspen		82	1	8			30
205	0	205	Cedar		0			205	0	
100	59	41	Lowland Aspen/Balsam Poplar		17			41		42
242	10	233	Lowland Conifers		10			167	66	
58	11	47	Lowland Deciduous					41	6	11
49		49	Lowland Mixed Forest						49	
921	794	127	Northern Hardwood	3	794			125		
44		44	Paper Birch					22	22	
91	90	0	Red Pine	0	90					
538		538	Tamarack					448	91	
2,370	1,077	1,293	Total Forested Acres	3	993	1	8	1,047	235	83
	45%	55%	Relative Percent		-	-	-	-		-

*Due to limitations in the current Site Conditions Analysis tool, all nonforested acres are considered available. Future development will enable analysis of nonforested types.

	Dominant Site Cond Availability	Dominant Site Condition	Acres	Other Site Condition	Other Site Condition	Other Site Condition	Other Site Condition
002	Not Available	3B: Threatened, endangered, and special concern species/communities	103	3A: Potential old growth / biodiversity	2B: Unknown if access through adjacent landowner(s) is possible	2F: Too steep	
C	Comments:						
F	Parts of stand too st	teep or across wet draws. Th	nis area o	could be nominated as a S	SCA.		
003	Not Available	2G: Too wet (sensitive soils, does not include access issues)	41	3H: Deer Wintering Areas			
C	Comments:						
c	edar swamp						

		e City Mgt. Unit Webb :Examiner		Report 5 – Site Co	nditions	Compartment 007 Year of Entry 2016
005	Not Available	3B: Threatened, endangered, and special concern species/communities	13	2G: Too wet (sensitive soils, does not include access issues)	4A: No merchantable products (see product standards)	
-	omments: INFI listed elemen	t occurrence: northern fen con	nmunity			
007	Available	4A: No merchantable products (see product standards)	1			
-	omments: ess than 1 acre of	state timber with difficult oper	ability.			
009	Not Available	2G: Too wet (sensitive soils, does not include access issues)	288	3J: Water quality / BMPs (stream, river, or lake)	5D: Unproductive Forest Land	3H: Deer Wintering Areas
	comments: rea includes exter	nsive lowland conifer blowdow	n stands	s, streams/rivers, lowland	brushlands, some floating l	bog.
011	Not Available	3J: Water quality / BMPs (stream, river, or lake)	8	3B: Threatened, endangered, and special concern species/communities		
S	comments: tream crosses SE b be avoided.	corner of stand, plus several of	ditches/	natural drainages within s	tand, making operability ex	tremely difficult if rutting/water quality issues are
012	Not Available	2G: Too wet (sensitive soils, does not include access issues)	6	2B: Unknown if access through adjacent landowner(s) is possible	3J: Water quality / BMPs (stream, river, or lake)	2I: Survey needed
	omments: mall, land-locked	lowland parcel on Little Platte	Lake.			

		e City Mgt. Unit Webb :Examiner		Report 5 – Site Cor	nditions	Compartment 007 Year of Entry 2016
013	Not Available	3B: Threatened, endangered, and special concern species/communities	2	2G: Too wet (sensitive soils, does not include access issues)	4A: No merchantable products (see product standards)	
-	omments: INFI listed elemen	t occurrence: northern fen con	nmunity			
014	Available	2B: Unknown if access through adjacent landowner(s) is possible	19			
E		ss is attainable across private uffer. Access from north or sou				t should probably be left alone, as well as a
015	Not Available	3B: Threatened, endangered, and special concern species/communities	2	2G: Too wet (sensitive soils, does not include access issues)	4A: No merchantable products (see product standards)	
-	omments: INFI listed elemen	t occurrence: northern fen com	nmunity			
016	Not Available	2G: Too wet (sensitive soils, does not include access issues)	2	3J: Water quality / BMPs (stream, river, or lake)	3H: Deer Wintering Areas	3B: Threatened, endangered, and special concern species/communities
	omments: treamside - riparia	an.				
017	Not Available	3J: Water quality / BMPs (stream, river, or lake)	5	4A: No merchantable products (see product standards)		
	omments: bodplain of N. Bra	nch Platte River				

018 N	Not Available					Compartment 007 Year of Entry 2016	
		3B: Threatened, endangered, and special concern species/communities	1,002	2G: Too wet (sensitive soils, does not include access issues)	3H: Deer Wintering Areas	3J: Water quality / BMPs (stream, river, or lake)	
	nments: FI lists this area	as an element occurrence: rid	ch conife	er swamp community.			
019	Available	2B: Unknown if access through adjacent landowner(s) is possible	38				
Com	nments:						
)26 N	Not Available	3B: Threatened, endangered, and special concern species/communities	10	3L: Other wildlife concerns			
Com	nments:						
)27 N	Not Available	2G: Too wet (sensitive soils, does not include access issues)	5				
Com	nments:						
)28	Available	2B: Unknown if access through adjacent landowner(s) is possible	12				
Com	nments:						

	Traverse City Mgt. Unit Tim Webb :Examiner			Report 5 – Site Conditions	Compartment 007 Year of Entry 2016
029	Available	2B: Unknown if access through adjacent landowner(s) is possible	16	3B: Threatened, endangered, and special concern species/communities	
	mments: rt of a proposed	d SCA focused on a MNFI-listed	l rich co	nifer swamp. However, cutting is proposed he	ere to enhance winter deer habitat in this locally

important deer yarding area.



Report 6 – PROPOSED SPECIAL CONSERVATION AREA* (SCA) DETAILS

* This is a partial list of SCAs for this compartment. Not included are those areas identified under other Department initiatives (Natural Rivers, Deer Wintering Areas, etc.). Those will be identified in separate, future map and report products.

SCA Name	SCA Category	Detail Type	Recommendation	Acres
Walters Loop	Habitat Areas or Corridors	Other Habitat Area	SCA	143.7
Comments				
	due to difficult management access ure habitat values. Habitat-related			ies of
Deadstream Swamp	Habitat Areas or Corridors	Other Habitat Area	SCA	1340.8
Comments				

Proposed for SCA status, coincident MNFI EOs. Poor access and low timber productivity. Wildlife depends on this area for winter cover. This SCA should be left unmanaged beyond habitat improvement, exotic species control, and improved recreational access

Compartment: 007 Year of Entry 2016



Report 7 – EXISTING SPECIAL CONSERVATION AREA DETAILS

* This is a list of SCA's for this compartment along with a 1/4 mile buffer surrounding the compartment. Refer to the Special Conservation Area Map for locations of the below listed Conservation Areas.

Conservatio Area	on Type	Description	ERA = Ecological Reference Area HCVA = High Conservation Value Area SCA = Special Conservation Area
SCA	Archaeological Site	An aquatic or terrestrial area of the State that contains physica sites of cultural and historical significance that may occur upon bottomlands. They include thousands of Native American settle and British outposts, nineteenth century logging camps, mines the Great Lakes, there are shipwrecks and other remains docu be identified by Natural heritage data from the State Historic Pu this compartment will be implemented in such a manner as to the sensitive nature of this information, no further detail about	terrestrial areas and Great Lakes ements and burial sites, as well as French s and homesteads. Beneath the waters of imenting the maritime trade. Such sites may reservation Office. Proposed treatments in maintain the integrity of these sites. Due to
SCA	Cold Water Lake	A coldwater lake has temperature and dissolved oxygen condit stocked trout populations and those of other coldwater fish spe conditions for coldwater fishes may occur in Michigan lakes if t groundwater inflows, or are located in colder (northern) areas of Director's action and designated as trout resources by Fisherie	ecies to persist from year to year. Suitable hey are relatively deep, have substantial of the state. Such lakes are established by
SCA	Cold Water Stream	A coldwater stream has temperature and dissolved oxygen cor stocked trout populations and those of other coldwater fish spe year to year. Coldwater streams in Michigan typically provide th contributions of groundwater to their stream flows. Such stream designated as trout resources by Fisheries Order 210.	ecies (e.g., slimy sculpin) to persist from nese conditions due to substantial
SCA	Riparian Area	A transitional area between aquatic and terrestrial ecosystems influences the aquatic ecosystem and vice-versa. Because of t streams and open water wetlands, riparian areas harbor a high communities are ecologically and socially significant in their eff as aesthetics, habitat, bank stability, timber production, and the	the unique conditions adjacent to lakes, n diversity of plants and wildlife. Riparian fects on water quality and quantity, as well

S t	Traverse Cit	y Mgt. Unit		Report 8 –	Forested	Stands Compartment: 007 Year of Entry: 2016
a n d	Level 4 Cover Type	Size Density	Acres	Stand Age	BA Range	General Comments:
1	6128 - Lowland Coniferous, Mixed Deciduous	Medium Density Pole	5.5	Uneven Age		Lots blowdown; doghair BF saplings. Tried coring a WP and WC both punky cores and tight rings, but both well over 100, probably 125+ yrs. old.
3	6128 - Lowland Coniferous, Mixed Deciduous	Low Density Pole	16.6	Uneven Age		Blowdown swamp w/remnant WP/RM/et al., thick BF regen and BA, a few WC/BS/EH. BF sapling age may reflect blowdown date.
4	6121 - Tamarack	Medium Density Pole	16.3	85		mixed saplings include black ash, paper birch, red maple
6	6112 - Lowland Aspen	High Density Pole	26.6	38		A few old remnant basswood, b. ash, hemlock along with cedar among A/BF regen from past cut.
7	6116 - Lowland Birch	Medium Density	22.4	37		
9	6123 - Lowland Fir	Medium Density	66.7	Uneven Age		Formerly understory cedar now share canopy w/BF saplings after blowdown/regen event.
10	6113 - Lowland Maple	Medium Density Log	10.8	Uneven Age	51-80	Some CWD; overmature aspen, a few hemlock, paper birch, yellow birch, cherry & basswood. Deer wintering area.
12	4130 - Aspen	High Density Pole	18.5	42		Ridge and valley, very hilly. Traces of hemlock, red oak, cherry, and yellow birch.
16	4130 - Aspen	High Density Log	11.7	59	81-110	Hummocky, puddles in places. Natural opening SW corner w/AO, CC, filling in with BF. Some of the aspen is bigtooth. Three large white pines are near the river.
18	4130 - Aspen	High Density Pole	16.2	42		Some conks on aspen. Some ash, sugar maple, paper birch, elm and yellow birch, but not 2 % of any of these. A little older aspen patch on south end. Year of origin per OI: 1971 north end, 1957 south end. Misc. subcanopy conifers are cedar, hemlock, fir, and white pine.
20	6120 - Lowland Cedar	Medium Density Log	9.8	135		
21	6132 - Mixed Lowland Forest with Cedar	High Density Log	40.9	91	111-140	Lots of poison ivy. Some big quaking aspen. Occassional black cherry.
22	4112 - Maple, Beech, Cherry Association	Medium Density Log	92.9	83	51-80	Trace of YB. Some cavity trees. Some big aspen, beech. Scattered regen pockets. Trace of BC and WA.
23	6112 - Lowland Aspen	Medium Density Pole	33.4	45		 Standing dead ash, elm. Fir understory is denser in the west end of the stand. There is a patch of more concentrated hardwoods/less aspen in the northeast part of the stand. Aspen age varies from mid-30s to mid-40s because of extended cutting period in the stand from 1969-1977.

S t	Traverse City	/ Mgt. Unit		Report 8 –	Forested	Stands Compartment: 007 Year of Entry: 2016
a n d	Level 4 Cover Type	Size Density	Acres	Stand Age	BA Range	General Comments:
25	4130 - Aspen	Medium Density Log	1.2	60		aspen age estimated from difficult ring count
		20110169 209				stand includes cleared right of way for county road
27	4112 - Maple, Beech, Cherry Association	Medium Density Log	17.4	85	51-80	Trace of YB, BC.
28	6119 - Mixed Lowland Deciduous Forest	Low Density Log	12.8	95		This is a dying stand of mature black ash. Some of the ash are still alive, or have dead tops & stem sprouting. Stand may be essentially non-forested in a year or two. Trace amounts of paper birch, cedar, and q. aspen present.
29	4130 - Aspen	Medium Density Log	8.2	54		Traces of ash, basswood, yellow birch, elm, black cherry.
30	6128 - Lowland Coniferous, Mixed Deciduous	Low Density Sapling	103.8	35		sparse mixed regen in old blowdown, some remnant cedars
31	4115 - Y.Birch, Hemlock NH	High Density Log	11.5	Uneven Age	171-200	"Upland', but hummocky, high water table. Very little seedlings, saplings. Hemlock age estimated from ring count. Deer yard.
33	6117 - Lowland Deciduous, Mixed Coniferous	Low Density Log	28.0	Uneven Age		Some winter deer use. Lots of blowdown. Scattererd old white pine. Good mixed regeneration in open gaps; mixed conifer saplings includes hemlock, cedar, white pine, black spruce. 2004 comments: Much of type is on slight ridges in swamp. Variable type, but large old RM throughout.
34	4110 - Sugar Maple Association	Medium Density Log	125.7	108	81-110	Trace of hemlock near road; also scattered elm, bigtooth aspen.
35	6121 - Tamarack	Low Density Pole	37.7	Uneven Age		Pitcher plant, labrador tea, leatherleaf. Floating bog. Patches of phragmites. May be some poison sumac, but unsure of ID.
38	4116 - Mixed N. Hardwood - Aspen	Medium Density Pole	4.0	58	1-50	1 red oak log. Scattered log sized trees but mostly M regen.
39	6112 - Lowland Aspen	Low Density Pole	11.6	59		Standing dead/dying ash throughout. Age is from older/larger aspen; there are smaller/younger aspen present which spread from the original clones to fill adjacent open areas. Mixed shrubs include honeysuckle, red osier dogwood, high-bush cranberry, hawthorn, and some autumn olive. Scattered cedar, fir. Red maple is mostly in the west end.
40	6112 - Lowland Aspen	High Density Sapling	23.2	32		May be partly old habitat cut. BF seedlings. Some patches WC seedlings. Lots of CWD. A few elm.
42	4112 - Maple, Beech, Cherry Association	High Density Log	4.1	Uneven Age	171-200	High water table, numerous depressions/puddles. Some CWD. The 3% for yellow birch includes cherry, beech, paper birch, and red oak. Small clearing with some concrete foundation, old outhouse pad, old utility pole (former park??). Garlic mustard is encroaching from the adjacent private land to the northwest.

S t	Traverse Cit	y Mgt. Unit		Report 8 –	Forested	Stands Compartment: 007 Year of Entry: 2016
a n d	Level 4 Cover Type	Size Density	Acres	Stand Age	BA Range	General Comments:
44	4110 - Sugar Maple Association	High Density Pole	3.1	48	1-50	Multiple dead and live apple trees. Lilac hedge. Stand has many dead or dying white ash (these are not included in the stand BA).
45	6121 - Tamarack	Low Density Pole	40.6	115		2014: viewed/updated from roadside. Phragmites along the road. Some Michigan holly. 2004 comments: Boggy. Numerous WC seedlings 1-5'. Dense rings on tamarack - hard to count accurately. Some poison sumac.
46	4111 - S.Maple, Hard Mast Association	Medium Density Log	389.0	103	81-110	North 1/2, m/l north of loop road, was select harvested 5/08 through 3/10; some live ash remaining as of 12/13, but not expected to live much longer. South 1/2: salvage sales in 2013- 2014 to remove all ash; south 1/3 of sale area done Dec. 2013, north 2/3 pending harvest. Canopy includes small numbers of cherry, hemlock, ironwood, & elm trees.
47	4119 - Mixed Northern Hardwoods	High Density Log	0.9	87	81-110	Low & wet along the road and powerline R.O.W.
48	4136 - Aspen, Mixed Conifer	High Density Pole	5.9	44		Heavy winter deer use. Several old white pines.
49	6121 - Tamarack	Medium Density Pole	357.1	82		Light blowdown. A few witches brooms on BS. Some WP in SE part of stand. Scattered paper birch, poison sumac, winterberry, black spruce and cedar seedlings. Poor winter cover; no deer sign.
50	42110 - Planted Red Pine	High Density Pole	8.5	45	171-200	Row-thinned summer 2008.
51	4130 - Aspen	High Density Log	6.5	56		Trace of AB, BC, WA.
52	4110 - Sugar Maple Association	Medium Density Log	46.5	98	51-80	Traces of BC, IW, Bass, YB, QA.
53	4110 - Sugar Maple Association	High Density Pole	4.2	45	1-50	Hardwood regen poles and saps with occassional log. Stand has many dead or dying white ash (these are not included in the stand BA).
54	4110 - Sugar Maple Association	Medium Density Pole	3.6	53	51-80	Lots of SM saplings into canopy. Scattered old apple trees, black cherry poles, autumn olive. Stand has many dead or dying white ash (these are not included in the stand BA).
56	6132 - Mixed Lowland Forest with Cedar	High Density Log	8.1	110	81-110	Dead ash; scattered cedar & hemlock seedlings. 2004: age approximated from poor ring count.
58	6120 - Lowland Cedar	Low Density Pole	36.6	Uneven Age		moderate blowdown WC and BA have dead tops
59	42110 - Planted Red Pine	High Density Log	4.3	52	171-200	1/2 acre grassy opening in SE corner. Austrian pine component is adjacent to the road on the bank.

S t	Traverse City	y Mgt. Unit		Report 8 –	Forested	Stands Compartment: 007 Year of Entry: 2016
a n d	Level 4 Cover Type	Size Density	Acres	Stand Age	BA Range	General Comments:
63	42110 - Planted Red Pine	High Density Pole	16.7	45	141-170	Thinned summer 2008. Stand has a 0.8 acre block of very poor quality hybrid pine (Austrian x Japanese red) toward the south end with a thick hardwood understory. Mean of 6 BA plots = 152. Several bent/broken trees from winter storm damage; also some old weeviling and porcupine damage in places. Small strip of old sugar maple along north edge of stand. The SM understory is patchy, mostly under the Austrian pine.
64	4112 - Maple, Beech, Cherry Association	High Density Log	10.4	102	111-140	Trace amounts of red oak, basswood. Numerous standing dead white ash. Stand is on lower slope of a large hardwood area.
65	6121 - Tamarack	Medium Density Pole	18.1	92		Labrador tea, skunk cabbage, scattered black spruce poles. Phragmites along road.
66	6121 - Tamarack	Low Density Log	5.5	99		
67	4130 - Aspen	Medium Density	30.8	15		Many semi-open patches. No snags/residuals from previous harvest. Mixed deciduous saplings = cherry, ironwood, ash.
70	6117 - Lowland Deciduous, Mixed Coniferous	Low Density Log	4.5	76	1-50	Small openings with cattails. Much of the standing timber is dead or dying, especially ash. Mixed deciduous regen. includes beech, yellow birch & ironwood.
72	4130 - Aspen	Medium Density	2.7	11		
73	6120 - Lowland Cedar	Low Density Pole	53.2	97		Standing dead black ash poles; canopy changed to more cedar dominance with a lower canopy closure than in 2004 survey because of ash die-off. 2004 comments: Some blowdown. Skunk cabbage. Alder thick in canopy gaps.
76	4110 - Sugar Maple Association	Medium Density Pole	5.4	46	1-50	This is an old field, with scattered dead fruit trees, succeeding to hardwoods; has a mix of dense maple regeneration and open patches, with a row of mature, planted sugar maple along both sides of the road. Standing dead ash. Mixed red pine and Scotch pine saplings and poles.
77	6120 - Lowland Cedar	Medium Density Log	12.1	137		Lots of skunk cabbage. Much blowdown.
78	42110 - Planted Red Pine	High Density Log	61.2	54	171-200	Stand was thinned in 1998 according to OIPC. TSC-8-96. Stand has some old sugar maple along north edge and some scattered black and pin cherry.
79	6120 - Lowland Cedar	Medium Density Log	18.2	94		Standing dead, dying ash; canopy giving way to cedar. Alder pockets along the river. 2004 comments: Lots of blowdown. Some very large WC in patches.
80	6120 - Lowland Cedar	Low Density Pole	7.3	Uneven Age		lots blowdown; skunk cabbage

S t	Traverse City	Mgt. Unit		Report 8 –	Forested	Stands Compartment: 007 Year of Entry: 2016
a n d	Level 4 Cover Type	Size Density	Acres	Stand Age	BA Range	General Comments:
81	4130 - Aspen	High Density Sapling	18.6	14		Some paper birch, white ash and sugar maple saplings; scattered rubus patches. Supercanopy of remnant mature red oak. Small amount of autumn olive along west edge. Some small openings.
82	6116 - Lowland Birch	High Density Log	21.8	94		Type includes a couple stretches of alder along river. Older blowdown, not as difficult walking as other stands nearby. difficult ring count on birch best guess
83	4110 - Sugar Maple Association	Medium Density Log	8.7	92	81-110	Some of the canopy gaps are filling in with saplings and seedlings. West side has some red pine volunteer saplings.
84	4110 - Sugar Maple Association	Medium Density Log	82.2	89	51-80	Some forbs, moderate cwd, occassional snag.
87	6120 - Lowland Cedar	Medium Density Pole	67.7	95		lots of blowdown in patches
88	6121 - Tamarack	High Density Pole	63.3	91		relatively little blowdown
89	4110 - Sugar Maple Association	High Density Pole	7.0	45	51-80	Single row of mature, planted sugar maple along the road. Standing dead/dying white ash (not included in BA). Small number of black walnut trees at south end (10-12" dbh). Scotch pine is mostly in a 1/2 acre planted block in the NE part of the stand.
90	6123 - Lowland Fir	Low Density Pole	8.4	51		Standing dead/dying ash was the previous overstory; understory fir, etc. is now the overstory. Some of the ash have live stem suckers.
91	6123 - Lowland Fir	Low Density Pole	26.6	46		Standing dead/dying ash was the previous overstory; understory fir, etc. is now the overstory. Some of the ash have live stem sprouts. Scattered white pine. Some areas without conifer cover; just dead ash and brush.
92	6129 - Mixed Coniferous Lowland Forest	High Density Pole	5.3	Uneven Age		2014 reinventory from roadside observation. Standing dead ash.
95	6112 - Lowland Aspen	Low Density Log	5.0	50		Some big, wolfy open grown aspen. Aspen is in poor condition; some mortality. Standing dead/dying black ash, some with live suckers.
98	6128 - Lowland Coniferous, Mixed Deciduous	Low Density Pole	9.5	Uneven Age		Part of this stand was a past habitat cut. Small amounts of yellow birch, elm. Lots of cedar is dead or has dead tops.
99	4130 - Aspen	Medium Density	1.3	3		Stand originated from patch clearcut in 7/2010. Scattered residual sugar maple, beech, yellow birch and hemlock, mostly on steep bank along road.

S t	Traverse Cit		Report 8	– Forested	Stands Compartment: 007 Year of Entry: 2016	
a n d	Level 4 Cover Type	Size Density	Acres	Stand Age	BA Range	General Comments:
100	4110 - Sugar Maple Association	High Density Log	105.6	103	81-110	Dead/dying white ash. 2004 comments: Some aspen has shelf fungi and some are over 20" in diameter and concentrated somewhat in draws. Some slash and windfall and decent cwd. Lots of relief in topography. Moderate amount of snags.
102	6117 - Lowland Deciduous, Mixed Coniferous	High Density Log	1.7	88		Riparian area.

Report 9 – Nonforested Stands

Compartment: 007 Year of Entry: 2016



Stand	Cover Type	Acres	Managed Site	Management Priority (Objective)	General Comments:
2	6224 - Treed Bog	13.8	No	Low	Floating bog, stunted cedar. Some pitcher plant. Phragmites invading.
5	6220 - Alder/willow	4.1	No	Low	
8	6233 - Wet Meadow	7.9	No	Low	
11	6233 - Wet Meadow	5.5	No	Low	appears same as preinv. stand #7 on imagery
13	6220 - Alder/willow	2.9	No	Low	Numerous standing dead cedar, blowdown. Stream bottoms.
14	6220 - Alder/willow	6.8	No	Low	
15	6220 - Alder/willow	5.1	No	Low	Inactive beaver ponds along N. Branch Platte River. Numerous snags, down logs.
17	122 - Road/Parking Lot	0.7	No	Low	Gudemoos Rd.
19	6220 - Alder/willow	36.2	No	Low	
24	6239 - Mixed Emergent Wetland	2.1	No	Low	Old habitat cut. Numerous snags.
26	6230 - Cattail	5.3	No	Low	Mixed sparse seedlings and saplings. Lots of standing dead ash, dying b. spruce poles. Marsh marigolds.
32	122 - Road/Parking Lot	2.2	No	Low	Indian Hill Rd.
36	3102 - Grass	3.4	No	Low	
37	50 - Water	3.8	No	Low	N. Branch Platte River
41	6224 - Treed Bog	13.9	No	Low	Floating bog mat, stunted WC & T. Pitcher plant. Phragmites along the road.
43	3301 - Low Density Deciduous Trees	4.5	No	Low	Old field filling in with hardwoods.

Report 9 – Nonforested Stands

Compartment: 007 Year of Entry: 2016



					. Michigan
Stand	Cover Type	Acres	Managed Site	Management Priority (Objective)	General Comments:
57	6220 - Alder/willow	1.8	No	Low	Scattered cedar, tamarack, and black spruce seedlings. Ground cover and some of the tree/shrub cover info is from 2004 inventory.
					2004 comments: Old habitat cut - no sign of deer browsing, though abundant dogwood. Adjacent cover marginal. Unlisted plant = undentified ferns.
60	6224 - Treed Bog	5.8	No	Low	Floating bog with pitcher plant, stagnant tamarack. (Fen?)
61	122 - Road/Parking Lot	1.1	No	Low	Valley Rd.
62	6220 - Alder/willow	26.8	No	Low	skunk cabbage
68	122 - Road/Parking Lot	6.1	No	Low	Deadstream Rd.
69	6220 - Alder/willow	17.1	No	Low	Lots of skunk cabbage.
71	6220 - Alder/willow	7.3	No	Low	Viewed from across river to southwest. Very similar to preinv. stand 63 on imagery.
74	50 - Water	12.7	No	Low	Platte River and lower stretch of N. Branch Platte River
75	6220 - Alder/willow	2.9	No	Low	Viewed from across river to south.
85	3103 - Rubus-Fern	3.6	No	Low	
86	6233 - Wet Meadow	2.1	No	Low	Waterfowl loafing area along this shore. Mouth of a stream here.
93	3102 - Grass	1.0	No	Low	
94	6220 - Alder/willow	13.0	No	Low	Standing dead/dying black ash.
96	3102 - Grass	6.3	No	Low	Scattered spruce saplings, black cherry poles, dead ash. Mixed fruiting shrubs include mostly honeysuckle, plus highbush cranberry, red osier dogwood, hawthorn, autumn olive, and grape.
97	122 - Road/Parking Lot	1.0	No	Low	Platte Rd.
101	6220 - Alder/willow	7.4	No	Low	Mixed lowland conifers = WC, BF, T.