

TRAVERSE CITY FOREST MANAGEMENT UNIT COMPARTMENT REVIEW PRESENTATION

COMPARTMENT #134 ENTRY YEAR: 2013

Compartment Acreage: 2019 County: Kalkaska

Stand Examiner: Donna Hagan

Legal Description: T25N,R6W,Sec. 2-5 and T26N,R6W,Sec. 34-35

Management Goals: Wildlife intensive. East half of compartment is Kirtland's Warbler Management Area.

Soil and Topography: Grayling and Rubicon Sands, Rifle Peat

Ownership Patterns, Development, and Land Use in and Around the Compartment:

The Manistee River, a blue ribbon trout stream, borders this compartment to the north. Devil and Little Devil Creeks run along the southern border. To the east is Hanson Military Reserve land. The western border contains private holdings. Most private holdings within the compartment contain summer cottages and a few year-round residential homes, especially along the Manistee River.

Unique, Natural Features (include only non-site specific and non-sensitive information): Kirtland's Warbler

Archeological, Historical, and Cultural Features (include only non-site specific and non-sensitive information): No feature listed on HAL website.

Special Management Designations or Considerations: East side of compartment is in the Kirtland's Warbler Management Area.

Watershed and Fisheries Considerations: The Manistee River, Big Devil Creek, and Little Devil Creek flow through Compartment 134. They are all Designated Trout Streams. The Manistee River has naturally reproducing populations of brook, brown, and rainbow trout. Big Devil Creek has a naturally reproducing population of brook and brown trout. The Natural Rivers native vegetation buffer is 75', so no cutting should occur within 75' of any of the streams in the compartment or their tributaries. Also, BMPS should be followed when working in wet areas near the streams.

Wildlife Habitat Considerations:

Mineral Resource and Development Concerns and/or Restrictions: Surface sediments consist of ice-contact and glacial outwash sand and gravel and postglacial alluvium. The glacial drift thickness varies between 200 and 400 feet. Beneath the glacial drift is the Mississippian Michigan Formation. The Michigan is quarried for gypsum. Gravel pits are located in Section 4 and 34 (pit #454). Gravel potential in the compartment is considered good. This area is located two miles northwest of Garfield 8 Field. The field produces from the Devonian Richfield and the Ordovician PdC. The PdC has produced over 46 Bcf gas. Most of this compartment is leased for oil and gas development. There may be additional Devonian and Ordovician potential in the compartment.

Compt 134.doc 06/01/2011 Page 1 of 2

Vehicle Access: Good access via county roads running along Northern edge of compartment along the Manistee River, King Road and running along Southern edge of compartment, Military Road. Snowmobile Trail runs along Eastern side of compartment. Two track roads run throughout compartment and some will be closed when planting and timber sales are complete.

Survey Needs: None needed.

Recreational Facilities and Opportunities: Hunting and fishing are popular recreational activities within the area. Two access sites are available on the Manistee River along King Road. One mile of the Cranberry Lake Snowmobile Trail runs through the eastern border of the compartment.

Fire Protection: Fire management in this area is handled by the MDNR Kalkaska Field Office with assistance from Grayling DNR, local volunteer fire departments and possibly Camp Grayling National Guard. Fire units may also respond from the Roscommon DNR Office. Water access for fire suppression is good. Road access is limited and due to the Kirkland Warbler habitat on the east side of the compartment potential for large wildfire is possible. (Comments by Rod Rader, DNR Fire Supervisor, Traverse City Field Office.)

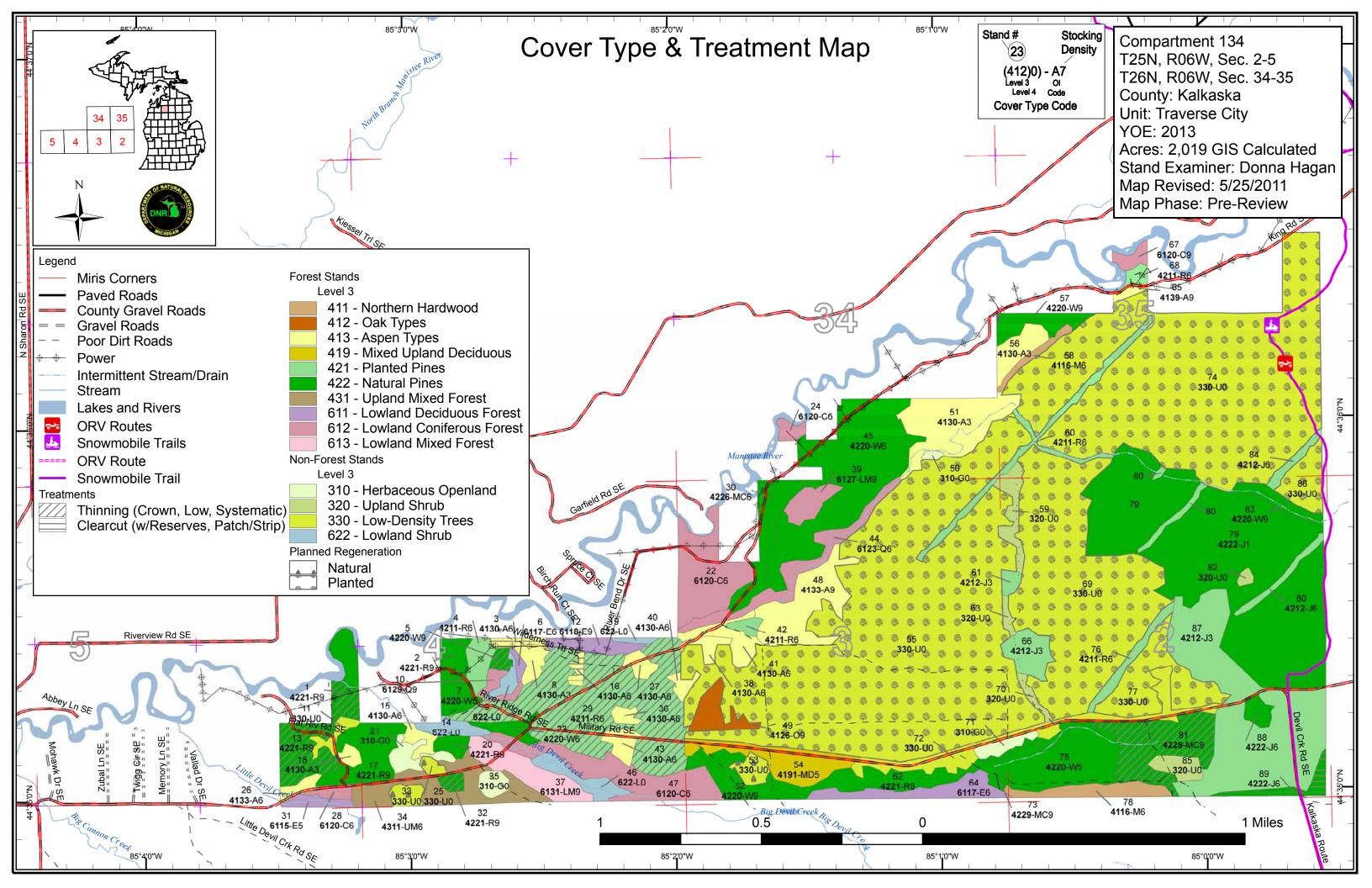
Additional Compartment Information:

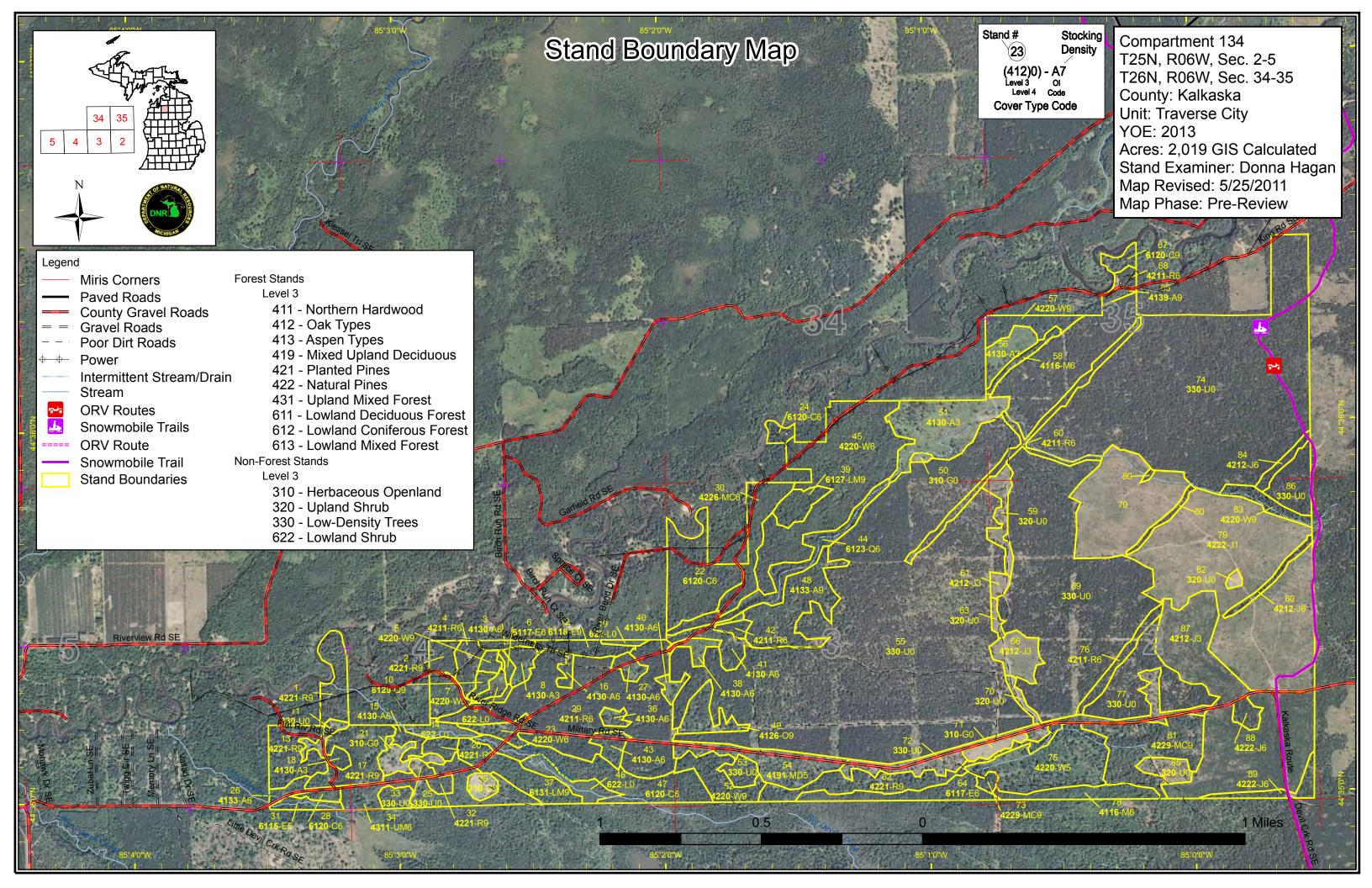
**** Cover type details, proposed treatments and stands designated as FDF are listed in the attached reports:

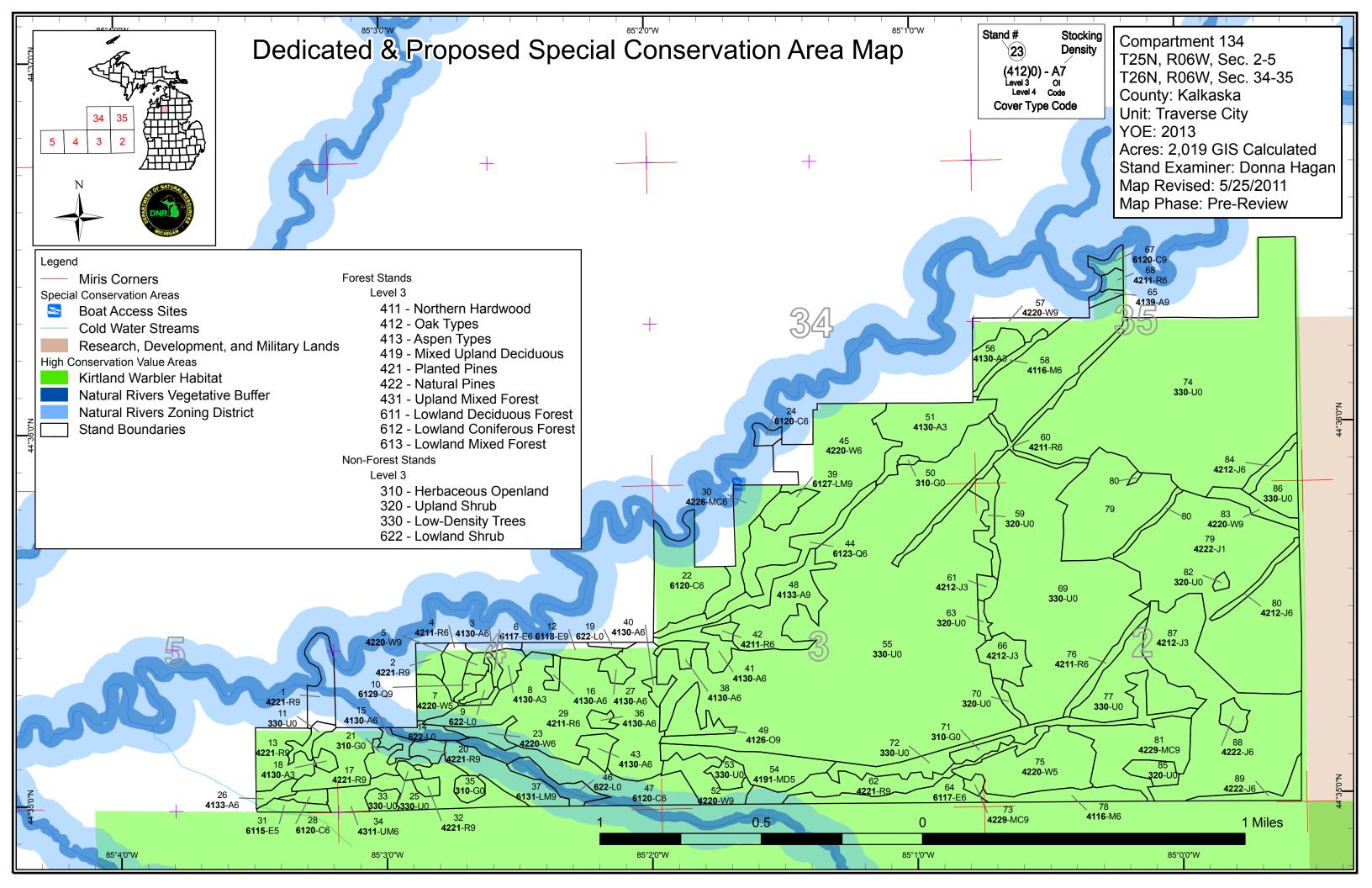
Cover Type by Age Class Cover Type by Management Objective Compartment Volume Summary Proposed Treatments – No Limiting Factors Proposed Treatments – With Limiting Factors

**** The following information is displayed on the attached compartment maps:

Base feature information, stand numbers, cover types Proposed treatments Proposed road access system Suggested potential old growth







Compartment 134 Year of Entry 2013

Traverse City Mgt. Unit

Donna Hagan: Examiner

omparument 134 Tear of Entry 20

Age Class

							Age	Class									
	/.5	A STATE OF THE STA	, s, /	0°.0°	,	\ \\\\\\\\\\\\\\\\\\\\\\\\\\\\\\\\\\\\	A LA	\$ / S	8 /	,	\$ 6 P	0.55	0,00	70,70	×	AS /	
Aspen		41	<u>/</u>	0	0	33	3	28	<u>/</u>	2	3	0				118	{
Cedar	0	0	0	0	0	0	0	0	0	65	0	3	4	0	0	71	Í
Herbaceous Openland	16	0	0	0	0	0	0	0	0	0	0	0	0	0	0	16	İ
Jack Pine	0	204	97	0	0	11	7	4	0	0	0	0	0	0	0	323	Í
Low-Density Trees	885	0	0	0	0	0	0	0	0	0	0	0	0	0	0	885	İ
Lowland Conifers	0	0	0	0	0	0	0	18	0	0	0	8	0	4	0	30	j
Lowland Deciduous	0	0	0	0	0	0	2	19	0	8	0	0	0	0	0	28	j
Lowland Mixed Forest	0	0	0	0	0	0	0	18	0	0	0	0	0	0	0	18	j
Lowland Shrub	18	0	0	0	0	0	0	0	0	0	0	0	0	0	0	18	
Mixed Upland Deciduous	0	0	0	0	0	21	0	0	0	0	0	0	0	0	0	21	
Natural Mixed Pines	0	0	0	0	0	0	0	50	0	2	0	0	0	0	0	52	
Northern Hardwood	0	0	0	0	0	11	0	4	0	0	0	0	0	0	0	15	
Oak	0	0	0	0	0	0	0	0	0	0	0	9	0	0	0	9	
Red Pine	0	0	0	0	0	128	0	12	0	73	0	0	0	0	0	214	
Upland Mixed Forest	0	0	0	0	0	26	0	0	0	0	0	0	0	0	0	26	
Upland Shrub	21	0	0	0	0	0	0	0	0	0	0	0	0	0	0	21	
White Pine	0	0	0	0	0	0	44	100	0	2	0	7	0	0	0	154	
Total	940	245	105	0	0	231	56	254	0	152	3	27	4	4	0	2019	l
						_		_									,



Table 2 – Proposed Treatment Summaries

Traverse City Mgt. Unit

Compartment 134

Year of Entry 2013

Total Compartment Acres: 2019

Acres by Treatment Type

Commercial Harvest - 168 Site Prep - 0 Tree Planting - 0 Prescribed Burn - 0 Other - 0

Habitat Cut - 0 Opening Maintenance - 0 Tree Seeding - 0 Pesticide - 0

Cover Type by Harvest Method

		Cover Type by narvest Method										
		/	in of	10 S	100 K	O LEGICAL A	Otto Otto		Se de la companya de			
Aspen		5	0	0	0	0	0	5				
Jack Pine		7	0	0	0	0	0	7				
Natural Mixed Pir	nes	0	0	0	0	33	0	33				
Red Pine		0	0	0	0	120	0	120				
White Pine		0	0	0	0	2	0	2				
	Total	12	0	0	0	156	0	168				

S t a n	Treatment	Traverse	e City Mgt. Unit Stage1			atments Pre Limiting Fact		Compartment: 134 Year of Entry 2013 Cover Type	DNR DNR DNR DNR DNR DNR DNR DNR DNR DNR
d	Name	710100	CoverType	Density	Age	Туре	Method	Objective	Status
1	61134001-Cut	5.8	42211 - Natural Red Pine, Mixed Deciduous	High Density Log	80	Harvest	Crown Thinning	42210 - Natural Red Pine	Cmpt. Review Proposal
Prese	<u>cription</u> Take ou <u>s:</u>	it aspen a	nd red maple.						
Othe Com	<u>r</u> This sta <u>ments:</u>	nd is und	er the old Consumers	s lease and is expirir	ng in 201	11. Should be go	ood to go by 2012.		
Next Step		be pocket	s of aspen and red m	naple regeneration a	ind bette	r growth in the re	ed pine.		
3	61134003-Cut	2.8	4130 - Aspen	High Density Pole	90	Harvest	Clearcut	4130 - Aspen	Cmpt. Review Proposal
Preso		arvest - lea	aving any conifers an	d white birch. Too s	small for	retention.			
Othe Com	r Stand a ments:	long priva	te property and have	signs on State land	posting	road as private.			
Next Steps	<u>3:</u>								
5	61134005-Cut	2.4	42200 - Natural White Pine	High Density Log	80	Harvest	Crown Thinning	42200 - Natural White Pine	Cmpt. Review Proposal
Preso Spec	cription Reduce s:	basal are	ea to 120 BA.						
Othe Com	<u>r</u> ments:								
Next Step	<u>3:</u>								
13	61134013-Cut	17.2	42210 - Natural Red Pine	High Density Log	80	Harvest	Crown Thinning	42210 - Natural Red Pine	Cmpt. Review Proposal
Preso Spec	•	red pine	BA down between 10	0-120 BA.					
Othe Com	<u>r</u> ments:								
Next Step									
16	61134016-Cut	2.3	4130 - Aspen	High Density Pole	40	Harvest	Clearcut	4130 - Aspen	Cmpt. Review Proposal
Preso Spec		rvest leav	ring any oak. Too sm	nall for retention.					
Othe Com	<u>r</u> ments:								
Next Step	<u>5:</u>								
29	61134029-Cut	94.8	42110 - Planted Red Pine	High Density Pole	47	Harvest	Systematic Thinning	42110 - Planted Red Pine	Cmpt. Review Proposal
Preso Spec		thinning.	Mark trees to take.						

Other Comments:

Next Steps:

s t		Traverse	e City Mgt. Unit		_	atments Pre Limiting Fact	Compartment: 134 Year of Entry 2013	DI NATURAL DI RECORDINATION DE LA CONTROL DE	
a n d	Treatment Name	Acres	Stage1 CoverType	Size Density	Stand Age	Treatment Type	Treatment Method	Cover Type Objective	Approval Status
32	61134032-Cut	2.6	42210 - Natural Red Pine	High Density Log	65	Harvest	Crown Thinning	42210 - Natural Red Pine	Cmpt. Review Proposal
Pres Spec	cription Thin doves:	wn to 100-	-110 BA.						
Othe Com	<u>r</u> ments:								
Next Step									
81	61134081-Cut	33.2	42290 - Natural Mixed Pine	High Density Log	60	Harvest	Crown Thinning	42290 - Natural Mixed Pine	Cmpt. Review Proposal
Pres Spec	<u>cription</u> Take ou <u>s:</u>	t jack pine	e and red maple.						
Othe Com	<u>r</u> A lot of ments:	old jack pi	ne present. Eastern	part of stand is in k	(irtland's	Warbler Mgt. Ar	rea.		
Next Step									
89	61134089-Cut	6.6	42220 - Natural Jack Pine	High Density Pole	55	Harvest	Clearcut	42120 - Planted Jack Pine	Cmpt. Review Proposal
Pres Spec		Mgt. area	a. Cut with compartn	nent 133.					
Othe Com	<u>r</u> ments:								

Total Treatment

Next Steps:

Acreage Proposed: 167.7

Traverse City Mgt. Unit Table 4 -- Treatments Prescribed with Compartment: 134 a Limiting Factor s Year of Entry 2013 t **Treatment Cover Type** n Treatment **Acres** Stage1 Size Stand **Treatment Approval** Name CoverType Density Method Objective Status Age Type d #Error **Prescription** Specs: <u>Other</u> Comment: <u>Next</u> Steps: Limiting Factor and No

Total Treatment Acreage Proposed:

Treatment Reason

0

s t	Traverse City Mgt. Unit			5 – Fo	orested Sta	nds Compartment: 134 Year of Entry: 2013
a n d	Level 4 Cover Type	Size Density	Acres	Stand Age	BA Range	General Comments:
1	42211 - Natural Red Pine, Mixed Deciduous	High Density Log	12.8	80	111-140	M-86 Consumers Lease. Expires in 2011.
2	42210 - Natural Red Pine	High Density Log	5.6	65	200+	Nice natural stand of red pine.
3	4130 - Aspen	High Density Pole	2.8	90		
4	42110 - Planted Red Pine	High Density Pole	6.9	47	141-170	
5	42200 - Natural White Pine	High Density Log	2.4	80	200+	
6	6117 - Lowland Deciduous, Mixed Coniferous	High Density Pole	1.5	55		
7	42200 - Natural White Pine	Medium Density Pole	8.4	59	51-80	Flat River Mix Sale # 036-05. Red and white pine and oak were left. Lots of browse.
8	4130 - Aspen	High Density Sapling	5.1	16		Section 4 Aspen Sale # 44-93.
10	6129 - Mixed Coniferous Lowland Forest	High Density Log	3.7	128		
12	6118 - Lowland Deciduous with Cedar	High Density Log	7.5	85		
13	42210 - Natural Red Pine	High Density Log	17.2	80	111-140	Nice stand!
15	4130 - Aspen	High Density Pole	3.8	40		
16	4130 - Aspen	High Density Pole	2.3	40		
17	42210 - Natural Red Pine	High Density Log	19.8	80	111-140	Flat River Mix Sale # 036-05. Red and white pine and oak were left.
18	4130 - Aspen	High Density Sapling	2.3	16		Sale # 35-93.
20	42210 - Natural Red Pine	High Density Log	3.9	65	111-140	
22	6120 - Lowland Cedar	High Density Pole	30.4	85		
23	42200 - Natural White Pine	High Density Pole	5.5	64	111-140	

s t	Traverse City Mgt. Unit			5 – Fo	orested Star	Compartment: 134 Year of Entry: 2013
a n d	Level 4 Cover Type	Size Density	Acres	Stand Age	BA Range	General Comments:
24	6120 - Lowland Cedar	High Density Pole	3.0	85		
26	4133 - Aspen, Mixed Pine	High Density Pole	3.4	55		Most of stand on side slope north side of Military Road.
27	4130 - Aspen	High Density Pole	3.8	40		
28	6120 - Lowland Cedar	High Density Pole	3.0	100		
29	42110 - Planted Red Pine	High Density Pole	94.8	47	171-200	Planted in 1963. Thinned for first time in 1995, Sale #19-93
30	42260 - Natural Pine, Mixed Deciduous	High Density Pole	17.1	60	141-170	
31	6115 - Lowland Ash	Medium Density Pole	4.3	60		Little Devil Creek flows through.
32	42210 - Natural Red Pine	High Density Log	2.6	65	171-200	
34	4311 - Pine, Aspen Mix	High Density Pole	26.5	45		
36	4130 - Aspen	High Density Pole	2.5	40		Aspen clone within pine plantation.
37	6131 - Hemlock, White Pine, Maple, Birch	High Density Log	17.8	64		
38	4130 - Aspen	High Density Pole	3.9	40		
39	6127 - Lowland Pine	High Density Log	7.6	103	200+	
40	4130 - Aspen	High Density Pole	2.7	48		
41	4130 - Aspen	High Density Pole	9.1	40		
42	42110 - Planted Red Pine	High Density Pole	2.5	47	111-140	Small stand along King Road.
43	4130 - Aspen	High Density Pole	5.1	40		Aspen stand within pine plantation.
44	6123 - Lowland Fir	High Density Pole	18.4	60		Drainage area.

s t	Traverse City Mgt. Unit			5 – Fo	orested Star	Compartment: 134 Year of Entry: 2013
a n d	Level 4 Cover Type	Size Density	Acres	Stand Age	BA Range	General Comments:
45	42200 - Natural White Pine	High Density Pole	71.7	60	171-200	
47	6120 - Lowland Cedar	High Density Pole	31.4	85		
48	4133 - Aspen, Mixed Pine	High Density Log	28.2	60		Aspen comes and goes.
49	4126 - White, Black, N. Pin Oak	High Density Log	9.4	100	81-110	
51	4130 - Aspen	High Density Sapling	32.1	4		HSB Sale #61-002-05.
52	42200 - Natural White Pine	High Density Log	13.3	65	141-170	Jack pine cut out in northeast part of stand in winter of 2009. Made that into separate stand.
54	4191 - Mixed Upland Deciduous with Conifer	Medium Density Pole	20.8	40		Mix of canopy species.
56	4130 - Aspen	High Density Sapling	8.9	4		HSB Sale #61-002-05
57	42200 - Natural White Pine	High Density Log	9.9	67	171-200	
58	4116 - Mixed N. Hardwood - Aspen	High Density Pole	3.8	65		On side slope.
60	42110 - Planted Red Pine	High Density Pole	15.1	47		Retention/leave strips.
61	42120 - Planted Jack Pine	High Density Sapling	2.5	3		
62	42210 - Natural Red Pine	High Density Log	23.5	80	111-140	
64	6117 - Lowland Deciduous, Mixed Coniferous	High Density Pole	14.5	60		
65	4139 - Aspen, Mixed Deciduous	High Density Log	2.0	85		Along King Road, Manistee River and on a slope.
66	42120 - Planted Jack Pine	High Density Sapling	10.8	3		
67	6120 - Lowland Cedar	High Density Log	3.5	110		Along Manistee River.
68	42110 - Planted Red Pine	High Density Pole	2.5	47	200+	Stand includes access site to Manistee River. Gate and driveway through this stand on state land leading to pvt. residence.

s t	Traverse City Mgt. Unit			5 – Fo	orested Sta	nds Compartment: 134 Year of Entry: 2013
a n d	Level 4 Cover Type	Size Density	Acres	Stand Age	BA Range	General Comments:
73	42290 - Natural Mixed Pine	High Density Log	1.9	80	200+	
75	42200 - Natural White Pine	Medium Density Pole	35.7	50	51-80	Sale #62-03. Cut in winter 2006. All red & white pine, oak & cedar left.
76	42110 - Planted Red Pine	High Density Pole	6.6	47		Leave strip for Kalkaska KW RPP #61-036-09
78	4116 - Mixed N. Hardwood - Aspen	High Density Pole	11.3	40		Yound stand yet.
79	42220 - Natural Jack Pine	Low Density Sapling	190.2	4		Sale #62-03. Was scheduled to be planted by Wildlife, however enough natural regeneration has occured to meet wildlife specs for KW area.
80	42120 - Planted Jack Pine	High Density Pole	7.5	48		Leave strips
81	42290 - Natural Mixed Pine	High Density Log	33.2	60	111-140	A lot of old jack pine present. Eastern part of stand is in Kirtland's Warbler Mgt. Area.
83	42200 - Natural White Pine	High Density Log	6.8	103		Drainage area.
84	42120 - Planted Jack Pine	High Density Pole	3.7	48		Leave strips
87	42120 - Planted Jack Pine	High Density Sapling	97.4	15		Sale #17-93. Seeded with jack pine in 1995.

42220 - Natural Jack

Pine

42220 - Natural Jack

Pine

88

89

High Density Pole

High Density Pole 4.1

6.6

65

55

6 - Nonforested Stands

Compartment: 134 Year of Entry: 2013



Stand	Cover Type	Acres	Managed Site	Management Priority (Objective)	General Comments:
9	6229 - Mixed lowland shrub	3.2	No	Unspecified	
11	3303 - Mixed Low Density Trees	3.8	No	Unspecified	
14	6229 - Mixed lowland shrub	5.4	No	Unspecified	
19	6229 - Mixed lowland shrub	1.4	No	Unspecified	
21	3102 - Grass	6.4	No	Unspecified	
25	3301 - Low Density Deciduous Tree	2.1	Natural Regen	Jack Pine	Sale #36-05. Cut in 2009. Originally jack pine stand. Oak was left.
33	3301 - Low Density Deciduous Tree	4.1	Natural Regen	Jack Pine	Sale #36-05. Cut in 2009. Originally jack pine stand. Oak was left.
35	3102 - Grass	4.1	Yes	High (NonForested)	Rye field
46	6229 - Mixed lowland shrub	8.3	No	Unspecified	
50	3102 - Grass	1.0	No	Unspecified	
53	3302 - Low Density Conifer Trees	5.0	Natural Regen	Aspen	Sale #36-05. Cut in 2009. Originally jack pine stand.
55	3302 - Low Density Conifer Trees	376.9	Planted	Red Pine	
59	3205 - Mixed Upland Shrub	8.7	No	Unspecified	
63	3205 - Mixed Upland Shrub	1.9	No	Unspecified	
69	3302 - Low Density Conifer Trees	147.1	Planted	Jack Pine	
70	3205 - Mixed Upland Shrub	2.5	No	Unspecified	
71	3102 - Grass	4.4	Yes	High (NonForested)	Rye field.
72	3303 - Mixed Low Density Trees	24.8	No	Unspecified	

6 - Nonforested Stands

Compartment: 134 Year of Entry: 2013



Stand	Cover Type	Acres	Managed Site	Management Priority (Objective)	General Comments:
74	3302 - Low Density Conifer Trees	278.0	Planted	Jack Pine	
77	3302 - Low Density Conifer Trees	30.7	Planted	Jack Pine	
82	3205 - Mixed Upland Shrub	1.3	No	Unspecified	
85	3205 - Mixed Upland Shrub	6.3	No	Unspecified	
86	3302 - Low Density Conifer Trees	12.6	Planted	Jack Pine	

Traverse City Mgt. Unit

Compartment: 134
Year of Entry: 2013



7 - PROPOSED SPECIAL CONSERVATION AREA* (SCA) DETAILS

* This is a partial list of SCAs for this compartment. Not included are those areas identified under other Department initiatives (Natural Rivers, Deer Wintering Areas, etc.). Those will be identified in separate, future map and report products.

Stand	SCA Type	SCA Name	Acres	Comments

OF NATURAL PROPERTY OF NAT

8 – DEDICATED CONSERVATION AREA DETAILS

* This is a list of Dedicated Biodiversity Areas for this compartment along with a 1/4 mile buffer surrounding the compartment. Refer to Dedicated Conservation Area Map for areas that the below listed Conservation Areas are located.

Conservation Area	ı Type	Description	ERA = Ecological Reference Area HCVA = High Conservation Value Area SCA = Special Conservation Area
SCA	Cold Water Stream	A coldwater stream has temperature and dissolved oxygen cond stocked trout populations and those of other coldwater fish speci year to year. Coldwater streams in Michigan typically provide the contributions of groundwater to their stream flows. Such streams designated as trout resources by Fisheries Order 210.	es (e.g., slimy sculpin) to persist from se conditions due to substantial
HCVA	Designated Critical Habitat	Critical habitat areas are established via a consultative and coop U.S. Fish and Wildlife service for the recovery of threatened and 365, Endangered Species Protection, of the Natural Resources at PA 451, and the Federal Endangered Species Act of 1973. This species plans in various stages of review. As of now only two ex Plover Habitat.	endangered species, as governed by Part and Environmental Protection Act, 1994 is an active program, with proposed
HCVA	Natural Rivers	There are two Natural Rivers datasets which are derived from sp approved distance from the river centerlines. The Natural Rivers most Natural Rivers. The Vegetative Buffer ranges from 25 to 10 and Vegetative Buffers for each Natural River see the table locat folder.	S Zoning District is a 400 foot buffer for 00 feet. To view specific Zoning Districts
SCA	Research and Military Areas	These areas provide facilities and lands specifically dedicated fo include the 5,847 acre Forest Fire Experiment Station, the 12,00 Area, the Beaver Islands Archipelago Wildlife Research Area (th High and Hog Islands, all state owned land on Beaver, South Fo. Wildlife Research Area, the 3,000 acre Hunt Creek Fisheries Re. Nursery, and over 144,000 acres of Military Lands.	0 acre Houghton Lake Wildlife Research at includes most of Garden Island, all of x and North Fox Islands), the Cusino