

# **Compartment Review Presentation**

**Cadillac Forest Management Unit** 

Compartment 89 Entry Year 2015

Acreage: 3,034

**County Missaukee** 

Management Area: Houghton Lake Wetlands

**Revision Date:** 08/16/2013

Stand Examiner: Derek Cross

**Legal Description:** 

T23N R6W, Sections 1-3,10,11,15,22

T24N R6W, Sections 35,36

# **Identified Planning Goals:**

Maintain a variety of cover types while promoting age class diversity to provide favorable habitat to a variety of game and non-game species.

# Soil and topography:

The soil series present in this Compartment are:

Lupton Muck – very poorly drained; Roscommon Mucky Sand – poorly drained; Montcalm/Graycalm Complex – well drained sand/loamy sand; Croswell Sand – moderately well drained.

The dominant topographical feature is the flat, poorly drained area of swamp that surrounds the Haymarsh Creek which bisects this Compartment. The ground is only marginally more drained in Section 15, and the southern portion of Section 10. In these areas, pine is mixed with the predominant aspen cover type. The northern portion of Section 1 and the northern most 40 acres in Section 35 are both well drained sand/loamy sand ridges, and consequently where the only northern hardwoods are located. The southern portion of Section 22 falls away topographically into the West Branch of the Muskegon River (located just south of the compartment boundary.

# Ownership Patterns, Development, and Land Use in and Around the Compartment:

The compartment and surrounding area have mixed ownerships of state and private land. Farming is the major land use around the area. Hunting and trapping are quite popular in the area. There is a large parcel of land known as the Haymarsh Hunt Club that is for sale on the northern border and has been on the market for several years. The proximity to the Haymarsh Deeryard and the undeveloped nature of these parcels make them desirable for acquisition.

# **Unique Natural Features:**

Haymarsh Creek and the surrounding area provide some unique and isolated natural wetlands for the area's wildlife, especially deer. Potamogeton Lilli and Hills Pondweed (threatened) occur in Haymarsh Creek. The proposed treatments will not negatively impact these species.

#### Archeological, Historical, and Cultural Features:

No Archeological, Historical, or Cultural Features known.

#### **Special Management Designations or Considerations:**

Haymarsh Creek Deeryard is in this compartment. Numerous habitat cuts have been conducted in inaccessible (high water table) areas. Any new roads built for timber sales in the compartment should be closed upon completion of harvests.

#### **Watershed and Fisheries Considerations:**

Haymarsh Creek Flows through Compartment 89. Haymarsh Creek is a Designated Trout Stream. Appropriate buffers to discourage beaver dams in trout streams are recommended. (R. O'Neal, 8/24/2013).

# Wildlife Habitat Considerations:

This compartment is located in the Highplains Ecosystem, Grayling Outwash Plains Subsection, LTA 5149, 5111, and 5549. Most of the compartment is represented by LTA 5149 and 5549, containing very poorly drained peat or muck soils. Historically, these areas were conifer dominated wetlands. In the other quarter of the compartment, within LTA 5111, the predominate soil is Grayling sand, a deep, excessively drained acidic soil with low natural fertility. Pre-settlement vegetation was variable but dominated by fire dependent conifer forest, e.g., jack pine, red pine/white pine, and pine or oak/pine barrens. Wildlife habitat objectives are to maintain a variety of cover types and age class diversity. Featured species of special interest are deer, golden-winged warbler, woodcock, and ruffed grouse. (E. Victory, 8/21/13)

# Mineral Resource and Development Concerns and/or Restrictions

Surface sediments consist of ice-contact and glacial outwash sand and gravel and postglacial alluvium and coarse-textured

10/04/2013 9:59:01 AM - Page 1 of 2

LEMARBEM

glacial till. The glacial drift thickness varies between 400 and 600 feet. Beneath the glacial drift are the Pennsylvanian Saginaw and Grand River Formations and the Mississippian Michigan Formation and Bayport Limestone. The Saginaw is quarried for clay/shale, the Michigan Formation for gypsum and the Bayport for limestone in other areas of the State. A gravel pit is located in Section 36 and potential is thought to be good on the uplands. East Norwich Field is located three miles to the northeast. The field has produced over 15.9 million BO and 15.7 Bcf gas from the Devonian Richfield Formation. It is in secondary recovery operations currently. There are a few oil and gas leases in the compartment. (T. Hoane, 3/6/2013).

#### **Vehicle Access:**

A forest road access plan is detailed on the compartment map. Identified are state and county roads as well as forest roads and trails under the jurisdiction of the DNR. Also indicated are forest roads and trails under the jurisdiction of the DNR that are proposed for closure. These roads were determined to be in excess of the access needs in the area, are a threat to the resources, or are a concern environmentally.

#### **Survey Needs:**

The current survey data for this compartment is sufficient for current timber management needs.

# **Recreational Facilities and Opportunities:**

There are no developed recreational faculties within this compartment, although hunting and fishing opportunities are prevalent with relatively easy access to Haymarsh Creek. (T.M/N/ 7/8/13)

#### **Fire Protection:**

Being that the area is of low swampy areas, fire access would be limited with larger suppression units. Road access on the south side of the unit is good. During dry period, mop-up of a wildfire would be a concern. Ignition causes by human influence would be limited. (B. Tower, 2013).

#### **Additional Compartment Information:**

The following reports from the Inventory are attached:

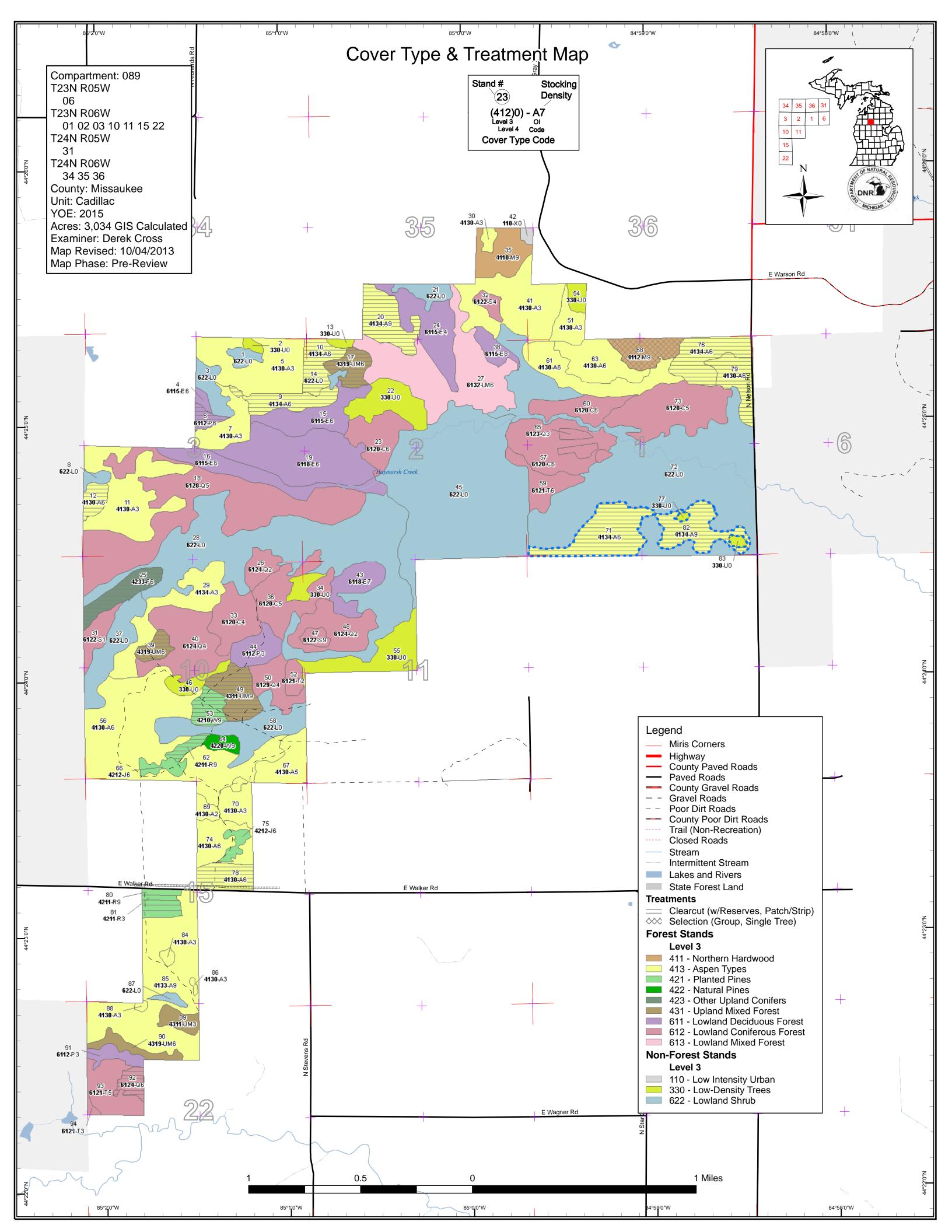
Total Acres by Cover Type and Age Class
Cover Type by Harvest Method
Proposed Treatments – No Limiting Factors
Proposed Treatments – With Limiting Factors
Stand Details (Forested and Nonforested)
Dedicated and Proposed Special Conservation Areas
Site Condition Details

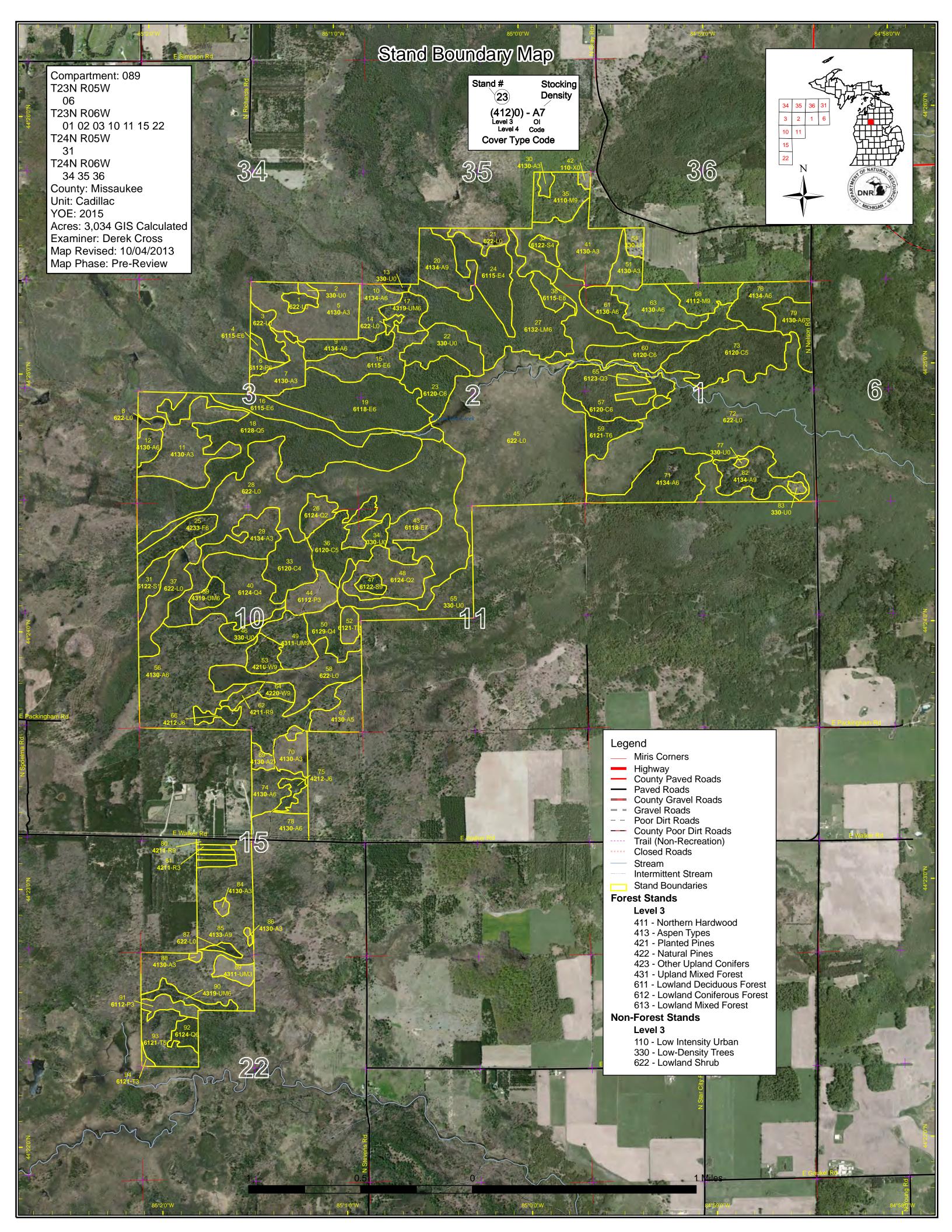
The following information is displayed, where pertinent, on the attached compartment maps:

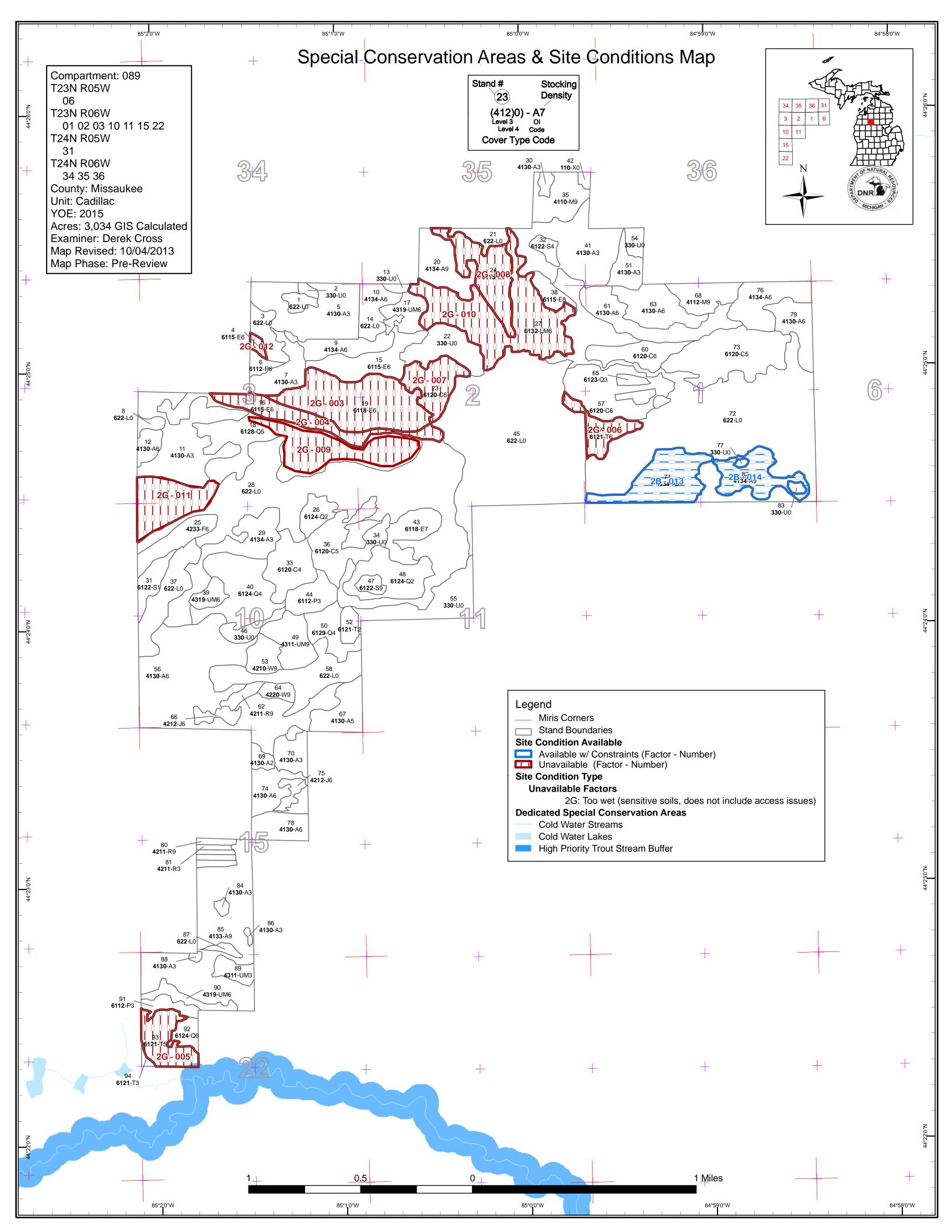
Base feature information, stand boundaries, cover types, and numbers Proposed treatments

Site condition boundaries

Details on the road access system







# Report 1 - Total Acres by Cover Type and Age Class

Cadillac Mgt. Unit

**Derek Cross: Examiner** 

Compartment 089 Year of Entry 2015



#### Age Class 11.00 M 700,709 70,79 10,0 80°. 20.25 %× Aspen Cedar Jack Pine **Low-Density Trees** Lowland Aspen/Balsam Poplar Lowland Conifers Lowland Deciduous **Lowland Mixed Forest** Lowland Shrub Lowland Spruce/Fir Northern Hardwood Red Pine Tamarack Upland Mixed Forest Upland Spruce/Fir Urban White Pine Total



# **Report 2 – Proposed Treatment Summaries**

Cadillac Mgt. Unit Year of Entry 2015

Compartment 089 **Total Compartment Acres: 3,034** 

# **Acres by Treatment Type**

Commercial Harvest - 358 Tree Planting - 20 Other - 0

Habitat Cut - 0

Opening Maintenance - 0

		Cover Type by Harvest Method										
		/ (	TO STATE OF	Secret of	N. S. S.	o de la companya della companya della companya de la companya della companya dell	OKC.		Se de la constant de			
Aspen Types		232	0	0	0	0	0	232				
Lowland Coniferous Forest		9	0	0	0	0	0	9				
Lowland Deciduous Forest		6	0	0	0	0	0	6				
Northern Hardwood		0	21	0	0	0	0	21				
Other Upland Conifers		21	0	0	0	0	0	21				
Planted Pines		20	0	0	0	0	0	20				
Upland Mixed Forest			0	0	0	0	0	49				
	Total	337	21	0	0	0	0	358				

Compartment: 089 Cadillac Mgt. Unit Report 3 -- Treatments Prescribed Year of Entry 2015 with No Limiting Factor s t а **Treatment** Acres CoverType Size BA **Treatment Treatment Cover Type** Approval n Density Range Method Objective **Status** d Name Age Type 5.9 6112 - Lowland Clearcut with 6112 - Lowland Cmpt. Review 6 63089006-Cut High 48 Harvest Aspen Density Reserves Aspen Proposal Pole Prescription Final Harvest. Frozen winter only. Grouse and Hare specs. Specs: Other Access may heve to be through private land from the north. Haymarsh hnt club Comments: <u>Next</u> Regen check Steps: <u>Proposed</u> Start Date: 10/01/2014 9 63089009-Cut 20.9 4134 - Aspen, High 59 Harvest Clearcut with 4134 - Aspen, Cmpt. Review Spruce/Fir Reserves Spruce/Fir Proposal Density Pole Prescription Leave retention along the southern edge in low areas. Inculde grouse and hare specs. Specs: Other Comments: Regen Check <u>Next</u> Steps: Proposed Start Date: 10/01/2014 10 63089010-Cut 19.7 4134 - Aspen, High 54 Harvest Clearcut with 4134 - Aspen, Cmpt. Review Spruce/Fir Density Reserves Spruce/Fir Proposal Pole Prescription Final harvest 2 inch spec. Buffer low pockets. Winter harvest only include grouse and hare spec. Specs: <u>Other</u> Do not cut cedar Comments: Next Steps: **Proposed** 10/01/2014

12 63089012-Cut 9.1 4130 - Aspen

High Density Pole

53

Harvest

Clearcut with Reserves

4134 - Aspen, Spruce/Fir

Cmpt. Review Proposal

Prescription Final harvest 2 inch spec and grouse and hare spec. Winter frozen access only.

Specs:

Start Date:

<u>Other</u>

Comments:

**Next** Steps:

Proposed

Start Date: 10/01/2014 Cadillac Mgt. Unit S t

# Report 3 -- Treatments Prescribed with No Limiting Factor

Compartment: 089 Year of Entry 2015

t					*******	IVO EIIIIII	ing ruotor		,	DNR DNR
a n d	Treatment Name	Acres	CoverType	Size Density	Stand Age	BA Range	Treatment Type	Treatment Method	Cover Type Objective	Approval Status
17	63089017-Cut	14.8	4319 - Mixed Upland Forest	High Density Pole	57		Harvest	Clearcut with Reserves	4134 - Aspen, Spruce/Fir	Cmpt. Review Proposal
Preso Spec		rvest 2 inch	spec and grouse and	d hare spec.	Winter h	narvest onl	y.			
Othe Com	r_ Access ments:	will have to	be thru haymarsh hu	int club from	the norti	h.				
Next Steps		check								
Propo Start I		14								
20	63089020-Cut	30.9	4134 - Aspen, Spruce/Fir	High Density Log	67		Harvest	Clearcut with Reserves	4134 - Aspen, Spruce/Fir	Cmpt. Review Proposal
Prese Spec		rvest 2 inch	spec and grouse and	d hare spec.						
Othe Com	<u>r</u> Interior l ments:	black ash p	ocket should be buffe	ered.						
Next Step	Regen o s:	check								
Propo Start I		14								
25	63089025-Cut	20.7	42330 - Upland Fir	High Density Pole	56	81-110	Harvest	Clearcut with Reserves	42340 - Upland Spruce/Fir	Cmpt. Review Proposal
Preso Spec		rvest 2 inch	spec frozen winter o	nly. Do not c	ut Ceda	r add grous	se and hare spec.			
Othe Com	<u>r</u> ments:									
Next Steps	<u>s:</u>									
Propo Start I		14								
39	63089039-Cut	9.2	4319 - Mixed Upland Forest	High Density Pole	44		Harvest	Clearcut with Reserves	4134 - Aspen, Spruce/Fir	Cmpt. Review Proposal
Prese Spec		arvest 2 inch	n spec and grouse an	d hare spec.						
Othe Com	<u>r</u> ments:									
Next Steps		neck								
Propo Start I		14								

Compartment: 089 Cadillac Mgt. Unit Report 3 -- Treatments Prescribed Year of Entry 2015 with No Limiting Factor s t а **Treatment** Acres CoverType Size Stand BA **Treatment Treatment Cover Type** Approval n Density Method Objective **Status** d Name Age Range Type High Clearcut with Cmpt. Review 63089049-Cut 25.1 4311 - Pine, Aspen 72 Harvest 4133 - Aspen, 49 Mixed Pine Mix Density Log Reserves Proposal Prescription Final harvest 2 inch spec include grouse and hare spec. Leave some large wolfy white pines. Specs: Other Comments: Next Steps: **Proposed** 10/01/2014 Start Date: 42100 - Planted 73 42110 - Planted 63089053-Cut 13.9 High 111-140 Harvest Clearcut Cmpt. Review 53 White Pine Density Log Red Pine Proposal Prescription Final harvest retaining super canopy white pine component. Specs: <u>Other</u> Comments: Replant to red pine Next Steps: **Proposed** 10/01/2014 Start Date: 62 63089062-Cut 6.0 42111 - Planted High 65 81-110 Harvest Clearcut 42110 - Planted Cmpt. Review Red Pine, Mixed Red Pine Proposal Density Log Deciduous Prescription Final Harvest Specs: <u>Other</u> Comments: <u>Next</u> Replant to red pine Steps: Proposed 10/01/2014 Start Date: Cmpt. Review 63089068-Cut 21.4 4112 - Maple, High 111-140 Harvest Single Tree 4112 - Maple, Beech, Cherry Density Log Selection Beech, Cherry Proposal Association Association

10/01/2014

Prescription Focus on removing Beech and ash.

Treat with stand 35 2013 yoe if possible.

check regen and treat beech sprouts accordingly.

Specs:

Other Comments:
Next

Steps: Proposed

Start Date:

Cadillac Mgt. Unit

# Report 3 -- Treatments Prescribed with No Limiting Factor

Compartment: 089 Year of Entry 2015

a n d	Treatment Name	Acres	CoverType	Size Density	Stand Age	BA Range	Treatment Type	Treatment Method	Cover Type Objective	Approval Status
76	63089076-Cut	32.2	4134 - Aspen, Spruce/Fir	High Density Pole	59		Harvest	Clearcut with Reserves	4134 - Aspen, Spruce/Fir	Cmpt. Review Proposal

Prescription Final Harvest. Winter frozen ground only with 2 inch spec. Do not cut oak, hemlock and cedar. Grouse and Hare spec.

Specs:

s

Other Comments:

<u>Next</u> Steps:

<u>Proposed</u>

Start Date: 10/01/2014

63089078-Cut

19.6

4130 - Aspen High Density

57

Harvest

Clearcut with Reserves

4130 - Aspen

Cmpt. Review Proposal

Prescription Final harvest. 2 inch spec. Retain scattered pine.

Specs:

78

Other Comments:

<u>Next</u> Steps:

Proposed

Start Date: 10/01/2014

79 63089079-Cut

22.9 4130 - Aspen

High Density Pole

Pole

47

Harvest

Clearcut with Reserves

4134 - Aspen. Spruce/Fir

Cmpt. Review Proposal

Prescription Final harvest. Winter forzen ground only with a 2 inch spec. Avoid operations in low alder areas. Grouse and Hare spec.

Specs:

<u>Other</u> Comments:

**Next** Steps:

**Proposed** 

92

10/01/2014 Start Date:

63089092-Cut

8.9 6124 - Lowland

Spruce-Fir

High Density Pole

May leave scattered multiple clups of black spruce for a seed source and to help control water table.

55 51-80 Harvest

Clearcut with Reserves

6124 - Lowland Spruce-Fir

Cmpt. Review Proposal

Prescription Final harvest stand. Do not cut cedar. Winter frozen ground only.

Specs: <u>Other</u>

Comments:

regeneration check.

**Next** 

Steps:

Proposed

10/01/2014 Start Date:

**Total Treatment** 

281.2 Acreage Proposed:

a Limiting Factor s Year of Entry 2015 t **Treatment** Acres CoverType Size Stand BA **Treatment Treatment Cover Type Approval** n Method Objective **Status** d Name Density Age Range Type 45.5 4134 - Aspen, 71 63089071-Cut High 53 Harvest Clearcut with 4134 - Aspen, Cmpt. Review Spruce/Fir Density Reserves Spruce/Fir Proposal Pole

Report 4 -- Treatments Prescribed with

Compartment: 089

Prescription Final harvest. Winter Frozen only with 2 inch spec. Access may have to be accross private to the south due to large drainage ditch along Nelson Specs:

Rd.. Avoid cedar pockets. Do not cut cedar. Grouse and hare spec.

Cadillac Mgt. Unit

Other Comment:

<u>Next</u> Steps:

Proposed

Start Date: 10/01/2014

**Limiting Factor** 2B: Unknown if access through adjacent landowner(s) is possible

Cmpt. Review 82 63089082-Cut 31.5 4134 - Aspen, High 59 Harvest Clearcut with 4134 - Aspen, Spruce/Fir Spruce/Fir Density Log Reserves Proposal

Prescription Final harvest. Winter frozen only with 2 inch spec. Access may need to be from the south and west due to drainage ditch on Nelson Rd. Grouse

Specs: and Hare spec.

Other Comment:

Next Steps:

Proposed

10/01/2014 Start Date:

**Limiting Factor** 2B: Unknown if access through adjacent landowner(s) is possible

**Total Treatment** 

77.0 **Acreage Proposed:** 

Cadillac Mgt. Unit

**Derek Cross: Examiner** 

Compartment 089 Year of Entry 2015

Availa	ability for I	<b>Vianagement</b>					
Total	Acres	Acres	D	omina	nt Site	Cond	ditions
Acres	Available	Not Available		No	2G	2B	
919	919	0	Aspen	842	0	77	
234	205	29	Cedar	205	29		
13	13		Jack Pine	13			
34	34		Lowland Aspen/Balsam Poplar	34			
289	201	88	Lowland Conifers	201	88		
225	66	159	Lowland Deciduous	66	159		1
99		99	Lowland Mixed Forest		99		
25	25		Lowland Spruce/Fir	25			
48	48		Northern Hardwood	48			
20	20		Red Pine	20			
58	9	48	Tamarack	9	48		
70	70		Upland Mixed Forest	70			
21	21		Upland Spruce/Fir	21			1
21	21		White Pine	21			1
2,074	1,650	424	Total Forested Acres	1,573	424	77	1
	80%	20%	Relative Percent		-		_

<sup>\*</sup>Due to limitations in the current Site Conditions Analysis tool, all nonforested acres are considered available. Future development will enable analysis of nonforested types.

	Dominant Site Cond Availability	Dominant Site Condition	Acres	Other Site Condition	Other Site Condition	Other Site Condition	Other Site Condition
003	Not Available	2G: Too wet (sensitive soils, does not include access issues)	81				
C	Comments:						
004	Not Available	2G: Too wet (sensitive soils, does not include access issues)	35				
(	Comments:						

# Report 5 – Site Conditions

Cadillac Mgt. Unit
Derek Cross: Examiner

Compartment 089 Year of Entry 2015

005	Not Available	2G: Too wet (sensitive soils, does not include access issues)	28	
С	omments:			
006	Not Available	2G: Too wet (sensitive soils, does not include access issues)	20	
С	omments:			
007	Not Available	2G: Too wet (sensitive soils, does not include access issues)	29	
С	omments:			
800	Not Available	2G: Too wet (sensitive soils, does not include access issues)	40	
С	omments:			
009	Not Available	2G: Too wet (sensitive soils, does not include access issues)	50	
С	omments:			
010	Not Available	2G: Too wet (sensitive soils, does not include access issues)	99	
С	omments:			

# Report 5 – Site Conditions

Derek Cross : Examiner

Cadillac Mgt. Unit

Compartment 089 Year of Entry 2015

011	Not Available	2G: Too wet (sensitive soils, does not include access issues)	39
С	omments:		
012	Not Available	2G: Too wet (sensitive soils, does not include access issues)	3
С	omments:		
013	Available	2B: Unknown if access through adjacent landowner(s) is possible	46
С	omments:		
L	ooking for access	through private	
014	Available	2B: Unknown if access through adjacent landowner(s) is possible	32
С	omments:		

Cadillac Mgt. Unit Compartment: 089

Year of Entry: 2015



# Report 6 - PROPOSED SPECIAL CONSERVATION AREA\* (SCA) DETAILS

\* This is a partial list of SCAs for this compartment. Not included are those areas identified under other Department initiatives (Natural Rivers, Deer Wintering Areas, etc.). Those will be identified in separate, future map and report products.

SCA Name	SCA Category	Detail Type	Recommendation	Acres
Comments				

Cadillac Mgt. Unit Compartment: 089

# Year of Entry 2015



# Report 7 – DEDICATED CONSERVATION AREA DETAILS

\* This is a list of Dedicated Biodiversity Areas for this compartment along with a 1/4 mile buffer surrounding the compartment. Refer to Dedicated Conservation Area Map for areas that the below listed Conservation Areas are located.

Conservati Area	on Type	Description	ERA = Ecological Reference Area HCVA = High Conservation Value Area SCA = Special Conservation Area					
SCA	Cold Water Lake	A coldwater lake has temperature and dissolved oxygen conditions that allow naturally-reproduced or stocked trout populations and those of other coldwater fish species to persist from year to year. Suitable conditions for coldwater fishes may occur in Michigan lakes if they are relatively deep, have substantial groundwater inflows, or are located in colder (northern) areas of the state. Such lakes are established by Director's action and designated as trout resources by Fisheries Order 200.						
SCA	Cold Water Stream	A coldwater stream has temperature and dissolved oxygen conditions that allow naturally-reproduced or stocked trout populations and those of other coldwater fish species (e.g., slimy sculpin) to persist from year to year. Coldwater streams in Michigan typically provide these conditions due to substantial contributions of groundwater to their stream flows. Such streams are established by Director's action and designated as trout resources by Fisheries Order 210.						
SCA	Riparian Area	A transitional area between aquatic and terrestrial ecosystems in influences the aquatic ecosystem and vice-versa. Because of the streams and open water wetlands, riparian areas harbor a high communities are ecologically and socially significant in their effects as aesthetics, habitat, bank stability, timber production, and their	e unique conditions adjacent to lakes, liversity of plants and wildlife. Riparian cts on water quality and quantity, as well					

S t	Cadilla	Cadillac Mgt. Unit			– Forested	Stands Compartment: 089 Year of Entry: 2015
a n d	Level 4 Cover Type	Size Density	Acres	Stand Age	BA Range	General Comments:
4	6115 - Lowland Ash	High Density Pole	3.0	92		Low wet black ash stand.
5	4130 - Aspen	High Density Sapling	58.8	8		Well stocked aspen regeneration stand.
6	6112 - Lowland Aspen	High Density Pole	5.9	48		Aspen dominated stand with wet pockets. Stand is slightly above water table. Balsam fir found in clumps in the overstory.
7	4130 - Aspen	High Density Sapling	23.3	16		Aspen sapling stand. Some lower/wetter areas present.
9	4134 - Aspen, Spruce/Fir	High Density Pole	20.9	59		Mixed stnad dominated by aspen and balsam fir. Southern edge of stand is somewhat wetter. Scattered large/overmature aspen throughout stand.
10	4134 - Aspen, Spruce/Fir	High Density Pole	19.7	54		Mature aspen stand with low wet pockets. Trace of black spruce.
11	4130 - Aspen	High Density Sapling	65.1	16		Young aspen stand with traces of balsam fir, paper birch, red maple, and black cherry.
12	4130 - Aspen	High Density Pole	9.1	53		Aspen stand with low density balsam fir.
15	6115 - Lowland Ash	High Density Pole	32.8	61	51-80	Low wet mixed deciduous stand. EAB present. POckets dominated by advanced regeneration.
16	6115 - Lowland Ash	High Density Pole	34.9	79	51-80	Black ash dominated stand. EAB present. Extremely wet. To wet to operate.
17	4319 - Mixed Upland Forest	High Density Pole	14.8	57		Mature aspen and balsam fir stand. Some of the larger diameter trees are breaking off. Regeneration is focused in open pockets in stand.
18	6128 - Lowland Coniferous, Mixed Deciduous	Medium Density Pole	152.1	56	51-80	Low density trees scattered throughout. Ash found in pockets.  Tag alder is thick. Slight variation in water table stand, creating variable species composition. Dominate tree species varies in some pockets.
19	6118 - Lowland Deciduous with Cedar	High Density Pole	80.7	107		Black ash and cedar dominated stand. Trees are mostly pole size with log trees scattered. Stand includes pockets that are dominated by cedar. Cedar is also evenly distributed throughout stand.
20	4134 - Aspen, Spruce/Fir	High Density Log	30.9	67		Wind event on southern end of stand, which blew over large balsam. Low wet ash in center of stand.
23	6120 - Lowland Cedar	High Density Pole	29.1	91		Cedar dominated stand. High water table, with soft organic soils.  Nice tamarack present, with poor formed cedar.

s t	Cadillad	Cadillac Mgt. Unit			– Forested	Stands Compartment: 089 Year of Entry: 2015
a n d	Level 4 Cover Type	Size Density	Acres	Stand Age	BA Range	General Comments:
24	6115 - Lowland Ash	Low Density Pole	40.1	56		Ash dominated low wet area. Stand barely makes the 25% canopy cover.
25	42330 - Upland Fir	High Density Pole	20.7	56	81-110	Balsam fir dominated stand. Larger overmature balsam falling out of stand. Access is challenging, but feasible.
26	6124 - Lowland Spruce- Fir	Medium Density	12.7	14		Lowland pocket of tamarack that was cc and is regenerating. There are approximately 800-1100 stems per acre of black spruce and tamarack about 10-15 feet tall. There is a small pocket of more mature trees bordering the west edge of the harvested portion these trees represent the 2nd age noted for the stand.
27	6132 - Mixed Lowland Forest with Cedar	High Density Pole	98.9	84		Cedar stand with high component of black ash present. EAB present.
29	4134 - Aspen, Spruce/Fir	High Density Sapling	43.5	26		Variable water table. Stand is fairly well stocked to well stocked. Alder is heavy in areas. Size and diameter of trees varies with water table.
30	4130 - Aspen	High Density Sapling	3.9	14		Young aspen stand.
31	6122 - Black Spruce	Low Density Sapling	12.9	19		Low wet mixed conifer type with scattered aspen. Small diameter due to high water table. Low density trees. Stocking on lower end of 25-50%.
32	6122 - Black Spruce	Low Density Pole	6.4	54		Small black spruce pocket with majority of the stand composed of tag alder and willow.
33	6120 - Lowland Cedar	Low Density Pole	29.9	82		There is a high component of tag alder in this stand with pockets of scrubby cedar and ash scattered throughout. The ash appears to be mostly dead and dying and is small and of no economic value. There is also a trace amount of balsam fir.
35	4110 - Sugar Maple Association	High Density Log	26.1	74	81-110	Sugar maple dominated stand.
36	6120 - Lowland Cedar	Medium Density Pole	40.6	83		Nice cedar stand with some pockets that are fairly open. there is heavy regen of balsam fir and red maple in these areas.
38	6115 - Lowland Ash	Medium Density Log	10.5	77		Ash and alder stand. EAB present.
39	4319 - Mixed Upland Forest	High Density Pole	9.2	44		Well stocked aspen and blasam fir stand. Scattered White Pine found throughout.
40	6124 - Lowland Spruce- Fir	Low Density Pole	50.4	37		Heavy alder stand with scattered trees throughout. Stand canopy closure on lower end of 25-50%.
41	4130 - Aspen	High Density Sapling	65.0	18		Young aspen stand.

s t	Cadillad	Cadillac Mgt. Unit			– Forested	Stands Compartment: 089 Year of Entry: 2015	DNR DNR		
a n d	Level 4 Cover Type	Size Density	Acres	Stand Age	BA Range	General Comments:	MICHIGAN		
43	6118 - Lowland Deciduous with Cedar	Low Density Log	22.7	57		Fairly open grown stand with alder scattered thr areas. Pockets where cedar is located are more on small rises in elevation. There is a decent amore deduction and maple filling in some of more open.	dense and rest ount of younger		
44	6112 - Lowland Aspen	High Density Sapling	18.7	14					
47	6122 - Black Spruce	High Density Log	5.6	71		Stand is a small pocket of mature black spruce. this area was once covered with large white pin multiple burnec out large stumps in this	nes there are		
48	6124 - Lowland Spruce- Fir	Medium Density	34.3	14		Average height of trees ranges between 10 an depending on species and location within t			
49	4311 - Pine, Aspen Mix	High Density Log	25.1	72		Mixed stand of pine and aspen.			
50	6129 - Mixed Coniferous Lowland Forest	Low Density Pole	20.3	62		The larger balsam Fir have died out and smaller trees are replacing them. Closer to the 25% canopy closer than 50%.			
51	4130 - Aspen	High Density Sapling	14.5	18		Young aspen stand.			
52	6121 - Tamarack	Medium Density	7.5	14		Young stand dominated by tamarac	k.		
53	42100 - Planted White Pine	High Density Log	13.9	73	111-140	Retain XXL white pine within stand if po	ssible.		
56	4130 - Aspen	High Density Pole	149.5	47		Variable stand. Stand is mainly aspen dominate planted jack pine within stand. Small pockets dom pine. Some balsam fir scattered througho	ninated by white		
57	6120 - Lowland Cedar	High Density Pole	48.4	89		Large Cedar dominated stand with a minor comp species mixed in. Balsam fir extremely thick in			
59	6121 - Tamarack	High Density Pole	20.3	88		Difficult access lots of water in the stand and bet and dry ground.	ween the stand		
60	6120 - Lowland Cedar	High Density Pole	23.3	105		Low wet area dominated by cedar. Evidance of h	igh water table.		
61	4130 - Aspen	High Density Pole	40.2	38		Mixed aspen balsam fir stand. Balsam fir dor understory.	ninates the		
62	42111 - Planted Red Pine, Mixed Deciduous	High Density Log	6.0	65	81-110	Stand was heavily thinned in the past and there component of pole size decidous tre			
63	4130 - Aspen	High Density Pole	32.8	39		Aspen dominated stand with sugar maple an advanced regeneration present.	d white ash		

S t	Cadilla	Cadillac Mgt. Unit			Forested	Stands Compartment: 089 Year of Entry: 2015
a n d	Level 4 Cover Type	Size Density	Acres	Stand Age	BA Range	General Comments:
64	42200 - Natural White Pine	High Density Log	7.0	Uneven Age	51-80	Aspen is located on the fringe bordering Alder. Small lowland pocket located in stand also.
65	6123 - Lowland Fir	High Density Sapling	10.3	19		Wildlife habitat cuts. Mixed regeneration of aspen, balsam fir, tamarack, black ash, and red maple.
66	42120 - Planted Jack Pine	High Density Pole	7.3	42		Stand will hold for 10 years.
67	4130 - Aspen	Medium Density Pole	23.9	17		Pole size aspen stand with a mixture of pine spread throughout. There are also several lowland pockets scattered throughout the stand.
68	4112 - Maple, Beech, Cherry Association	High Density Log	21.4	74	111-140	Nice mixed hardwood stand. Heavy to beech. BBD present. Trace of Hemlock and yellow birch.
69	4130 - Aspen	Medium Density	7.5	4		Aspen regen stand with scattered residual red pines. Stand was treated with an RX burn to prepare a seed bed for red pine. There are some scattered red pine seedlings but the stand has converted to aspen.
70	4130 - Aspen	High Density Sapling	15.2	15		Good looking aspen regen stand trees are 10-25 foot tall and approaching pole size.
71	4134 - Aspen, Spruce/Fir	High Density Pole	45.5	53		Grouse and hare spec
73	6120 - Lowland Cedar	Medium Density Pole	62.3	84		Cedar and ash were more concentrated in homogeneous pockets. Pockets containing ash seemed to have a higher water table.
74	4130 - Aspen	High Density Pole	24.4	47		Good looking aspen stand with pockets of scattered pine.
75	42120 - Planted Jack Pine	High Density Pole	6.1	47		3-4 stick jack pine hold for ten years.
76	4134 - Aspen, Spruce/Fir	High Density Pole	32.2	59		Trace of oak, hemlock and cedar.
78	4130 - Aspen	High Density Pole	19.6	57		Trace of red maple
79	4130 - Aspen	High Density Pole	22.9	47		There is a trace of tamarack and balsm poplar concentrated along the road edge where there is a wet ditch. There is a tag alder pocket located at the north end of the stand bordering the road.
80	42110 - Planted Red Pine	High Density Log	8.7	62	111-140	Part of a red pine/jack pine strip plantation. The jack pine was removed previously and red pine was planted where strips were removed.

s t	Cadillad		Report 8	- Forested \$	Stands Compartment: 089 Year of Entry: 2015	
a n d	Level 4 Cover Type	Size Density	Acres	Stand Age	BA Range	General Comments:
81	42110 - Planted Red Pine	High Density Sapling	5.1	16		Young red pine plantation with jack pine recruits some aspen encroaching on east end.
82	4134 - Aspen, Spruce/Fir	High Density Log	31.5	59		Variable size and density. There may be some low inclusions within the stand boundary.
84	4130 - Aspen	High Density Sapling	2.5	7		Stand has regenerated. 10-20 foot aspen regen looks good at this time.
85	4133 - Aspen, Mixed Pine	High Density Log	114.5	42		Variable quality aspen stand with scattered pine pockets.
86	4130 - Aspen	High Density Sapling	1.1	7		Stand has regenerated. Aspen regen 15-25 foot tall looks good at this time.
88	4130 - Aspen	High Density Sapling	1.3	7		Stand has regenerated. Aspen regen 15-20 foot tall some pine coming in underneath looks good at this time.
89	4311 - Pine, Aspen Mix	High Density Sapling	9.9	7		Stand has regenerated. Regenerateing jack pine with decidous mixed in. Jack pine are 5-10 foot and the aspen are 5-20 foot.  Aspen are focused in pockets.

42

17

55

62

12

81-110

51-80

51-80

4319 - Mixed Upland

Forest

6112 - Lowland Aspen

6124 - Lowland Spruce-

6121 - Tamarack

6121 - Tamarack

90

91

92

93

94

High Density

Pole

High Density

Sapling

High Density

Pole

Medium

Density Pole

High Density

Sapling

10.7

9.5

8.9

28.2

1.7

Mixed stand of aspen and balsam fir, with scattered pine and

spruce along the edges.

Aspen regeneration stand, with balsam fir and balsam poplar

mixed in.

Lowland Spruce fir tamarack stand, with a cedar domiated

inclusion. Windthrown balsam fir throughout stand.

Low wet ground. variable dominate cover type, mainly

Tamarack. Where slight elevation changes, larger trees present.

Small diameter Tamarack stand. May be small in size due to

water table.

# Report 9 - Nonforested Stands

Compartment: 089 Year of Entry: 2015



Cover Type	Acres	Managed Site	Management Priority (Objective)	General Comments:
6220 - Alder/willow	6.0	No	Unspecified	Alder/willow dominated stand. Pocket of black spruce found within stand boudary.
3301 - Low Density Deciduous Tree	2.6	Yes	Lowland Spruce/Fir	Black Spruce regeneration site.
6220 - Alder/willow	14.1	No	Unspecified	Non-forested low density trees. Willow/alder dominated stand. Pockets of Black Spruce within stand.
6220 - Alder/willow	4.3	No	Unspecified	
3303 - Mixed Low Density Trees	2.6	No	Unspecified	Flooded black ash stand. Lots of blow down. Cattails and other lowland grasses. EAB present.
6220 - Alder/willow	2.2	No	Unspecified	Tag alder stand with standing water.
6229 - Mixed lowland shrub	10.4	No	Unspecified	
3303 - Mixed Low Density Trees	30.4	No	Unspecified	Standing water throughout stand.
6220 - Alder/willow	224.2	No	Unspecified	Stand is mostly alder with scattered trees. Walking on ice most of the time in this stand. Abundant snowshoe hare tracks.
3303 - Mixed Low Density Trees	7.6	No	Unspecified	Low density trees
6220 - Alder/willow	33.0	No	Unspecified	
11 - Low Intensity Urban	2.4	No	Unspecified	Small pocket of sumac with a few trees and grass borders adjoining landowners yard.
6220 - Alder/willow	235.9	No	Low	Stand swapped from Forested to Non-Forested.
3302 - Low Density Conifer Trees	10.2	No	Unspecified	
3303 - Mixed Low Density Trees	6.5	No	Unspecified	Grass dominated opneing with some sumac. Clump of white pine within the opening and a few scattered jack pine.
3303 - Mixed Low Density Trees	36.7	No	Unspecified	A mix of low density trees with tag alder dominating the covertype. East end is more dense with trees than the west end,
	6220 - Alder/willow  3301 - Low Density Deciduous Tree  6220 - Alder/willow  3303 - Mixed Low Density Trees  6220 - Alder/willow  6229 - Mixed lowland shrub  3303 - Mixed Low Density Trees  6220 - Alder/willow  3303 - Mixed Low Density Trees  6220 - Alder/willow  11 - Low Intensity Urban  6220 - Alder/willow  3302 - Low Density Conifer Trees  3303 - Mixed Low Density Trees	6220 - Alder/willow       6.0         3301 - Low Density Deciduous Tree       2.6         6220 - Alder/willow       14.1         6220 - Alder/willow       2.6         6220 - Alder/willow       2.2         6229 - Mixed Low Density Trees       30.4         3303 - Mixed Low Density Trees       30.4         6220 - Alder/willow       224.2         3303 - Mixed Low Density Trees       7.6         6220 - Alder/willow       33.0         11 - Low Intensity Urban       2.4         6220 - Alder/willow       235.9         3302 - Low Density Conifer Trees       10.2         3303 - Mixed Low Density Trees       6.5	Cover Type         Acres         Site           6220 - Alder/willow         6.0         No           3301 - Low Density Deciduous Tree         2.6         Yes           6220 - Alder/willow         14.1         No           6220 - Alder/willow         4.3         No           6220 - Alder/willow         2.6         No           6220 - Alder/willow         2.2         No           6229 - Mixed lowland shrub         10.4         No           3303 - Mixed Low Density Trees         30.4         No           6220 - Alder/willow         224.2         No           3303 - Mixed Low Density Trees         7.6         No           6220 - Alder/willow         33.0         No           11 - Low Intensity Urban         2.4         No           6220 - Alder/willow         235.9         No           3302 - Low Density Conifer Trees         10.2         No           3303 - Mixed Low Density Trees         6.5         No	Acres Site (Objective)  6220 - Alder/willow  6.0 No Unspecified  3301 - Low Density Deciduous Tree 2.6 Yes Lowland Spruce/Fir  6220 - Alder/willow  14.1 No Unspecified  6220 - Alder/willow  4.3 No Unspecified  3303 - Mixed Low Density Trees 2.6 No Unspecified  6220 - Alder/willow  2.2 No Unspecified  6229 - Mixed lowland shrub  10.4 No Unspecified  3303 - Mixed Low Density Trees 30.4 No Unspecified  6220 - Alder/willow  224.2 No Unspecified  3303 - Mixed Low Density Trees 7.6 No Unspecified  6220 - Alder/willow  3303 - Mixed Low Density Trees 7.6 No Unspecified  11 - Low Intensity Urban  2.4 No Unspecified  11 - Low Intensity Urban  2.5.9 No Unspecified  3302 - Low Density Conifer Trees 10.2 No Unspecified

Cadillac Mgt. Unit

# Report 9 - Nonforested Stands

Compartment: 089 Year of Entry: 2015



Stand	Cover Type	Acres	Managed Site	Management Priority (Objective)	General Comments:
58	6220 - Alder/willow	47.6	No	Unspecified	Stand is mostly alder with scattered decidous and conifer trees.
72	6220 - Alder/willow	276.5	No	Unspecified	Lowland area dominated by alder and willow. scattered trees found throughout and pockets of dense trees.
77	3303 - Mixed Low Density Trees	1.2	No	Low	
83	3303 - Mixed Low Density Trees	2.2	No	Low	
87	6229 - Mixed lowland shrub	3.4	No	Unspecified	Short gage rail borders southern edge. Alder and other mixed wetland shrubs scattered in pockets with marsh grasses.