

ROSCOMMON FOREST MANAGEMENT UNIT COMPARTMENT REVIEW PRESENTATION

COMPARTMENT # 129 ENTRY YEAR: 2014

Compartment Acreage: 1717 County: Ogemaw

Revision Date: 07-26-2012

Stand Examiner: Ben Wiese

Legal Description: T22N R01W sections 22, 27 and 34

Management Area: Ogemaw Hills

Management Goals: Provide for sustainable ecosystem based management including forest products, wildlife and recreation. Maintain healthy and diverse forested stands.

Soil and Topography: Topography is variable, ranging from flat outwash to hilly moraines. Upland soils include Gerrish, Graycalm and Grayling sands. Lowland soils include Deford and Tawas muck.

Ownership Patterns, Development, and Land Use in and Around the Compartment: The compartment is bordered by state owned and private land.

Unique, Natural Features: None noted

Archeological, Historical, and Cultural Features: No noted archaeological sites. The potential for prehistoric sites ranges from none to high.

Special Management Designations or Considerations:

Watershed and Fisheries Considerations: None noted.

Wildlife Habitat Considerations: Deer, grouse, turkey, bear, birds.

Mineral Resource and Development Concerns and/or Restrictions:

Vehicle Access: There is good access throughout the compartment utilizing county roads, various forest roads and old logging trails.

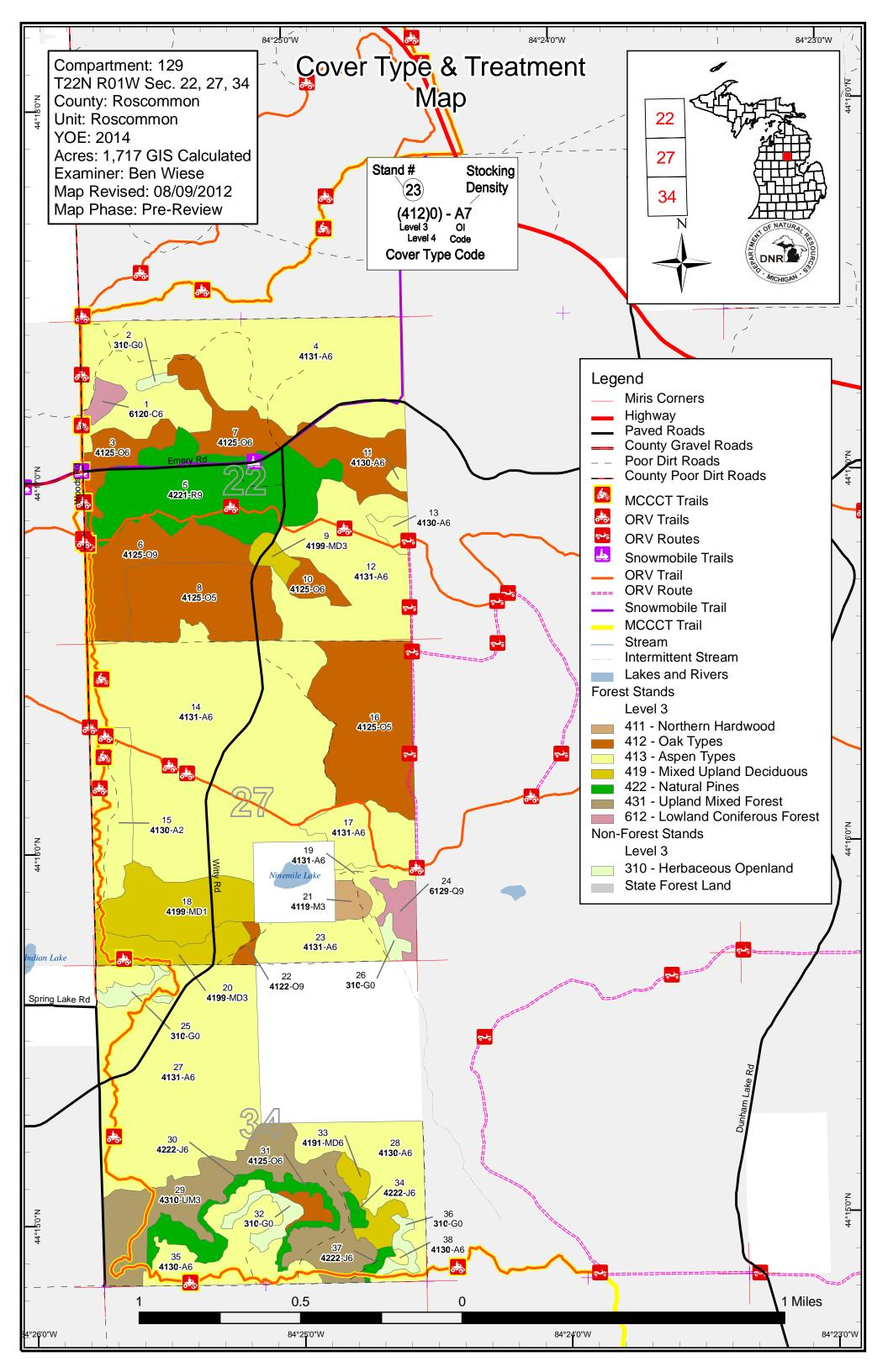
Survey Needs: None at this time

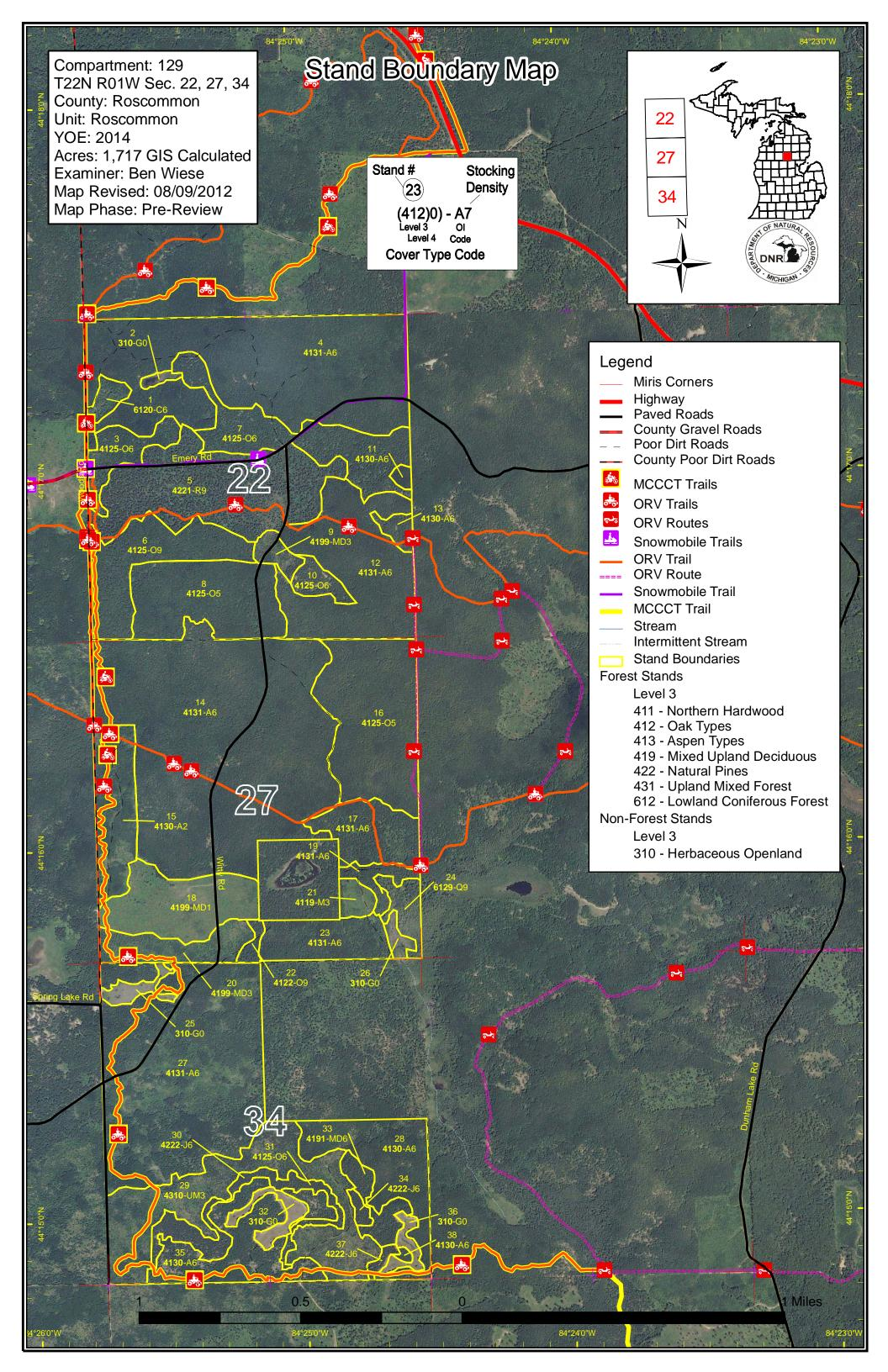
Recreational Facilities and Opportunities: Opportunities include hunting, hiking, dispersed camping, snowmobiling and ORV operating on designated trails.

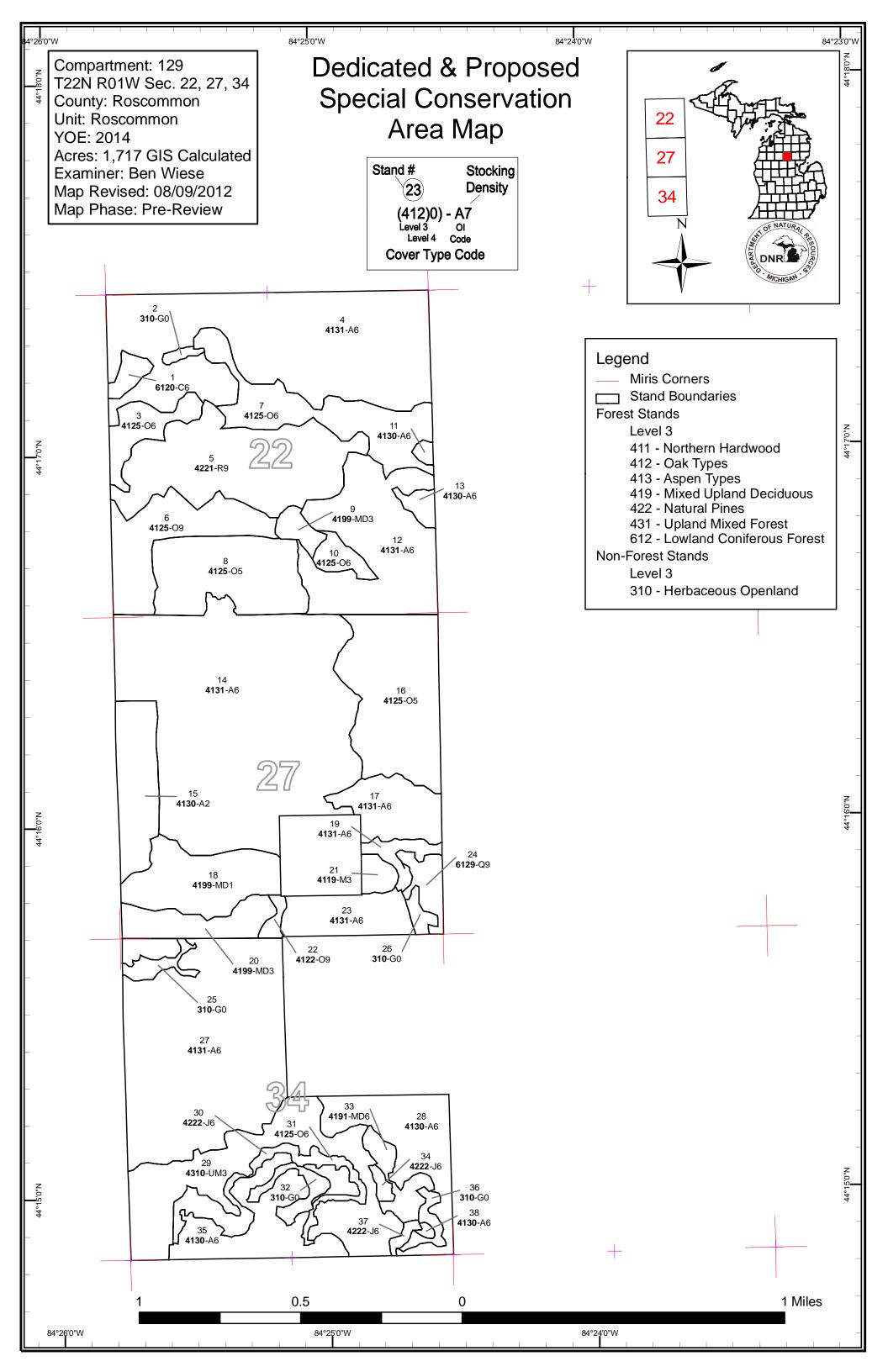
Fire Protection: Forest cover types are mostly deciduous. Potential wildfire risk is low to very high.

Additional Compartment Information:

- > The following 5 reports from the Inventory System:
 - **♦** Cover Type by Age Class
 - **♦** Cover Type by Management Objective
 - **♦** Compartment Volume Summary
 - ♦ Proposed Treatments No Limiting Factors
 - **♦** Proposed Treatments With Limiting Factors
- > The following information is displayed, where pertinent, on the attached compartment maps:
 - ♦ Base feature information, stand numbers, cover types
 - **♦** Proposed treatments
 - ♦ Proposed road access system
 - ♦ Suggested potential old growth







Compartment 129 Year of Entry 2014

Roscommon Mgt. Unit Benjamin Wiese : Examiner



Age Class

	Age Class															
		800	0.00	,	, S. /	TO'. AS	\$ / S	8 /	R. J.	\$ 6.	8 /	00,700	0,70	No X	KS /	,
Aspen	0	41	0	833	136	0	0	0	0	0	0	0	0	0	1011	ĺ
Cedar	0	0	0	0	0	0	0	0	0	0	0	0	7	0	7	ĺ
Herbaceous Openland	30	0	0	0	0	0	0	0	0	0	0	0	0	0	30	
Jack Pine	0	0	0	32	0	0	0	0	0	0	0	0	0	0	32	ĺ
Lowland Conifers	0	0	0	0	0	0	0	0	0	0	0	12	0	0	12	
Mixed Upland Deciduous	53	35	0	14	0	0	0	0	0	0	0	0	0	0	102	ĺ
Northern Hardwood	7	0	0	0	0	0	0	0	0	0	0	0	0	0	7	ĺ
Oak	0	0	0	65	188	0	0	0	0	58	0	0	0	0	311	ĺ
Red Pine	0	0	0	0	0	0	0	106	0	0	0	0	0	0	106	[
Upland Mixed Forest	0	98	0	0	0	0	0	0	0	0	0	0	0	0	98	
Total	90	174	0	945	324	0	0	106	0	58	0	12	7	0	1717	1



Table 2 – Proposed Treatment Summaries

Roscommon Mgt. Unit

Year of Entry 2014

Compartment 129

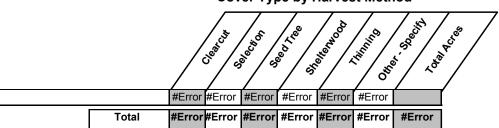
Total Compartment Acres: 1717

Acres by Treatment Type

Commercial Harvest - 0 Site Prep - 0 Tree Planting - 0 Prescribed Burn - 0 Other - 0

Habitat Cut - 0 Opening Maintenance - 0 Tree Seeding - 0 Pesticide - 0

Cover Type by Harvest Method



Roscommon Mgt. Unit

Table 3 -- Treatments Prescribed with No Limiting Factor

BA

Range

Compartment: 129 Year of Entry 2014

1	TOF	NATUA	War Re
EPARTA	DN	R	W.C.F.
1,	MIC	HIGA	

...

Acres

Size Density Stand Age Treatment Type Treatment Method

Cover Type Objective Approval Status

#Error

CoverType

Prescription

Specs:

s

n

d

Other Comments

Comments:

Next Steps:

Proposed

Start Date: #Error

Total Treatment Acreage Proposed:

Treatment

Name

0

Roscommon Mgt. Unit Table 4 -- Treatments Prescribed with Compartment: 129 a Limiting Factor s Year of Entry 2014 n Treatment **Acres** CoverType Size Stand BA **Treatment Treatment Cover Type Approval** Name Age Method Objective Status Density Range Type d #Error **Prescription** Specs: <u>Other</u> Comment: <u>Next</u> Steps: <u>Proposed</u> Start Date: #Error

Total Treatment Acreage Proposed:

Limiting Factor and No Treatment Reason

0

Out of YOE -- Treatments Prescribed with No Limiting Factor

Year of Entry: 2014

Approval Status **Treatment Treatment Cover Type** Treatment Acres CoverType Size Stand BA Name Density Range Type Method Objective Age

Prescription Specs:

Other Comments:

Next Steps:

Proposed

Start Date: #Error

Total Treatment Acreage Proposed:

0

S t	Roscommon	ı Mgt. Unit		5 – Fo	orested Sta	Compartment: 129 Year of Entry: 2014
a n d	Level 4 Cover Type	Size Density	Acres	Stand Age	BA Range	General Comments:
1	6120 - Lowland Cedar	High Density Pole	6.9	120	81-110	Lowland cedar and conifer swamp. A few small patches of blowdown, there is more balsam fir to the sw where the stand is a little higher.
3	4125 - Black, N. Pin Oak	High Density Pole	20.5	40	51-80	Oak stand of 40 year old stump sprouts on PArVha
4	4131 - Aspen, Oak	High Density Pole	198.6	34	51-80	Large aspen, oak stand with red maple and some cherry. Stand was regenerated in 1977. Topography is rolling hills.
5	42210 - Natural Red Pine	High Density Log	106.4	75	1-50	Red pine stand was harvested in 1994 by removing all jack pine and merchantable oak. There is a heavy oak understory that is well developed.
6	4125 - Black, N. Pin Oak	High Density Log	53.7	97	81-110	Black and red oak stand of medium to poor sawlog quality, growth has stagnated. There is trace ammounts of paper birch and bigtooth aspen. There is more white pine in the west part of the stand.
7	4125 - Black, N. Pin Oak	High Density Pole	59.6	39	51-80	Oak stand of mostly stump sprouts that was regenerated in the early 1970's.
8	4125 - Black, N. Pin Oak	Medium Density Pole	67.4	41	1-50	Stand was harvested in late winter of 2011 as part of a series of aspen cuts that were intended to balance the aspen age class distribution the timber sale was called Paul's Aspen. All of the aspen and red maple were designated for harvest. The remaining stand is red and black oak. Ideally the oak will be able to grow better with less competition for sunlight, although there are areas where the oak is dense and should have been thinned. There is a second cohort of aspen and red maple that has regenerated.
9	4199 - Other Mixed Upland Deciduous	High Density Sapling	7.9	18		Stand was clearcut in 1994, it looks like it was used as a landing for the harvest of the adjacent stand.
10	4125 - Black, N. Pin Oak	High Density Pole	9.6	41	1-50	Small, poor timber quality, limby, oak stand. The density is low, the trees are relatively short with large canopies. The understory is open.
11	4130 - Aspen	High Density Pole	2.4	41	81-110	Small bigtooth aspen stand that is part of a much larger stand in the adjacent compartment. There is a very small component of oak.
12	4131 - Aspen, Oak	High Density Pole	95.6	41	111-140	Aspen and oak stand with hills, some are steep. Part of this stand was harvested as part of Paul's aspen.
13	4130 - Aspen	High Density Pole	6.1	41		Aspen and oak stand of saplings and poles that is at the competive stand exclusion stage.
14	4131 - Aspen, Oak	High Density Pole	287.6	35	81-110	Hilly aspen and oak stand. The timber quality is better on the ridges and poorer in the valleys.

Roscommon	Mgt. Unit		5 – Fo	orested Sta	rnds Compartment: 129 Year of Entry: 2014
Level 4 Cover Type	Size Density	Acres	Stand Age	BA Range	General Comments:
4130 - Aspen	Medium Density	41.2	16	51-80	Stand was regenerated in 1996. Scattered super canopy red pine and white pine. The oak is mostly from stump sprouts.
4125 - Black, N. Pin Oak	Medium Density Pole	90.7	41	1-50	Stand was harvested in late winter of 2011 as part of a series of aspen cuts that were intended to balance the aspen age class distribution the timber sale was called Paul's Aspen. All of the aspen and red maple were designated for harvest. The remaining stand is red and black oak. Ideally the oak will be able to grow better with less competition for sunlight, although there are areas where the oak is dense and should have been thinned. There is a second cohort of aspen and red maple that has regenerated.
4131 - Aspen, Oak	High Density Pole	33.6	39	51-80	Aspen and oak stand that appears to have been regenerated in 1973.
4199 - Other Mixed Upland Deciduous	Low Density Sapling	52.7	6		Stand harvested in 2006. Planted to red pine in 2008 or 2009.
4131 - Aspen, Oak	High Density Pole	9.9	39		Stand was regenerated in 1973. Mostly aspen with oak, cherry and white pine.
4199 - Other Mixed Upland Deciduous	High Density Sapling	26.9	16		Stand was regenerated in 1996.
4119 - Mixed Northern Hardwoods	High Density Sapling	7.4	6		Stand regenerated in 2006. Covertype is mostly cherry. Oak and maple regeneration are both stump sprouts and single stem.
4122 - Oak, Pine	High Density Log	4.0	97	81-110	Mature oak and pine stand with cherry and hawthorne understory.
4131 - Aspen, Oak	High Density Pole	31.9	42	51-80	Stand was regenerated in the 1970's. Mostly aspen both bigtooth and quaking. There is some variability with the diameters and ages of the aspen. The east part of the stand drops off, the slope is relatively steep and there are some mature oaks.
6129 - Mixed Coniferous Lowland Forest	High Density Log	12.4	112	111-140	Lowland conifer with white pine,cedar and balsam fir. Some very large super canopy white pine. Balsam fir is sapling and pole size, occuring mostly in the central part of the stand.
4131 - Aspen, Oak	High Density Pole	198.0	38		Large stand mostly aspen and oak. Covertype is clonal, having patches of aspen and patches of oak, some areas are mixed. The concentration of canopy species is variable.
4130 - Aspen	High Density Pole	54.6	37	51-80	37 year old aspen stand that is part of a larger stand to the east. Pockets where oak and cherry are dominant. Site quality varies, consequently so does the quality of the timber.
4310 - Pine, Oak Mix	High Density Sapling	98.0	15		Jack pine with mixed oak and cherry. Stand was regenerated in 1996 or 1997. Trenched and jack pine was direct seeded in Dec. 1997.
	Level 4 Cover Type 4130 - Aspen 4125 - Black, N. Pin Oak 4131 - Aspen, Oak 4199 - Other Mixed Upland Deciduous 4131 - Aspen, Oak 4199 - Other Mixed Upland Deciduous 4119 - Mixed Northern Hardwoods 4122 - Oak, Pine 4131 - Aspen, Oak 6129 - Mixed Coniferous Lowland Forest 4131 - Aspen, Oak	Level 4 Cover Type A130 - Aspen Medium Density A125 - Black, N. Pin Oak A131 - Aspen, Oak A199 - Other Mixed Upland Deciduous A131 - Aspen, Oak High Density Pole A199 - Other Mixed Upland Deciduous High Density Pole A199 - Other Mixed Upland Deciduous A119 - Mixed Northern Hardwoods High Density Sapling A1122 - Oak, Pine High Density Log A131 - Aspen, Oak High Density Pole High Density Log High Density Log High Density Log High Density Pole High Density Pole High Density High Density Pole	Level 4 Cover Type 4130 - Aspen Medium Density 41.2 4125 - Black, N. Pin Oak At 131 - Aspen, Oak High Density Pole 4131 - Aspen, Oak Upland Deciduous 4131 - Aspen, Oak High Density Pole 4199 - Other Mixed Upland Deciduous High Density Pole 4199 - Other Mixed Upland Deciduous High Density Pole 4199 - Other Mixed Upland Deciduous High Density Sapling 7.4 4119 - Mixed Northern Hardwoods High Density Sapling 7.4 4122 - Oak, Pine High Density Log 4131 - Aspen, Oak High Density Pole 4130 - Pine, Oak Mix High Density Pole 54.6 4310 - Pine, Oak Mix High Density Pole	Level 4 Cover Type Size Density Acres Stand Age 4130 - Aspen Medium Density 41.2 16 4125 - Black, N. Pin Oak Medium Density Pole 90.7 41 4131 - Aspen, Oak High Density Pole 33.6 39 4199 - Other Mixed Upland Deciduous Low Density Sapling 52.7 6 4131 - Aspen, Oak High Density Pole 9.9 39 4199 - Other Mixed Upland Deciduous High Density Sapling 26.9 16 4119 - Mixed Northern Hardwoods High Density Sapling 7.4 6 4112 - Oak, Pine High Density Log 4.0 97 4131 - Aspen, Oak High Density Pole 31.9 42 6129 - Mixed Coniferous Lowland Forest High Density Log 12.4 112 4131 - Aspen, Oak High Density Pole 198.0 38 4130 - Aspen High Density Pole 54.6 37 4130 - Pine, Oak Mix High Density Pole 54.6 37	Level 4 Cover Type Size Density Acres Stand Age BA Range 4130 - Aspen Medium Density 41.2 16 51-80 4125 - Black, N. Pin Oak Medium Density Pole 90.7 41 1-50 4131 - Aspen, Oak High Density Pole 33.6 39 51-80 4199 - Other Mixed Upland Deciduous Low Density Sapling 52.7 6

s t	Roscommon	Mgt. Unit		5 – Fo	prested Stan	ds Compartment: 129 Year of Entry: 2014
a n d	Level 4 Cover Type	Size Density	Acres	Stand Age	BA Range	General Comments:
30	42220 - Natural Jack Pine	High Density Pole	26.1	37	51-80	Jack pine stand originated around 1975. Old fire plow lines present.
31	4125 - Black, N. Pin Oak	High Density Pole	5.8	37	1-50	Oak stand, mostly black oak. Density is low especially in the central part of the stand,
33	4191 - Mixed Upland Deciduous with Conifer	High Density Pole	14.4	37	1-50	Jack pine mixed upland stand.
34	42220 - Natural Jack Pine	High Density Pole	3.0	37		Jack pine stand with trace ammounts of oak, year of origin is around 1975. Saplings and poles with very little understory aside from bracken fern.
35	4130 - Aspen	High Density Pole	50.0	37	51-80	Aspen, oak and jack pine stand.
37	42220 - Natural Jack Pine	High Density Pole	2.8	37		Pole sized jack pine stand with a small ammount of oak.

High Density Pole

1.2

37

4130 - Aspen

38

Small bigtooth aspen stand with trace oak. Age was estimated based on the adjacent stands.

6 - Nonforested Stands

Compartment: 129 Year of Entry: 2014



Stand	Cover Type	Acres	Managed Site	Management Priority (Objective)	General Comments:
2	3102 - Grass	2.4	N\A	Unspecified	Grass with open water and willow.
25	3102 - Grass	7.2	Yes	Unspecified	Wildlife opening
26	3102 - Grass	4.6	No	Unspecified	Old beaver flooding with alder around the edges.
32	3102 - Grass	9.4	Yes	Unspecified	wildlife opening.
36	3102 - Grass	6.4	Yes	Unspecified	Wildlife opening

Roscommon Mgt. Unit

Compartment: 129 Year of Entry: 2014



7 - PROPOSED SPECIAL CONSERVATION AREA* (SCA) DETAILS

* This is a partial list of SCAs for this compartment. Not included are those areas identified under other Department initiatives (Natural Rivers, Deer Wintering Areas, etc.). Those will be identified in separate, future map and report products.

Stand	SCA Type	SCA Name	Acres	Comments

Roscommon Mgt. Unit

Compartment: 129 Year of Entry 2014



8 - DEDICATED CONSERVATION AREA DETAILS

* This is a list of Dedicated Biodiversity Areas for this compartment along with a 1/4 mile buffer surrounding the compartment. Refer to Dedicated Conservation Area Map for areas that the below listed Conservation Areas are located.

Conservation Type Description Area ERA = Ecological Reference Area HCVA = High Conservation Value Area SCA = Special Conservation Area