

# **Roscommon Forest Management Unit Compartment Review Presentation**

Compartment #175 Entry Year: 2014 Compartment Acreage: 1581 County: Ogemaw

**Revision Date:** 1/3/2012

**Stand Examiner:** Dale Ekdom

**Legal Description:** T24N R01E Sections 16, 17, 19, and 20

**Identified Planning Goals:** Kirtland Warbler Eco-Regional Management Area

**Management Goals:** Maintain current age and species diversity in a range of early and late successional ecosystems as specified by the Kirtland Warbler Management Plan (KWMP).

**Soil and Topography:** Terrain is flat to gently rolling and the soils are predominately Grayling and Graycalm sands with smaller portions of Manistee and Allendale loamy sands and Croswell sands in the upland areas. Soils in the East Creek drainage in Section 19 are Melita sands and undifferentiated Histosols and Aquents.

Ownership Patterns, Development, and Land Use in and Around the Compartment: Compartment is a solid block of state land except for a 40 acre private parcel in the NWNE Section 19 and a 40 acre parcel in SENE of Section 17. There are also several large blocks of USFWS lands managed for KW in Sections 17 and 20. Compartment is surrounded by state land on all 4 sides except for an 80 acre private parcel in the N1/2NE Section 18.

**Unique, Natural Features:** Kirtland Warbler nesting habitat except for west portions of Section 19. Potential for pine barrens flora and fauna in the dry outwash areas of the compartment.

**Archeological, Historical, and Cultural Features**: None noted or found during fieldwork.

**Special Management Designations or Considerations:** KW Management Block #89.

**Watershed and Fisheries Considerations:** Section 19 contains the headwaters of East Creek.

**Wildlife Habitat Considerations:** Maintain as much ecosystem diversity in the compartment as possible given constraints imposed by the KWMP to benefit game species such as deer, grouse, rabbits, and turkeys, and various waterfowl as well as non-game species.

Mineral Resource and Development Concerns and/or Restrictions: Surface sediments consist of ice-contact and glacial outwash sand and gravel and postglacial alluvium. The glacial drift thickness varies between 400 and 600 feet. Beneath the glacial drift are the Mississippian Marshall Sandstone and Coldwater Shale. The Marshall has been used as a building stone in the past. The nearest gravel pit is located one mile to the east and potential may exist in the compartment. The Rose City Fields are located just to the east. The fields have produced over 9.3 million BO and 9.9 Bcf gas from the Devonian Richfield Formation. They are

in secondary recovery operations currently. The main field also produces from the Prairie du Chien, and has produced over 31 Bcf gas and 200,000 BO. None of the State land in the compartment is currently leased.

**Vehicle Access:** Vehicle access to the exterior of each section is good via seasonal county roads. Vehicle access to the interior of Section 19 is somewhat better due to the snowmobile trail. All other interior roads have been closed as specified in the KWMP.

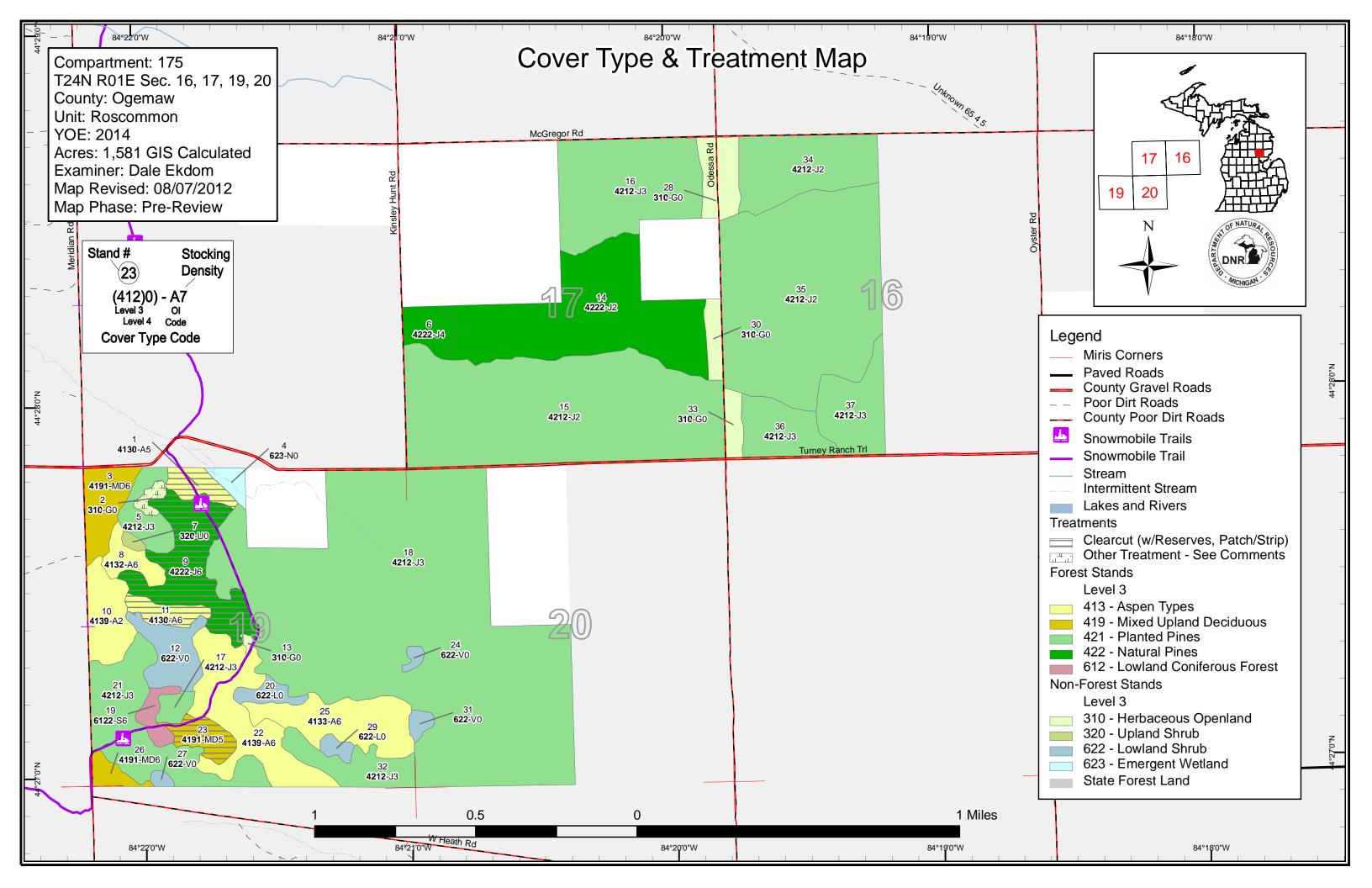
**Survey Needs:** None necessary at this time.

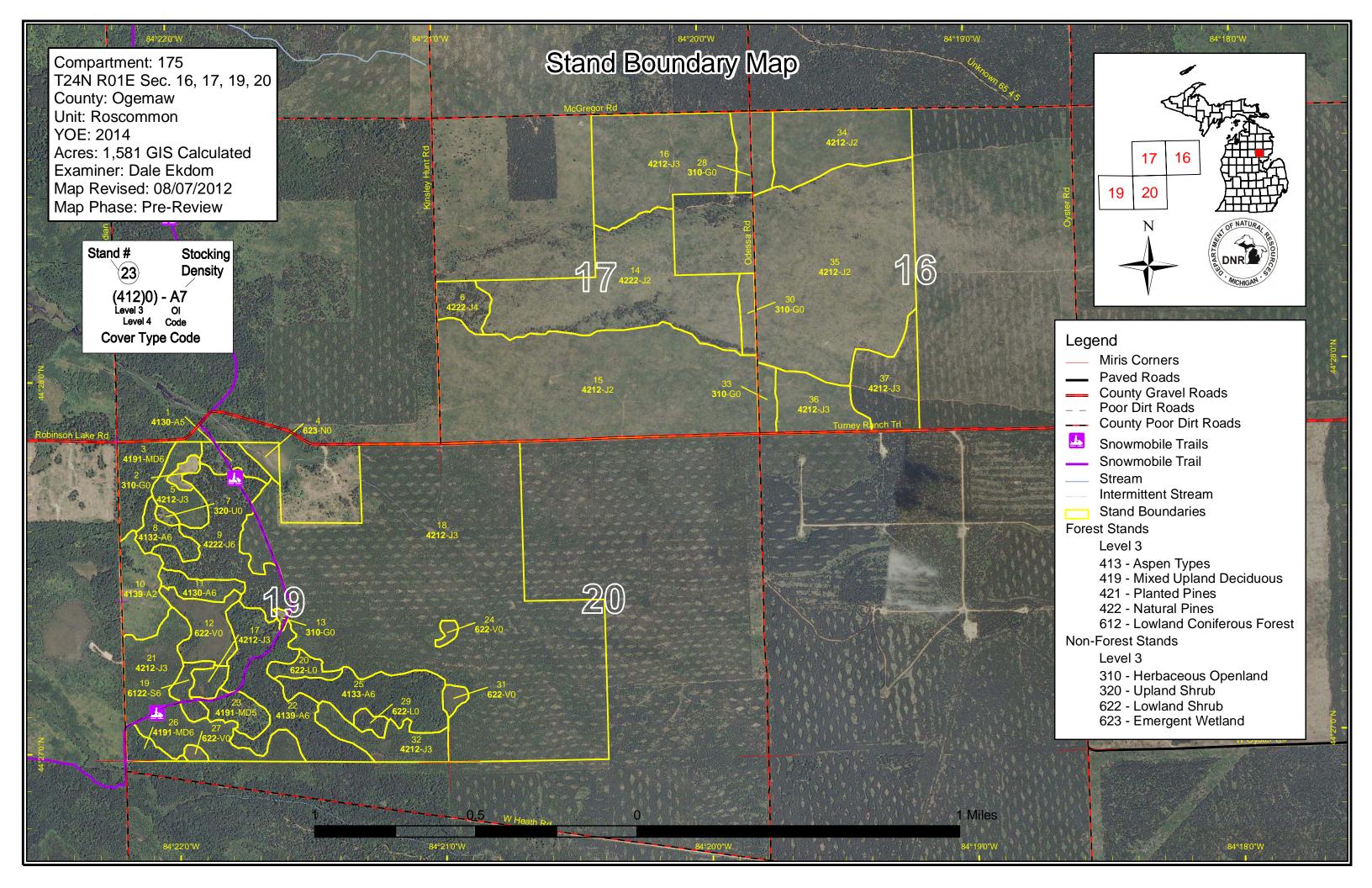
**Recreational Facilities and Opportunities:** Section 19 is bisected by a portion of the Ogemaw Hills snowmobile trail. Compartment is also heavily used for hunting, especially deer hunting.

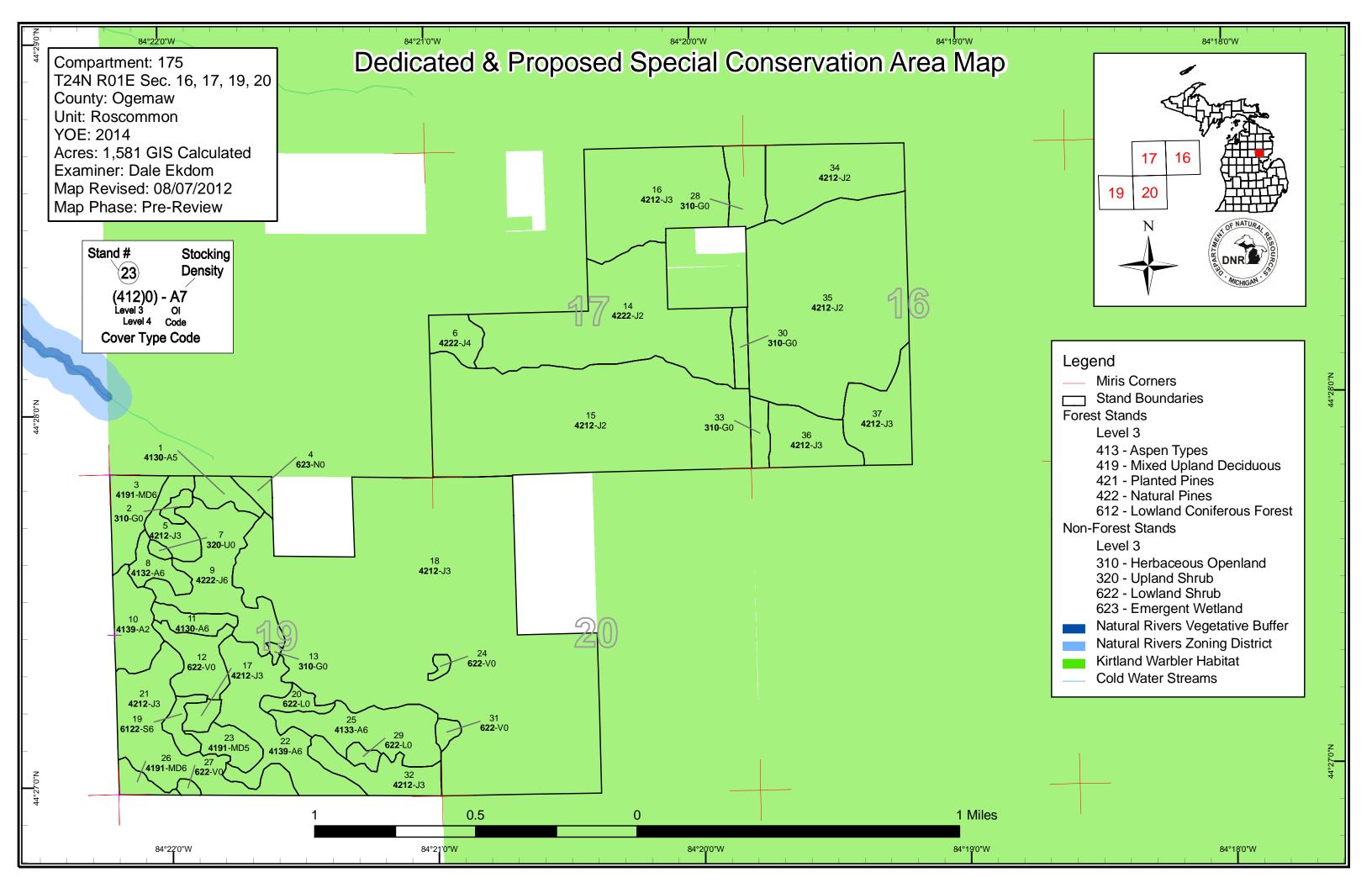
**Fire Protection:** This compartment has an abundance of jack pine cover types of mostly younger ages and it is in the Zone 3 fire dispatch area. The west end of the Mech Fire (1998) is in Sections 16 and 17. Remnants of other smaller and larger jack pine fires can still be seen on the landscape.

**Additional Compartment Information:** 83 acres of regeneration cuts in jack pine and aspen have been proposed. The jack pine will be planted to red pine as it is not classified as critical habitat for KW. There are also 4 acres of opening maintenance proposed in a maintained wildlife opening.

- ➤ The following reports from the Inventory are attached:
  - **♦** Total Acres by Cover Type and Age Class
  - **♦** Proposed Treatment Summary
  - **♦** Proposed Treatments No Limiting Factors
  - **♦** Proposed Treatments With Limiting Factors
  - **♦ Stand Details (Forested and Nonforested)**
  - **♦** Dedicated and Proposed Special Conservation Areas
- > The following information is displayed, where pertinent, on the attached compartment maps:
  - ♦ Base feature information, stand boundaries, cover types, and numbers
  - **♦** Proposed treatments
  - ♦ Details on the road access system







Compartment 175 Year of Entry 2014

Roscommon Mgt. Unit

Dale Ekdom : Examiner



#### Age Class

Age Class																
		6.9	02.00	, c. ,	No. St. Company	D. D. C.	18 /	, & /	10.10	\$ 6	8.3	00,00	70,70	70 <sup>×</sup> 300	1 8 / A	
Aspen	23	0	0	0	124	0	0	0	0	0	0	0	0	0	147	
Bog	29	0	0	0	0	0	0	0	0	0	0	0	0	0	29	
Herbaceous Openland	39	0	0	0	0	0	0	0	0	0	0	0	0	0	39	l .
Jack Pine	266	937	34	0	51	0	0	0	0	0	0	0	0	13	1301	
Lowland Shrub	11	0	0	0	0	0	0	0	0	0	0	0	0	0	11	
Lowland Spruce/Fir	0	0	0	0	0	0	7	0	0	0	0	0	0	0	7	1
Marsh	5	0	0	0	0	0	0	0	0	0	0	0	0	0	5	ſ.
Mixed Upland Deciduous	0	0	0	0	39	0	0	0	0	0	0	0	0	0	39	
Upland Shrub	2	0	0	0	0	0	0	0	0	0	0	0	0	0	2	
Total	375	937	34	0	215	0	7	0	0	0	0	0	0	13	1581	



### **Table 2 – Proposed Treatment Summaries**

Roscommon Mgt. Unit

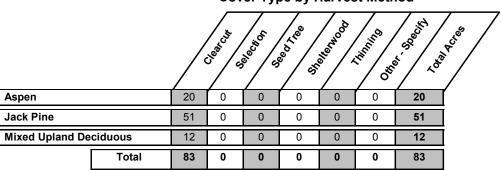
Compartment 175 Year of Entry 2014 **Total Compartment Acres: 1581** 

**Acres by Treatment Type** 

Commercial Harvest - 83 Site Prep - 0 Tree Planting - 0 Prescribed Burn - 0 Other - 0

Habitat Cut - 0 Tree Seeding - 0 Pesticide - 0 Opening Maintenance - 4

### **Cover Type by Harvest Method**



Roscommon I	Mat.	Unit
-------------	------	------

### Table 3 -- Treatments Prescribed with No Limiting Factor

Compartment: 175
Year of Entry 2014

3	OFN	ATUR	1
IME.	1	0	18
PAR	DNI	2	(1
1/2		_	1.9
	AIC	HIGA	

a n d	Treatment Name	Acres	CoverType	Size Density	Stand Age	BA Range	Treatment Type	Treatment Method	Cover Type Objective	Approval Status
1	71175001-Cut	10.0	4130 - Aspen	Medium Density Pole	44		Harvest	Clearcut with Reserves	4131 - Aspen, Oak	Cmpt. Review Proposal

Prescription final harvest and manage for aspen, buffer drainage to the north and wildlife opening on the southwest for retention, mark large crowned oak for

Specs: mast/ retention/visuals/diversity

Other dormant season cut to increase sprouting in the spring, accept whatever regeneration results, minimize hauling on the SMT during snowmobile comments: season as much as possible and use appropriate SMT protections, extend cut into Compartment 172 as desired when running red lines

<u>Next</u> Steps:

S

<u>Proposed</u>

Start Date: 10/01/2013

71175009-Cut 51.2 42220 - Natural 49 42111 - Planted Cmpt. Review High Harvest Clearcut with Jack Pine Density Reserves Red Pine, Mixed Proposal Deciduous Pole

Prescription final harvest and plant RP, buffer managed opening on the northwest and camping area on the southeast for retention, mark some large crowned

Specs: oak for mast/visual/retention/diversity

Other Comme

Comments:

Next trench and plant RP

Steps:

<u>Proposed</u>

Start Date: 10/01/2013

11 71175011-Cut 9.8 4130 - Aspen High 49 Harvest Clearcut with 4131 - Aspen, Oak Cmpt. Review

Density Reserves Proposal

Pole

Prescription final harvest and manage for aspen, buffer bog/lowland shrub stand to the south as appropriate for retention, mark a few large crowned oaks for

Specs: mast/retention/diversity if found

Other cut in dormant season and accept whatever regeneration results, minimize hauling on SMT during snowmobile season as much as possible and

<u>Comments:</u> use appropriate SMT protection specs

Next Steps:

<u>Proposed</u>

Start Date: 10/01/2013

71175023-Cut 23 12.1 4191 - Mixed Medium 44 Harvest Clearcut with 4133 - Aspen, Cmpt. Review Density Upland Deciduous Reserves Mixed Pine Proposal with Conifer Pole

Prescription final harvest and manage for aspen/mixed pine, mark large crowned oaks for mast/retention/diversity/visual and also some well formed RP

Specs: especially if along SMT for visuals, leave all WP for diversity/visual

Other cut during dormant season and accept whatever regeneration results, minimize hauling on the

Comments: SMT during the snowmobile season and use appropriate SMT protection specs.

Next Steps:

<u>Proposed</u>

Start Date: 10/01/2013

Roscommon Mgt. Unit

CoverType

310 - Herbaceous

Openland

Size

Density

Stand

Age

Acres

3.5

### Table 3 -- Treatments Prescribed with No Limiting Factor

**Treatment** 

Type

Non-Forest

Management

**Treatment** 

Method

Other - Specify

BA

Range

Compartment: 175 Year of Entry 2014

**Cover Type** 

Objective

31021 - Cool

Season Grass

DNR DNR
Approval

Status

Cmpt. Review

Proposal

Prescription Opening Maintentance

Treatment

Name

NF 71175002-

NonFor

Specs:

S t a

n

d

Other Comments:

Next Steps:

Proposed

Start Date: Unspecified

Total Treatment

Acreage Proposed: 86.6

08/07/2012 11:55:29 AM - Page 2 of 2

Data updated before 10:00 AM

Roscommon Mgt. Unit Table 4 -- Treatments Prescribed with Compartment: 175 a Limiting Factor s Year of Entry 2014 n Treatment **Acres** CoverType Size Stand BA **Treatment Treatment Cover Type Approval** Name Method Objective Status Density Age Range Type d #Error Prescription Specs: <u>Other</u> Comment: <u>Next</u> Steps: <u>Proposed</u> Start Date: #Error

Total Treatment Acreage Proposed:

Limiting Factor and No Treatment Reason

0

## Out of YOE -- Treatments Prescribed with No Limiting Factor

Year of Entry: 2014

Cover Type Objective Approval Status CoverType **Treatment Treatment** Treatment Acres Size Stand BA Name Density Range Type Method Age

Prescription Specs:

\_\_\_\_

Other Comments:

Next Steps:

<u>Proposed</u>

Start Date: #Error

Total Treatment Acreage Proposed:

0

S t				5 – For	ested Stan	ds Compartment: 175 Year of Entry: 2014
a n d	Level 4 Cover Type	Size Density	Acres	Stand Age	BA Range	General Comments:
1	4130 - Aspen	Medium Density Pole	10.0	44		mix of TA and JP with both declining, should be treated now and regenerated to aspen, KOTAR type is PArVVb and strand was not classified as KW in either the original or new plan, mark some oak or leave all oak for mast
3	4191 - Mixed Upland Deciduous with Conifer	High Density Pole	20.8	40		cut to 4" in 1972, all species low quality but growing OK. R/W pine seems to be growing the best, look at next YOE for final harvest and make call at that time to manage for O/A or RP/Oak mix
5	42121 - Planted Jack Pine, Mixed Deciduous	High Density Sapling	15.1	16		planted/seeded JP with pockets of A3 and scattered oak regeneration
6	42220 - Natural Jack Pine	Low Density Pole	13.2	Uneven Age		back burned in 1998 Mech Fire, now has scattered O/S of JP with u.s. of JP and oak saps, older age take from original KWMP, younger age is YOO from fire
8	4132 - Aspen, Jack Pine	High Density Pole	10.6	40		similiar to PI stand #10 but aspen appears to be 2 aged (1963 and1972) and mor JP in this stand, smaller younger aspen will hold no problem, older/larger aspen should hold also, JP/Aspen poor quality but growing well
9	42220 - Natural Jack Pine	High Density Pole	51.2	49		natural jack pine with scattered small A6 clones and Oak SL, KOTAR type is PArVVb/Unknown and stand was not classified as KW habitat in the original KWMP, soils are Melita sands which are somewhat excessively drained, fianl harvest and plant RP if not KW habitat, mark oak or leave all oak for mast
10	4139 - Aspen, Mixed Deciduous	Medium Density	23.0	6		cut to 4" in 2006, mostly upland but has a few wetter spots on north and east sides, inclusion of W9 on NW corner (1 Ac), could trench/plant RP where TA failed to regenerate
11	4130 - Aspen	High Density Pole	9.8	49		TA/JP/BO stand, all species are poor quality and declining, scattered R/W pine poles and SL also, final harvest and mark a few oaks for mast and diversity, plant RP if aspen regeneration fails
14	42220 - Natural Jack Pine	Medium Density	118.4	14		natural jack pine from 1998 Mech Fire
15	42120 - Planted Jack Pine	Medium Density	205.7	10		seeded may 2002 to jack pine for KW, scattered oak saps also, east end is well stocked with mostly jack pine, west ednd is more sparse with more oak
16	42120 - Planted Jack Pine	High Density Sapling	81.9	10		seeded may 2002 to jack pine for KW
17	42120 - Planted Jack Pine	High Density Sapling	5.8	15		JP with scattered sparser/wetter areas and rim of JP/Oak poles, seeded in 1997 after 1995 cut
18	42121 - Planted Jack Pine, Mixed Deciduous	High Density Sapling	428.4	16		planted to jack pine for KW after fall 1994 cut

s t	Roscommo	n Mgt. Unit		5 – Fo	orested Sta	Ands Compartment: 175 Year of Entry: 2014			
a n d	Level 4 Cover Type	Size Density	Acres	Stand Age	BA Range	General Comments:			
19	6122 - Black Spruce	High Density Pole	7.4	62		wet swale with mainly black spruce and scattered RM/JP poles			
21	42121 - Planted Jack Pine, Mixed Deciduous	High Density Sapling	58.8	15		mix of upland and wetter potholes, seeded to jack pine in 1997 after 1996 cut			
22	4139 - Aspen, Mixed Deciduous	High Density Pole	54.2	49		TA poles with pockets heavy to oak SL/RM poles and scattered nixed pine thru-out stand, aspen doing OK and should hold until next YOE, scattered small potholes with standing water and cut by atleast 1 drainage			
23	4191 - Mixed Upland Deciduous with Conifer	Medium Density Pole	12.1	44		mix of A/JP/Oak, all species are poor quality and declining, oak is quite a bit older than the A/JP, KOTAR Type is PArVHa/PArVVb, mark good oak seed trees for mast and RP SL for diversity, final harvest and plant RP where aspen does not regenerate, leave all WP for diversity			
25	4133 - Aspen, Mixed Pine	High Density Pole	39.8	42		mix of TA/RM on the west end, more TA on the east end, scattered XL pines, consider treating next YOE			
26	4191 - Mixed Upland Deciduous with Conifer	High Density Pole	6.5	41		fairly equal mix of A/RM/O poles with some JP poles, aslo scattered oak/RM SL, appears to have had HW's and JP removed in 1971 cut, dry but hummocky ground with more RPSL on the south end, more of aRP site than a HW site as HW's are lower quality thatn the pine, consider final harvesting next YOE and trenching/planting RP			
32	42120 - Planted Jack Pine	High Density Sapling	23.0	16		J3 stand, but appears to be not planted to the KW weave			
34	42120 - Planted Jack Pine	Medium Density	52.2	5		planted to JP in May 2008 for KW			
35	42120 - Planted Jack Pine	Medium Density	186.2	7		seeded to jack pine in June 2005, re-planted to jack pine in May 2006, scattered oak clumps, west end is less sparse than east 3/4's			
36	42120 - Planted Jack Pine	High Density Sapling	28.0	5		cut spring 2007, planted 5/2008 to jack pine for KW			
	10100 51 1 1 : :								

42120 - Planted Jack Pine

37

High Density Sapling

33.5

22

north part of this KW plantation underburned in the 1998 Mech  $$\operatorname{Fire}$$ 

#### 6 - Nonforested Stands

Compartment: 175 Year of Entry: 2014



Stand	Cover Type	Acres	Managed Site	Management Priority (Objective)	General Comments:
2	310 - Herbaceous Openland	3.5	N\A	Unspecified	
4	6239 - Mixed Emergent Wetland	5.5	N\A	Unspecified	
7	3205 - Mixed Upland Shrub	1.8	No	Unspecified	
12	6225 - Bog	21.2	N\A	Unspecified	
13	3102 - Grass	1.1	No	Unspecified	grassy camping area
20	6229 - Mixed lowland shrub	6.9	No	Unspecified	lowland shrub with scattered conifer poles (mostly WP) and HW saps(mostly RM), heavy tag alder in spots
24	6225 - Bog	2.2	N\A	Unspecified	
27	6225 - Bog	1.9	N\A	Unspecified	
28	3105 - Mixed Upland Herbaceous	18.9	Yes	Low (NonForested)	fuelbreak with scattered JP/Oak saps and JP poles
29	622 - Lowland Shrub	3.8	N\A	Unspecified	
30	3102 - Grass	7.7	Yes	Low (NonForested)	fuelbreak with scattered JP/Oak saps
31	6225 - Bog	3.5	N\A	Unspecified	
33	3102 - Grass	7.7	Yes	Low (NonForested)	fuelbreak with scattered JP/oak saps

Roscommon Mgt. Unit

Compartment: 175 Year of Entry: 2014



### 7 - PROPOSED SPECIAL CONSERVATION AREA\* (SCA) DETAILS

\* This is a partial list of SCAs for this compartment. Not included are those areas identified under other Department initiatives (Natural Rivers, Deer Wintering Areas, etc.). Those will be identified in separate, future map and report products.

Stand	SCA Type	SCA Name	Acres	Comments

Compartment: 175 Year of Entry 2014



#### **8 – DEDICATED CONSERVATION AREA DETAILS**

\* This is a list of Dedicated Biodiversity Areas for this compartment along with a 1/4 mile buffer surrounding the compartment. Refer to Dedicated Conservation Area Map for areas that the below listed Conservation Areas are located.

Conservatio Area	n Type	Description	ERA = Ecological Reference Area HCVA = High Conservation Value Area SCA = Special Conservation Area		
SCA	Cold Water Stream	A coldwater stream has temperature and dissolved oxygen cond stocked trout populations and those of other coldwater fish speci year to year. Coldwater streams in Michigan typically provide the contributions of groundwater to their stream flows. Such streams designated as trout resources by Fisheries Order 210.	es (e.g., slimy sculpin) to persist from se conditions due to substantial		
HCVA	Designated Critical Habitat	Critical habitat areas are established via a consultative and cooperative process between the DNF U.S. Fish and Wildlife service for the recovery of threatened and endangered species, as governe 365, Endangered Species Protection, of the Natural Resources and Environmental Protection Act, PA 451, and the Federal Endangered Species Act of 1973. This is an active program, with propos species plans in various stages of review. As of now only two exist, Kirtland Warbler Habitat and I Plover Habitat.			
HCVA	Natural Rivers	There are two Natural Rivers datasets which are derived from sp approved distance from the river centerlines. The Natural Rivers most Natural Rivers. The Vegetative Buffer ranges from 25 to 10 and Vegetative Buffers for each Natural River see the table locat folder.	Zoning District is a 400 foot buffer for 00 feet. To view specific Zoning Districts		