

ROSCOMMON FOREST MANAGEMENT UNIT COMPARTMENT REVIEW PRESENTATION

COMPARTMENT # 182 ENTRY YEAR: 2013

Compartment Acreage: 2065 County: Ogemaw

Revision Date: 07-21-2011

Stand Examiner: Jason Lewicki

Legal Description: T24N R01E sections 30, 31, 32 and 33

Management Area: AuSable Outwash

Management Goals: Provide for sustainable ecosystem based management. Maintain healthy and diverse forested stands for wildlife, recreation and the production of forest products.

Soil and Topography: Topography is generally flat. Soils are generally Greycalm and Croswell sands on the uplands and Tawas peats on the lowlands.

Ownership Patterns, Development, and Land Use in and Around the Compartment: This compartment and the surrounding area is made up of primarily state owned lands. There are some private parcels scattered through the area

Unique, Natural Features: None known

Archeological, Historical, and Cultural Features: None known

Special Management Designations or Considerations: None known.

Watershed and Fisheries Considerations: None Known

Wildlife Habitat Considerations: Deer, grouse, woodcock, turkey.

Mineral Resource and Development Concerns and/or Restrictions:

Sections 30 - 33, T24N-R1E, & Section 3, T23N-R1E, Ogemaw County

Surface sediments consist of ice-contact and glacial outwash sand and gravel and postglacial alluvium. The glacial drift thickness varies between 400 and 600 feet. Beneath the glacial drift are the Mississippian Michigan Formation, Marshall Sandstone and Coldwater Shale. The Michigan is quarried for gypsum and the Marshall has been used as a building stone. The nearest gravel pit is located one mile to the west and potential is thought to be good. A clay pit is located in Section 31. The Rose City Fields are located two miles to the northeast. The fields have produced over 9.3 million BO and 9.9 Bcf gas from the Devonian Richfield Formation and are in secondary recovery operations currently. The main field also produces from

the Prairie du Chien, and has produced over 31 Bcf gas and 200,000 BO. None of the State land is currently leased in the compartment.

Vehicle Access: Vehicle access is very good due to high ground and a large amount of poor dirt roads (two tracks).

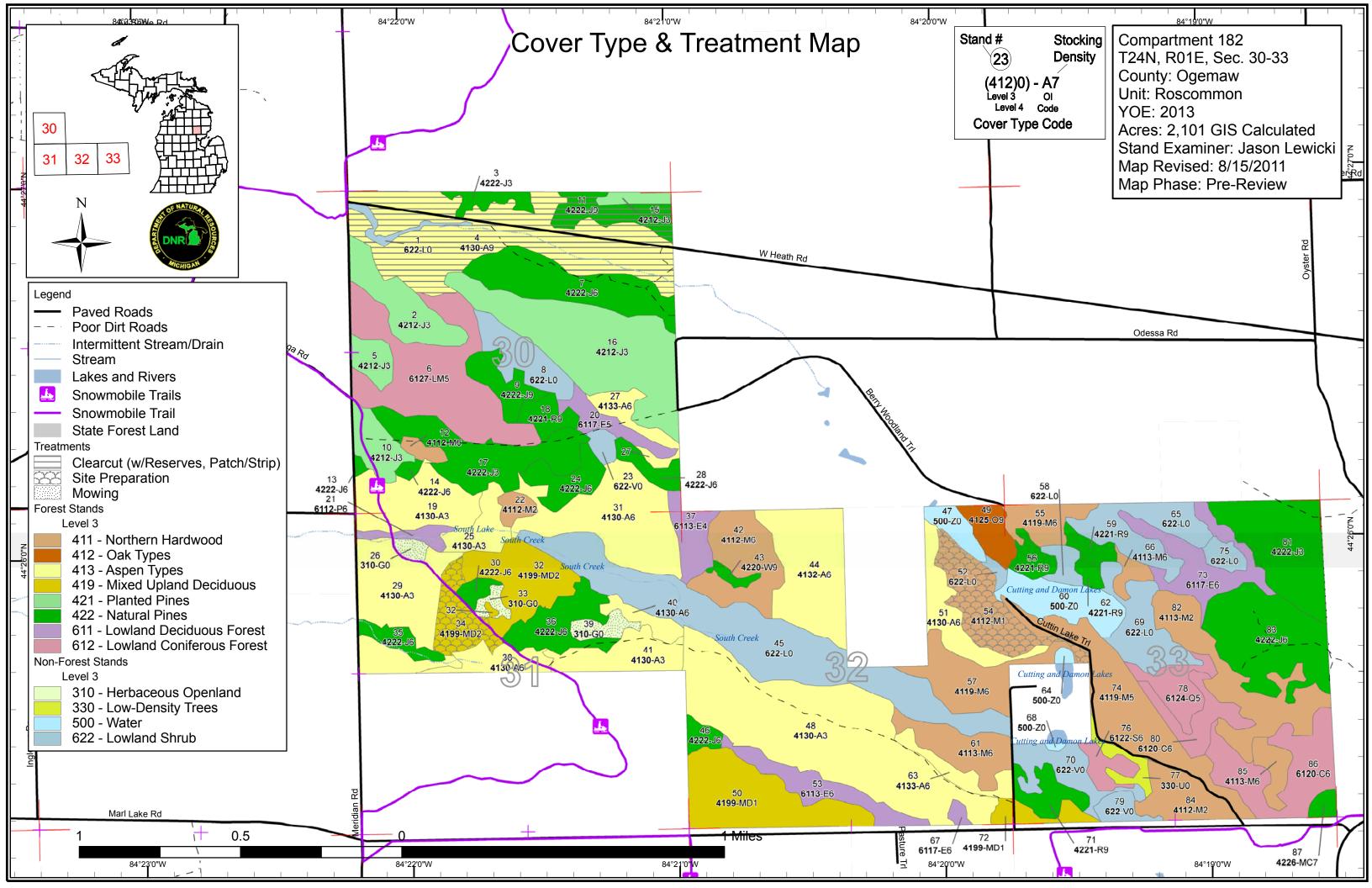
Survey Needs: None at this time

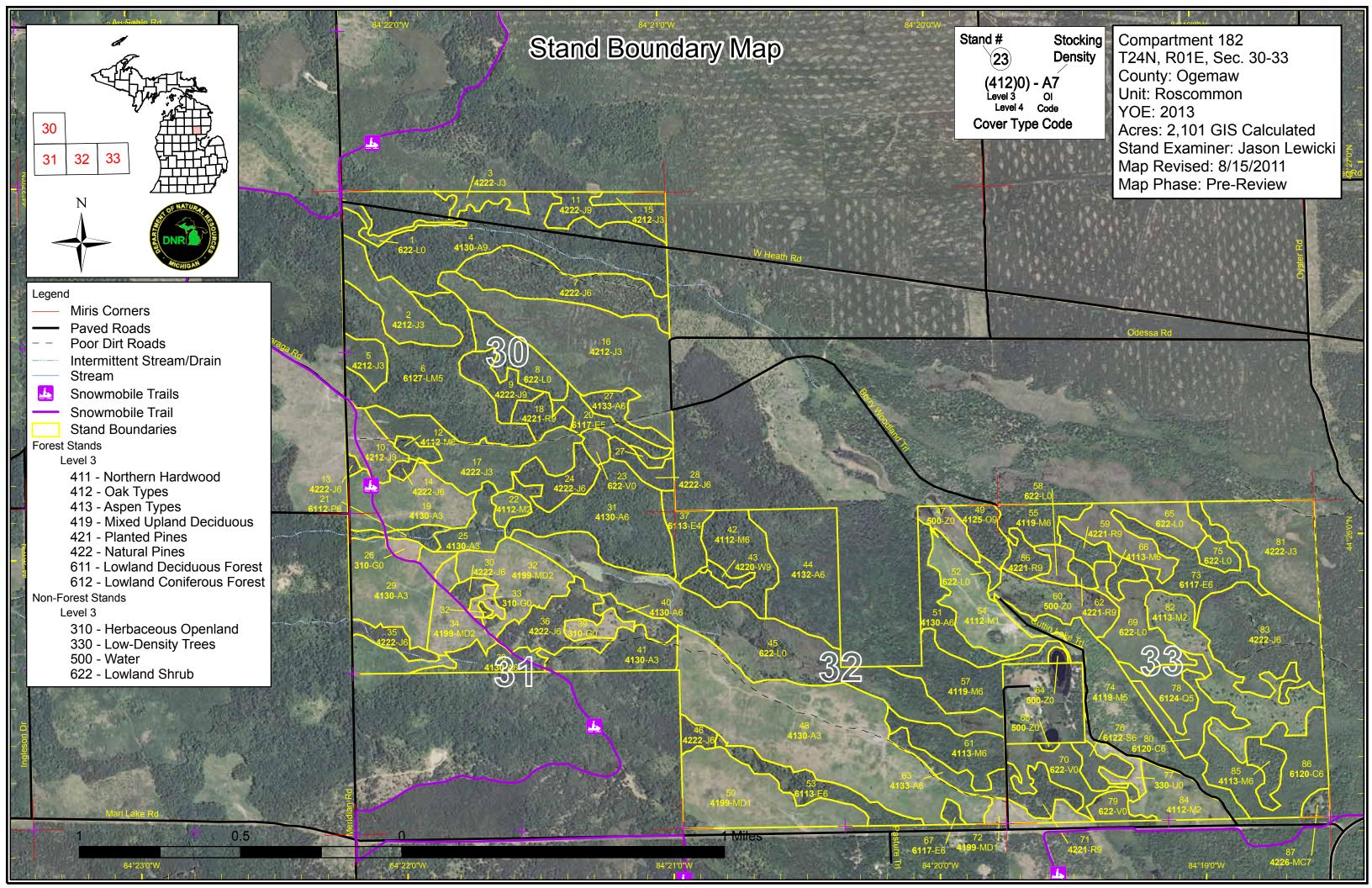
Recreational Facilities and Opportunities: Opportunities include hunting and snowmobiling. The St. Helen snowmobile trail runs on the west side of this compartment.

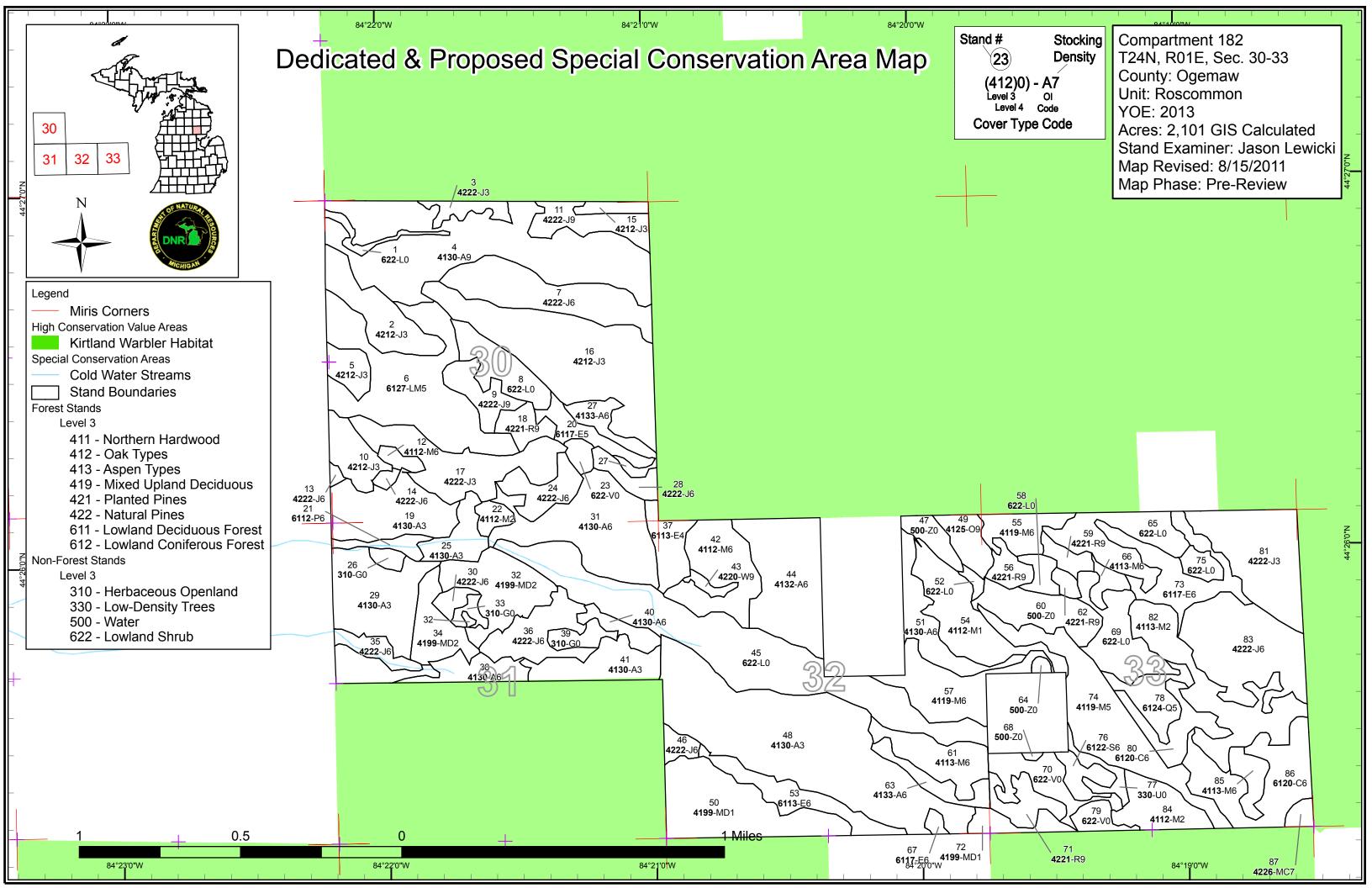
Fire Protection: This compartment and surrounding areas contain large expanses of jack pine cover types. This makes this area prone to large wildfires.

Additional Compartment Information:

- > The following 5 reports from the Inventory System:
 - **♦** Cover Type by Age Class
 - **♦** Cover Type by Management Objective
 - **♦** Compartment Volume Summary
 - **♦** Proposed Treatments No Limiting Factors
 - **♦** Proposed Treatments With Limiting Factors
- > The following information is displayed, where pertinent, on the attached compartment maps:
 - **♦** Base feature information, stand numbers, cover types
 - **♦** Proposed treatments
 - **♦** Proposed road access system
 - ♦ Suggested potential old growth







Roscommon Mgt. Unit

Jason Lewicki : Examiner



Age Class																	
	¥or		, %	0.0	, p		do de	\$ / ·	80.00	, R. J.	\$ 6	8.0	00,00	SL ZU	, o Ja	RE /	, \$ ²
Aspen	0	263	15	0	54	132	118	0	0	0	0	0	0	0	0	581	<u> </u>
Bog	32	0	0	0	0	0	0	0	0	0	0	0	0	0	0	32	ļ
Cedar	0	0	0	0	0	0	0	0	44	0	0	18	0	0	0	61	l
Herbaceous Openland	15	0	0	0	0	0	0	0	0	0	0	0	0	0	0	15	ĺ
Jack Pine	0	0	255	0	46	57	91	0	19	0	0	0	0	0	0	467	[
Low-Density Trees	7	0	0	0	0	0	0	0	0	0	0	0	0	0	0	7	[
Lowland Aspen/Balsam Poplar	0	0	0	0	0	0	7	0	0	0	0	0	0	0	0	7	[
Lowland Conifers	0	0	0	0	0	81	0	0	0	0	0	17	0	0	0	98	[
Lowland Deciduous	0	0	0	0	0	22	0	61	0	0	0	0	0	0	0	84	[
Lowland Shrub	218	0	0	0	0	0	0	0	0	0	0	0	0	0	0	218	1
Lowland Spruce/Fir	0	0	0	0	0	0	0	0	9	0	0	0	0	0	0	9	[
Mixed Upland Deciduous	0	120	0	0	0	0	0	0	0	0	0	0	0	0	0	120	1
Natural Mixed Pines	0	0	0	0	0	0	0	0	4	0	0	0	0	0	0	4	[
Northern Hardwood	0	59	56	59	16	32	29	42	10	0	0	0	0	0	0	303	[
Oak	0	0	0	0	0	0	0	0	13	0	0	0	0	0	0	13	[
Red Pine	0	0	0	0	0	0	10	0	18	13	0	0	0	0	0	41	[
Water	38	0	0	0	0	0	0	0	0	0	0	0	0	0	0	38	[
White Pine	0	0	0	0	0	0	0	0	0	0	0	3	0	0	0	3	ĺ
Total	310	442	325	59	116	324	255	103	117	13	0	38	0	0	0	2101	



Table 2 – Proposed Treatment Summaries

Roscommon Mgt. Unit

Year of Entry 2013

Compartment 182

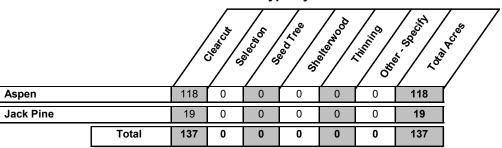
Total Compartment Acres: 2101

Acres by Treatment Type

Commercial Harvest - 137 Site Prep - 57 Tree Planting - 0 Prescribed Burn - 0 Other - 0

Habitat Cut - 0 Opening Maintenance - 15 Tree Seeding - 0 Pesticide - 0

Cover Type by Harvest Method



S t a		Rosco	ommon Mgt. Unit			eatments Pre Limiting Fact		Compartment: 182 Year of Entry 2013	DRR MATURAL PROPERTY OF THE PR
n d	Treatment Name	Acres	Stage1 CoverType	Size Density	Stand Age	Treatment Type	Treatment Method	Cover Type Objective	Approval Status
4	71182004-Cut	118.1	4130 - Aspen	High Density Log	52	Harvest	Clearcut with Reserves	4130 - Aspen	Cmpt. Review Proposal
Spec Othe	s: areas al r ments:		th 2" spec and regener ale and west side and v					inability. Apply retention	along wet
11	71182011-Cut	18.8	42220 - Natural Jack Pine	High Density Log	74	Harvest	Clearcut with Reserves	42120 - Planted Jack Pine	Cmpt. Review Proposal
Preso Spec			th 2 " spec and manage e a few red pine for ret		nt/seed j	ack pine in areas	s that don't regenerate	to aspen. Evaluate after	raspen
Othe Com	<u>r</u> ments:								
Next Steps	<u>3:</u>								
34	71182034- Prep	19.9	4199 - Other Mixed Upland Deciduous	Medium Density Saplin	6	Site Prep	Chopping	42111 - Planted Red Pine, Mixed Deciduous	Cmpt. Review Proposal
Spec Othe	s: (parvha)	-	ner roller chopping or h	erbiciding cherry br	ush then	trench and plant	t appropriate pine spec	ies, Kotar indicates a re	ed pine

Low Density

Sapling

7

0

Prescription Apply site prep by either roller chopping or herbicide. Follow up by trenching and planting red pine. Red pine in adjacent stand and general area

Site Prep

do very well. Good red pine site. Area Biologist would like to interplant acorns with red pine. Interplant acorns within red pine trenches unless

Non-Forest

Management

Chopping

Mowing

<u>Next</u>

54

Specs:

Other Comments:

Next Steps:

26

71182054-

Prep

NF_71182026- 3.7

Steps:

Trench/plant red pine after site prep.

funding or acorn availibility fall through.

4112 - Maple,

Beech, Cherry

Association

Follow up site prep with trenching and planting to red pine.

Non-Forested

37.6

Specs:

Cmpt. Review

Proposal

Cmpt. Review

Proposal

42111 - Planted Red

Pine, Mixed

Deciduous

3102 - Grass

s t		Roscom	ımon Mgt. Unit			atments Preso Limiting Facto	Compartment: 182 Year of Entry 2013	WATURAL PRODUCTION OF THE PROPERTY OF THE PROP	
a n d	Treatment Name	Acres	Stage1 CoverType	Size Density	Stand Age	Treatment Type	Treatment Method	Cover Type Objective	Approval Status
33	NF_71182033- NonFor	3.9	Non-Forested		0	Non-Forest Management	Mowing	3102 - Grass	Cmpt. Review Proposal
Pres Spec	cription es:								
Othe Com	<u>r</u> ments:								
Next Step									
39	NF_71182039- NonFor	7.3	Non-Forested		0	Non-Forest Management	Mowing	3102 - Grass	Cmpt. Review Proposal
Pres Spec	cription :s:								
Othe Com	<u>r</u> ments:								
Next Step									

Total Treatment Acreage Proposed: 209.3

S t a		Roscomi	mon Mgt. Unit	Table 4		ents Prescrib ng Factor	Compartment: 182 Year of Entry 2013	DNR DNR	
n d	Treatment Name	Acres	Stage1 CoverType	Size Density	Stand Age	Treatment Type	Treatment Method	Cover Type Objective	Approval Status
			#Error						
Preso Spec	cription s:								
Other Comr	_								
Next Steps	<u>s:</u>								
	ng Factor and N ment Reason	<u>lo</u>							

Total Treatment Acreage Proposed:

0

Out of YOE -- Treatments Prescribed with No Limiting Factor

Year of Entry: 2013

									MICHIGAN
Treatme Name		Acres	Stage1 CoverType	Size Density	Stand Age	Treatment Type	Treatment Method	Cover Type Objective	Approval Status
71048_Ou OE_1-C		2.2				Harvest	Low Thinning	42111 - Planted Red Pine, Mixed Deciduous	Cmpt. Review Proposal
Prescription Specs:		o 120 SF e possible		improving the qu	ality of the	stand, no reter	ntion other than residual	RP, save areas heavy to	o oak understory
Other Comments:	cut w	iht stand	to the west in 71046						
Next Steps:	mana	age for uti	lity poles next YOE						
71048_Ou OE-Cu		4.0			0	Harvest	Clearcut with Reserves	4131 - Aspen, Oak	Cmpt. Review Proposal
Prescription Specs:	trees	, address	green-up concerns of	on the east side o	of this stand	d if still a proble	t/W pine SL for diversity, em, dormant season cut ench and plant RP if reg	to promote vigorous spr	
Other Comments:	cut w	vith stand	to the west in 71046						
Next Steps:									
71118_Ou OE-Cu		6.6			0	Harvest	Clearcut with Reserves	4131 - Aspen, Oak	Cmpt. Review Proposal
Prescription Specs:	areas	s in the no	orth part of the stand f aspen/oak/pine to a	for BMP reasons	. leave out	areas with hea	uals. buffer low marshy gavy R/W pine component ration alternative is to pla	t for diversity/retention/v	isuals. Any
Other Comments:	treat	with stand	d to the west in 7111	7, add proper pro	tection spe	ecs to ensure to	rail staus open to snowm	obiles during hauling	
Next Steps:									

<u>Prescription</u> thin to 90-120 SF/Acre so as to enhance old growth/bio-diversity characteristics

Specs:

ther stand has a dense A/RM understory which will need to be addressed with appropriate sale specs, save W3 understory where possible, treat

Harvest

Low Thinning

42260 - Natural

Pine, Mixed

Deciduous

Cmpt. Review

Proposal

Comments: stand to the west in 71163when this stand is treated (same stand)

Next Steps:

Total Treatment

71165_OutOfY 5.1

OE-Cut

Acreage Proposed: 17.9

s t	Roscommon Mgt. Unit			5 – Fo	orested Sta	Compartment: 182 Year of Entry: 2013
a n d	Level 4 Cover Type	Size Density	Acres	Stand Age	BA Range	General Comments:
2	42120 - Planted Jack Pine	High Density Sapling	28.7	16		Seeded high water table jack pine.
3	42220 - Natural Jack Pine	High Density Sapling	7.8	16		
4	4130 - Aspen	High Density Log	118.1	52	81-110	Large stand of overmature quaking aspen. Old OI notes indicate area was "KG bladed" in1959. Aspen is in decline and has evidence of hypoxylon and heart rot. Some scattered red and jack pine. Stand contains a few narrow drainages that flow west towards the AuSable via east creek. One drainage may be difficult to cross and access south west part of stand. Could possibly be crossed frozen, dry or with mats.
5	42120 - Planted Jack Pine	High Density Sapling	10.3	16		seeded high water table jack pine.
6	6127 - Lowland Pine	Medium Density Pole	81.0	45	51-80	Mixed stand of aspen/red maple and clumps of red pine on higher spots. Some open wet areas that have little canopy cover. Entire stand is on a high water table with standing water during wet times. Your guess is as good as mine on it's cover type.
7	42220 - Natural Jack Pine	High Density Pole	45.9	32	51-80	
9	42220 - Natural Jack Pine	High Density Log	14.8	55	51-80	Jack pine stand on high water table.Some areas of quaking aspen along with some scattered red pine.
10	42120 - Planted Jack Pine	High Density Sapling	16.2	16		
11	42220 - Natural Jack Pine	High Density Log	18.8	74	81-110	Old jack pine sawtimber stand that is in decline. Stand is mixed with red maple, aspen and some red pine. More aspen on western side. Seems to be good jack pine site.
12	4112 - Maple, Beech, Cherry Association	High Density Pole	4.3	55	81-110	Small stand of red maple on high water table. Holds water in spring and wet times. Some oak on higher hummocks.
13	42220 - Natural Jack Pine	High Density Pole	1.4	45	51-80	
14	42220 - Natural Jack Pine	High Density Pole	2.2	40	81-110	Small stand of jack pine with some oak and mixed pine.
15	42120 - Planted Jack Pine	High Density Sapling	5.2	17		
16	42120 - Planted Jack Pine	High Density Sapling	90.4	16		
17	42220 - Natural Jack Pine	High Density Sapling	45.6	16		High water table seeded in jack pine,

s t	Roscommo		5 – Fo	orested Sta	rinds Compartment: 182 Year of Entry: 2013	
a n d	Level 4 Cover Type	Size Density	Acres	Stand Age	BA Range	General Comments:
18	42210 - Natural Red Pine	High Density Log	9.9	55	81-110	Natural red pine stand on high water tale. Hummocky ground. Good growth potential.
19	4130 - Aspen	High Density Sapling	39.1	6		
20	6117 - Lowland Deciduous, Mixed Coniferous	Medium Density Pole	12.3	65	51-80	Drainage
21	6112 - Lowland Aspen	High Density Pole	6.7	55	81-110	Narrow wet aspen drainage. Some beaver activity on east side. Muscle wood in some areas of understory.
22	4112 - Maple, Beech, Cherry Association	Medium Density	5.7	16		
24	42220 - Natural Jack Pine	High Density Pole	16.0	55	81-110	Jack pine standon high water table mixed with some red pine.
25	4130 - Aspen	High Density Sapling	14.7	16		Wet swale cuts through middle of stand. Current beaver activity creating some ponding. Good wood duck habitat.
<u></u> 27	4133 - Aspen, Mixed Pine	High Density Pole	12.9	45	51-80	
28	42220 - Natural Jack Pine	High Density Pole	8.7	45	81-110	Larger jack pine on north west end mixed with sawtimber red pine. Most of the stand is thick pole timber jack pine.
 29	4130 - Aspen	High Density Sapling	56.9	6		
30	42220 - Natural Jack Pine	High Density Pole	4.7	40	81-110	Probably regenerated by old St. Helen Fire.
31	4130 - Aspen	High Density Pole	61.1	41	51-80	Quaking aspen stand on hummocky ground with high water table. Old Ol indicated year of origin at 1960. It's not believed to be that old.
32	4199 - Other Mixed Upland Deciduous	Medium Density	35.7	6		
34	4199 - Other Mixed Upland Deciduous	Medium Density	19.9	6		Oak regeneration failure that is now growing scattered pin cherry.
35	42220 - Natural Jack Pine	High Density Pole	9.0	45	51-80	
36	42220 - Natural Jack Pine	High Density Pole	25.6	40	51-80	Natural jack pine stand. Some older ages of jack pine with evidence of fire scars. Regenerated from old(1960's) St.Helen fire.
37	6113 - Lowland Maple	Low Density Pole	15.3	65	1-50	

Roscommon	i wgt. Omt			Jiested Ota	Year of Entry: 2013
Level 4 Cover Type	Size Density	Acres	Stand Age	BA Range	General Comments:
4130 - Aspen	High Density Pole	14.9	45		
4130 - Aspen	High Density Pole	8.4	45	51-80	
4130 - Aspen	High Density Sapling	23.9	1		Harvested early spring of 2011 with stand and compartment to the south. "Beaver slide aspen".
4112 - Maple, Beech, Cherry Association	High Density Pole	36.3	65	51-80	Red maple pole timber stand with some quaking aspen mixed in, Hummocky ground with high watter table. Scattered oaks.
42200 - Natural White Pine	High Density Log	3.2	100	111-140	
4132 - Aspen, Jack Pine	High Density Pole	54.1	38	51-80	
42220 - Natural Jack Pine	High Density Pole	5.5	40	51-80	Natural jack pine regenerated from old St. Helen fire of mid 60's. Narrow drainage flows through stand.
4130 - Aspen	High Density Sapling	143.1	6		Poor quality quaking aspen mixed with heavy cherry.
4125 - Black, N. Pin Oak	High Density Log	12.7	78	81-110	Black oak stand with some red pine and areas of aspen. Some areas on the north end have most of the aspen cut by beavers.
4199 - Other Mixed Upland Deciduous	Low Density Sapling	54.4	6		Oak regen failure that was suplemental planted to red pine.
4130 - Aspen	High Density Pole	22.8	45	81-110	Quaking aspen stand with scattered super canopy red pine sawtimber.
6113 - Lowland Maple	High Density Pole	22.4	45	1-50	Red maple drainage. Some open wet areas and a few small higher areas growing some oak.
4112 - Maple, Beech, Cherry Association	Low Density Sapling	37.6	7		Oak clear cut from last entry that sprouted to mostly low density red maple. Some quaking aspen on south west edge.
4119 - Mixed Northern Hardwoods	High Density Pole	15.8	38	51-80	red maple and oak stump sprout stand. Some super canopy red pine.
42210 - Natural Red Pine	High Density Log	8.3	78	111-140	Nice, natural red pine stand.
4119 - Mixed Northern Hardwoods	High Density Pole	32.1	45	51-80	Red maple pole timber stand with some super canopy pine and oak.
42210 - Natural Red Pine	High Density Log	6.6	78	81-110	
	Level 4 Cover Type 4130 - Aspen 4130 - Aspen 4130 - Aspen 4112 - Maple, Beech, Cherry Association 42200 - Natural White Pine 4132 - Aspen, Jack Pine 4130 - Aspen 4125 - Black, N. Pin Oak 4199 - Other Mixed Upland Deciduous 4130 - Aspen 6113 - Lowland Maple 4112 - Maple, Beech, Cherry Association 4119 - Mixed Northern Hardwoods 42210 - Natural Red Pine 4119 - Mixed Northern Hardwoods	Cover TypeDensity4130 - AspenHigh Density Pole4130 - AspenHigh Density Pole4112 - Maple, Beech, Cherry AssociationHigh Density Sapling42200 - Natural White PineHigh Density Pole42220 - Natural White PineHigh Density Pole42220 - Natural Jack PineHigh Density Pole4130 - AspenHigh Density Sapling4125 - Black, N. Pin OakHigh Density Sapling4199 - Other Mixed Upland DeciduousLow Density Sapling4130 - AspenHigh Density Pole6113 - Lowland Maple Cherry AssociationHigh Density Pole4119 - Mixed Northern HardwoodsLow Density Sapling42210 - Natural Red PineHigh Density Pole41210 - Natural Red PineHigh Density Pole41210 - Natural Red PineHigh Density Pole42210 - Natural Red PineHigh Density Pole	Level 4 Cover Type Polesity Acres 4130 - Aspen High Density Pole 4130 - Aspen High Density Pole 4130 - Aspen High Density Pole 4130 - Aspen High Density Sapling 4112 - Maple, Beech, Cherry Association High Density Pole 42200 - Natural White Pine High Density High Density High Density Hole 42220 - Natural Jack Pine High Density Pole 4130 - Aspen High Density Pole 4130 - Aspen High Density Sapling 143.1 4125 - Black, N. Pin Oak High Density Sapling 4130 - Aspen High Density Sapling 4130 - Aspen High Density Sapling 4130 - Aspen High Density Pole 4130 - Aspen High Density Sapling 54.4 4130 - Aspen High Density Pole 4130 - Aspen High Density Sapling 54.4 4130 - Aspen High Density Pole 4130 - Aspen High Density Pole 4112 - Maple, Beech, Cherry Association 4119 - Mixed Northern Hardwoods High Density Pole 42210 - Natural Red Pine High Density Pole 42210 - Natural Red High Density Pole	Level 4 Cover Type Size Density Acres Age 4130 - Aspen High Density Pole 14.9 45 4130 - Aspen High Density Pole 8.4 45 4130 - Aspen High Density Sapling 23.9 1 4112 - Maple, Beech, Cherry Association High Density Pole 36.3 65 42200 - Natural White Pine High Density Log 3.2 100 4132 - Aspen, Jack Pine Pine High Density Pole 54.1 38 42220 - Natural Jack Pine Pole High Density Pole 5.5 40 4130 - Aspen High Density Sapling 143.1 6 6 4199 - Other Mixed Upland Deciduous Low Density Sapling 54.4 6 4130 - Aspen High Density Pole 22.8 45 6113 - Lowland Maple High Density Pole 22.8 45 4112 - Maple, Beech, Cherry Association Low Density Pole 37.6 7 4119 - Mixed Northern Hardwoods High Density Pole 8.3 78 42210 - Natural Red Pine High Density Pole 32.1 45 <t< td=""><td>Level 4 Cover Type Size Density Acres Stand Age BA Range 4130 - Aspen High Density Pole 14.9 45 4130 - Aspen High Density Pole 8.4 45 51-80 4130 - Aspen High Density Sapling 23.9 1 1 4112 - Maple, Beech, Cherry Association High Density Pole 36.3 65 51-80 42200 - Natural White Pine High Density Log 3.2 100 111-140 4132 - Aspen, Jack Pine High Density Pole 54.1 38 51-80 41220 - Natural Jack Pine High Density Pole 5.5 40 51-80 4130 - Aspen High Density Sapling 143.1 6 81-110 4199 - Other Mixed Upland Deciduous Low Density Sapling 54.4 6 81-110 4113 - Lowland Maple High Density Pole 22.8 45 81-110 4112 - Maple, Beech, Cherry Association Low Density Sapling 37.6 7 4119 - Mixed Northerm Hardwoods High Density Pole 15.8 38 51-80</td></t<>	Level 4 Cover Type Size Density Acres Stand Age BA Range 4130 - Aspen High Density Pole 14.9 45 4130 - Aspen High Density Pole 8.4 45 51-80 4130 - Aspen High Density Sapling 23.9 1 1 4112 - Maple, Beech, Cherry Association High Density Pole 36.3 65 51-80 42200 - Natural White Pine High Density Log 3.2 100 111-140 4132 - Aspen, Jack Pine High Density Pole 54.1 38 51-80 41220 - Natural Jack Pine High Density Pole 5.5 40 51-80 4130 - Aspen High Density Sapling 143.1 6 81-110 4199 - Other Mixed Upland Deciduous Low Density Sapling 54.4 6 81-110 4113 - Lowland Maple High Density Pole 22.8 45 81-110 4112 - Maple, Beech, Cherry Association Low Density Sapling 37.6 7 4119 - Mixed Northerm Hardwoods High Density Pole 15.8 38 51-80

5 - Forested Stands

Roscommon Mgt. Unit

Compartment: 182

Noscommon lingt. Onit					Year of Entry: 2013
Level 4 Cover Type	Size Density	Acres	Stand Age	BA Range	General Comments:
4113 - R.Maple, Conifer	High Density Pole	24.9	55	51-80	Red maple stand on high water table. Some wet areas holding water. Some scattered oak on drier hummocks.
42210 - Natural Red Pine	High Density Log	3.4	78	111-140	Natural red pine stand
4133 - Aspen, Mixed Pine	High Density Pole	11.4	45	51-80	Thin strip of aspen mixed with old oak on north side of trail road that probably should have been cut with stand to the south. Origin is probably from 1960's St. Helen fire.
4113 - R.Maple, Conifer	High Density Pole	5.7	65	81-110	
6117 - Lowland Deciduous, Mixed Coniferous	High Density Pole	2.4	65	51-80	
42210 - Natural Red Pine	High Density Log	13.2	88	81-110	
4199 - Other Mixed Upland Deciduous	Low Density Sapling	9.7	6		Oak regen failure that was supplement planted with red pine.
6117 - Lowland Deciduous, Mixed Coniferous	High Density Pole	31.0	65	81-110	Wet red maple stand with areas of tag alder. Some patches of larger pine.
4119 - Mixed Northern Hardwoods	Medium Density Pole	58.6	26	1-50	Red maple and cherry stump sprout stand. Some low density open areas. A few clones of aspen. Some bigtooth aspen along east swamp edge.
6122 - Black Spruce	High Density Pole	9.2	75	51-80	Slow growing black spruce. Rings difficult to count.
6124 - Lowland Spruce- Fir	Medium Density Pole	16.8	100		
6120 - Lowland Cedar	High Density Pole	17.6	100		
42220 - Natural Jack Pine	High Density Sapling	50.6	16		Seeded jack pine stand. Good oak mix.
4113 - R.Maple, Conifer	Medium Density	49.9	15	1-50	Oak regeneration failure. Stand was seed tree cut leaving scattered, large, old oak. Stand regenerated to scattered stump sprout red maple. Large areas of low density red maple and pine.
42220 - Natural Jack Pine	High Density Pole	59.8	55	51-80	Jack pine stand with some older super canopy oak and red pine. Some areas have quaking aspen mixed in.
4112 - Maple, Beech, Cherry Association	Medium Density	21.9	6		
	Level 4 Cover Type 4113 - R.Maple, Conifer 42210 - Natural Red Pine 4133 - Aspen, Mixed Pine 4113 - R.Maple, Conifer 6117 - Lowland Deciduous, Mixed Coniferous 42210 - Natural Red Pine 4199 - Other Mixed Upland Deciduous Mixed Coniferous 4119 - Mixed Northern Hardwoods 6122 - Black Spruce 6124 - Lowland Spruce-Fir 6120 - Lowland Cedar 42220 - Natural Jack Pine 4113 - R.Maple, Conifer	Level 4 Cover Type 4113 - R.Maple, Conifer 42210 - Natural Red Pine 4133 - Aspen, Mixed Pine 4113 - R.Maple, Conifer 4113 - R.Maple, Conifer 6117 - Lowland Deciduous, Mixed Coniferous 42210 - Natural Red Pine 4199 - Other Mixed Upland Deciduous, Mixed Coniferous 4119 - Mixed Northern Hardwoods 6122 - Black Spruce 6124 - Lowland Spruce-Fir 6120 - Lowland Cedar High Density Pole 42220 - Natural Jack Pine 4113 - R.Maple, Conifer Medium Density Pole 42220 - Natural Jack Pine 4113 - R.Maple, Conifer Medium Density Pole 42220 - Natural Jack Pine High Density Pole High Density Pole	Level 4 Cover Type Bize Density Acres 4113 - R.Maple, Conifer High Density Pole 42210 - Natural Red Pine High Density Log 4133 - Aspen, Mixed Pine High Density Pole 4113 - R.Maple, Conifer High Density Pole 5.7 6117 - Lowland Deciduous, Mixed Coniferous High Density Pole 42210 - Natural Red Pine High Density Pole 4199 - Other Mixed Upland Deciduous High Density Sapling 6117 - Lowland Deciduous, Mixed Coniferous High Density Pole 31.0 6117 - Lowland Deciduous, Mixed Coniferous High Density Pole 6120 - Black Spruce High Density Pole 6122 - Black Spruce High Density Pole 6124 - Lowland Spruce- Fir Density Pole 6120 - Lowland Cedar High Density Pole 42220 - Natural Jack Pine High Density Pole 439.9 44113 - R.Maple, Conifer Medium Density Pole 4412 - Maple, Beech, Medium Density Pole 59.8 4112 - Maple, Beech, Medium Density Pole	Level 4 Cover Type Size Density Acres Age 4113 - R.Maple, Conifer Pole High Density Pole 24.9 55 42210 - Natural Red Pine High Density Log 3.4 78 4133 - Aspen, Mixed Pine High Density Pole 11.4 45 4113 - R.Maple, Conifer Pine High Density Pole 5.7 65 6117 - Lowland Deciduous, Mixed Coniferous High Density Pole 2.4 65 42210 - Natural Red Pine High Density Log 13.2 88 4199 - Other Mixed Upland Deciduous Sixed Coniferous Low Density Pole 9.7 6 6117 - Lowland Deciduous, Mixed Coniferous High Density Pole 31.0 65 6117 - Lowland Deciduous, Mixed Conifer Outley Pole 58.6 26 6117 - Lowland Spruce Pole High Density Pole 58.6 26 6122 - Black Spruce Fir High Density Pole 9.2 75 6124 - Lowland Spruce Fir Medium Density Pole 16.8 100 6120 - Lowland Cedar Pine High Density Pole 17.6 100 4113 - R.Maple, Conifer Pine	Level 4 Cover Type Size Density Acres Stand Age BA Range 4113 - R. Maple, Conifer Pine High Density Pole 24.9 55 51-80 42210 - Natural Red Pine High Density Log 3.4 78 111-140 4133 - Aspen, Mixed Pine High Density Pole 11.4 45 51-80 4113 - R. Maple, Conifer Pine High Density Pole 5.7 65 81-110 6117 - Lowland Deciduous, Mixed Coniferous High Density Pole 13.2 88 81-110 4199 - Other Mixed Upland Deciduous, Mixed Coniferous Low Density Sapling 9.7 6 81-110 6117 - Lowland Deciduous, Mixed Coniferous High Density Pole 31.0 65 81-110 4119 - Mixed Northern Hardwoods Medium Density Pole 58.6 26 1-50 6124 - Lowland Spruce- Fir Medium Density Pole 16.8 100 6120 - Lowland Cedar Pine High Density Pole 17.6 100 42220 - Natural Jack Pine High Density Sapling 50.6 16 4113 - R.Maple, Conifer Pole Medium Pole

5 - Forested Stands

Roscommon Mgt. Unit

Compartment: 182

s t	Roscommor	n Mgt. Unit		5 – Fo	orested Sta	Compartment: 182 Year of Entry: 2013
a n d	Level 4 Cover Type	Size Density	Acres	Stand Age	BA Range	General Comments:
85	4113 - R.Maple, Conifer	High Density Pole	9.9	75	51-80	Red maple, balsam fir stand surrounded by swamp. Some scattered black and white oak. Large white pine and even some hemlock on edges and south end.
86	6120 - Lowland Cedar	High Density Pole	43.8	75	81-110	
87	42260 - Natural Pine, Mixed Deciduous	Low Density Log	4.0	75	1-50	Area surrounding old house that was aquired in the adjacent 40 acres.

Compartment: 182 Year of Entry: 2013



Stand	Cover Type	Acres	Managed Site	Management Priority (Objective)	General Comments:	MICHIGAN
1	6220 - Alder/willow	5.1	No	Unspecified		
8	6220 - Alder/willow	21.8	No	Unspecified		
23	6225 - Bog	4.7	No	Unspecified		
26	3102 - Grass	3.7	Yes	High (NonForested)		
33	3102 - Grass	3.9	Yes	High (NonForested)		
39	3102 - Grass	7.3	Yes	High (NonForested)		
45	6220 - Alder/willow	113.9	No	Unspecified		
47	50 - Water	9.2	No	Unspecified		
52	6220 - Alder/willow	2.4	No	Unspecified		
58	6220 - Alder/willow	6.6	No	Unspecified		
60	50 - Water	26.5	No	Unspecified		
64	50 - Water	1.7	No	Unspecified		
65	6220 - Alder/willow	33.3	No	Unspecified		
68	50 - Water	0.8	No	Unspecified		
69	6220 - Alder/willow	28.3	No	Unspecified		
70	6225 - Bog	20.1	No	Unspecified		
75	6220 - Alder/willow	6.3	No	Unspecified		
77	3302 - Low Density Conifer Trees	6.9	Planted	Jack Pine		

Roscommon Mgt. Unit

6 - Nonforested Stands

Compartment: 182 Year of Entry: 2013



Stand	Cover Type	Acres	Managed Site	Management Priority (Objective)	General Comments:
79	6225 - Bog	7.3	No	Unspecified	

Roscommon Mgt. Unit

Compartment: 182 Year of Entry: 2013



7 - PROPOSED SPECIAL CONSERVATION AREA* (SCA) DETAILS

* This is a partial list of SCAs for this compartment. Not included are those areas identified under other Department initiatives (Natural Rivers, Deer Wintering Areas, etc.). Those will be identified in separate, future map and report products.

Stand	SCA Type	SCA Name	Acres	Comments

OF NATURAL DISTRICTION OF SHIPLING AND SHIPLING SHIPLING AND SHIPLING SHIPL

8 – DEDICATED CONSERVATION AREA DETAILS

* This is a list of Dedicated Biodiversity Areas for this compartment along with a 1/4 mile buffer surrounding the compartment. Refer to Dedicated Conservation Area Map for areas that the below listed Conservation Areas are located.

Conservation Area	Туре	Description	HCVA = High Conservation Value Area SCA = Special Conservation Area	
SCA	Cold Water Stream	A coldwater stream has temperature and dissolved oxygen conditions that allow naturally-reproduced or stocked trout populations and those of other coldwater fish species (e.g., slimy sculpin) to persist from year to year. Coldwater streams in Michigan typically provide these conditions due to substantial contributions of groundwater to their stream flows. Such streams are established by Director's action and designated as trout resources by Fisheries Order 210.		
HCVA (Designated Critical Habitat	· · · · · · · · · · · · · · · · · · ·		