

GRAYLING FOREST MANAGEMENT UNIT COMPARTMENT REVIEW PRESENTATION

COMPARTMENT # 24 ENTRY YEAR: 2012

GIS Compartment Acreage: 1823 County: Oscoda

Revision Date: 9/7/2010

Stand Examiner: Craig Farrer, Forest Technician

Legal Description: T28N, R2E, Sections 4,5,8 and 9, Elmer Township.

Management Goals: Our goal is to manage and maintain a healthy, productive, and diverse ecosystem beneficial to the Prairie Warbler, Kirtland Warbler, Rough Fescue, and other prairie species. We also need to consider species diversity, visual management and multiple-use in management of this compartment. As a note, this compartment is not a designated Kirtland Warbler Management Unit.

Soils and Topography: Soil types, within this compartment consist mostly of Grayling sands, Graycalm sands and Roselawn sands. Topography of the compartment is mostly gently rolling terrain with flat areas on the west side of compartment.

Ownership Patterns, Development, and Land Use in and Around the Compartment: The compartment is comprised of one large contiguous block of state ownership and two large blocks of private ownership. The largest block of private ownership (440 acres) is found in section 8 and is well developed with private homes and seasonal cabins. The smaller block of private ownership (240 acres) is located in the south east quarter of section 9 and is the least developed. Other development and land use ongoing within this compartment consists of several gas wells, pumping station, and cycle trail.

Unique, **Natural Features (include only non-site specific and non-sensitive information):** The Prairie Warbler (<u>Dendrocia, discolor</u>.), Kirtland Warbler (<u>Dendrocia, kirtlandii</u>.), Rough Fescue (<u>Festuca scabrella</u>), Hill's Thistle and Allegheny Plum.

Archeological, Historical, and Cultural Features (include only non-site specific and non-sensitive information): None at this time.

Special Management Designations or Considerations:

Watershed and Fisheries Considerations: None.

Wildlife Habitat Considerations: To maintain existing Jack Pine forest cover types as habitat for the Prairie Warbler and the Kirtland Warbler. Secondly, to provide and manage habitat for deer, bear, grouse and turkey in the surrounding stands.

Mineral Resource and Development Concerns and/or Restrictions: Surface sediments consist of glacial outwash sand and gravel and postglacial alluvium. The glacial drift thickness varies between 600 and 800 feet. Beneath the glacial drift is the Coldwater Shale. There is not an economic use for the Coldwater Shale. The nearest gravel pit is three miles to the southeast, and gravel potential is thought to be limited. All of the

State land in the compartment has been leased and developed for oil and gas. The Antrim Shale is the producing formation in the area. Most of the compartment has been leased for oil and gas development and has been developed for Antrim gas. The compartment contains part of the Elmer Fudd Antrim Project that was formerly managed by Terra. Breitburn also has drilled a well in compartment.

Vehicle Access: The compartment is accessed from the County Roads of Eastwood Road, Hill Road and Granholm Road. Several, two tracks branch off from these roads and wind through portions of the compartment. Many of these two tracks are being used by oil and gas companies to access well sites and facilities. A cycle trail runs through section 4, 8 and 9.

Survey Needs: NE corner for section 9 is unconfirmed, a survey may be needed.

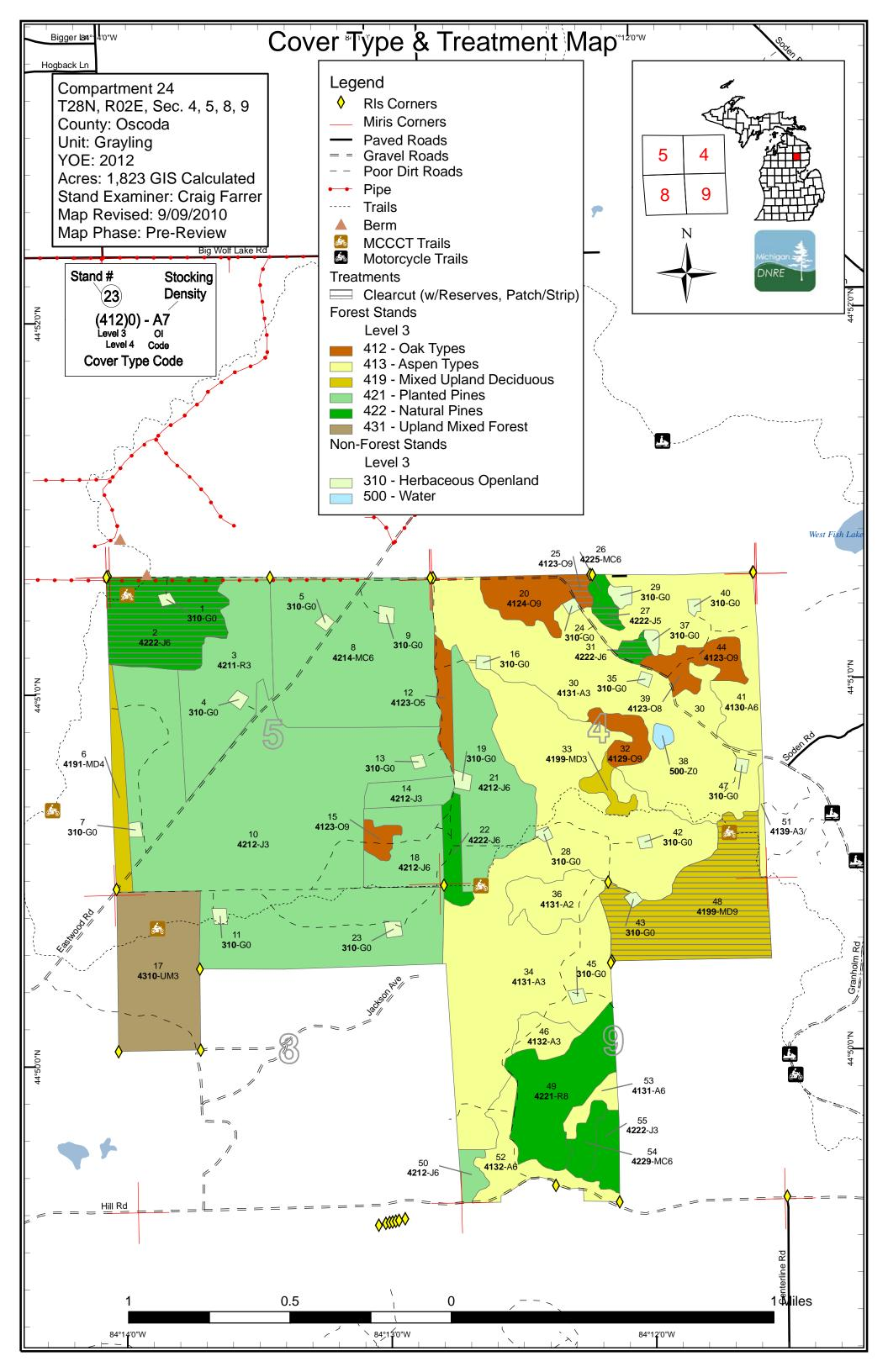
Recreational Facilities and Opportunities: The compartment receives heavy recreational use. These include hunting, bird watching, motorized cycling and mushroom hunting. The compartment contains the Hunt Creek ORV Loop.

Fire Protection: Fire protection is the responsibility of the Michigan DNRE and the Elmer Township Volunteer Fire Department. The current road system is adequate to provide access for fire suppression equipment and the closest, accessible water sources are Eleventh Lake, Oak Lake, Perry Lake and La Belle Lake.

Additional Compartment Information: Most of the northeast portion of this compartment under went salvage harvest operations in the past. This was due to windstorm damage to the area in June/July 1999.

LOTS Compartment Acreage: 1,813 acres

- > The following reports are available:
 - Cover Type by Age Class
 - Proposed Treatment Summaries
 - Dedicated Conservation Area Details
 - Listing of Forested Stands
 - Listing of Non-Forested Stands
 - Proposed Treatments No Limiting Factors
 - Proposed Treatments With Limiting Factors
- > The following information is displayed, where pertinent, on the attached compartment maps:
 - Base feature information, stand numbers, cover types, recreation trails and facilities
 - Proposed treatments
 - Proposed road access system
 - Special Conservation areas



Stand Boundary Map

Legend

Compartment 24

County: Oscoda

Unit: Grayling

YOE: 2012

10

Stand #

(23)

Level 3

T28N, R02E, Sec. 4, 5, 8, 9

Acres: 1,823 GIS Calculated

Stand Examiner: Craig Farrer

Stocking

Density

5

Map Revised: 9/09/2010

Map Phase: Pre-Review

(412)0) - A7 evel 3 OI Level 4 Code

Cover Type Code

- \diamond **RIs Corners**
- Miris Corners
- Paved Roads Gravel Roads
- Poor Dirt Roads
- Pipe
 - Trails
- Berm
- **1 MCCCT** Trails
- <u>___</u> **Snowmobile Trails**
 - **Stand Boundaries**

Forest Stands

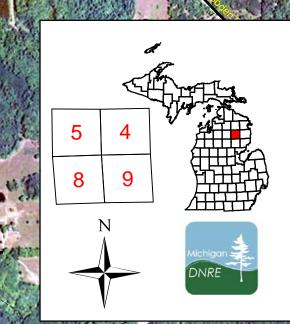
Level 3

- 412 Oak Types
- 413 Aspen Types419 Mixed Upland Deciduous421 Planted Pines
- 422 Natural Pines
- 431 Upland Mixed Forest

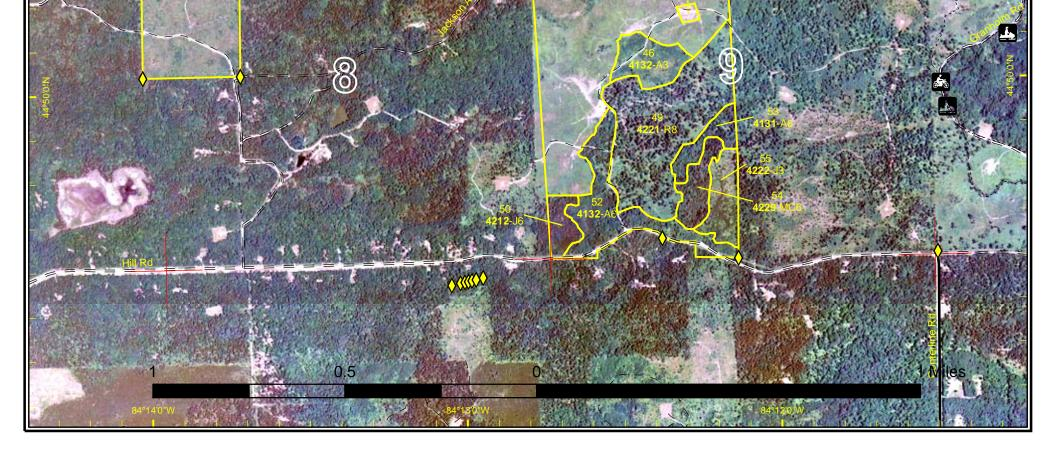
Non-Forest Stands

Level 3

310 - Herbaceous Openland 500 - Water







*Dedicated & Proposed Special Conservation Area Map

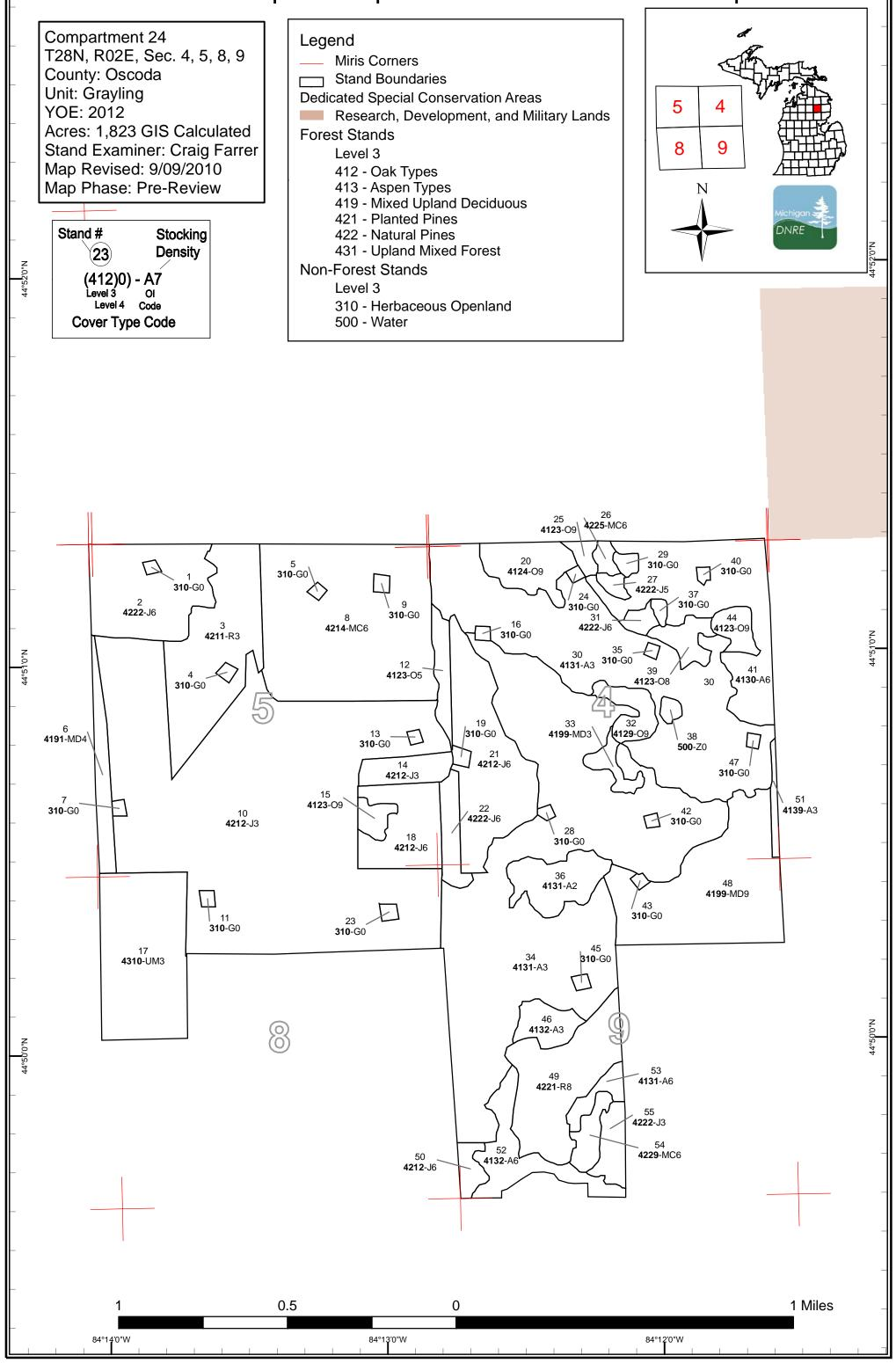


Table 1 – Total Acres by Cover Type and Age Class

Grayling Mgt. Unit

Data updated before 2:00 PM

Compartment 024 Year of Entry 2012



							Age	Class									
	Hor	Des d	°z	6 ^{7,0}	6 ²	27. 29.	100-12- 140-1-1-1-1-1-1-1-1-1-1-1-1-1-1-1-1-1-1-	30.33 5.33	89.79 89.	10,10,10,00	50 50 60 60	65.05	001.001 .	021.021	120× 1300	AND A	100
Aspen	0	301	208	84	28	8	0	0	0	0	0	0	0	0	0	629	Ι
Herbaceous Openland	26	0	0	0	0	0	0	0	0	0	0	0	0	0	0	26	I
Jack Pine	0	0	0	529	0	11	3	60	0	0	0	0	0	0	0	602	Ι
Mixed Upland Deciduous	0	0	7	17	0	0	0	0	0	0	94	0	0	0	0	118	Ι
Natural Mixed Pines	0	0	0	0	13	0	0	0	0	0	0	0	0	0	0	13	I
Oak	0	0	0	11	0	0	0	23	0	23	0	19	0	0	0	75	Ι
Planted Mixed Pines	0	0	0	147	0	0	0	0	0	0	0	0	0	0	0	147	Ι
Red Pine	0	0	0	73	0	0	0	57	0	0	0	0	0	0	0	130	Ι
Upland Mixed Forest	0	0	81	0	0	0	0	0	0	0	0	0	0	0	0	81	Ι
Water	2	0	0	0	0	0	0	0	0	0	0	0	0	0	0	2	Ι
Total	28	301	296	860	41	19	3	139	0	23	94	19	0	0	0	1823]

Table 2 – Proposed Treatment Summaries

Grayling Mgt. Unit Year of Entry 2012		D	ata u	pdateo	d befor	re 2:00	PM			Compartment Total Compartment Acres:	
			Acres	s by T	reatm	ent Ty	ре				
Commercial Harvest - 165	Site Prep - 0		Т	ree Pl	anting	- 0		Preso	cribed Burn - 0	Other - 0	
Habitat Cut - 0	Opening Maintena	nce - 0	Т	ree Se	eeding	- 0		Pesti	cide - 0		
					<u> </u>		<u> </u>	<u> </u>	Se de la composition de la com		
Jack Pi		67	0	0	0	0	0	67			
Mixed L	Jpland Deciduous	94	0	0	0	0	0	94			
Oak		4	0	0	0	0	0	4			
	Total	165	0	0	0	0	0	165			

S t		Grayling Mgt. Unit Data updated before 2:00 PM					atments Pres .imiting Fact		Compartment: 024 Year of Entry 2012		
a n d	Treatme Name		Acres	Stage1 CoverType	Size Density	Stand Age	Treatment Type	Treatment Method	Cover Type Objective	Approval Status	
2	72024002	-Cut	59.6	42220 - Natural Jack Pine	High Density Pole	68	Harvest	Clearcut with Reserves	Natural Jack Pine, Mixed Deciduous	Cmpt. Review Proposal	
Pres Spec		al harv	vest stan	id, but leave retentio	n in the form of patcl	nes or so	cattered single tr	ees.			
<u>Othe</u> Com	<u>er</u> ments:										
<u>Next</u> Step:		ench ar	nd replar	nt to Jack pine.							
25	72024025	-Cut	4.2	4123 - Red Oak	High Density Log	86	Harvest	Clearcut	Oak, Pine	Cmpt. Review Proposal	
<u>Spec</u> Othe	<u>cs:</u> to				cattered trees along North side of stand			t retention, but may or	may not meet retention a	any way). Try	
Next Step:		pe to g	jet Oak r	regeneration mixed v	vith other species su	ch as Ja	ck pine and Asp	en.			
27	72024027	-Cut	3.1	42220 - Natural Jack Pine	Medium Density Pole	54	Harvest	Clearcut	Natural Jack Pine, Mixed Deciduous	Cmpt. Review Proposal	
Pres Spec		al harv	/est, but	leave no retention d	ue to size of the star	nd.					
<u>Othe</u> Com	<u>r</u> ments:										
<u>Next</u> Step:		ench ar	nd replar	nt to Jack Pine.							
31	72024031	-Cut	4.2	42220 - Natural Jack Pine	High Density Pole	48	Harvest	Clearcut	Natural Jack Pine, Mixed Deciduous	Cmpt. Review Proposal	
Pres Spec		al harv	/est, but	leave no retention d	ue to the size of the	stand. P	rotect as much o	of the Oak regeneratior	i in the east portion of th	e stand.	
<u>Othe</u> Com	<u>er</u> ments:										
<u>Next</u> Step:		ench ar	nd replar	nt to Jack Pine.							
48	72024048	-Cut		4199 - Other Mixed Upland Deciduous	High Density Log	90	Harvest	Clearcut with Reserves	Mixed Oak	Cmpt. Review Proposal	
Pres Spec			/est stan		cre patches scattered	d through	nout the stand. L	eave one of these patc	hes in the northeast cor	ner of the stand	
<u>Othe</u> Com	r <u>ments:</u>										
<u>Next</u> Step:		ould ge	et a mix o	of Aspen and Oak al	ong with other speci	es natur	ally.				
А	Total Trea creage Pro			4.8							

S t	Data	-	ling Mgt. Unit d before 2:00 PM	Table 4		ents Prescrib ng Factor	ed with	Compartment: 024 Year of Entry 2012	
a n d	Treatment Name	Acres	Stage1 CoverType	Size Density	Stand Age	Treatment Type	Treatment Method	Cover Type Objective	Approval Status
			#Error						
Presc Specs	ription <u>s:</u>								
<u>Other</u> Comn									
<u>Next</u> <u>Steps</u>	<u>:</u>								
	ng Factor and N ment Reason	0_							
Ac	Total Treatmer reage Propose		0						

Data updated before 2:00 PM

0

Out of YOE -- Treatments Prescribed with No Limiting Factor

Year of Entry: 2012

ichigan
ONRE

Treatment Name	Acres	Stage1 CoverType	Size Density	Stand Age	Treatment Type	Treatment Method	Cover Type Objective	Approval Status
Prescription Specs:								
<u>Other</u> <u>Comments:</u>								

<u>Next</u> <u>Steps:</u>

> Total Treatment Acreage Proposed:

S t	Grayling	Grayling Mgt. Unit			orested Sta ted before	
a n d	Level 4 Cover Type	Size Density	Acres	Stand Age	BA Range	General Comments:
2	42220 - Natural Jack Pine	High Density Pole	59.6	68		Mature Jack pine stand. Some scattered Oak in overstory. Could final harvest with retention.
3	42110 - Planted Red Pine	High Density Sapling	73.2	22		Red pine plantation.
6	4191 - Mixed Upland Deciduous with Conifer	Low Density Pole	17.0	25	1-50	Designated fuel break
8	42141 - Planted Mixed Pine, Mixed Deciduous	High Density Pole	146.8	28		Red pine plantation mixed with Jack pine and other deciduous spices. Wildlife Division want the long term management for this stand to be Jack Pine.
10	42120 - Planted Jack Pine	High Density Sapling	389.0	22		
12	4123 - Red Oak	Medium Density Pole	10.5	23	1-50	Stand was part of some of the tornado damage. Oak and Jack pine with cherry.
14	42121 - Planted Jack Pine, Mixed Deciduous	High Density Sapling	14.0	22		Planted Jack Pine
15	4123 - Red Oak	High Density Log	6.2	88	51-80	Small Mature Oak stand with Aspen and Jack Pine mixed. Leave alone for diversity.
17	4310 - Pine, Oak Mix	High Density Sapling	80.6	18		Natural Jack pine mixed with deciduous spieces. Possibly planted with Jack pine. Jack pine / Oak.
18	42120 - Planted Jack Pine	High Density Pole	33.2	28		Planted Jack pine with deciduous spieces mix.
20	4124 - Red with White Oak	High Density Log	22.5	68	1-50	Red and White Oak stand with a mixed understory. Stand borders Granholm rd. Treated last entry year.
21	42121 - Planted Jack Pine, Mixed Deciduous	High Density Pole	68.2	21		Immature Jack pine stand.
22	42220 - Natural Jack Pine	High Density Pole	12.6	21		Immature Jack Pine with scattered open areas.
25	4123 - Red Oak	High Density Log	4.2	86	51-80	Stand borders Granholm Road and private to the north. Mature Oak stand with a mix of Aspen and Jack Pine.
26	42250 - Pine, Oak	High Density Pole	3.5	35	1-50	Small pocket of mature Jack Pine.
27	42220 - Natural Jack Pine	Medium Density Pole	3.1	54	1-50	New stand added. Mature jack pine with an opening within it.

S t	Grayling	Grayling Mgt. Unit			orested Sta	
a n d	Level 4 Cover Type	Size Density	Acres	Stand Age	BA Range	General Comments:
30	4131 - Aspen, Oak	High Density Sapling	170.7	10		Aspen mixed deciduous stand. Stand was salvaged just before last entry year. Stand does have some scattered and patches of mature timber within it that was not salvaged. ORV trail runs through a portion of the stand.
31	42220 - Natural Jack Pine	High Density Pole	4.2	48	1-50	Mature Jack pine stand. The north east side of the stand has tornado damage that was not salvaged. Oak regen coming in.
32	4129 - Mixed Oak	High Density Log	12.3	86		Part of Oak stand that tornado did not destroy and was not salvged. Red maple and Aspen may also be associated wwith the stand. Access to the stand would have to be built across young regeneration to get to it.
33	4199 - Other Mixed Upland Deciduous	High Density Sapling	7.1	12	1-50	Stand of poor quality Aspen Oak Red Maple and Upland brush left and not salvaged following wind storm damage.
34	4131 - Aspen, Oak	High Density Sapling	300.9	8		Stand was final harvested last entry year. Everything 6" and above was cut. ORV trail traverses through a portion of the north part of the stand.
36	4131 - Aspen, Oak	Medium Density	25.0	16		Immature Aspen stand mixed with other deciduous species.
39	4123 - Red Oak	Medium Density Log	10.4	100	1-50	Treated last entry year as a salvage cut following wind storm damage.
41	4130 - Aspen	High Density Pole	79.7	25		Aspen pole stand mixed with other deciduous species. Some of the areas are younger along Granholm Rd due to tornado damage.
44	4123 - Red Oak	High Density Log	8.7	100	81-110	Stand was salvaged after the tornado. Blow down was salvaged only. Regeneration scattered throughout the stand.
46	4132 - Aspen, Jack Pine	High Density Sapling	12.7	16		Immature Aspen, Jack pine and other deciduous species
48	4199 - Other Mixed Upland Deciduous	High Density Log	93.8	90	51-80	Oak/Aspen stand with other deciduious and pine spieces. Rolling terrain.
49	42210 - Natural Red Pine	Medium Density Log	56.8	67		Red pine and Oak with some White pine. Oak/Red maple/Aspen under story. Treared last entry year.
50	42121 - Planted Jack Pine, Mixed Deciduous	High Density Pole	6.7	42	111-140	Natural Jack pine mixed with pockets of Aspen. Similar to stand 19, but with Aspen with pockets of Jack pine. Stand borders Hill rd.
51	4139 - Aspen, Mixed Deciduous	High Density Sapling	4.0	21		Immature Aspen stand that is narrow and small in acerage. Stand was actually part of stand from compartment next door, to the east, last entry year.
52	4132 - Aspen, Jack Pine	High Density Pole	28.3	36	51-80	Aspen stand with mixed deciduous spieces and Jack pine.

S t	Graylin	Grayling Mgt. Unit			orested Sta ted before 2	
a n d	Level 4 Cover Type	Size Density	Acres	Stand Age	BA Range	General Comments:
53	4131 - Aspen, Oak	High Density Pole	7.7	41	51-80	Aspen mixed with other deciduous spieces. Some scattered pine throughout the stand. Stand is mostly kettle holes and ridges.
54	42290 - Natural Mixed Pine	High Density Pole	9.5	31	81-110	Older Red pine and some Oak mixed with younger Jack pine. Other deciduous spieces mixed. Rolling terrain and kettle holes.
55	42220 - Natural Jack Pine	High Density Sapling	11.7	25		Natural Jack pine stand (immature). Rolling terrain. May have been planted, but didn't see any furoughs or rows.

Grayling Mgt. Unit

6 – Nonforested Stands Data updated before 2:00 PM

Compartment: 024 Year of Entry: 2012



Stand	Cover Type	Acres	Gen Cmts:
1	3105 - Mixed Upland Herbaceous	1.0	Antrim Oil/ Gas Well St Elmer 4-5
4	3105 - Mixed Upland Herbaceous	1.3	Antrim Oil/gas well St Elmer 6-5
5	3105 - Mixed Upland Herbaceous	1.1	Antrim Oil/Gas Well St Elmer 2-5
7	3105 - Mixed Upland Herbaceous	1.2	Antrim Oil/Gas Well St Elmer13-5
9	3105 - Mixed Upland Herbaceous	1.6	Antrim Oil/Gas Well St Elmer Injection Well and CPF for Elmer Field IA Project.
11	3105 - Mixed Upland Herbaceous	1.3	Antrim Oil/Gas Well St Elmer 3-8
13	3105 - Mixed Upland Herbaceous	1.0	Antrim Oil/Gas Well St Elmer 9-5
16	3105 - Mixed Upland Herbaceous	1.2	Antrim Oil/Gas well St Elmer 5-4
19	3105 - Mixed Upland Herbaceous	1.8	Antrim Oil/Gas Well St Elmer 12-4
23	3105 - Mixed Upland Herbaceous	1.6	Antrim Oil/Gas Well St Elmer 1-8
24	3105 - Mixed Upland Herbaceous	1.1	Antrim Oil/Gas Well St Elmer 3-4
28	3105 - Mixed Upland Herbaceous	1.1	Antrim Oil/Gas Well St Elmer 14-4
29	310 - Herbaceous Openland	2.7	Upland brush/grassy open.
35	3105 - Mixed Upland Herbaceous	1.0	Antrim Oil/Gas Well St Elmer 7-4
37	310 - Herbaceous Openland	1.8	Bog
38	50 - Water	2.5	Bog
40	3105 - Mixed Upland Herbaceous	1.1	Antrim Oil/Gas Well St 1-4
42	3105 - Mixed Upland Herbaceous	1.0	Antrim Oil/gas well St Elmer 15-4

Grayling Mgt. Unit

6 – Nonforested Stands Data updated before 2:00 PM

Compartment: 024 Year of Entry: 2012



Stand	Cover Type	Acres	Gen Cmts:
43	3105 - Mixed Upland Herbaceous	1.0	Antrim Oil/Gas Well St Elmer 6-9
45	3105 - Mixed Upland Herbaceous	1.3	Antrim Oil/Gas Well St Elmer 12-9. Contains noisy pump station.
47	3105 - Mixed Upland Herbaceous	1.0	Antrim Oil/Gas well St Elmer 9-4



7 – PROPOSED SPECIAL CONSERVATION AREA* (SCA) DETAILS

* This is a partial list of SCAs for this compartment. Not included are those areas identified under other Department initiatives (Natural Rivers, Deer Wintering Areas, etc.). Those will be identified in separate, future map and report products.

Data updated before 2:00 PM

Stand	SCA Type	SCA Name	Acres	Comments

Compartment: 024 Year of Entry 2012



8 – DEDICATED CONSERVATION AREA DETAILS

* This is a list of Dedicated Biodiversity Areas for this compartment along with a 1/4 mile buffer surrounding the compartment. Refer to Dedicated Conservation Area Map for areas that the below listed Conservation Areas are located.

Conservation Area	n Type	Description	Data updated before 2:00 PM	ERA = Ecological Reference Area HCVA = High Conservation Value Area SCA = Special Conservation Area
SCA	Research and Military Areas	These areas provide facilities and lands specifically dedicated for research, or other purposes. They include the 5,847 acre Forest Fire Experiment Station, the 12,000 acre Houghton Lake Wildlife Research Area, the Beaver Islands Archipelago Wildlife Research Area (that includes most of Garden Island, all of High and Hog Islands, all state owned land on Beaver, South Fox and North Fox Islands), the Cusino Wildlife Research Area, the 3,000 acre Hunt Creek Fisheries Research Station, the 125 acre Wyman Nursery, and over 144,000 acres of Military Lands.		