

GRAYLING FOREST MANAGEMENT UNIT COMPARTMENT REVIEW PRESENTATION

COMPARTMENT # 243 ENTRY YEAR: 2013

Compartment Acreage: 1289 County: CRAWFORD

Revision Date: 7/24/11

Stand Examiner: Lucas Merrick

Legal Description: Maple Forest Township, T28N R03W sections 13 and 14

Management Goals: To provide an area that allows for National Guard training while maintaining forest health, productivity, sustainability, species diversification, and structural diversity throughout the compartment.

Soil and Topography: The terrain is gently rolling throughout much of the compartment. There is a steep slope down towards range 40 where the topography becomes flat. Soils are primarily Rubicon, Kalkaska, Blue Lake and Feldhauser loamy sands.

Ownership Patterns, Development, and Land Use in and Around the Compartment: This compartment is comprised of Military Board Land. On these lands military training has precedence over resource management activities. The DNR will coordinate all prescribed activities with the National Guard to ensure they are compatible with military training needs.

Unique, Natural Features: Per Michigan Natural Features Inventory there is limited potential for dusted skipper, grizzled skipper, red-legged spittlebug, Henry's elfin, and secretive locust, in barrens. This compartment shows some potential for red-shouldered hawk and goshawk.

Plant species that may occur are rough fescue, pale agoseris, Hill's thistle, and Alleghany plum in pine barrens/dry sand prairie. False violet may occur in hummocky pine, hardwood, or aspen stands.

Archeological, Historical, and Cultural Features: None known at this time.

Special Management Designations or Considerations: Military Board Lands are considered special conservation areas (SCA). A portion of "Range 40", a fenced air to ground bombing range lies in the compartment. The range is not open to the public.

Watershed and Fisheries Considerations: None at this time

Wildlife Habitat Considerations: Promote the expansion of aspen and oak cover types. Protect mast producing shrubs whenever possible. Efforts should be made to enhance dead and down woody debris and standing snags.

Mineral Resource and Development Concerns and/or Restrictions: Surface sediments consist of ice-contact and glacial outwash sand and gravel and postglacial alluvium. The glacial drift thickness varies

between 800 and 1,000 feet. Beneath the glacial drift is the Coldwater Shale. There is not an economic use for the Coldwater Shale. The nearest gravel pit is within two miles to the south and potential is thought to be good in the upland areas. This is part of the State Military leased land. Section 14 is leased and has been developed for Antrim Shale gas production.

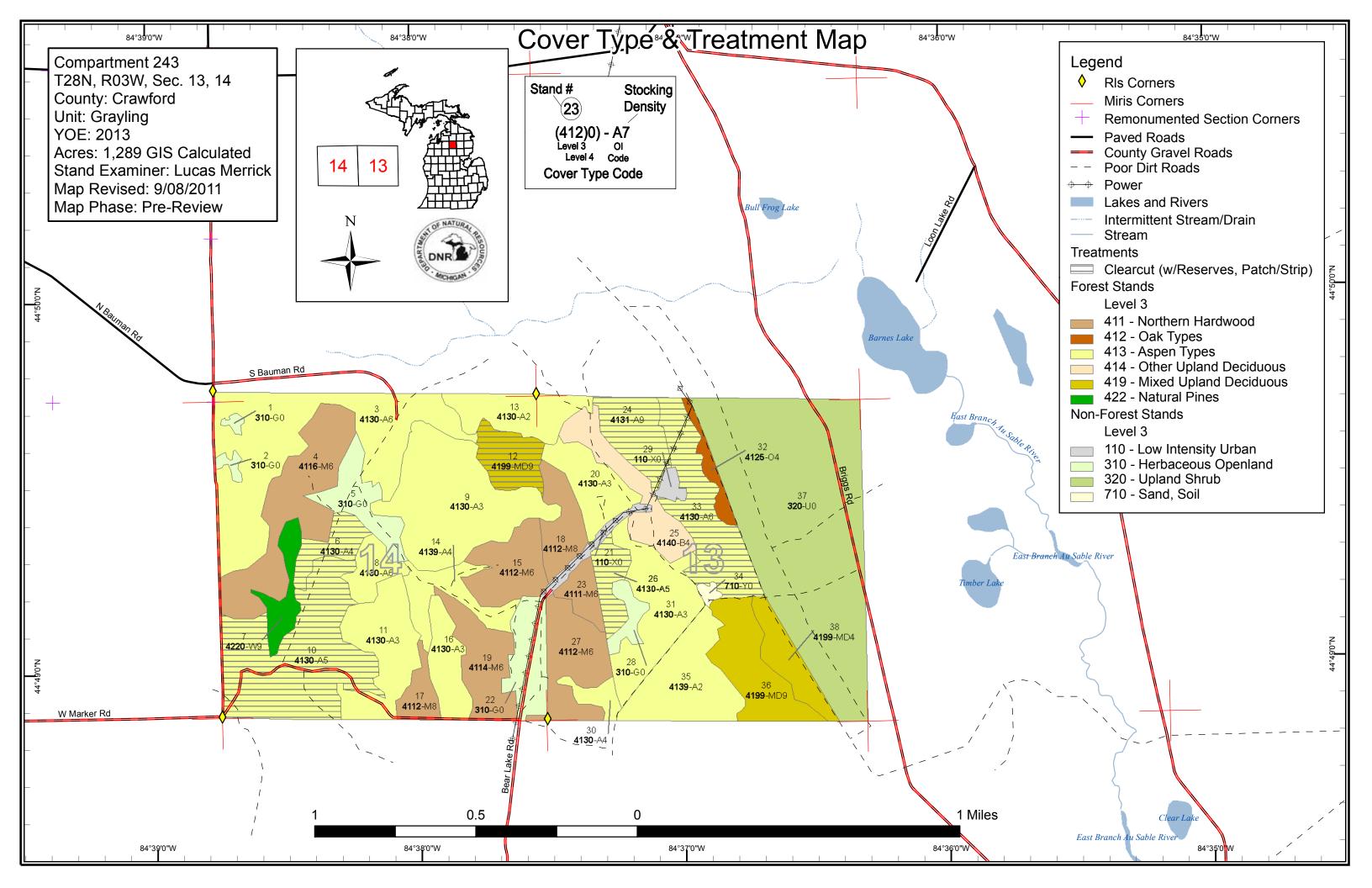
Vehicle Access: County and forest roads provide adequate access. Portions of trail roads are sandy and may require 4-wheel drive.

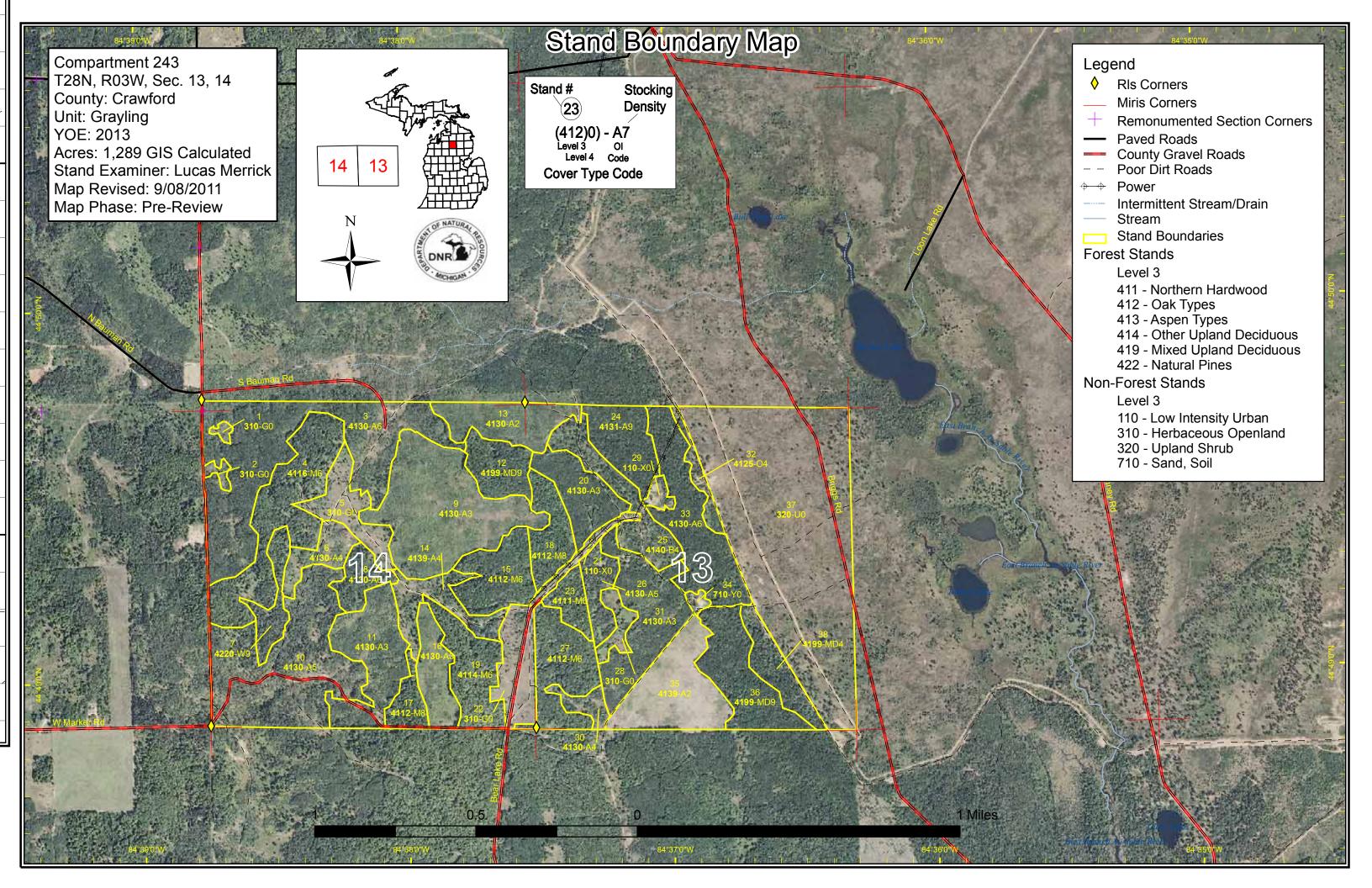
Survey Needs: None at this time.

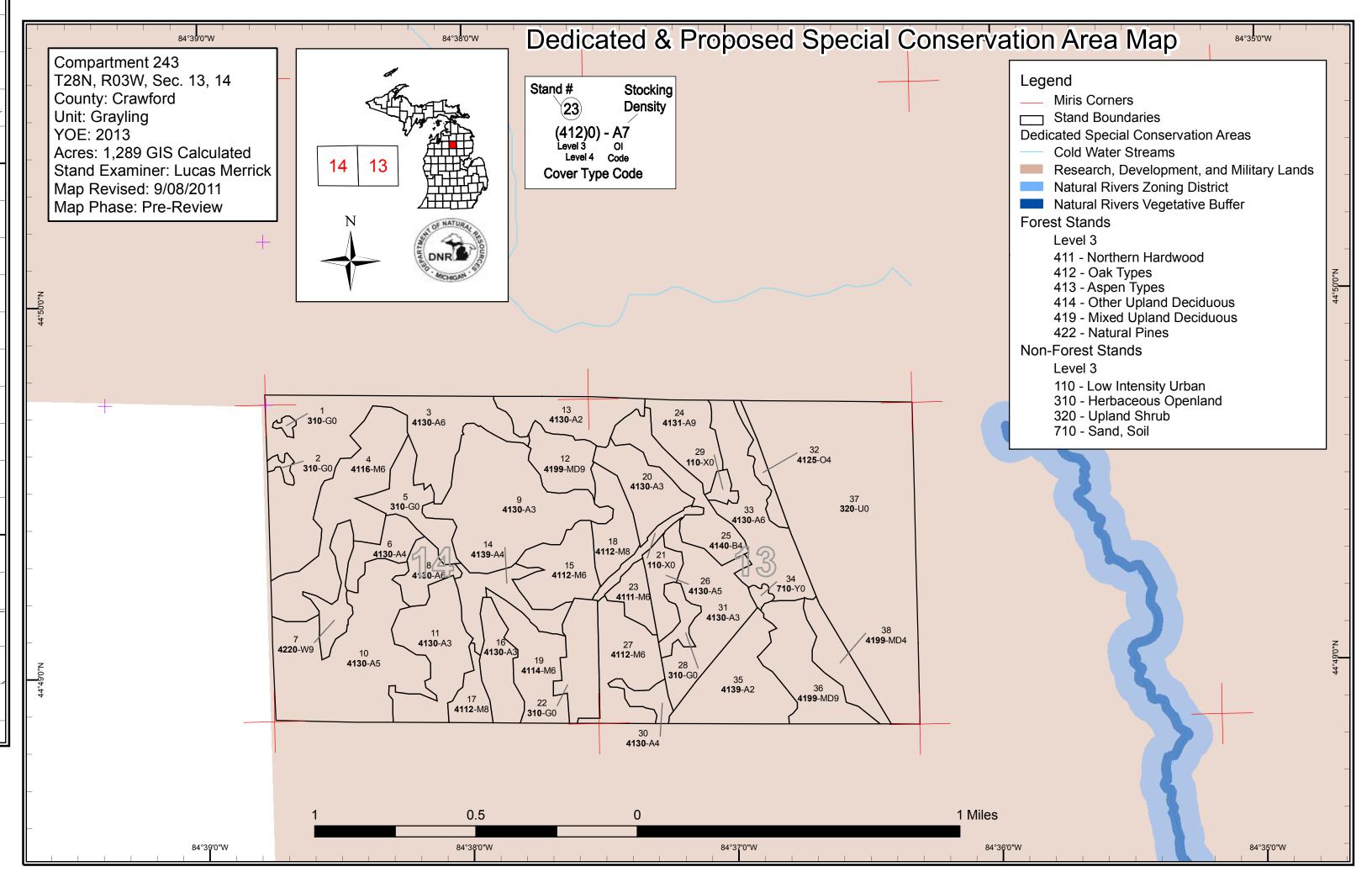
Recreational Facilities and Opportunities: Dispersed recreation occurs throughout the compartment.

Fire Protection: Range 40 has frequent fire events, efforts are made to contain fires within the range complex. Grass types throughout the compartment will burn in the spring and dry weather conditions, the major cover type however is hardwood and limits fire behavior. Access for fire suppression is adequate.

- **➤** The following reports are available:
 - **♦** Total Acres by Cover Type and Age Class
 - **♦** Proposed Treatment Summaries
 - **♦** Dedicated Conservation Area Details
 - **♦** Listing of Forested Stands
 - **♦** Listing of Non-Forested Stands
 - **♦** Proposed Treatments with No Limiting Factor
 - **♦** Proposed Treatments with Limiting Factors
- ➤ The following information is displayed, where pertinent, on the attached compartment maps:
 - ♦ Base feature information, stand numbers, cover types, recreation trails and facilities
 - **♦** Proposed treatments
 - **♦ Dedicated & Proposed Special Conservation Areas**







Compartment 243 Year of Entry 2013

Grayling Mgt. Unit
Lucas Merrick : Examiner



Age Class

	Age Class																
	Hon	Do Joseph	87/	\$7.0	, c. ,		D. P.	\$5.05	8,0	, R. J.	\$ \ &	8,3	00.00	10,10	0 X X X X X X X X X X X X X X X X X X X	1 1 1 1 1 1 1 1 1 1 1 1 1 1 1 1 1 1 1	, st
Aspen	0	183	119	110	15	65	8	161	0	0	0	0	0	0	0	660	
Herbaceous Openland	61	0	0	0	0	0	0	0	0	0	0	0	0	0	0	61	
Mixed Upland Deciduous	0	0	0	0	0	0	0	20	61	0	0	0	0	0	0	81	
Northern Hardwood	0	0	0	0	0	0	0	0	169	0	0	0	0	0	37	205	
Oak	0	0	0	0	0	0	0	8	0	0	0	0	0	0	0	8	
Paper Birch	0	0	0	0	0	0	0	0	0	31	0	0	0	0	0	31	
Sand, Soil	2	0	0	0	0	0	0	0	0	0	0	0	0	0	0	2	
Upland Shrub	214	0	0	0	0	0	0	0	0	0	0	0	0	0	0	214	
Urban	11	0	0	0	0	0	0	0	0	0	0	0	0	0	0	11	
White Pine	0	0	0	0	0	0	0	0	15	0	0	0	0	0	0	15	1
Total	289	183	119	110	15	65	8	189	244	31	0	0	0	0	37	1289	1



Table 2 – Proposed Treatment Summaries

Grayling Mgt. Unit

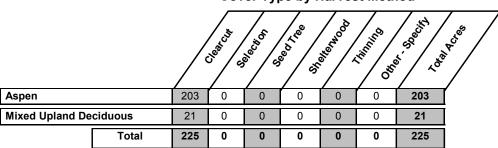
Compartment 243 Year of Entry 2013 **Total Compartment Acres: 1289**

Acres by Treatment Type

Commercial Harvest - 225 Site Prep - 0 Tree Planting - 0 Prescribed Burn - 0 Other - 0

Habitat Cut - 0 Tree Seeding - 0 Pesticide - 0 Opening Maintenance - 0

Cover Type by Harvest Method



Grayling Mgt. Unit

Table 3 -- Treatments Prescribed with No Limiting Factor

Compartment: 243
Year of Entry 2013

DNR DNR

t a n d	Treatment Name	Acres	Stage1 CoverType	Size Density	Stand Age	Treatment Type	Treatment Method	Cover Type Objective	Approval Status
6	72243006-Cut	14.8	4130 - Aspen	Low Density Pole	31	Harvest	Clearcut	4130 - Aspen	Cmpt. Review Proposal

<u>Prescription</u> Final harvest no retention. Try to expand the pockets of aspen as much as possible.

Specs: Other

Comments:

s

Open areas throughout. Make attempts to enhance wildlife shrub component where possible (i.e. protect or cut for sprouts). Chipping will be

mandatory and wood biomass will not be retained in order to facilitate military training.

Next monitor regen

Steps:

10 72243010-Cut 96.3 4130 - Aspen Medium Density 60 Harvest Clearcut with 4130 - Aspen Cmpt. Review
Pole Reserves Proposal

<u>Prescription</u> Final Harvest, leave 3% in scattered islands. Rolling topo. Remove majority of conifer component.

Specs:

Ottstanding wildlife shrub component Enhance where possible (i.e protect or cut for sprouts don't just run it over). Variable stand. Chipping will

<u>Comments:</u> be mandatory and woody biomass retention will not be applied to facilitate military training needs.

Next monitor regen

Steps:

1272243012-Cut21.14199 - Other MixedHigh Density Log73HarvestClearcut with
Reserves4199 - Other MixedCmpt. ReviewUpland DeciduousProposal

Prescription Final harvest with retention, leave 3-5% in islands along with approx 5BA of healthy residual throughout. Identify 1-2 trees per acre to cut, drop,

<u>Specs:</u> and leave within the sale area (entire tree).

Other Chipping will be mandatory and woody biomass retention will not be applied to this sale to facilitate military training.

Comments:

Next monitor regen

Steps:

24 72243024-Cut 26.8 4131 - Aspen, Oak High Density Log 65 Harvest Clearcut with 4131 - Aspen, Oak Cmpt. Review Reserves Proposal

Prescription Final harvest with retention. Leave 3-5% in islands along with 5BA of oak throughout. Try to keep islands out of valleys since these will be the

Specs: likely skid route with terrain and a winter cutting spec due to military constraints and oak wilt concerns.

Other_

Chipping will be mandatory and woody biomass will not be applied to facilitate military training.

Comments:

Next monitor regen

Steps:

26 72243026-Cut 14.6 4130 - Aspen Medium Density 60 Harvest Clearcut 4130 - Aspen Cmpt. Review Pole Proposal

<u>Prescription</u> Final harvest no retention. Do not shy away from edges of stand. Expand aspen where possible.

Specs:
Other

Hdws found along western edge, oak in the north. Chipping will be mandatory and woody biomass will not be applied to facilitate military training.

Comments:

Next monitor regen

Steps:

33 72243033-Cut 50.9 4130 - Aspen High Density Pole 40 Harvest Clearcut

<u>Prescription</u> Finall harvest, do not leave retention, this will maximize aspen regeneration.

Specs:

Other Majority of stand is on side of a ridge. Chipping will be mandatory and woody biomass will not be applied to facilitate military training.

Comments:

Next monitor regen

Steps:

Cmpt. Review Proposal

4130 - Aspen

Grayling Mgt. Unit

Stage1

CoverType

Size

Density

Table 3 -- Treatments Prescribed with No Limiting Factor

Stand

Age

Treatment

Type

Treatment

Method

Compartment: 243
Year of Entry 2013

Cover Type

Objective

Name Total Treatment

Treatment

S t

n

d

Acreage Proposed:

osed: 224.5

Acres

S t a		Gray	ling Mgt. Unit	Table 4		ents Prescrib ing Factor	Compartment: 243 Year of Entry 2013	DNR MICHIGAN	
n d	Treatment Name	Acres	Stage1 CoverType	Size Density	Stand Age	Treatment Type	Treatment Method	Cover Type Objective	Approval Status
			#Error						
Preso Spec	cription s:								
Othe Com	<u>r</u> ment:								
Next Steps	<u>5:</u>								
	ing Factor and N ment Reason	<u>lo</u>							

Total Treatment Acreage Proposed:

0

Out of YOE -- Treatments Prescribed with No Limiting Factor

Year of Entry: 2013

DNR MICHIGAN

Treatment Cover Type Objective Approval Status **Treatment** Treatment **Acres** Stage1 Size Stand Name CoverType Density Method Age Type <u>Prescription</u> Specs: <u>Other</u>

Total Treatment

Comments:
Next
Steps:

Acreage Proposed: 0

S t	Graylin	g Mgt. Unit		5 – Fo	orested Sta	nds Compartment: 243 Year of Entry: 2013		
a n d	Level 4 Cover Type	Size Density	Acres	Stand Age	BA Range	General Comments:		
3	4130 - Aspen	High Density Pole	109.8	27	51-80	A young aspen stand starting to reach merchantability. An Excellent wildlife understory. A few areas w/ more saplings than poles. Hdwds in understory along eastern portions.		
4	4116 - Mixed N. Hardwood - Aspen	High Density Pole	63.0	75	81-110	A poor quality hdwd stand.		
6	4130 - Aspen	Low Density Pole	14.7	31		An open area filling in with aspen clones. Multiple pockets found throughout.		
7	42200 - Natural White Pine	High Density Log	15.0	73	141-170	A natural white pine stand.		
8	4130 - Aspen	High Density Pole	13.7	45	51-80	Mixed aspen stand.		
9	4130 - Aspen	High Density Sapling	85.0	5		A regenerating aspen stand.		
10	4130 - Aspen	Medium Density Pole	96.3	60	51-80	Excellent wildlife understory. Hilly. Many trees with dead tops. White pine is starting to establish throughout.		
11	4130 - Aspen	High Density Sapling	44.5	16		Poor quality quaking aspen stand. Open areas found throughout.		
12	4199 - Other Mixed Upland Deciduous	High Density Log	21.1	73	81-110	A poor quality hdwd stand.		
13	4130 - Aspen	Medium Density	29.7	5		A regenerating aspen stand.		
14	4139 - Aspen, Mixed Deciduous	Low Density Pole	23.2	60	1-50	Open areas filling in with trees.		
15	4112 - Maple, Beech, Cherry Association	High Density Pole	30.1	73	51-80	Below average hdwd stand		
16	4130 - Aspen	High Density Sapling	21.4	5		A regenerating aspen stand.		
17	4112 - Maple, Beech, Cherry Association	Medium Density Log	11.2	73	51-80	A recently thinned hdwd stand with a thick beech understory, some white pine, black cherry, and basswood present in canopy.		
18	4112 - Maple, Beech, Cherry Association	Medium Density Log	21.3	73	81-110	A recently thinned hdwd stand.		
19	4114 - Beech, Hemlock	High Density Pole	31.5	73	81-110	A recently thinned hdwd stand		
20	4130 - Aspen	High Density Sapling	26.7	16		A regenerating aspen stand cut in 1995.		

s t	Grayling	Mgt. Unit		5 – Foi	rested Sta	Compartment: 243 Year of Entry: 2013
a n d	Level 4 Cover Type	Size Density	Acres	Stand Age	BA Range	General Comments:
23	4111 - S.Maple, Hard Mast Association	High Density Pole	11.4	73	81-110	A recently thinned hdwd stand.
24	4131 - Aspen, Oak	High Density Log	26.8	65		A mature aspen oak stand. A harvest is recommended if current cover type is desired in the future.
<u></u> 25	4140 - Other Upland Deciduous	Low Density Pole	30.6	81	1-50	Birch overstory with a fully stocked understory of mixed decidous
26	4130 - Aspen	Medium Density Pole	14.6	60	51-80	A poor quality aspen stand with a diverse understory.
27	4112 - Maple, Beech, Cherry Association	High Density Pole	36.5	Uneven Age	81-110	Pockets of open grown beech and ironwood.
30	4130 - Aspen	Low Density Pole	7.6	50	1-50	An open valley w/ road running through it. The stand is slowly filling in.
31	4130 - Aspen	High Density Sapling	47.8	16		A regenerating aspen stand.
32	4125 - Black, N. Pin Oak	Low Density Pole	8.1	60	1-50	This stand if frequently burned over by range 40 fires.
33	4130 - Aspen	High Density Pole	50.9	40		A variable quality aspen stand.
35	4139 - Aspen, Mixed Deciduous	Medium Density	47.2	2		A regenerating aspen stand.
36	4199 - Other Mixed Upland Deciduous	High Density Log	39.6	70	111-140	A hilly mast producing stand. Very hilly. Above average oak.
38	4199 - Other Mixed Upland Deciduous	Low Density Pole	20.1	65	1-50	This stand has been subjected to many ground fires.

6 - Nonforested Stands

Compartment: 243 Year of Entry: 2013



Stand	Cover Type	Acres	Managed Site	Management Priority (Objective)	General Comments:
1	3103 - Rubus-Fern	1.7	No	Unspecified	New stand added. An open area found within an aspen stand. On a hill side w/ a sw aspect.
2	3103 - Rubus-Fern	2.6	No	Unspecified	New stand added. Opening.
5	3101 - Poverty Grass, Cladonia	23.3	N\A	Unspecified	An old military staging area?
21	11 - Low Intensity Urban	7.1	N\A	Unspecified	Bear lk road.
22	3102 - Grass	25.5	N\A	Unspecified	Military clearing.
28	3103 - Rubus-Fern	8.4	N\A	Unspecified	An open area filling in w poor quality trees.
29	11 - Low Intensity Urban	4.1	N\A	Unspecified	Range 40 control tower.
34	710 - Sand, Soil	2.3	N\A	Unspecified	Observation point #6.
37	320 - Upland Shrub	214.0	N\A	Unspecified	Range 40 complex.

Grayling Mgt. Unit

Compartment: 243 Year of Entry: 2013



7 - PROPOSED SPECIAL CONSERVATION AREA* (SCA) DETAILS

* This is a partial list of SCAs for this compartment. Not included are those areas identified under other Department initiatives (Natural Rivers, Deer Wintering Areas, etc.). Those will be identified in separate, future map and report products.

Stand	SCA Type	SCA Name	Acres	Comments

Compartment: 243 Year of Entry 2013



8 – DEDICATED CONSERVATION AREA DETAILS

* This is a list of Dedicated Biodiversity Areas for this compartment along with a 1/4 mile buffer surrounding the compartment. Refer to Dedicated Conservation Area Map for areas that the below listed Conservation Areas are located.

Conservation Area	ı Туре	Description	ERA = Ecological Reference Area HCVA = High Conservation Value Area SCA = Special Conservation Area			
SCA	Cold Water Stream	A coldwater stream has temperature and dissolved oxygen condistocked trout populations and those of other coldwater fish specification to year. Coldwater streams in Michigan typically provide the contributions of groundwater to their stream flows. Such streams designated as trout resources by Fisheries Order 210.	es (e.g., slimy sculpin) to persist from se conditions due to substantial			
HCVA	Natural Rivers	There are two Natural Rivers datasets which are derived from spatial buffers set from an established approved distance from the river centerlines. The Natural Rivers Zoning District is a 400 foot buffer most Natural Rivers. The Vegetative Buffer ranges from 25 to 100 feet. To view specific Zoning Distand Vegetative Buffers for each Natural River see the table located on the I:\Documentation\GDSE folder.				
SCA	Research and Military Areas	These areas provide facilities and lands specifically dedicated for include the 5,847 acre Forest Fire Experiment Station, the 12,000 Area, the Beaver Islands Archipelago Wildlife Research Area (that High and Hog Islands, all state owned land on Beaver, South Fow Wildlife Research Area, the 3,000 acre Hunt Creek Fisheries Res Nursery, and over 144,000 acres of Military Lands.	O acre Houghton Lake Wildlife Research at includes most of Garden Island, all of and North Fox Islands), the Cusino			