

Revision Date: September 8, 2010, October 12, 2010

**Stand Examiner:** Rick Myrick

Legal Description: T19N-R1E, Sections 25 and 36, Gladwin County

Management Goals: The sustainable management of aspen, oak, maple and conifer species.

**Soil and Topography:** The Croswell-AuGres-Rubicon association of well drained to somewhat poorly drained soils that have a sandy substrate dominate the Compartment. The Hettinger-Bowers-Iosco association of somewhat poorly drained to very poorly drained soils that have a loamy to sandy subsoil comprise the northeast quarter of Section 25. Both associations are typical of level lake plains.

**Ownership Patterns, Development, and Land Use in and Around the Compartment:** The Compartment is approximately two contiguous sections of State ownership with the exception of the SWNW of Section 25, which is 40 acres of private ownership. The Compartment is surrounded by State ownership on almost three sides with private rural parcels and larger forested properties along the north and northwest boundaries.

**Unique, Natural Features:** No known occurrences where identified within the Michigan Natural Features Inventory database.

Archeological, Historical, and Cultural Features: No known occurrences were identified within the Michigan History Center Archeological database.

**Watershed and Fisheries Considerations:** Two man-made County drains cut through the north quarter of the Compartment; warm water drainages, Black Creek (formally known as Sheridan Drain) and the farther north Koll Drain. Both tributaries flow via Black Creek to the Tittabawassee River below Smallwood Reservoir and above Wixom Reservoir.

**Wildlife Habitat Considerations:** Compartment 56 maintains habitat suitable to attract a wide variety of wildlife species. Cats, bears, furbearers of all kinds, plus all the traditional game species are present within this compartment. One 16' steel gate is present which controls undesired access and protects a large annually maintained wildlife opening. Land management/administrative control has improved since the 2002 YOE. This has been accomplished through the construction of berms, parking lots and the maintenance of traditional campsites. The maintenance of the aspen cover type throughout this compartment sustains the attractiveness to both wildlife and hunters. Improved age class distribution of the above cover type is a legitimate need or desired improvement. Compartment 56 previously functioned as the Put and Take Pheasant Area within the late 1970s.

**Mineral Resource and Development Concerns and/or Restrictions:** Surface sediments consist of finetextured glacial till. The glacial drift thickness varies between 100 and 200 feet. Beneath the glacial drift is the Pennsylvanian Saginaw Formation. The Saginaw Formation is used for clay/shale in other areas of the State. This area is predominantly sand, and gravel potential in the compartment is considered limited. Very little oil and gas exploration has occurred in this area, and potential is fair. The two well Secord Field is located three miles to the north. The field, discovered in 1937, produced 12,000 BO from the Dundee. There are no current oil and gas leases, but part of Section 25 and 36 are nominated for the October 2010 lease auction.

**Vehicle Access:** The Compartment is bounded on the west by paved county, Three Rivers Road. The north half of the Compartment, Section 25, is bisected by county gravel Ridge Road. A number of forest two- track roads penetrate the Compartment, with access generally off of the two aforementioned county roads.

**Survey Needs:** There are no known survey needs.

**Recreational Facilities and Opportunities:** A portion of the Midland to Mackinaw Boy Scout Trail cuts east and west through the approximate midsection of the Compartment affording an opportunity for hiking. Small and large game hunting opportunities exist throughout the Compartment.

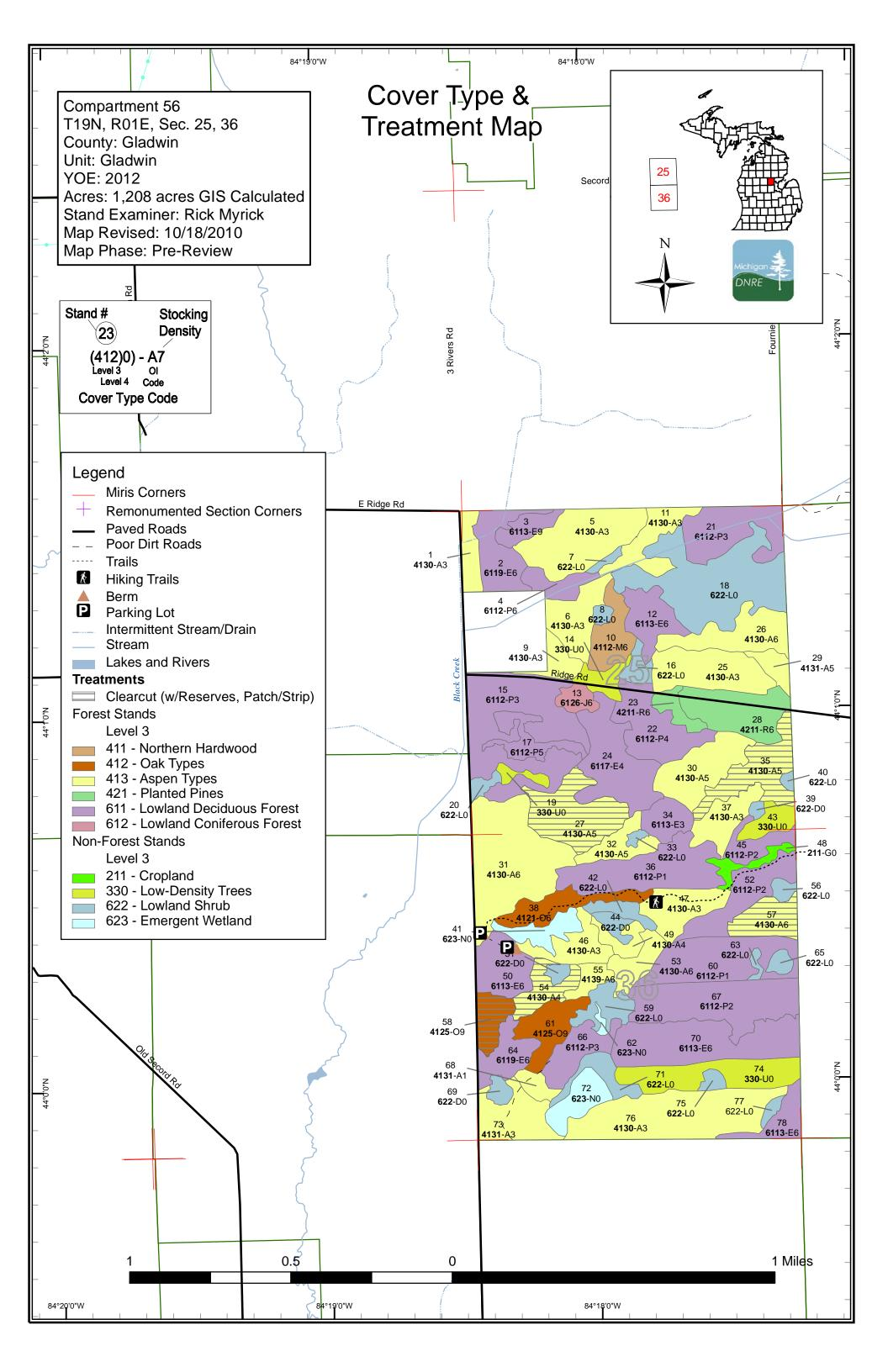
**Fire Protection:** Much of the Compartment is accessible for wildland fire suppression. Numerous forest two- track roads accessible off of two county roads lend themselves to the use of heavy fire equipment.

# The following reports from the Inventory are attached:

- Total Acres by Cover Type and Age Class
- Proposed Treatment Summary
- Proposed Treatments No Limiting Factors
- Proposed Treatments With Limiting Factors
- Stand Details (Forested and Nonforested)
- Dedicated and Proposed Special Conservation Areas

## The following information is displayed, where pertinent, on the attached compartment maps:

- Base feature information, stand boundaries, cover types, and numbers
- Proposed treatments
- Details on the road access system



Compartment 56 T19N, R01E, Sec. 25, 36 County: Gladwin Unit: Gladwin YOE: 2012 Acres: 1,208 acres GIS Calculated Stand Examiner: Rick Myrick Map Revised: 10/18/2010 Map Phase: Pre-Review

> Stocking Density

1 100 PM

# Stand Boundary Map

# Legend

Stand #

(23)

\_evel 3

(412)0) - A7 evel 3 Ol Level 4 Code

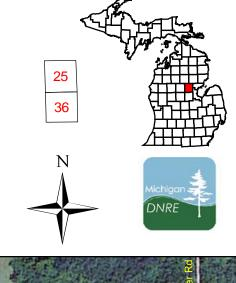
**Cover Type Code** 

#### **Miris Corners**

- **Remonumented Section Corners**
- Paved Roads
- Poor Dirt Roads
- Trails . . . . .
- Ŕ **Hiking Trails**
- Intermittent Stream/Drain
- Stream
  - Lakes and Rivers
  - **Stand Boundaries**

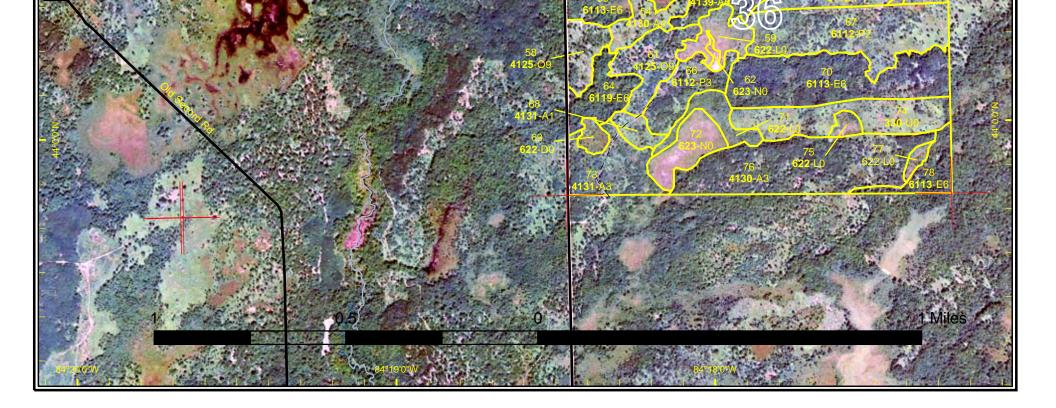
# **Forest Stands**

- Level 3
  - 411 Northern Hardwood
  - 412 Oak Types
  - 413 Aspen Types 421 - Planted Pines
  - 611 Lowland Deciduous Forest
  - 612 Lowland Coniferous Forest
- **Non-Forest Stands** 
  - Level 3
  - 211 Cropland
  - 330 Low-Density Trees
  - 622 Lowland Shrub
  - 623 Emergent Wetland

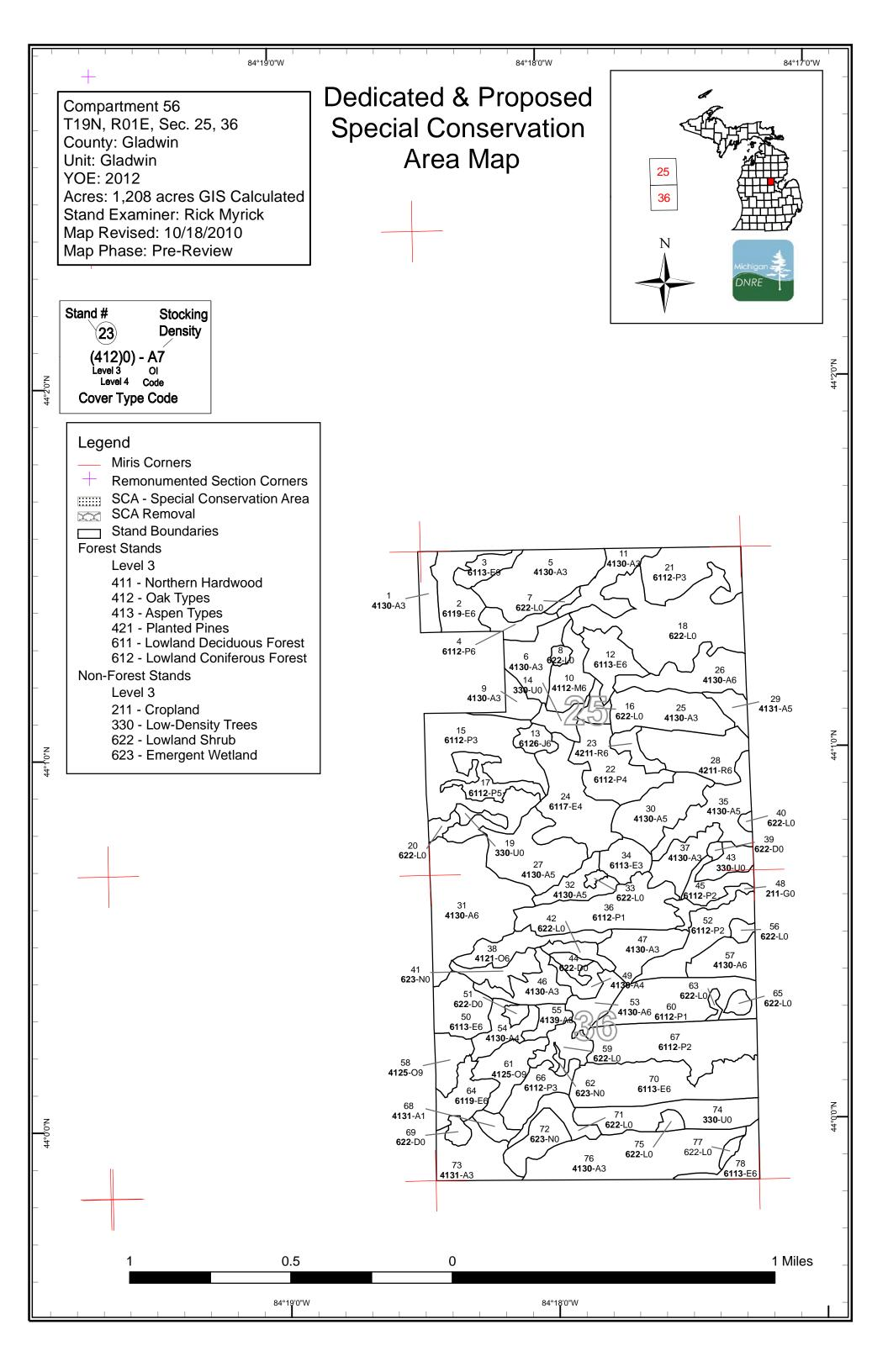








Ρ



## Table 1 – Total Acres by Cover Type and Age Class

Gladwin Mgt. Unit

Data updated before 10:00 AM

#### Compartment 056 Year of Entry 2012



							Age	Class									
	Nor	A Solo Street	6.z	<sup>7</sup> 0,79	6 <sup>2</sup> ,0 <sup>2</sup>	60.00	0 <sup>2</sup>	85.38	69.00	67.10 10	69.00	66:00		6 <sup>17</sup> 0 <sup>17</sup>	× 20 × 100	AND	is,
Aspen	0	0	34	165	108	134	14	0	0	0	0	0	0	0	0	455	
Cropland	6	0	0	0	0	0	0	0	0	0	0	0	0	0	0	6	
Jack Pine	0	0	0	0	6	0	0	0	0	0	0	0	0	0	0	6	
Low-Density Trees	45	0	0	0	0	0	0	0	0	0	0	0	0	0	0	45	]
Lowland Aspen/Balsam Poplar	0	21	0	130	0	141	0	0	0	0	0	0	0	0	0	292	]
Lowland Deciduous	0	10	0	0	45	52	0	10	29	27	0	0	0	0	0	173	
Lowland Shrub	111	0	0	0	0	0	0	0	0	0	0	0	0	0	0	111	
Marsh	24	0	0	0	0	0	0	0	0	0	0	0	0	0	0	24	
Northern Hardwood	0	0	0	0	0	0	0	0	15	0	0	0	0	0	0	15	]
Oak	0	0	0	15	0	0	0	0	16	10	0	0	0	0	0	41	]
Red Pine	0	0	0	0	0	0	33	0	0	0	0	0	0	0	0	33	]
Treed Bog	11	0	0	0	0	0	0	0	0	0	0	0	0	0	0	11	
Total	197	31	34	311	158	328	47	10	60	36	0	0	0	0	0	1211	]

# Table 2 – Proposed Treatment Summaries

DNRE	Gladwin Mgt. Unit Year of Entry 2012	Dai	a updated before 10:00 A	M	Compartment Total Compartment Acres:	
		A	cres by Treatment Type	1		
	Commercial Harvest - 89	Site Prep - 0	Tree Planting - 0	Prescribed Burn - 0	Other - 0	
	Habitat Cut - 0	Opening Maintenance - 0	Tree Seeding - 0	Pesticide - 0		
		ise the second s	20, 00, 00, 00, 00, 00, 00, 00, 00, 00,	SHOP LOOP LOOP		
	Aspen	79		0 79		
	Oak	10	0 0 0	0 <b>10</b>		
		Total 89	0 0 0	0 89		

S t	Data		dwin Mgt. Unit d before 10:00 A			atments Pres imiting Facto		Compartment: 056 Year of Entry 2012	Michigan DNRE
a n d	Treatment Name	Acres	Stage1 CoverType	Size Density	Stand Age	Treatment Type	Treatment Method	Cover Type Objective	Approval Status
27	73056027-Cut	30.1	4130 - Aspen	Medium Density Pole	42	Harvest	Clearcut with Reserves	Aspen	Cmpt. Review Proposal
Presci Specs	<u>ription</u> Remove <u>s:</u>	all specie	es 2" or greater.						
_	<u>nents:</u>		presentative species ation of aspen speci		ckets alo	ng stand edges.			
<u>lext</u> Steps:	• •								
35	73056035-Cut	23.6	4130 - Aspen	Medium Density Pole	42	Harvest	Clearcut with Reserves	Aspen	Cmpt. Review Proposal
Presci Specs	<u>ription</u> Remove <u>::</u>	all specie	es 2" or greater.						
<u>)ther</u> Comm	Leave 3%	% of all re	presentative species	within retention po	ckets alo	ng stand edges.			
<u>lext</u> Steps:		e regenera	ation of aspen speci	es.					
54	73056054-Cut	11.3	4130 - Aspen	Low Density Pole	41	Harvest	Clearcut with Reserves	Aspen	Cmpt. Review Proposal
Presci Specs	<u>ription</u> Remove <u>:</u>	all specie	es 2" or greater.						
Other Comm	<u>nents:</u>		presentative species ation of aspen specie		ckets alo	ng stand edges.			
<u>lext</u> Steps:	<u>:</u>	Ū							
57	73056057-Cut	13.9	4130 - Aspen	High Density Pole	50	Harvest	Clearcut with Reserves	Aspen	Cmpt. Review Proposal
Presci Specs		cut all spe	cies with a represen	tative 3% reserved	as retent	ion.			
Other Comm	Long terr	m MO is r	egeneration of aspe	n.					
<u>lext</u> Steps:	<u>.</u>								
58	73056058-Cut	9.8 4	125 - Black, N. Pin Oak	High Density Log	89	Harvest	Clearcut with Reserves	Mixed N. Hardwood - Aspen	Cmpt. Review Proposal
resci pecs		overstory	of all black oak spe	cies 8" or greater.					
Other Comm	MO is the nents:	e release	of the bigtooth apen	, black oak and red	maple u	nderstory. Retent	ion will be met in the	remaining understory.	
<u>lext</u> Steps:	<u>:</u>								

S t	Data		win Mgt. Unit before 10:00 AM			ents Prescrib ng Factor	ed with	Compartment: 056 Year of Entry 2012	
a n d	Treatment Name	Acres	Stage1 CoverType	Size Density	Stand Age	Treatment Type	Treatment Method	Cover Type Objective	Approval Status
			#Error						
Presci Specs									
<u>Other</u> <u>Comm</u>	<u>ent:</u>								
<u>Next</u> Steps:	<u>.</u>								
	ng Factor and No nent Reason	<u>)</u>							
	Total Treatmer reage Propose		0						

Treatment Acres Stage1 Size Stand Treatment Treatment Cover Type Approval	Data updated before 10:00 AM			Pr		YOE Trea with No Lim	Year of Entry: 201	2 Michigan	
Name CoverType Density Age Type Method Objective Status	Treatment Name	Acres	Stage1 CoverType	Size Density	Stand Age	Treatment Type	Treatment Method	Cover Type Objective	Approval Status

Prescription Specs:

<u>Other</u>

Comments:

<u>Next</u> <u>Steps:</u>

Total Treatment Acreage Proposed:

0

S t	Gladwi	n Mgt. Unit			orested Sta ted before 1	
a n d	Level 4 Cover Type	Size Density	Acres	Stand Age	BA Range	General Comments:
1	4130 - Aspen	High Density Sapling	9.0	19		
2	6119 - Mixed Lowland Deciduous Forest	High Density Pole	18.9	86	81-110	
3	6113 - Lowland Maple	High Density Log	7.7	86	141-170	
4	6112 - Lowland Aspen	High Density Pole	8.7	26		
5	4130 - Aspen	High Density Sapling	35.8	25		Matrix of upland with lowland inclusions.
6	4130 - Aspen	High Density Sapling	17.8	26		
9	4130 - Aspen	High Density Sapling	7.4	26		Matrix of upland with some lowland inclusions.
10	4112 - Maple, Beech, Cherry Association	High Density Pole	14.6	71	81-110	
11	4130 - Aspen	High Density Sapling	15.2	25		
12	6113 - Lowland Maple	High Density Pole	15.8	71	81-110	Predominately lowland with some upland inclusions. Numerous multiple stem Red Maple.
13	6126 - Lowland Jack Pine	High Density Pole	5.6	30		
15	6112 - Lowland Aspen	High Density Sapling	60.3	41		
17	6112 - Lowland Aspen	Medium Density Pole	11.9	42		
21	6112 - Lowland Aspen	High Density Sapling	26.7	25		Generally lowland with upland ditch bank along Black Creek.
22	6112 - Lowland Aspen	Low Density Pole	26.5	42		
23	42110 - Planted Red Pine	High Density Pole	6.2	56		
24	6117 - Lowland Deciduous, Mixed Coniferous	Low Density Pole	33.7	42		
25	4130 - Aspen	High Density Sapling	27.4	39		

S t	Gladwi	n Mgt. Unit			orested Star ted before 10		mpartment: 056 ar of Entry: 2012	
a n d	Level 4 Cover Type	Size Density	Acres	Stand Age	BA Range		eneral ments:	
26	4130 - Aspen	High Density Pole	22.4	39				
27	4130 - Aspen	Medium Density Pole	30.1	42				
28	42110 - Planted Red Pine	High Density Pole	26.5	56	141-170			
29	4131 - Aspen, Oak	Medium Density Pole	6.0	39				
30	4130 - Aspen	Medium Density Pole	24.5	25				
31	4130 - Aspen	High Density Pole	55.4	42	51-80			
32	4130 - Aspen	Medium Density Pole	10.8	25				
34	6113 - Lowland Maple	High Density Sapling	10.2	9				
35	4130 - Aspen	Medium Density Pole	23.6	42				
36	6112 - Lowland Aspen	Low Density Sapling	37.0	27		Treed blueberry bog matrix witi gra	n upland ridges of blu sses.	eberry and
37	4130 - Aspen	High Density Sapling	14.0	42				
38	4121 - Oak, Aspen	High Density Pole	15.2	25		Boy Scout trail runs through th log sized oat	e stand, with the maj along the trail.	ority of the
45	6112 - Lowland Aspen	Medium Density	9.2	27				
46	4130 - Aspen	High Density Sapling	14.0	22				
47	4130 - Aspen	High Density Sapling	17.4	25				
49	4130 - Aspen	Low Density Pole	6.3	27				
50	6113 - Lowland Maple	High Density Pole	18.4	42				
52	6112 - Lowland Aspen	Medium Density	21.0	8		Lowland aspen in bluebe	erry bog. Very wet. Sp	arse.

Gladwin	n Mgt. Unit				A designed and a des
Level 4 Cover Type	Size Density	Acres	Stand Age	BA Range	General Comments:
4130 - Aspen	High Density Pole	10.5	26	51-80	Matrix of upland with lowland swales.
4130 - Aspen	Low Density Pole	11.3	41		
4139 - Aspen, Mixed Deciduous	High Density Pole	5.8	22	81-110	Upland with lowland swales of alder.
4130 - Aspen	High Density Pole	13.9	50	81-110	
4125 - Black, N. Pin Oak	High Density Log	9.8	89	1-50	
6112 - Lowland Aspen	Low Density Sapling	33.7	27		Martix of treed blueberry bog and sand ridges.
4125 - Black, N. Pin Oak	High Density Log	15.9	70	1-50	
6119 - Mixed Lowland Deciduous Forest	High Density Pole	13.5	71	111-140	
6112 - Lowland Aspen	High Density Sapling	14.9	22		
6112 - Lowland Aspen	Medium Density	42.3	42		
4131 - Aspen, Oak	Low Density Sapling	5.0	15		
6113 - Lowland Maple	High Density Pole	44.8	35	51-80	
4131 - Aspen, Oak	High Density Sapling	20.0	12		
4130 - Aspen	High Density Sapling	51.8	35		
6113 - Lowland Maple	High Density Pole	10.0	60	81-110	
	Level 4 Cover Type 4130 - Aspen 4130 - Aspen 4139 - Aspen, Mixed Deciduous 4130 - Aspen 4125 - Black, N. Pin Oak 6112 - Lowland Aspen 6112 - Lowland Aspen 6112 - Lowland Aspen 6112 - Lowland Aspen 6112 - Lowland Aspen 6113 - Lowland Maple 4131 - Aspen, Oak 4131 - Aspen, Oak	Cover TypeDensity4130 - AspenHigh Density Pole4130 - AspenLow Density Pole4139 - Aspen, Mixed DeciduousHigh Density Pole4130 - AspenHigh Density Pole4125 - Black, N. Pin OakHigh Density Log6112 - Lowland AspenLow Density Sapling6119 - Mixed Lowland Deciduous ForestHigh Density Pole6112 - Lowland AspenHigh Density Pole6113 - Lowland AspenHigh Density Sapling6113 - Lowland MapleHigh Density Sapling	Level 4 Cover TypeSize DensityAcres4130 - AspenHigh Density Pole10.54130 - AspenLow Density Pole11.34130 - Aspen, Mixed DeciduousHigh Density Pole5.84130 - AspenHigh Density Pole5.84130 - AspenHigh Density Pole9.84125 - Black, N. Pin OakHigh Density Log9.86112 - Lowland AspenLow Density Log15.96119 - Mixed Lowland Deciduous ForestHigh Density Pole13.56112 - Lowland AspenHigh Density Pole14.96112 - Lowland AspenMedium Density42.36113 - Lowland AspenMedium Density5.06113 - Lowland MapleHigh Density Pole20.04130 - Aspen, OakHigh Density Sapling20.04130 - Aspen, OakHigh Density Sapling51.86113 - Lowland MapleHigh Density Sapling51.8	Level 4 Cover TypeSize DensityAcresStand Age4130 - AspenHigh Density Pole10.5264130 - AspenLow Density Pole11.3414139 - Aspen, MixedHigh Density Pole5.8224130 - AspenHigh Density Pole5.8224130 - AspenHigh Density Pole13.9504130 - AspenHigh Density Log9.8896112 - Lowland AspenLow Density Log33.7274125 - Black, N. Pin OakHigh Density Log15.9706119 - Mixed Lowland Deciduous ForestHigh Density Pole13.5716112 - Lowland AspenHigh Density Pole13.5716112 - Lowland AspenHigh Density Sapling14.9226112 - Lowland AspenMedium Density42.3424131 - Aspen, OakLow Density Sapling5.0156113 - Lowland MapleHigh Density Pole20.0124130 - AspenHigh Density Sapling20.0124131 - Aspen, OakHigh Density Sapling51.8356113 - Lowland MapleHigh Density Sapling51.8356113 - Lowland MapleHigh Density Sapling51.835	Level 4 Cover Type         Size Density         Acres         Stand Age         BA Range           4130 - Aspen         High Density Pole         10.5         26         51-80           4130 - Aspen         Low Density Pole         11.3         41         -           4139 - Aspen, Mixed Deciduous         High Density Pole         5.8         22         81-110           4130 - Aspen, Mixed Deciduous         High Density Pole         5.8         22         81-110           4130 - Aspen, Mixed Deciduous         High Density Pole         9.8         89         1-50           4125 - Black, N. Pin Oak         High Density Log         9.8         89         1-50           6112 - Lowland Aspen         Low Density Log         15.9         70         1-50           6119 - Mixed Lowland Deciduous Forest         High Density Pole         13.5         71         111-140           6112 - Lowland Aspen         High Density Pole         14.9         22         1430         1430           6113 - Lowland Aspen         High Density Pole         5.0         15         15           6113 - Lowland Maple         High Density Pole         20.0         12         1430           4130 - Aspen, Oak         Low Density Pole         51.8         35

Gladwin Mgt. Unit

# 6 – Nonforested Stands

Data updated before 10:00 AM

Compartment: 056 Year of Entry: 2012



Stand	Cover Type	Acres	Gen Cmts:
7	6220 - Alder/willow	1.8	
8	6220 - Alder/willow	2.1	
14	3301 - Low Density Deciduous Tree	6.9	
16	6220 - Alder/willow	5.0	
18	6220 - Alder/willow	59.9	
19	3301 - Low Density Deciduous Tree	3.1	
20	6220 - Alder/willow	2.9	
33	6220 - Alder/willow	1.4	
39	6224 - Treed Bog	1.4	Treed blueberry bog.
40	6220 - Alder/willow	1.2	
41	6239 - Mixed Emergent Wetland	10.0	
42	6220 - Alder/willow	5.6	
43	3301 - Low Density Deciduous Tree	7.8	
44	6224 - Treed Bog	4.0	Treed blueberry/huckleberry bog.
48	2113 - Forage Crops	5.8	Grassed wildlfe opening.
51	6224 - Treed Bog	2.3	Blueberry/Huckleberry Treed bog mixed with alder and willow
56	6220 - Alder/willow	2.7	
59	6220 - Alder/willow	10.2	

Gladwin Mgt. Unit

# 6 – Nonforested Stands

Data updated before 10:00 AM

Compartment: 056 Year of Entry: 2012



Stand	Cover Type	Acres	Gen Cmts:
62	6239 - Mixed Emergent Wetland	1.1	
63	6220 - Alder/willow	1.6	
65	6220 - Alder/willow	3.0	
69	6224 - Treed Bog	3.4	
71	6220 - Alder/willow	8.7	
72	6239 - Mixed Emergent Wetland	12.8	
74	3301 - Low Density Deciduous Tree	27.3	
75	6220 - Alder/willow	2.8	
77	6220 - Alder/willow	2.0	



#### 7 – PROPOSED SPECIAL CONSERVATION AREA\* (SCA) DETAILS

\* This is a partial list of SCAs for this compartment. Not included are those areas identified under other Department initiatives (Natural Rivers, Deer Wintering Areas, etc.). Those will be identified in separate, future map and report products.

#### Data updated before 10:00 AM

Stand	SCA Туре	SCA Name	Acres	Comments

Compartment: 056 Year of Entry 2012



#### 8 – DEDICATED CONSERVATION AREA DETAILS

\* This is a list of Dedicated Biodiversity Areas for this compartment along with a 1/4 mile buffer surrounding the compartment. Refer to Dedicated Conservation Area Map for areas that the below listed Conservation Areas are located.

Conservation Area	Туре	Description	Data updated before 10:00 AM	ERA = Ecological Reference Area HCVA = High Conservation Value Area SCA = Special Conservation Area