DNR DNR

Compartment Review Presentation

Atlanta Forest Management Unit

Compartment 54011 Entry Year 2017 Acreage: 1,357

County Montmorency

Management Area: AuSable Outwash

Revision Date: 2015-06-18

Stand Examiner: Richard Barber

Legal Description:

T29N, R2E, Sections 29, 30, 31 and 32.

Identified Planning Goals:

Reduce spikes in aspen and oak age class distributions for Au Sable Outwash MA.

Soil and topography:

This compartment is generally flat and sandy, part of a glacial outwash plain. The northern third likely contains some PArVVb sites. The bulk of the remaining compartment Is PArVHa. A noteworthy exception is a probable kame through stands 45, 46, 61 and part of 63, much of which appears to be PVCd.

Ownership Patterns, Development, and Land Use in and Around the Compartment:

The compartment has several areas of heavily developed residential areas adjacent to state land. Land use in the area comes from the private residential area, and a lot of Antrim gas wells in the area.

Unique Natural Features:

There are one or more reported occurrences.

Archeological, Historical, and Cultural Features:

There are one or more reported occurrences.

Special Management Designations or Considerations:

None.

Watershed and Fisheries Considerations:

None Reported.

Wildlife Habitat Considerations:

The primary focus of wildlife habitat management will be to address the habitat requirements identified for the listed featured species found in this compartment. These species include ruffed grouse, black bear, and white-tailed deer. Based on the selected featured species, some of the most significant wildlife management issues in the management area are the maintenance of young forest, the retention of large, over-mature trees and snags and the maintenance and expansion of hard mast and mesic conifer components.

Mineral Resource and Development Concerns and/or Restrictions

Surface sediments consist of an end moraine of medium-textured till and glacial outwash sand and gravel and postglacial alluvium. The glacial drift thickness varies between 400 and 600 feet. Beneath the glacial drift is the Mississippian Coldwater Shale. There is no known economic use for the Coldwater Shale. The nearest gravel pit is located to the north and gravel potential should be good on the uplands. This area has been drilled and is producing gas from the Antrim Shale. The majority of State mineral rights are currently under lease for oil and gas exploration and development.

Vehicle Access:

Access is very good due to abundant country roads and state forest roads.

Survey Needs:

Surveying may be needed for some timber sales.

Recreational Facilities and Opportunities:

There is an MCCCT through the east and south-central portions of the compartment.

Fire Protection:

Fire protection is provided by the Atlanta DNR office and Lewiston VFD.

Additional Compartment Information:

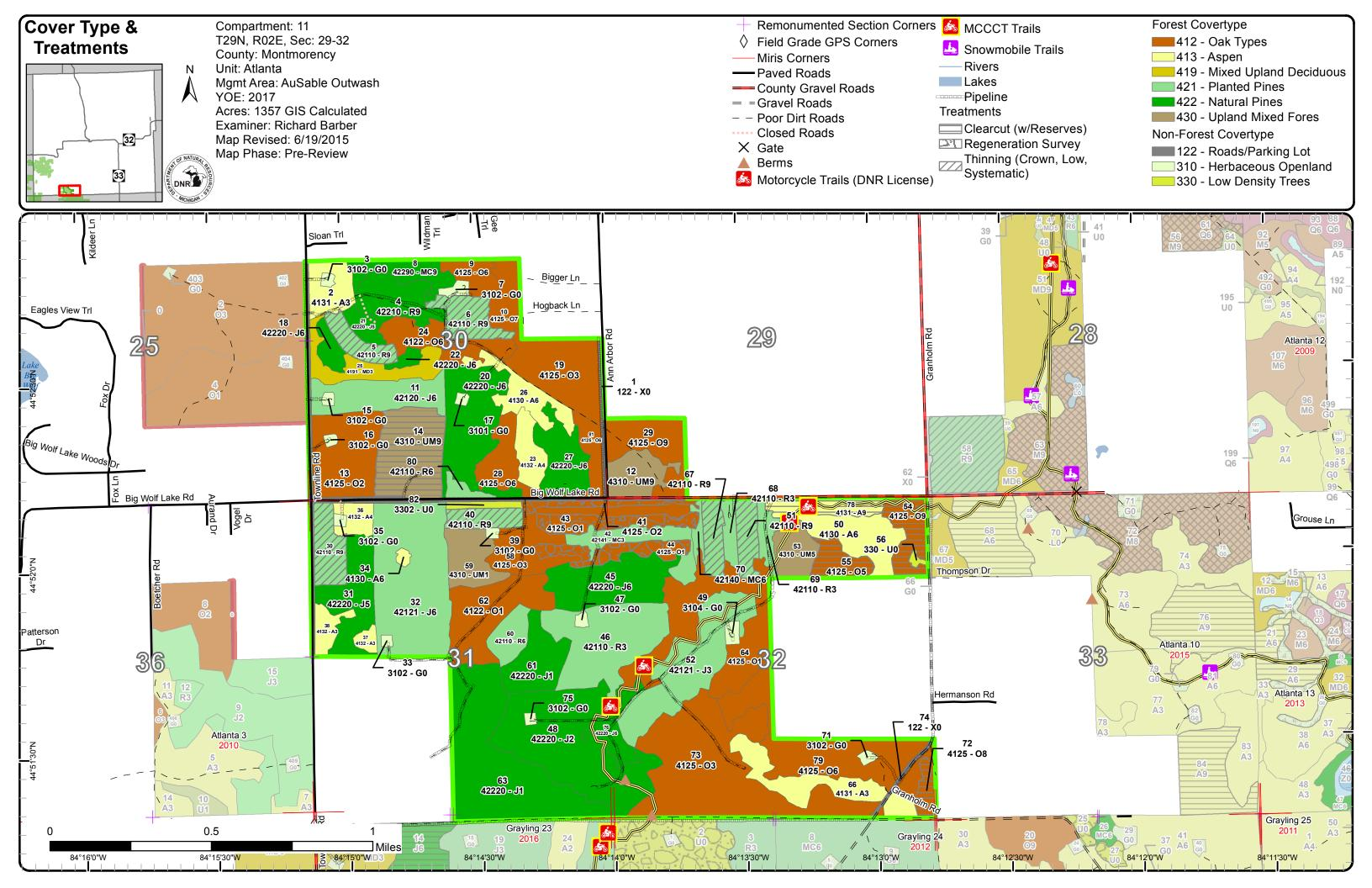
On the evening of July3, 1999, an F3 tornado set the south one-quarter of the compartment back to an earlier successional stage. The tornado initially touched down just west of Big Wolf Lake near Lewiston. It then traveled east by southeast through Comins, ending just before Curran. The path is clearly visible in imagery from popular internet map services such as those provided by Google and Bing.

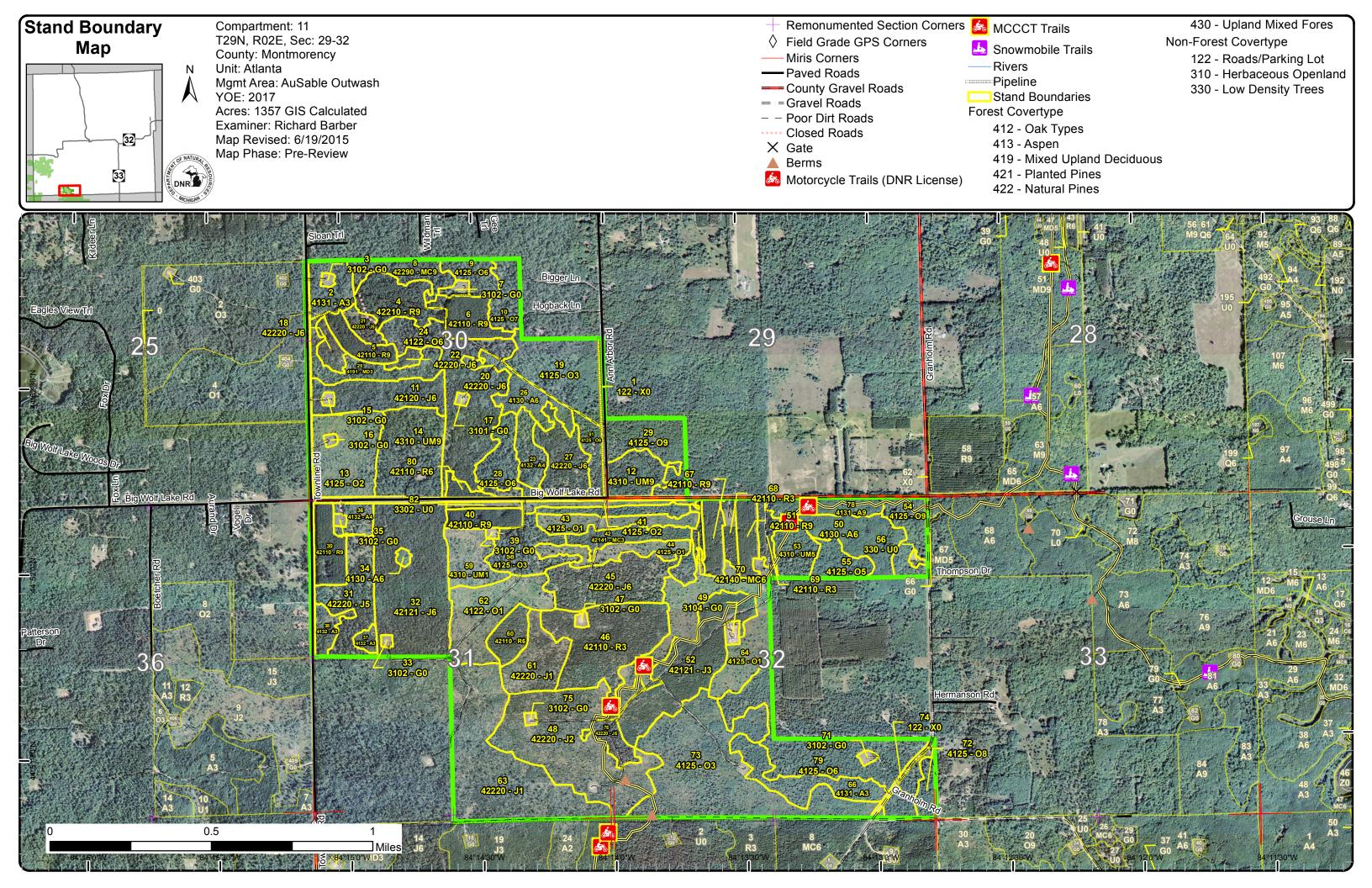
The following reports from the Inventory are attached:

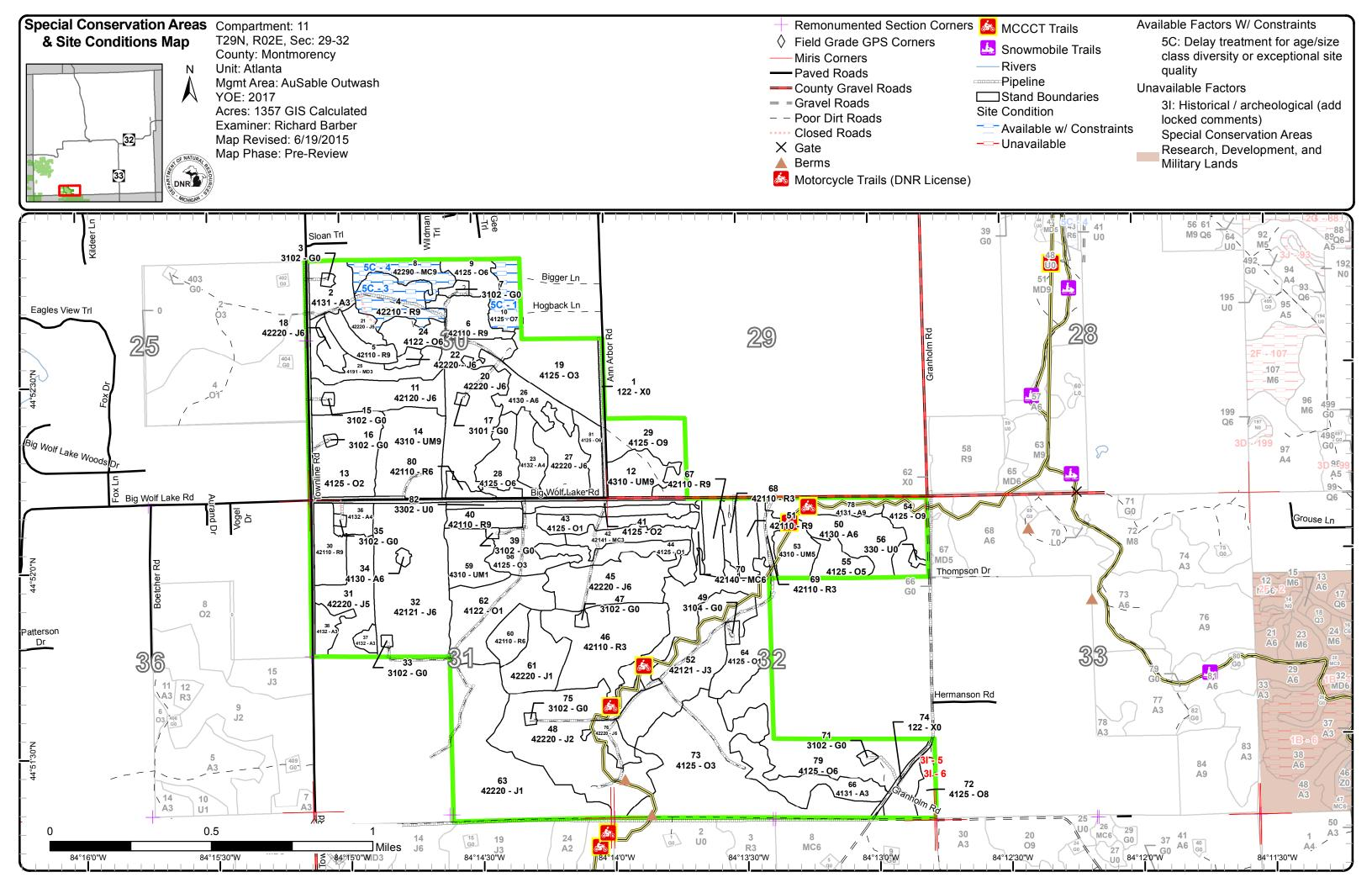
Total Acres by Cover Type and Age Class
Cover Type by Harvest Method
Proposed Treatments – No Limiting Factors
Proposed Treatments – With Limiting Factors
Stand Details (Forested and Nonforested)
Dedicated and Proposed Special Conservation Areas
Site Condition Details

The following information is displayed, where pertinent, on the attached compartment maps:

Base feature information, stand boundaries, cover types, and numbers Proposed treatments
Site condition boundaries
Details on the road access system







Atlanta Mgt. Unit

Compartment 11 Year of Entry 2017

Richard Barber: Examiner

Age Class

	AOC AOC	A STATE OF THE PROPERTY OF THE	\$ /s	\$\ \\ \\ \\ \\ \\ \\ \\ \\ \\ \\ \\ \\ \	\$ \ \ \ \ \ \ \ \ \ \ \ \ \ \ \ \ \ \ \	S / 12	r s	§ / §	S / 18	1. S.	8 8	§ /g	70,	,	, S. S.		N. S.	3* Jres	No. No. No.	_
Aspen	0	0	39	0	50	16	0	0	0	0	12	0	0	0	0	0	0	0	117	
Herbaceous Openland	14	0	0	0	0	0	0	0	0	0	0	0	0	0	0	0	0	0	14	
Jack Pine	0	0	148	65	145	71	14	0	0	0	0	0	0	0	0	0	0	0	443	
Low-Density Trees	4	0	0	0	0	0	0	0	0	0	0	0	0	0	0	0	0	0	4	
Mixed Upland Deciduous	0	0	0	0	17	0	0	0	0	0	0	0	0	0	0	0	0	0	17	
Natural Mixed Pines	0	0	0	0	0	0	0	0	0	0	0	13	0	0	0	0	0	0	13	
Oak	0	149	121	27	44	9	0	24	50	12	33	0	0	0	0	0	0	0	469	
Planted Mixed Pines	0	0	3	16	0	0	0	0	0	0	0	0	0	0	0	0	0	0	19	
Red Pine	0	0	12	60	0	0	52	14	0	0	0	19	0	0	0	0	0	0	157	
Upland Mixed Forest	0	16	0	0	13	0	0	15	0	35	0	0	0	0	0	0	0	0	79	
Urban	26	0	0	0	0	0	0	0	0	0	0	0	0	0	0	0	0	0	26	
Total	44	165	323	168	269	96	66	53	50	47	45	32	0	0	0	0	0	0	1358	



Report 2 – Treatment Summary

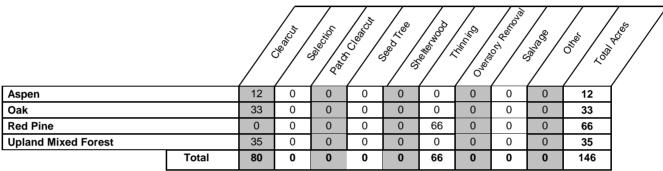
Atlanta Mgt. Unit Year of Entry: 2017

Acres of Harvest

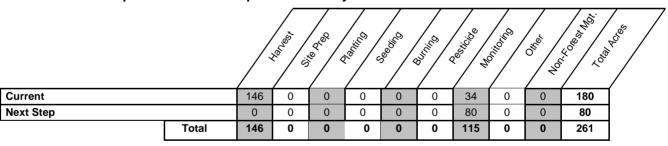
Compartment 11
Total Compartment Acres: 1,357

Commercial Harvest - 0 Harvests with Site Condition - 0 Next Step Harvest - 0 Habitat Cut - 34

Cover Type by Harvest Method



Proposed and Next Step Treatments by Harvest Method



Atlanta Mgt. Unit Report 4 -- Treatments Compartment: 11 s Year of Entry: 2017 t а **Treatment** Acres Stand Size Stand BA **Treatment Treatment Cover Type** Age **Approval** n Method Objective Name CoverType Density Age Range Type Structure **Status** d 5 54011005-42110 - Planted Sawtimber 55 141-Systematic 4211 - Planted Even-Aged 9.6 Harvest Proposal 3rdT Red Pine Well 170 Thinning Red Pine **Habitat Cut: No Site Condition:** Prescription Has been third row thinned. Remove every third tree from each remaining row. Shortwood only. Specs: Next Step Treatments: <u>Acceptable</u> Regen: Other Old next step comments: Comment: Proposed Start Date: 10/1 /2016 54011006-13.9 42110 - Planted Sawtimber 60 141-Systematic 4211 - Planted Even-Aged Proposal Harvest Red Pine Well 170 Thinning Red Pine 3rdT Site Condition: **Habitat Cut: No** Prescription Has been third row thinned. Remove every third tree from each remaining row. Shortwood only. Specs: Next Step Treatments: Acceptable Regen: Other Old next step comments: Comment: **Proposed Start Date:** 10/1 /2016 54011014-35.2 4310 - Pine, Oak 85 Sawtimber 51-80 Harvest Clearcut with 4319 - Mixed Even-Aged Proposal CCR Mix Well Retention **Upland Forest Habitat Cut: No Site Condition:** Prescription CCR. Retain 3 to 10 percent of treatment area in one or more patches. Location(s) will be in one or more locations and will be representative of the treatment's species mix as a whole. Specs: Next Step

Treatments:

Acceptable Acceptable regeneration is any combination of pine, oak, aspen or maple resulting in a medium or well stocked stand

Regen:

Other Old next step comments:

Comment:

Proposed Start Date: 10/1 /2016

54011030-30 13.8 42110 - Planted Sawtimber 55 171-Harvest Systematic 4211 - Planted Even-Aged Proposal Red Pine Well Red Pine 200 Thinning

3rdT

Habitat Cut: No Site Condition:

Prescription Has been third row thinned. Remove every third tree from each remaining row. Shortwood only.

Specs:

Next Step

Treatments:

Acceptable

Regen:

Other Old next step comments:

Comment:

Proposed Start Date: 10/1 /2016

Atlanta Mgt. Unit Report 4 -- Treatments Compartment: 11 s Year of Entry: 2017 t а **Treatment** Acres Stand Size Stand BA **Treatment Treatment Cover Type** Age **Approval** n Objective Name CoverType Density Age Range Type Method Structure **Status** d 40 54011040-42110 - Planted Sawtimber 55 171-Systematic 4211 - Planted Even-Aged 9.4 Harvest Proposal 3rdT Red Pine Well 200 Thinning Red Pine **Habitat Cut: No Site Condition:** Prescription Has been third row thinned. Remove every third tree from each remaining row. Shortwood only. Specs: Next Step Treatments: <u>Acceptable</u> Regen: Other Old next step comments: Comment: **Proposed Start Date:** 10/1 /2016 6.7 4125 - Black, N. Pin 54011041-Natural Regen 412 - Oak Types Even-Aged Proposal Sapling Immatu Monitoring Medium (Re-Inventory) Monitor Oak re **Habitat Cut: Yes Site Condition:** Prescription See if there are enough trees. Specs: Next Step Treatments: Acceptable Oak and jack pine. Regen: Other Old next step comments: Comment: **Proposed Start Date:** 4 /7 /2015 54011043-14.0 4125 - Black, N. Pin Natural Regen 43 Sapling Immatu Monitoring 412 - Oak Types Even-Aged Proposal Monitor Oak Poor re (Re-Inventory) **Habitat Cut: Yes Site Condition:** Prescription See if there are enough trees. Specs: Next Step Treatments: Acceptable Oak and jack pine. Regen: Other Old next step comments: Comment: **Proposed Start Date:** 6 /16/2015 54011044-44 13.6 4125 - Black, N. Pin Sapling Immatu Monitoring Natural Regen 412 - Oak Types Even-Aged Proposal Oak Poor (Re-Inventory) Monitor re **Habitat Cut: Yes Site Condition:** Prescription see if there are enough trees. Specs:

Acceptable oak and other upland deciduous and conifer.

6 /16/2015

Old next step comments:

Next Step Treatments:

Regen: Other

Comment:

Proposed Start Date:

Compartment: 11 Year of Entry: 2017

a n d	Treatment Name	Acres	Stand CoverType	Size Density	Stand Age	BA Range	Treatment Type	Treatment Method	Cover Type Objective	Age Structure	Approval Status
51	54011051- 3rdT	9.8	42110 - Planted Red Pine	Sawtimber Well	55	171- 200	Harvest	Systematic Thinning	4211 - Planted Red Pine	Even-Aged	Proposal

Habitat Cut: No Site Condition:

Prescription Has been third row thinned. Remove every third tree from each remaining row. Shortwood only.

Specs:

S

Next Step **Treatments:**

<u>Acceptable</u>

Other Old next step comments:

Comment:

Regen:

Proposed Start Date: 10/1 /2016

54011054-15.8 4125 - Black, N. Pin Sawtimber 51-80 Clearcut with 412 - Oak Types Even-Aged Proposal Harvest Well Retention **CCR** Oak

Habitat Cut: No Site Condition:

Prescription CCR. Retain 3 to 10 percent of treatment area in one or more patches. Location(s) will be in one or more wind-resistant patches along the ORV Trail, and will be representative of the treatment's species mix as a whole. Require that trees not be moved to landing in such a way that soil is Specs:

translocated, such as can happen when skidding large drags across variable slopes.

Next Step Treatments:

Acceptable Acceptable regeneration is any combination of oak, aspen, pine or maple resulting in a medium or well stocked stand

Regen:

Other Use current, standard trail specs for safety and infrastructure protection. Old next step comments:

Comment:

Proposed Start Date: 10/1 /2016

55 54011055-10.7 4125 - Black, N. Pin Poletimber 1-50 Harvest Clearcut with 4199 - Other Even-Aged Proposal Mixed Upland Oak Medium Retention CCR Deciduous

Site Condition: Habitat Cut: No

Prescription CCR. Retain 3 to 10 percent of treatment area in one or more patches. Location(s) will be in one or more locations and will be representative of the treatment's species mix as a whole. Require that trees not be moved to landing in such a way that soil is translocated, such as can happen Specs:

when skidding large drags across variable slopes.

Next Step

Treatments:

Acceptable Acceptable regeneration is any combination of oak, aspen, pine or maple resulting in a medium or well stocked stand

Regen:

Old next step comments: Other

Comment:

Proposed Start Date: 10/1 /2016

Systematic 67 54011067-93 42110 - Planted Sawtimber 55 171-Harvest 4211 - Planted Even-Aged Proposal . Thinning 3rdT Red Pine Well 200 Red Pine

Habitat Cut: No Site Condition:

<u>Prescription</u> Has been third row thinned. Remove every third tree from each remaining row. Shortwood only.

Specs:

Next Step

Treatments:

<u>Acceptable</u> Regen:

Other Old next step comments:

Comment:

Proposed Start Date: 10/1 /2016 Atlanta Mgt. Unit Report 4 -- Treatments

S

Compartment: 11 Year of Entry: 2017

Deciduous

DNR	
M/CHIGAN .	
Approval	
Status	

a n d	Treatment Name	Acres	Stand CoverType	Size Density	Stand Age	BA Range	Treatment Type	Treatment Method	Cover Type Objective	Age Structure	Approval Status
72	54011072- CCR	6.2 41	125 - Black, N. Pin Oak	Sawtimber Medium	97	1-50	Harvest	Clearcut with Retention	412 - Oak Types	Even-Aged	Proposal

Habitat Cut: No Site Condition:

Prescription CCR. Retain 3 to 10 percent of treatment area in one or more patches. Location(s) will be in one or more locations and will be representative of the treatment's species mix as a whole. Require that trees not be moved to landing in such a way that soil is translocated, such as can happen Specs: when skidding large drags across variable slopes.

Next Step Treatments:

Acceptable Acceptable regeneration is any combination of oak, aspen, pine or maple resulting in a medium or well stocked stand

Regen:

<u>Other</u> Old next step comments:

Comment:

Proposed Start Date: 10/1 /2016

54011078-Unspec 78 12.5 4131 - Aspen, Oak Sawtimber 94 4199 - Other Harvest Clearcut with Even-Aged Proposal CCR Well ified Retention Mixed Upland

Habitat Cut: No Site Condition:

Prescription CCR. Retain 3 to 10 percent of treatment area in one or more patches. Location(s) will be in one or more wind-resistant patches along the ORV Trail, and will be representative of the treatment's species mix as a whole. Require that trees not be moved to landing in such a way that soil is Specs:

translocated, such as can happen when skidding large drags across variable slopes.

Next Step Treatments:

Acceptable Acceptable regeneration is any combination of oak, aspen, pine or maple resulting in a medium or well stocked stand

Regen:

Other Use current, standard trail specs for safety and infrastructure protection. Old next step comments:

Comment:

10/1 /2016 **Proposed Start Date:**

Total Treatment

180.4 **Acreage Proposed:**

Compartment: 11

Atlanta Mgt. Unit

Richard Barber : Examiner Year of Entry: 2017

Dominant Site Conditions

5C

13
12
19
45

*Due to limitations in the current Site Conditions Analysis tool, all nonforested acres are considered available. Future development will enable analysis of nonforested types.

Site No.	Dominant Site Cond Availability	Dominant Site Condition	Acres	Other Site Condition	Other Site Condition	Other Site Condition	Other Site Condition
1	Available	5C: Delay treatment for age/size class diversity or exceptional site quality	12	Unspecified	Unspecified	Unspecified	Unspecified
	Comments:						
	Understory was rele	eased 17 years ago.					
3	Available	5C: Delay treatment for age/size class diversity or exceptional site quality	20	Unspecified	Unspecified	Unspecified	Unspecified
	Comments:						

Report 5 – Site Conditions

Atlanta Mgt. Unit

Richard Barber : Examiner

Compartment: 11
Year of Entry: 2017

4	Available	5C: Delay treatment for age/size class diversity or exceptional site quality	13	Unspecified	Unspecified	Unspecified	Unspecified
	Comments:						
5	Unavailable	3l: Historical / archeological (add locked comments)	0	Unspecified	Unspecified	Unspecified	Unspecified
	Comments:						
6	Unavailable	3l: Historical / archeological (add locked comments)	0	Unspecified	Unspecified	Unspecified	Unspecified
	Comments:						

Mgt. Unit

Compartment: #Type! Year of Entry:



Report 6 - PROPOSED SPECIAL CONSERVATION AREA* (SCA) DETAILS

* This is a partial list of SCAs for this compartment. Not included are those areas identified under other Department initiatives (Natural Rivers, Deer Wintering Areas, etc.). Those will be identified in separate, future map and report products.

SCA Name	SCA Category	Detail Type	Recommendation	Acres
Comments				

Mgt. Unit Compartment:
Year of Entry

Report 7 – EXISTING SPECIAL CONSERVATION AREA DETAILS



* This is a list of SCA's for this compartment along with a 1/4 mile buffer surrounding the compartment. Refer to the Special Conservation Area Map for locations of the below listed Conservation Areas.

Conservation Area	Туре	Description	ERA = Ecological Reference Area HCVA = High Conservation Value Area SCA = Special Conservation Area

S t	Atlanta	Mgt. Unit		Report 8	- Forested	Stands Compartment: 11 Year of Entry: 2017
a n d	Level 4 Cover Type	Size Density	Acres	Stand Age	BA Range	General Comments:
2	4131 - Aspen, Oak	Sapling Well	12.9	17	Immature	
4	42210 - Natural Red Pine	Sawtimber Well	19.5	100	81-110	
5	42110 - Planted Red Pine	Sawtimber Well	9.6	55	141-170	2-3 small logs per tree. jack pine mostly in se quarter.
6	42110 - Planted Red Pine	Sawtimber Well	13.9	60	141-170	
8	42290 - Natural Mixed Pine	Sawtimber Well	13.3	100	51-80	
9	4125 - Black, N. Pin Oak	Poletimber Well	9.1	45	51-80	
10	4125 - Black, N. Pin Oak	Sawtimber Poor	11.9	88	1-50	Age from 1997 O/I (age and site index check.) BA was running 40-50.
11	42120 - Planted Jack Pine	Poletimber Well	25.1	37	Unspecified	
12	4310 - Pine, Oak Mix	Sawtimber Well	14.6	61	51-80	
13	4125 - Black, N. Pin Oak	Sapling Medium	33.0	8	Immature	Stand was planted in 2010 with jack pine, which are now 2 feet tall and shaded by oak and aspen regeneration from the 2007 harvest. Sub-canopy age is from planting record.
14	4310 - Pine, Oak Mix	Sawtimber Well	35.2	85	51-80	
18	42220 - Natural Jack Pine	Poletimber Well	5.8	51	Unspecified	
19	4125 - Black, N. Pin Oak	Sapling Well	33.0	17	Immature	Oak log age from 1997 O/I.
20	42220 - Natural Jack Pine	Poletimber Well	37.5	40	Unspecified	Age from 1997 OI.
21	42220 - Natural Jack Pine	Poletimber Medium	5.5	51	Unspecified	shrubby trees in north.
22	42220 - Natural Jack Pine	Poletimber Well	2.8	55	Unspecified	
23	4132 - Aspen, Jack Pine	Poletimber Poor	10.4	37	Unspecified	a low PArVHa.
24	4122 - Oak, Pine	Poletimber Well	19.8	37	1-50	East end appears to be part of a failed plantation. Few canopy trees are in furrows.

S t	Atlanta	Mgt. Unit		Report 8	B – Forested Star	Ompartment: 11 Year of Entry: 2017
a n d	Level 4 Cover Type	Size Density	Acres	Stand Age	BA Range	General Comments:
25	4191 - Mixed Upland Deciduous with Conifer	Sapling Well	17.0	37	1-50	
26	4130 - Aspen	Poletimber Well	15.7	38	Unspecified	
27	42220 - Natural Jack Pine	Poletimber Well	19.2	37	Unspecified	
28	4125 - Black, N. Pin Oak	Poletimber Well	14.8	37	1-50	
29	4125 - Black, N. Pin Oak	Sawtimber Well	23.8	61	51-80	
30	42110 - Planted Red Pine	Sawtimber Well	13.8	55	171-200	Running 190-200 BA. Has been third rowed.
31	42220 - Natural Jack Pine	Poletimber Medium	25.6	40	Unspecified	
32	42121 - Planted Jack Pine, Mixed Deciduous	Poletimber Well	67.8	37	Unspecified	
34	4130 - Aspen	Poletimber Well	1.3	37	Unspecified	
36	4132 - Aspen, Jack Pine	Poletimber Poor	6.8	40	Unspecified	
37	4132 - Aspen, Jack Pine	Sapling Well	2.9	40	Unspecified	
38	4132 - Aspen, Jack Pine	Sapling Well	6.6	40	Unspecified	
40	42110 - Planted Red Pine	Sawtimber Well	9.4	55	171-200	BA 160-190. Has been third row thinned. lcr31:.533.
41	4125 - Black, N. Pin Oak	Sapling Medium	6.7	6	Immature	
42	42141 - Planted Mixed Pine, Mixed Deciduous	Sapling Well	15.5	26	Immature	
43	4125 - Black, N. Pin Oak	Sapling Poor	14.0	6	Immature	
44	4125 - Black, N. Pin Oak	Sapling Poor	13.6	6	Immature	
	42220 - Natural Jack Pine	Poletimber Well	32.7	37	Unspecified	

S t	Atlanta	a Mgt. Unit		Report 8	- Forested Star	Compartment: 11 Year of Entry: 2017
a n d	Level 4 Cover Type	Size Density	Acres	Stand Age	BA Range	General Comments:
46	42110 - Planted Red Pine	Sapling Well	45.9	26	Immature	planted red pine, natural jack.
48	42220 - Natural Jack Pine	Sapling Medium	73.8	16	Immature	
50	4130 - Aspen	Poletimber Well	22.8	37	Unspecified	
51	42110 - Planted Red Pine	Sawtimber Well	9.8	55	171-200	ba180-190. has been 3rd row thinned.
52	42121 - Planted Jack Pine, Mixed Deciduous	Sapling Well	45.0	21	Immature	
53	4310 - Pine, Oak Mix	Poletimber Medium	12.7	37	1-50	
54	4125 - Black, N. Pin Oak	Sawtimber Well	15.8	94	51-80	
55	4125 - Black, N. Pin Oak	Poletimber Medium	10.7	94	1-50	
58	4125 - Black, N. Pin Oak	Sapling Well	27.1	26	Immature	
59	4310 - Pine, Oak Mix	Sapling Poor	16.3	6	Immature	3-5 feet tall, age 6
60	42110 - Planted Red Pine	Poletimber Well	10.1	26	1-50	
61	42220 - Natural Jack Pine	Sapling Poor	19.9	26	Immature	failed plantation overtopped by jack pine. PVCd.
62	4122 - Oak, Pine	Sapling Poor	32.7	8	Immature	
63	42220 - Natural Jack Pine	Sapling Poor	74.1	16	Immature	
64	4125 - Black, N. Pin Oak	Sapling Poor	48.9	5	Immature	
66	4131 - Aspen, Oak	Sapling Well	25.9	17	Immature	
67	42110 - Planted Red Pine	Sawtimber Well	9.3	55	171-200	has been 3rd row thinned. ba 180-190.
68	42110 - Planted Red Pine	Sapling Well	5.7	18	Immature	

S t a n d	Atlanta Mgt. Unit			Report 8 – Forested Stands		Compartment: 11 Year of Entry: 2017	OF NATURAL RESOURCE
	Level 4 Cover Type	Size Density	Acres	Stand Age	BA Range	General Comments:	MICHIGAN
69	42110 - Planted Red Pine	Sapling Well	6.7	18	Immature		
70	42140 - Planted Mixed Pine	Poletimber Well	2.9	18	Immature		
72	4125 - Black, N. Pin Oak	Sawtimber Medium	6.5	97	1-50	ba running 40-50. dead oak.	
73	4125 - Black, N. Pin Oak	Sapling Well	87.8	17	Immature		
76	42220 - Natural Jack Pine	Poletimber Well	7.3	45	Unspecified	In a bit of a dipbetter soil moisture.	
78	4131 - Aspen, Oak	Sawtimber Well	12.5	94	Unspecified		
79	4125 - Black, N. Pin Oak	Poletimber Well	49.8	74	1-50	Age from 1997 O/I.	
80	42110 - Planted Red Pine	Poletimber Well	3.7	26	1-50		
81	4125 - Black, N. Pin Oak	Poletimber Well	9.7	38	51-80		

Atlanta Mgt. Unit

Report 9 - Nonforested Stands

Compartment: 11 Year of Entry: 2017



Stand	Cover Type	Acres	Managed Site	General Comments:
1	122 - Road/Parking Lot	23.8	No	
3	3102 - Grass	1.0	Yes	gas pad
7	3102 - Grass	2.1	Yes	gas pad plus open area with scattered oak.
15	3102 - Grass	0.9	Yes	gas pad
16	3102 - Grass	0.9	Yes	gas pad
17	3101 - Poverty Grass, Cladonia	0.9	Yes	gas pad
33	3102 - Grass	0.9	Yes	Gas pad.
35	3102 - Grass	0.9	Yes	dry hole.
39	3102 - Grass	0.9	No	Gas pad.
47	3102 - Grass	1.1	Yes	Gas Pad.
49	3104 - Degraded	2.0	No	Gas compression facility.
56	330 - Low-Density Trees	1.0	Yes	oak saps over grass.
71	3102 - Grass	1.1	Yes	Gas pad.
74	122 - Road/Parking Lot	2.3	No	
75	3102 - Grass	0.9	Yes	Gas pad.
82	3302 - Low Density Conifer Trees	3.1		Planted in 2010.