# DNR MICHIGAN

### **Compartment Review Presentation**

**Atlanta Forest Management Unit** 

Compartment 54139 Entry Year 2017 Acreage: 390

**County Presque Isle** 

Management Area: Alpena Lake Plain

Revision Date: 2015-06-18

Stand Examiner: Chad Fate

**Legal Description:** 

T34N, R6E, Sec. 23, 24, & 36.

#### **Identified Planning Goals:**

Timber and wildlife habitat management are the main goals.

#### Soil and topography:

Very shallow, rocky soils; topography is mostly flat with a few low ridges.

#### Ownership Patterns, Development, and Land Use in and Around the Compartment:

This compartment is surrounded by private ownership and the main land use activities consist of hunting.

#### **Unique Natural Features:**

Limestone shelf rock emerges at the surface through out the compartment.

#### Archeological, Historical, and Cultural Features:

None known.

#### **Special Management Designations or Considerations:**

None

#### Watershed and Fisheries Considerations:

Do not disturb shallow wet soils.

#### Wildlife Habitat Considerations:

The primary focus of wildlife habitat management will be to address the habitat requirements identified for the listed featured species found in this compartment. These species include ruffed grouse, black bear, and white-tailed deer. Based on the selected featured species, some of the most significant wildlife management issues in the management area are the maintenance of young forest, the retention of large, over-mature trees and snags and the maintenance and expansion of hard mast and mesic conifer components.

#### Mineral Resource and Development Concerns and/or Restrictions

Surface sediments consist of lacustrine sand and gravel. The glacial drift thickness varies between 0 and 10 feet. Beneath the glacial drift is the Devonian Traverse Group. The Traverse is quarried for limestone and cement products near Alpena. The Dundee Limestone is quarried five miles northwest at the Carmeuse quarry outside Rogers City. There is good potential for bedrock nonmetallic mineral production in this area. A State gravel pit is located in Section 23 (reports indicate gravel is depleted), and potential is located in sections 23 and 24. This area is located in the Niagaran reef trend and north of the Antrim Shale play. None of the state land is leased for oil and gas development, and potential appears to be limited.

#### **Vehicle Access:**

Limited by water table and rocky soils and some parcels are land locked by private property.

#### **Survey Needs:**

None

#### **Recreational Facilities and Opportunities:**

Hunting and mushrooming.

#### **Fire Protection:**

This compartment is located in the protection area of the Onaway DNR and the Posen Fire Department located in Posen. The Posen Fire Department would most likely be first on scene of any fire in the area due to their close proximity. The

Onaway DNR has a mutual aid agreement with Posen Fire Department, but does not support any GSA equipment. Access is fair due to rocky soils and a low water table.

#### **Additional Compartment Information:**

The following reports from the Inventory are attached:

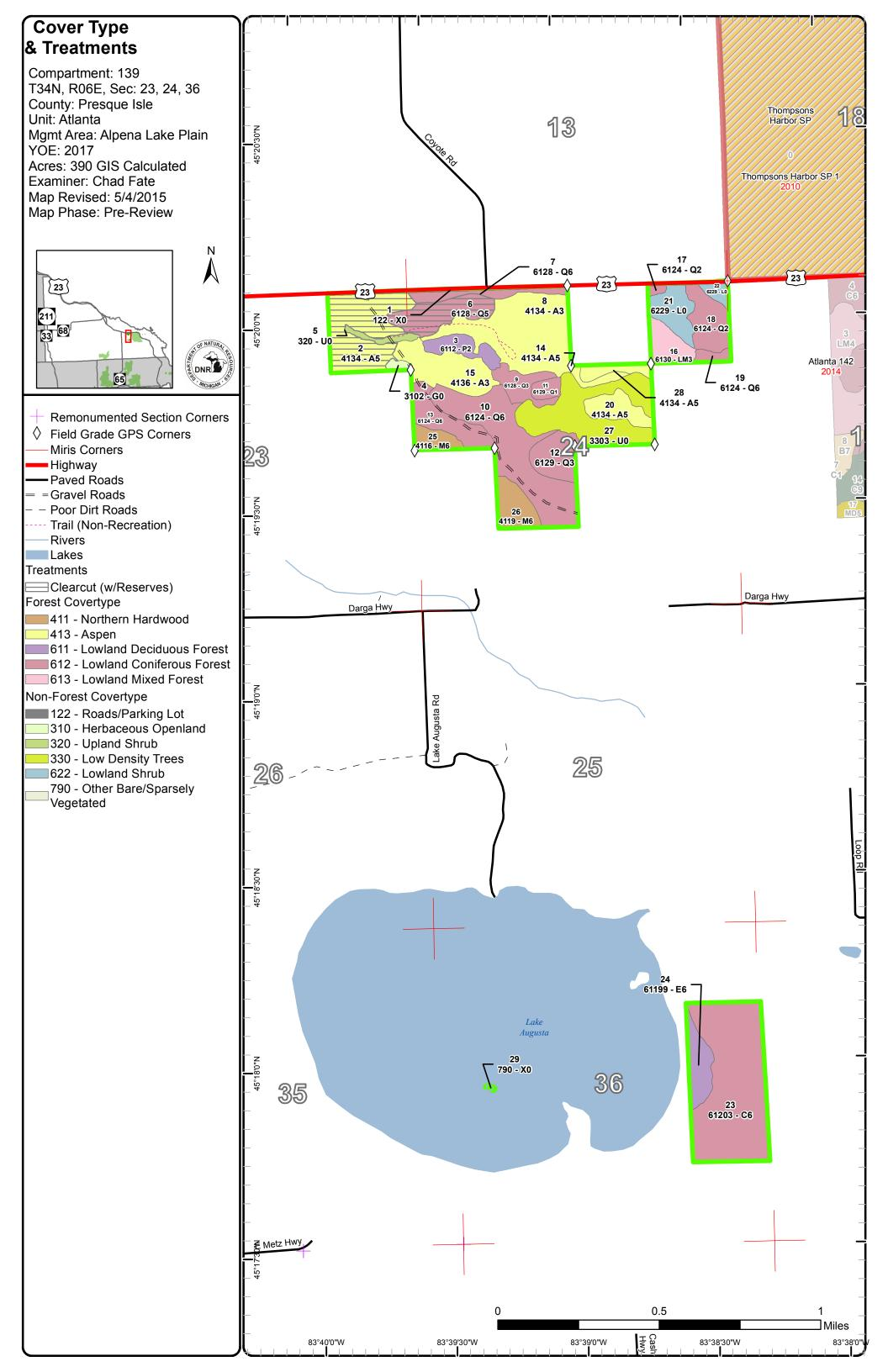
Total Acres by Cover Type and Age Class
Cover Type by Harvest Method
Proposed Treatments – No Limiting Factors
Proposed Treatments – With Limiting Factors
Stand Details (Forested and Nonforested)
Dedicated and Proposed Special Conservation Areas
Site Condition Details

The following information is displayed, where pertinent, on the attached compartment maps:

Base feature information, stand boundaries, cover types, and numbers

Proposed treatments
Site condition boundaries

Details on the road access system



# Stand Boundary Map

Compartment: 139

T34N, R06E, Sec: 23, 24, 36

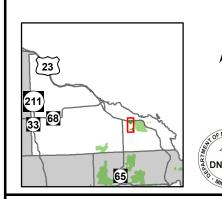
County: Presque Isle

Unit: Átlanta

Mgmt Area: Alpena Lake Plain

YOE: 2017

Acres: 390 GIS Calculated Examiner: Chad Fate Map Revised: 5/4/2015 Map Phase: Pre-Review





Field Grade GPS Corners

— Miris Corners

— Highway

--- Paved Roads

= =Gravel Roads

– Poor Dirt Roads

Trail (Non-Recreation)

---Rivers

Stand Boundaries

Forest Covertype

411 - Northern Hardwood

413 - Aspen

611 - Lowland Deciduous Forest

612 - Lowland Coniferous Forest

613 - Lowland Mixed Forest

Non-Forest Covertype

122 - Roads/Parking Lot

310 - Herbaceous Openland

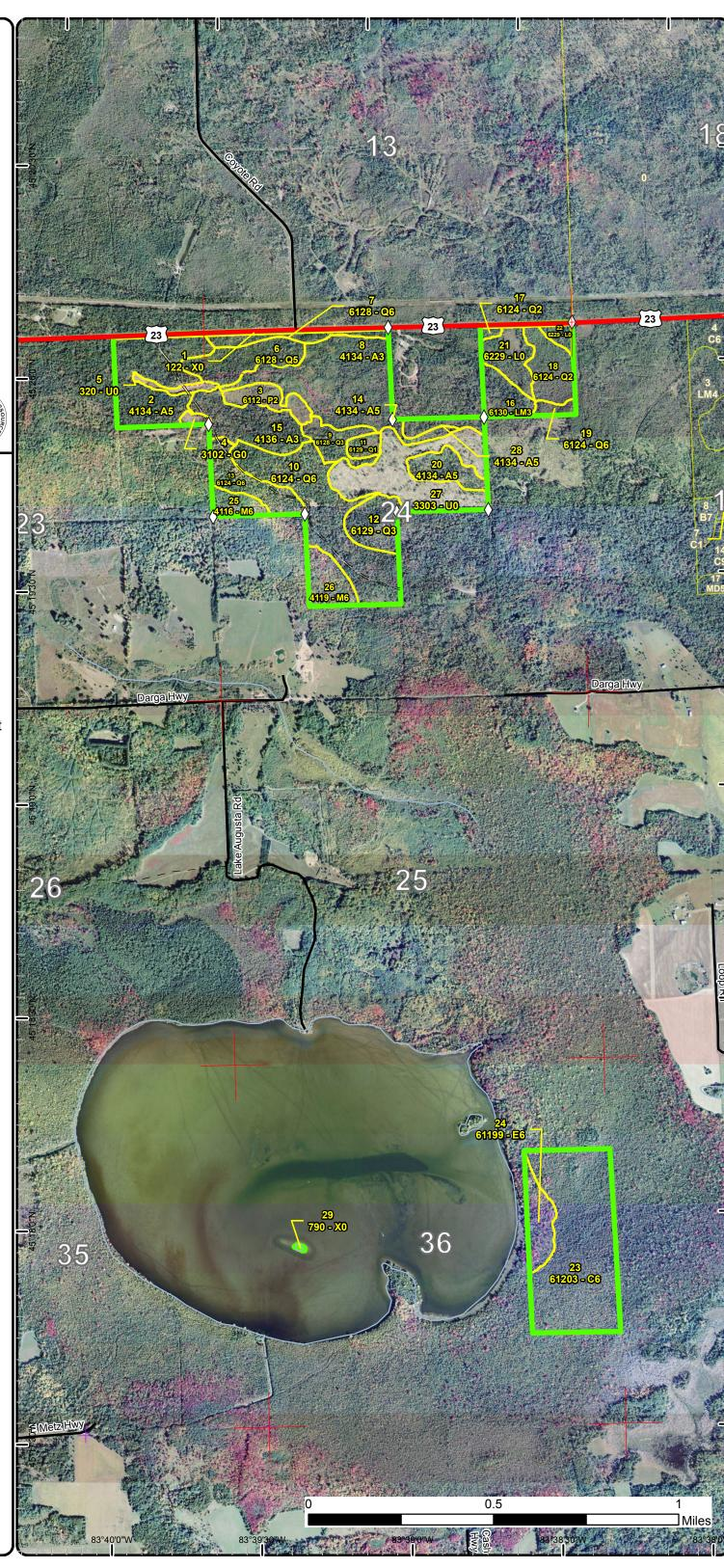
320 - Upland Shrub

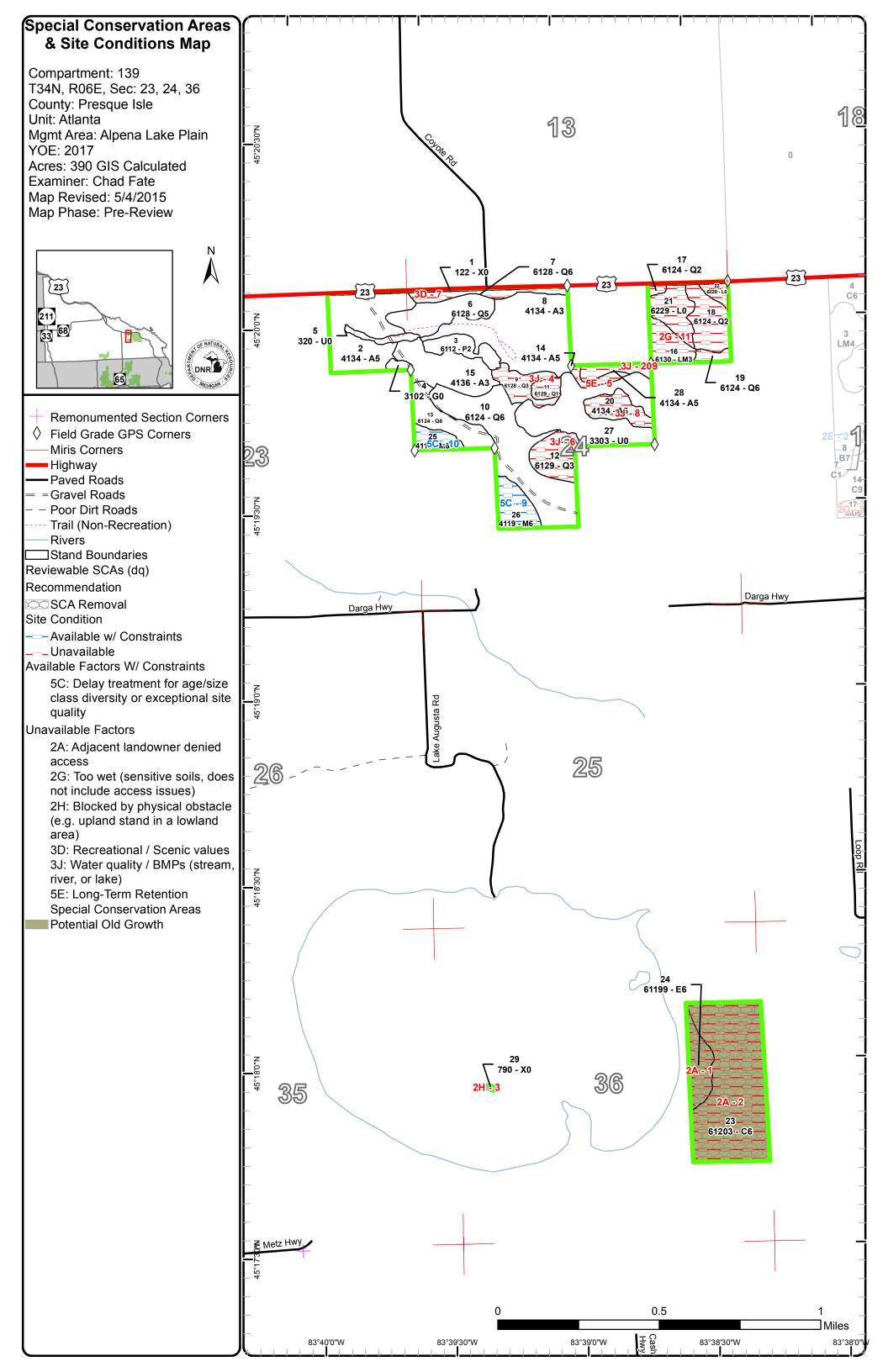
330 - Low Density Trees

622 - Lowland Shrub

790 - Other Bare/Sparsely

Vegetated





Atlanta Mgt. Unit

**Chad Fate: Examiner** 

Compartment 139 Year of Entry 2017



#### Age Class

	No.	A STATE OF THE PROPERTY OF THE	\$ / <u>\$</u>	\$\\\\\\\\\\\\\\\\\\\\\\\\\\\\\\\\\\\\\	\$ \ \ \ \ \ \ \ \ \ \ \ \ \ \ \ \ \ \ \	3 / 4	\$ 20,00	, % /%		\\\\\\\\\\\\\\\\\\\\\\\\\\\\\\\\\\\\\\	8, 8	\$ /8/	70,	8 <u>,</u> /4,	\$\$\\\ \\ \\ \\ \\ \\ \\ \\ \\ \\ \\ \\ \	\$ \ \ \ \ \ \ \ \ \ \ \ \ \ \ \ \ \ \ \	R. L. S.	Bx Jue	OB AND
Aspen	0	0	0	43	0	20	0	45	3	0	0	0	0	0	0	0	0	0	111
Bare/Sparsely Vegetated	0	0	0	0	0	0	0	0	0	0	0	0	0	0	0	0	0	0	0
Cedar	0	0	0	0	0	0	0	0	0	0	0	64	0	0	0	0	0	0	64
Herbaceous Openland	1	0	0	0	0	0	0	0	0	0	0	0	0	0	0	0	0	0	1
Low-Density Trees	35	0	0	0	0	0	0	0	0	0	0	0	0	0	0	0	0	0	35
Lowland Aspen/Balsam Poplar	0	0	0	8	0	0	0	0	0	0	0	0	0	0	0	0	0	0	8
Lowland Conifers	0	0	0	0	0	0	21	57	29	0	9	0	0	0	0	0	0	0	116
Lowland Deciduous	0	0	0	0	0	0	0	0	0	0	10	0	0	0	0	0	0	0	10
Lowland Mixed Forest	0	0	0	0	0	9	0	0	0	0	0	0	0	0	0	0	0	0	9
Lowland Shrub	13	0	0	0	0	0	0	0	0	0	0	0	0	0	0	0	0	0	13
Northern Hardwood	0	0	0	0	0	0	0	16	0	0	0	0	0	0	0	0	0	0	16
Upland Shrub	3	0	0	0	0	0	0	0	0	0	0	0	0	0	0	0	0	0	3
Urban	5	0	0	0	0	0	0	0	0	0	0	0	0	0	0	0	0	0	5
Total	57	0	0	51	0	29	21	118	32	0	19	64	0	0	0	0	0	0	391



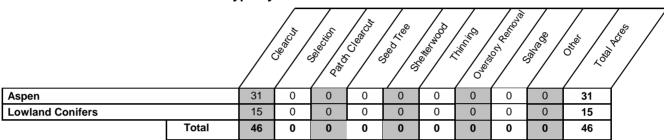
#### **Report 2 – Treatment Summary**

# Atlanta Mgt. Unit Year of Entry: 2017

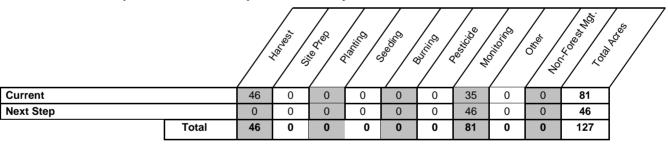
Acres of Harvest

Commercial Harvest - 0 Harvests with Site Condition - 0 Next Step Harvest - 0 Habitat Cut - 35

#### **Cover Type by Harvest Method**



#### **Proposed and Next Step Treatments by Harvest Method**



Compartment 139

**Total Compartment Acres: 390** 

Atlanta Mgt. Unit

Report 4 -- Treatments

Compartment: 139 Year of Entry: 2017

а **Treatment** Acres Stand Size Stand BA **Treatment Treatment Cover Type** Age **Approval** n Objective Name CoverType Density Age Range Type Method Structure **Status** d 2 54139002-Cut 30.8 4134 - Aspen, Poletimber 61 51-80 Clearcut with 4136 - Aspen, Harvest Even-Aged Proposal Spruce/Fir Medium Retention Mixed Conifer

**Habitat Cut: No Site Condition:** 

Prescription Clearcut, cut all trees 2" DBH or larger. Use grouse log specs. Focus 3-10% retention islands on north end of the stand along M-23.

Specs:

s

t

Next Step Treatments:

Acceptable At least a medium stocked stand of aspen with mixed lowland conifers. Poor site quality and very rocky soils.

Regen:

Other Old next step comments:

Comment:

**Proposed Start Date:** 10/1 /2016

54139006-Cut 15.4 6128 - Lowland Poletimber 78 51-80 Harvest Clearcut with 6128 - Lowland Even-Aged Proposal Retention Coniferous,

Coniferous, Mixed Medium Deciduous

Mixed

Deciduous

**Habitat Cut: No Site Condition:** 

Prescription clearcut, leave 3-10% retention in 1 island. cut all trees 2" DBH and larger.

Specs:

Next Step

**Treatments:** 

Acceptable medium to well stocked stand of lowland conifers and mixed deciduous including balsam fir, black spruce, cedar, aspen, and birch.

Regen:

Other Old next step comments:

Comment:

**Proposed Start Date:** 10/1 /2016

54139027-Natural Regen 34.6 3303 - Mixed Low Nonstocked 0 Unspec Monitoring 413 - Aspen Even-Aged Proposal

**Monitor** 

**Density Trees** ified (Re-Inventory)

**Habitat Cut: Yes Site Condition:** 

Prescription Check regen in 2019

Specs:

Next Step

**Treatments:** 

Acceptable Aspen with mixed deciduous and a mix of spruce/fir

Regen:

Other Sale was cut in 2014 # 54-071-11-01, regen was short and scattered during 2015 inventory. recheck in 4 years. Old next step comments:

Comment:

**Proposed Start Date:** 10/1 /2018

**Total Treatment** 

80.7 **Acreage Proposed:** 

Atlanta Mgt. Unit Chad Fate : Examiner Compartment: 139
Year of Entry: 2017

#### **Dominant Site Conditions**

	2G	2H	3D	3J	5C	5E
Aspen			0	14		3
Bare/Sparsely Vegetated		0				
Cedar						
Herbaceous Openland						
Low-Density Trees				0		
Lowland Aspen/Balsam Poplar						
Lowland Conifers	16		6	23		
Lowland Deciduous						
Lowland Mixed Forest	9					
Lowland Shrub	13					
Northern Hardwood					16	
Upland Shrub						
Urban			2			
Total Forested Acres	38	0	8	37	16	3
Relative Percent						-

\*Due to limitations in the current Site Conditions Analysis tool, all nonforested acres are considered available. Future development will enable analysis of nonforested types.

	Dominant Site Cond Availability	Dominant Site Condition	Acres	Other Site Condition	Other Site Condition	Other Site Condition	Other Site Condition	
1	Unavailable	2A: Adjacent landowner denied access			Unspecified	Unspecified	Unspecified	
C	Comments:							
2	Unavailable	2A: Adjacent landowner denied access	64	2B: Unknown if access through adjacent landowner(s) is possible	Unspecified	Unspecified	Unspecified	
C	Comments:							

# Report 5 – Site Conditions

Atlanta Mgt. Unit Chad Fate : Examiner Compartment: 139 Year of Entry: 2017

3	Unavailable	2H: Blocked by physical obstacle (e.g. upland stand in a lowland area)	0	2A: Adjacent landowner denied access	2B: Unknown if access through adjacent landowner(s) is possible	3J: Water quality / BMPs (stream, river, or lake)	4A: No Markets Available for these Forest Products
	Comments:						
4	Unavailable	3J: Water quality / BMPs (stream, river, or lake)	12	2G: Too wet (sensitive soils, does not include access issues)	Unspecified	Unspecified	Unspecified
	Comments:						
5	Unavailable	5E: Long-Term Retention	3	Unspecified	Unspecified	Unspecified	Unspecified
	Comments:						
6	Unavailable	3J: Water quality / BMPs (stream, river, or lake)	12	2G: Too wet (sensitive soils, does not include access issues)	Unspecified	Unspecified	Unspecified
	Comments:						
7	Unavailable	3D: Recreational / Scenic values	8	Unspecified	Unspecified	Unspecified	Unspecified
	Comments:						
8	Unavailable	3J: Water quality / BMPs (stream, river, or lake)	9	Unspecified	Unspecified	Unspecified	Unspecified
	Comments: vernal ponds						

Atlanta Mgt. Unit Chad Fate : Examiner Compartment: 139 Year of Entry: 2017

9	Available	5C: Delay treatment for age/size class diversity or exceptional site quality	10	Unspecified	Unspecified	Unspecified	Unspecified
С	comments:						
10	Available	5C: Delay treatment for age/size class diversity or exceptional site quality	6	Unspecified	Unspecified	Unspecified	Unspecified
С	comments:						
11	Unavailable	2G: Too wet (sensitive soils, does not include access issues)	38	3J: Water quality / BMPs (stream, river, or lake)	Unspecified	Unspecified	Unspecified
С	comments:						
209	Unavailable	3J: Water quality / BMPs	5	Unspecified	Unspecified	Unspecified	Unspecified
		(stream, river, or lake)					

Mgt. Unit

Compartment: #Type! Year of Entry:



#### Report 6 - PROPOSED SPECIAL CONSERVATION AREA\* (SCA) DETAILS

\* This is a partial list of SCAs for this compartment. Not included are those areas identified under other Department initiatives (Natural Rivers, Deer Wintering Areas, etc.). Those will be identified in separate, future map and report products.

SCA Name	SCA Category	Detail Type	Recommendation	Acres
Comments				

Mgt. Unit Compartment:
Year of Entry

## Report 7 – EXISTING SPECIAL CONSERVATION AREA DETAILS



\* This is a list of SCA's for this compartment along with a 1/4 mile buffer surrounding the compartment. Refer to the Special Conservation Area Map for locations of the below listed Conservation Areas.

Conservation Type Description
Area

ERA = Ecological Reference Area

HCVA = High Conservation Value Area

SCA = Special Conservation Area

S t	Atlanta	Mgt. Unit		Report 8	- Forested	Stands Compartment: 139 Year of Entry: 2017
a n d	Level 4 Cover Type	Size Density	Acres	Stand Age	BA Range	General Comments:
2	4134 - Aspen, Spruce/Fir	Poletimber Medium	30.8	61	51-80	very rocky, thick lowland conifer understory.
3	6112 - Lowland Aspen	Sapling Medium	7.7	28	Immature	lowland but only wet seasonally. very rocky
6	6128 - Lowland Coniferous, Mixed Deciduous	Poletimber Medium	15.4	78	51-80	rocky poor soils mostly lowland conifer in the understory, slow growing.
7	6128 - Lowland Coniferous, Mixed Deciduous	Poletimber Well	6.3	92	Unspecified	Very Rocky lowland and upland areas. Stand is a visual corridor along US-23.
8	4134 - Aspen, Spruce/Fir	Sapling Well	42.7	28	Immature	Some open rocky areas. The northern portion of the stand is thicker with conifer cover. Few lower areas and dry knolls.
9	6128 - Lowland Coniferous, Mixed Deciduous	Sapling Well	8.3	54	81-110	poor quality, rocky, slow growing.
10	6124 - Lowland Spruce- Fir	Poletimber Well	42.4	63	Unspecified	Very mixed stand. some areas of dead ash. very rocky in places. Look at possibility of cutting in 2027 YOE
11	6129 - Mixed Coniferous Lowland Forest	Sapling Poor	3.3	69	Unspecified	Very wet, standing water. scattered low density trees and shrubs.
12	6129 - Mixed Coniferous Lowland Forest	Sapling Well	11.7	61	Unspecified	wet and rocky. scattered dead ash.
13	6124 - Lowland Spruce- Fir	Poletimber Well	12.9	56	Unspecified	consider cutting in 10 years.
14	4134 - Aspen, Spruce/Fir	Poletimber Medium	2.9	77	51-80	Originally part of the parent stand 27 which was cut in 2014. Long Term Retention. Low spots w/ standing water, rocky soil.
15	4136 - Aspen, Mixed Conifer	Sapling Well	20.0	47	Unspecified	very rocky soil. some open areas. North and East edges have more lowland conifer
16	6130 - Fir, Aspen, Maple	Sapling Well	8.6	47	Unspecified	wet and rocky, tag alder on the north end.
17	6124 - Lowland Spruce- Fir	Sapling Medium	0.9	72	1-50	Along M-23. wet access. Slow growing trees.
18	6124 - Lowland Spruce- Fir	Sapling Medium	13.0	72	Unspecified	low with some tag alder. trees are slow growing.
19	6124 - Lowland Spruce- Fir	Poletimber Well	2.5	90	Unspecified	very wet, no access.
20	4134 - Aspen, Spruce/Fir	Poletimber Medium	9.1	68	Unspecified	wet with vernal ponds, rocky and some upland areas.

S t	Atlanta	Atlanta Mgt. Unit				Stands Compartment: 139 Year of Entry: 2017
a n d	Level 4 Cover Type	Size Density	Acres	Stand Age	BA Range	General Comments:
23	61203 - Cedar (OI)	Poletimber Well	64.3	101	111-140	OPIC - FMD: SCA. OLD GROWTH POTENTIAL-BOBCAT, BEAR, EAGLE POSSIBLE-CEDAR REGEN COMMON. NO LEGAL ACCESS.  Look at disposing this parcel.
24	61199 - Lowland Hardwood (OI)	Poletimber Well	10.1	91	51-80	OPIC - FMD: SCA. POTENTIAL OLD GROWTH-BOBCAT & LOON POSSIBLE. NO LEGAL ACCESS.  Look at disposal of this parcel
25	4116 - Mixed N. Hardwood - Aspen	Poletimber Well	5.6	66	81-110	Stand was prescribed last entry but a variance was granted due to small size trees. Tree sizes are still small and BA is low in most places except where aspen is present. Stand is on alvar and not ready to be thinned. Look at possibly thinning next entry.
26	4119 - Mixed Northern Hardwoods	Poletimber Well	10.0	64	51-80	Stand was prescribed last entry but a variance was granted due to small size trees. Tree sizes are still small and BA is low in most places except where aspen is present. Stand is on alvar and not ready to be thinned. BBD scale is present on all Beech trees.
28	4134 - Aspen, Spruce/Fir	Poletimber Medium	4.9	68	Unspecified	upland with lots of low areas and vernal ponds. Rocky.

Compartment: 139 Year of Entry: 2017



Stand	Cover Type	Acres	Managed Site	General Comments:
1	122 - Road/Parking Lot	4.5	No	OPIC - FMD: ON US 23 LEAVE FOREVER. ROCKY.
4	3102 - Grass	1.5	No	OPIC - FMD: OLD BORROW PIT, VERY ROCKY, SOME CONIFER SEEDLINGS
5	320 - Upland Shrub	2.7	No	OPIC - FMD: OLD PIT MAINTAIN AS U OR G
21	6229 - Mixed lowland shrub	10.6	No	
22	6229 - Mixed lowland shrub	2.7	No	
27	3303 - Mixed Low Density Trees	34.6		Stand was cut in 2014.
29	790 - Other Bare/Sparsely Vegetate	0.2	No	Island in Lake Augusta. consider disposal. No legal access.