

Compartment Review Presentation

Grayling Forest Management Unit

Compartment 72232
Entry Year 2017
Acreage: 1,405
County Crawford

Management Area: Kirtland's Warbler

Revision Date: 2015-09-01 Stand Examiner: Paul Roell

Legal Description:

T25N, R3W, Sections 1, 2 and 12

Identified Planning Goals:

Maintain forest health, productivity, sustainability, species diversification and structural diversity of the resources while providing for multiple uses of the land., species diversity, and visual management.

Soil and topography:

Topography is generally flat and consists primarily of Grayling sands.

Ownership Patterns, Development, and Land Use in and Around the Compartment:

Small private tracts are present throughout the compartment. There is a State Forest Camp Ground in section one along with a 40 acre parcel of US Fish and Wildlife. Jelly Stone park, mostly an RV park is just north of the compartment along 4-mile road.

Unique Natural Features:

Kirtlands Warbler and Henry's elfin

Archeological, Historical, and Cultural Features:

There are no know features within this compartment.

Special Management Designations or Considerations:

Pere Cheney Kirtlands Warbler Management Unit.

Watershed and Fisheries Considerations:

Fisheries Concerns. There are no water bodies in this compartment. Fisheries have no concerns at this time.

Wildlife Habitat Considerations:

Pere Cheney Kirtlands Warbler Management Unit

Mineral Resource and Development Concerns and/or Restrictions

Surface sediments consist of ice-contact and glacial outwash sand and gravel and postglacial alluvium. The glacial drift thickness varies between 400 and 600 feet. Beneath the glacial drift is the Michigan Formation. The Michigan is quarried for gypsum elsewhere in the state. A State gravel pit is located in Section 16 (7 Mile Pit, formerly leased to County Road Commission), and potential is good on the upland areas. The nearest hydrocarbon production is Beaver Creek Field, located two miles to the southwest. The field has produced over 21 MBO from various zones of the Devonian Detroit River Group and over 5 Bcf gas from the Ordovician Prairie du Chien. There is active oil and gas leasing in the immediate surrounding area, and there is a pending Surface Use Lease in the NW½ of Section 2.

Vehicle Access:

Vehicle access throughout the compartment is good. 4- Mile, Staley Lake, and Pere Cheney roads are all paved county roads. Beasley and 5-mile road are maintained dirt roads. There are also numerous trail roads throughout the compartment some of which are starting to be over grown. All new roads created through management activities are to be closed upon completion. No existing roads have been identified for closure.

Survey Needs:

There is some survey work that will be required to verify some of the corners within section one.

Recreational Facilities and Opportunities:

The 4-Mile Trail Camp is a designated State Forest Campground located in section 1 and is primarily used by horse riding

groups. There also is the designated Michigan horse riding trail within the compartment. The snowmobile trail #489 uses the Lakehead Pipeline in section 2.

Fire Protection:

This compartment is a concern for potential large wildfires. This is due to the compartment having over 95% of the acreage in an upland conifer cover type. There is also a large amount of urban interface within and around the compartment. Equipment access is good throughout the compartment though sandy soils may pose some problems in off-road operations. There are no water points within the compartment or surrounding areas. There are old proposed fuel break plans for this compartment. One is along the Lakehead Pipeline in section 2 and the other is along the west boundary of this compartment. At this time no fuel breaks are in place. The Lakehead Pipeline in section 2 could pose a problem when plowing in a fire line.

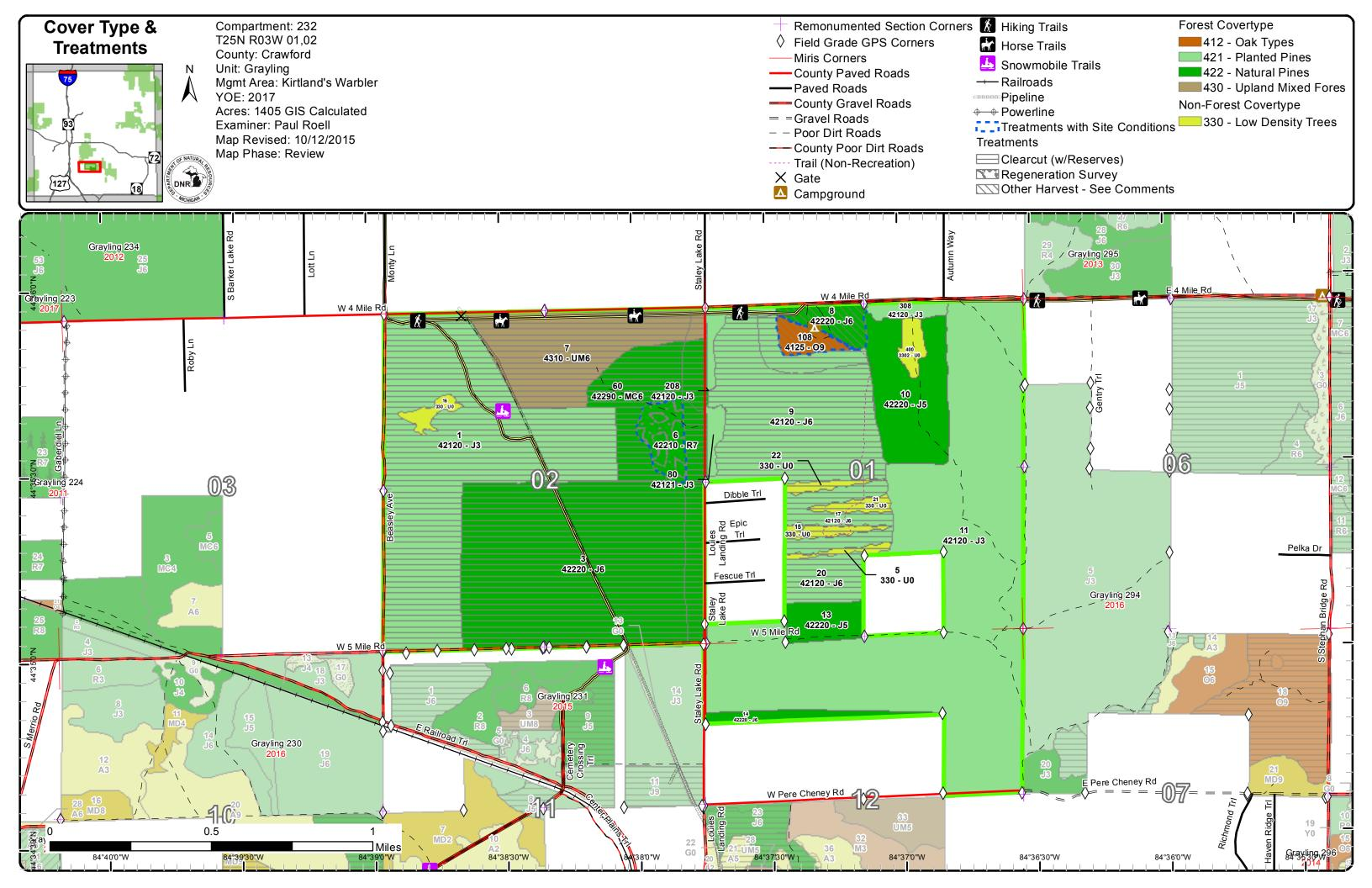
Additional Compartment Information:

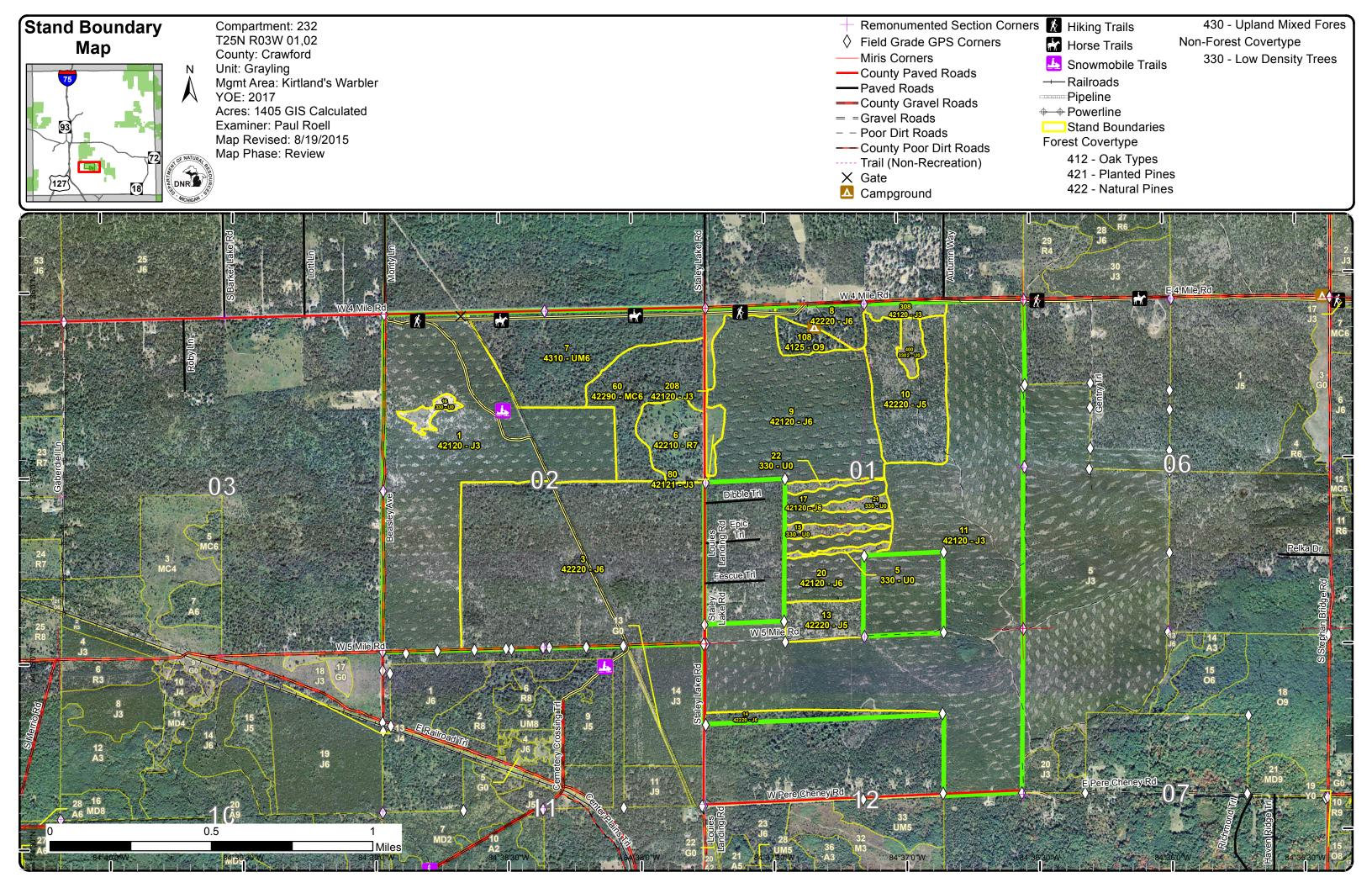
The following reports from the Inventory are attached:

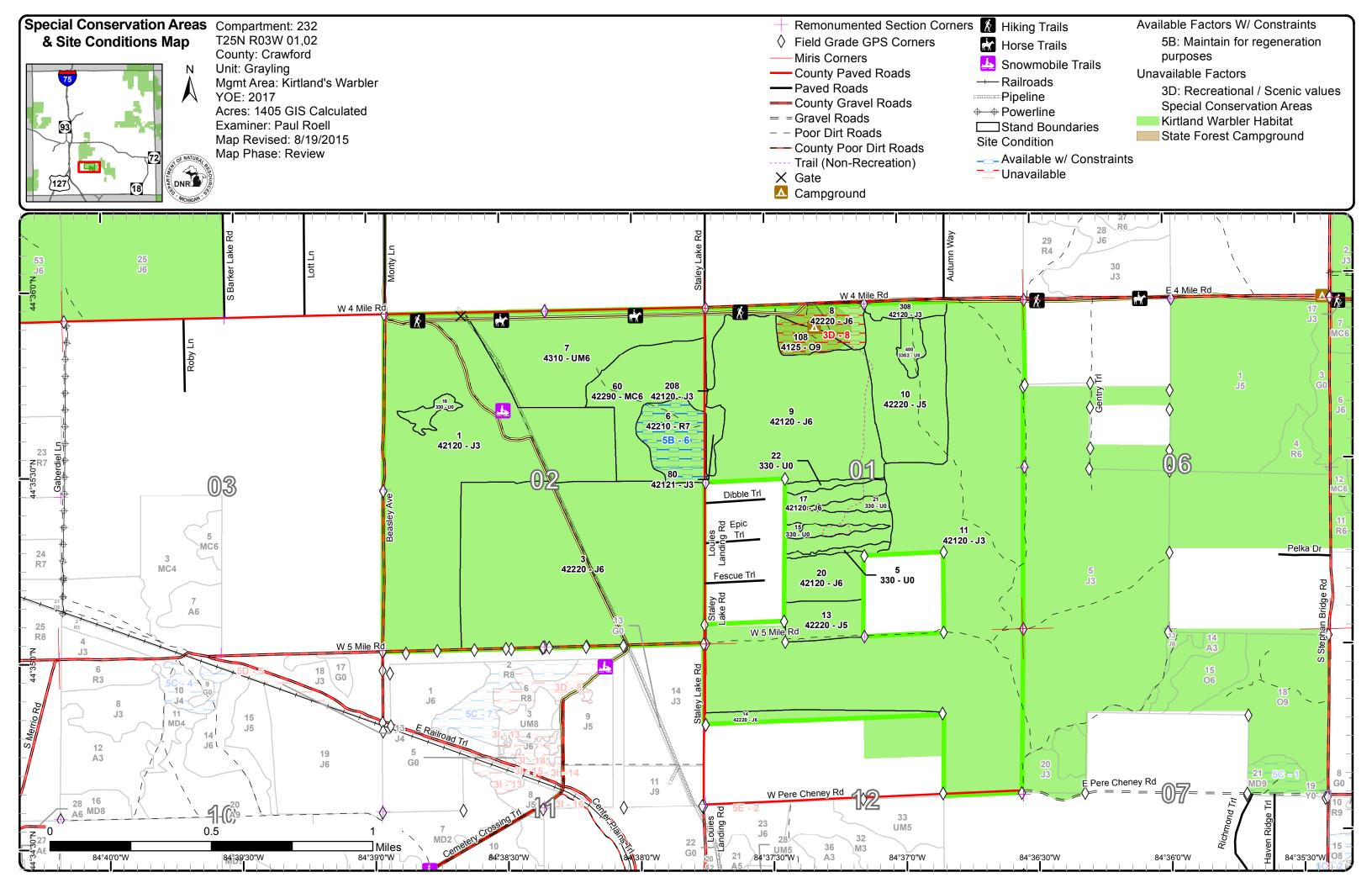
Total Acres by Cover Type and Age Class
Cover Type by Harvest Method
Proposed Treatments – No Limiting Factors
Proposed Treatments – With Limiting Factors
Stand Details (Forested and Nonforested)
Dedicated and Proposed Special Conservation Areas
Site Condition Details

The following information is displayed, where pertinent, on the attached compartment maps:

Base feature information, stand boundaries, cover types, and numbers Proposed treatments
Site condition boundaries
Details on the road access system







Grayling Mgt. Unit

Paul Roell : Examiner

Compartment 232 Year of Entry 2017



Age Class

	Age.	A STATE OF THE PROPERTY OF THE	\$ /s	01 / Q		3 / 6	\$ \ \ \ \ \ \ \ \ \ \ \ \ \ \ \ \ \ \ \	3/8		1º 6	8 8	8 /8	N / N	,	,		, LES , LES	3* Jug	Se Lo	,
Jack Pine	0	21	385	244	269	13	248	15	0	0	0	0	0	0	0	0	0	0	1195	ĺ
Low-Density Trees	32	0	0	0	0	0	0	0	0	0	0	0	0	0	0	0	0	0	32	
Natural Mixed Pines	0	0	0	0	0	0	0	54	0	0	0	0	0	0	0	0	0	0	54	
Oak	0	0	0	0	0	0	0	0	0	10	0	0	0	0	0	0	0	0	10	
Red Pine	0	0	0	0	0	0	0	0	0	29	0	0	0	0	0	0	0	0	29	
Upland Mixed Forest	0	0	0	0	0	0	0	0	0	86	0	0	0	0	0	0	0	0	86	ĺ
Total	32	21	385	244	269	13	248	69	0	125	0	0	0	0	0	0	0	0	1406	



Report 2 – Treatment Summary

Grayling Mgt. Unit Year of Entry: 2017

Acres of Harvest

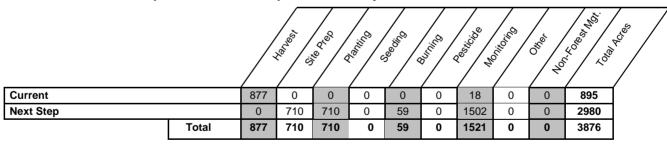
Compartment 232
Total Compartment Acres: 1,405

Commercial Harvest - 851 Harvests with Site Condition - 25 Next Step Harvest - 0 Habitat Cut - 0

Cover Type by Harvest Method

		/"		10 10 10 10 10 10 10 10 10 10 10 10 10 1	#DJ800 0		DOM SHOW	Original Solor	Key Con	80,000		Se /
Jack Pine		701	0	0	0	0	0	0	0	15	716	ĺ
Natural Mixed Pines		54	0	0	0	0	0	0	0	0	54	
Oak		0	0	0	0	0	0	0	0	10	10	
Red Pine		10	0	0	0	0	0	0	0	0	10	
Upland Mixed Forest		86	0	0	0	0	0	0	0	0	86	
	Total	851	0	0	0	0	0	0	0	25	877	

Proposed and Next Step Treatments by Method



Compartment: 232

Year of Entry: 2017

S t a

a n d	Treatment Name	Acres	Stand CoverType	Size Density	Stand Age	BA Range	Treatment Type	Treatment Method	Cover Type Objective	Age Structure	Approval Status
1	72232001-Cut	243.5	42120 - Planted	Sapling Well	25	Immatu re	Harvest	Clearcut with	4212 - Planted	Even-Aged	Proposal

Habitat Cut: No Site Condition:

<u>Prescription</u> Clear cut all trees inches and larger in diameter. Tops must be chipped to facilitate planting operations. Follow retention guidelines keeping <u>Specs:</u> retention to the minimum using simulated fire vortices.

Next Step SitePrep, Trenching; Planting, Initial Plant; Monitoring, Artificial Regen(1yr); Monitoring, Artificial Regen(3yr)

Treatments:

Acceptable A fully stocked stand of jack pine which meets KW management goals.

Regen:

Other There is a snowmobile trail which is on a gas pipeline. Both of which will need to be signed and protected during harvesting operations. If the Comment: harvest is done during the winter logging operations must be kept of off the trail. Two landings should probably be established either way to avoid

conflicts with the utility company Old next step comments:

Proposed Start Date: 10/1 /2016

42220 - Natural Poletimber 55 310 -Proposal 3 72232003-12-19.8 Unspec Harvest Clearcut Well ified Herbaceous New Jack Pine Openland

Habitat Cut: No Site Condition:

<u>Prescription</u> Clear cut all trees. Chip tops and low stumps to produce a fuel break.

Specs:

Next Step Treatments:

Acceptable Fuel Break

Regen:

Other Old next step comments:

Comment:

Proposed Start Date: 10/1 /2016

3 72232003-Cut 227.6 42220 - Natural Poletimber 55 Unspec Harvest Clearcut with 42120 - Planted Even-Aged Proposal Jack Pine Well ified Retention Jack Pine

Habitat Cut: No Site Condition:

<u>Prescription</u> Clear cut all trees inches and larger in diameter. Tops must be chipped to facilitate planting operations. Follow retention guidelines keeping <u>Specs:</u> retention to the minimum using simulated fire vortices.

specs. retention to the minimum using simulated life vortices.

Next Step Planting, Initial Plant; SitePrep, Trenching; Monitoring, Artificial Regen(1yr); Monitoring, Artificial Regen(3yr)

Treatments:

Acceptable A fully stocked stand of jack pine which meets KW management goals.

Regen:

Other There is a snowmobile trail which is on a gas pipeline. Both of which will need to be signed and protected during harvesting operations. If the Comment: harvest is done during the winter logging operations must be kept of off the trail. Two landings should probably be established either way to avoid

conflicts with the utility company. Old next step comments:

Proposed Start Date: 10/1 /2021

6 72232006-Cut 10.3 42210 - Natural Sawtimber 87 1-50 Harvest Clearcut 310 - Proposal Red Pine Poor Herbaceous Openland

Habitat Cut: No Site Condition:

<u>Prescription</u> Clear cut all trees. Chip tops and low stumps to produce a fuel break.

Specs:

Next Step Treatments:

Acceptable Fuel break.

Regen: Other

Old next step comments:

Comment:

Proposed Start Date: 10/1 /2016

Report 4 -- Treatments

Compartment: 232

Year of Entry: 2017

t a n d	Treatment Name	Acres	Stand CoverType	Size Density	Stand Age	BA Range	Treatment Type	Treatment Method	Cover Type Objective	Age Structure	Approval Status
6	72232006- Monitor	18.4	42210 - Natural Red Pine	Sawtimber Poor	87	1-50	Monitoring	Natural Regen (Intermediate)	42260 - Natural Pine, Mixed Deciduous	Two-Aged	Proposal

Habitat Cut: No Site Condition: Shelterwood/Seed Source

Prescription The stand needs more time to regenerate. There is currently some red and white pine starting to seed in and a more significant component of Specs: jack pine. Re-evaluate the stand in 3 years if the current species composition doesn't meet minimum stocking remove the overstory and trench

Next Step Treatments:

Acceptable jack pine, red pine, and white pine that meets minimum stocking requirements.

Regen:

Other Old next step comments:

Comment:

Proposed Start Date: 10/1 /2016

72232007-14-3.3 4310 - Pine, Oak Poletimber 111-Harvest Clearcut 310 -Proposal New Mix Well 140 Herbaceous Openland

Habitat Cut: No Site Condition:

Prescription Harvest all trees. Low stumps and chip all tops. Protect the horse trail. Leave all trees with blue paint which are the trail markers.

Specs:

Next Step Treatments:

Acceptable Fuel break.

Regen:

The horse trail should be signed and protected throughout the harvesting operation. Old next step comments: <u>Other</u>

Comment:

Proposed Start Date: 10/1 /2016

72232007-Cut 83.0 4310 - Pine, Oak Poletimber 87 4319 - Mixed 111-Harvest Clearcut with Even-Aged Proposal Mix Well 140 Retention **Upland Forest**

Habitat Cut: No Site Condition:

Prescription Harvest all trees two inches and greater in diameter. Leave tree mark the large diameter red and white pine legacy trees. Focus some retention Specs: islands along the horse trail try to include white oak in those areas. Also leave all trees with blue paint which are the trail markers. Winter harvest

only to minimize the conflict with trail users.

Next Step

Treatments:

Acceptable A fully stocked stand of oak, aspen, red maple, red pine, white pine and jack pine.

Regen: Other

The horse trail should be signed and protected throughout the harvesting operation. Old next step comments:

Comment:

Proposed Start Date: 10/1 /2016

72232008-Cut 15.1 42220 - Natural Poletimber 67 Unspec Harvest Other - Specify 4191 - Mixed Uneven-Proposal Jack Pine Well ified Upland Aged

Deciduous with

Conifer

Habitat Cut: No Site Condition: Recreational/Scenic

Prescription Cut all jack pine, cut all trees that are identified as hazard trees. Require all tops to be chipped and all stumps to be 6 inches or less. Sell as a Specs:

Negotiated timber sale to be cut during October-March.

Next Step

Treatments:

Acceptable

Regen:

Old next step comments:

Comment:

Other

Proposed Start Date: 10/1 /2016

Regen:

Old next step comments: Other

Comment:

Proposed Start Date: 10/1 /2021

20 72232020-Cut 42120 - Planted 33 4212 - Planted 22.6 Poletimber Unspec Harvest Clearcut with Even-Aged Proposal Jack Pine Well Jack Pine

ified

Retention

Site Condition: **Habitat Cut: No**

Prescription Clear cut all trees inches and larger in diameter. Tops must be chipped to facilitate planting operations. Follow retention guidelines implement Specs:

retention to simulate fire vortices.

Next Step SitePrep, Trenching; Monitoring, Artificial Regen(1yr); Monitoring, Artificial Regen(3yr); Planting, Initial Plant

Treatments:

Acceptable A fully stocked stand of jack pine to meet KW management goals

Regen:

Other Old next step comments:

Comment:

Proposed Start Date: 10/1 /2021

Grayling Mgt. Unit Report 4 -- Treatments Compartment: 232 s Year of Entry: 2017 t а **Treatment** Acres Stand Size Stand BA **Treatment Treatment Cover Type Approval** Age n Method Name CoverType Density Age Range Type Objective Structure **Status** d 60 72232060-13-10.0 42290 - Natural Poletimber 61 81-110 Clearcut 310 -Proposal Harvest Mixed Pine Well Herbaceous New Openland **Habitat Cut: No Site Condition:** Prescription Cut all trees. Chip tops and low stumps. Specs: Next Step Treatments: Acceptable Fuel break. Regen: Other Old next step comments: Comment: **Proposed Start Date:** 10/1 /2016 42290 - Natural Poletimber 61 4212 - Planted 72232060-Cut 44.0 81-110 Clearcut with Even-Aged Proposal Harvest Mixed Pine Well Retention Jack Pine **Habitat Cut: No Site Condition:** Prescription Cut all 2 inches and greater in diameter. Chip tops to facilitate planting operations. Access the stand through stand 6. Follow retention guidelines Specs: implement retention to simulate fire vortices. Next Step Planting, Initial Plant; SitePrep, Trenching; Monitoring, Artificial Regen(1yr); Monitoring, Artificial Regen(3yr) Treatments: Acceptable A fully stocked stand that meets KW management requirements. Regen: Other Old next step comments: Comment: **Proposed Start Date:** 10/1 /2021 108 72232108-Cut 10.2 4125 - Black, N. Pin Sawtimber 89 4191 - Mixed 1-50 Harvest Other - Specify Uneven-Proposal

Habitat Cut: No Site Condition: Recreational/Scenic

Oak

Well

Prescription Cut all jack pine, cut all trees that are identified as hazard trees. Require all tops to be chipped and all stumps to be 6 inches or less. Sell as a Specs:

Upland

Deciduous with Conifer

Aged

Negotiated timber sale to be cut during October-March.

Next Step Treatments:

Acceptable Regen:

Other Old next step comments:

Comment:

Proposed Start Date: 10/1 /2016

Total Treatment 895.2 **Acreage Proposed:**

Report 5 – Site Conditions

Grayling Mgt. Unit

Paul Roell: Examiner

Year of Entry: 2017

Compartment: 232

Availa	ability for	Managemer	nt				
Total	Acres	Acres Avail	Acres		Dominar	nt Site	Conditions
Acres	Available	With Condition	Not Available		5B	3D	
1194	1179	0	15	Jack Pine		15	
32	32	0	0	Low-Density Trees			
54	54	0	0	Natural Mixed Pines			
10	0	0	10	Oak		10	
29	10	19	0	Red Pine	19		
86	86	0	0	Upland Mixed Forest			
1,405	1,361	19	25	Total Forested Acres	19	25	
	97%	1%	2%	Relative Percent			

^{*}Due to limitations in the current Site Conditions Analysis tool, all nonforested acres are considered available. Future development will enable analysis of nonforested types.

Site No.	Dominant Site Cond Availability	Dominant Site Condition	Acres	Other Site Condition	Other Site Condition	Other Site Condition	Other Site Condition
6	Available	5B: Maintain for regeneration purposes	19	Unspecified	Unspecified	Unspecified	Unspecified
	Comments:						
8	Unavailable	3D: Recreational / Scenic values	25	Unspecified	Unspecified	Unspecified	Unspecified
(Comments:						

Mgt. Unit

Compartment: #Type! Year of Entry:

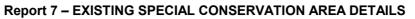


Report 6 - PROPOSED SPECIAL CONSERVATION AREA* (SCA) DETAILS

* This is a partial list of SCAs for this compartment. Not included are those areas identified under other Department initiatives (Natural Rivers, Deer Wintering Areas, etc.). Those will be identified in separate, future map and report products.

SCA Name	SCA Category	Detail Type	Recommendation	Acres
Comments				

Grayling Mgt. Unit Compartment: 232
Year of Entry 2017





* This is a list of SCA's for this compartment along with a 1/4 mile buffer surrounding the compartment. Refer to the Special Conservation Area Map for locations of the below listed Conservation Areas.

Conservation Area	on Type	Description	ERA = Ecological Reference Area HCVA = High Conservation Value Area SCA = Special Conservation Area
HCVA	Designated Critical Habitat	Critical habitat areas are established via a consultative and coop U.S. Fish and Wildlife service for the recovery of threatened and 365, Endangered Species Protection, of the Natural Resources at PA 451, and the Federal Endangered Species Act of 1973. This species plans in various stages of review. As of now only two ex Plover Habitat.	endangered species, as governed by Part and Environmental Protection Act, 1994 is an active program, with proposed
ERA	Ecological Reference Areas	Ecological Reference Areas (ERAs) are high quality examples of identified as Element Occurrences (EOs) by the Michigan Natura context of their natural community classification system. Element (Excellent) or B (Good) and a Global (G) or State (S) element (ra threatened (2), or rare (3) serve as an initial base of ERAs. They the State. The system is comprised of individual or associations of managed for restoration and maintenance of natural ecological p submit recommendations for lands as ERAs using the DNR Constitutions.	I Features Inventory (MNFI) within the Occurrences with viability ranks of A rity) ranking of endangered (1), may be located upon any ownership in of natural community types that are rocesses and values. The public may

S	Graylin	g Mgt. Unit		Report 8	- Forested	Stands Compartment: 232 Year of Entry: 2017
t a n d	Level 4 Cover Type	Size Density	Acres	Stand Age	BA Range	General Comments:
1	42120 - Planted Jack Pine	Sapling Well	243.5	25	Immature	J3 with a few pockets of J5 along Beasley Road. Snowmobile and horse trail run through the stand.
						KIRTLAND WARBLER AREA BLOCK 2 CLEAR CUT 1988 REPLANTED 1990, ORIGINAL YOE 1987(old comment). "SCA- Pere Cheney Kirtland Warbler"
3	42220 - Natural Jack Pine	Poletimber Well	247.9	55	Unspecified	70-80 yr old scattered red and jack pine with 50-55 year old jack underneath. Scattered "supercanopy" red and white pine. There are areas with traces of aspen. Some areas of non-merchantable thick "dog hair" jack pine. Stand is in KW block "SCA-Pere Cheney Kirtland Warbler".
6	42210 - Natural Red Pine	Sawtimber Poor	28.8	87	1-50	Sale # 720370701 "Senga Na Lenga JP" Harvested 2009/10. Nice red pine stand mixed with some jack pine and oak. Jack pine is starting to seed in from the 2009/10 harvest. OIPC comments say if enough natural regeneration isn't present, plant stand with a mix of red pine and jack pine.
7	4310 - Pine, Oak Mix	Poletimber Well	86.3	87	111-140	The horse trail runs through this stand.
8	42220 - Natural Jack Pine	Poletimber Well	15.1	67	Unspecified	Horse trail camp within stand. "SCA-Pere Cheney Kirtland Warbler"
9	42120 - Planted Jack Pine	Poletimber Well	139.5	33	Unspecified	KIRTLAND'S WARBLER MANAGEMENT UNIT. BLOCK 1 OF PERE CHENEY, COMP 1. ORIGINAL YOE 1977 REPLANTED 1982. "SCA-Pere Cheney Kirtland Warbler". Stand is really borderline between a J3 and a J6.
10	42220 - Natural Jack Pine	Poletimber Medium	59.3	31	1-50	Jack pine stand with a few clumps of trees that reach small pole size. Stand was harvested in 1984 all trees 4" and up were cut. "SCA-Pere Cheney Kirtland Warbler"
11	42120 - Planted Jack Pine	Sapling Well	384.6	17	Immature	Part of the "SCA-Pere Cheney Kirtland Warbler". There is a small area were a fire burned into this stand from the private land to the south which also had a access to the fire created through this stand.
13	42220 - Natural Jack Pine	Poletimber Medium	18.6	32	Immature	STAND WITHIN K.W.BLOCK Natural stand? Mostly open grown wolfy jack pine. Some in clumps. Some open areas. "SCA-Pere Cheney Kirtland Warbler"
14	42220 - Natural Jack Pine	Poletimber Well	12.9	45	51-80	The corners that were found should be verified, they were just rerod with no cap. This stand should be treated when the adjacent stand is set up for the next KW cut. Part of the. "SCA-Pere Cheney Kirtland Warbler". There is a small area were a fire burned into this stand from the private.
17	42120 - Planted Jack Pine	Poletimber Well	28.5	33	Unspecified	KIRTLAND'S WARBLER MANAGEMENT UNIT.BLOCK 1 OF PERE CHENEY, COMP 1. ORIGINAL YOE 1977 REPLANTED 1982. Strips of planted Jack Pine. "SCA-Pere Cheney Kirtland Warbler". Stand is really borderline between a J3 and a J6.

S t	Grayling	Mgt. Unit		Report 8	- Forested	Stands Compartment: 232 Year of Entry: 2017
a n d	Level 4 Cover Type	Size Density	Acres	Stand Age	BA Range	General Comments:
20	42120 - Planted Jack Pine	Poletimber Well	22.6	33	Unspecified	KIRTLAND'S WARBLER MANAGEMENT UNIT. BLOCK 1 OF PERE CHENEY, COMP 1. ORIGINAL YOE 1977 REPLANTED 1982. "SCA-Pere Cheney Kirtland Warbler". Stand is really borderline between a J3 and a J6.
60	42290 - Natural Mixed Pine	Poletimber Well	54.0	61	81-110	There is more red pine and oak in the northern part of the stand, some big red pine. Stand appears to have two different age classes on for red pine and one for jack pine.
80	42121 - Planted Jack Pine, Mixed Deciduous	Sapling Well	5.7	5	Immature	Sale # 720370701 "Senga Na Lenga JP" Harvested 2009/10. Buffer when stand 9 is eventually cut. "SCA-Pere Cheney Kirtland Warbler"
108	4125 - Black, N. Pin Oak	Sawtimber Well	10.3	89	1-50	Stand contains horse trail camp. There are a couple white and red pine in the stand. "SCA-Pere Cheney Kirtland Warbler"
208	42120 - Planted Jack Pine	Sapling Well	8.2	5	Immature	OPIC - FMD: Sale # 720370701 "Senga Na Lenga JP" Harvested 2009/10. FTP C72-639 Overstory jack is old and overmature. Some old Pin oak mixed in Final harvest and plant jack pine for buffer when st. 9 is eventually cut. Per wildlife, do not replant south end of stand. "SCA-Pere Cheney Kirtland Warbler"
308	42120 - Planted Jack Pine	Sapling Well	7.4	5	Immature	Sale # 720370701 "Senga Na Lenga JP" Harvested 2009/10. FTP C72-639 Old jack pine stand. O2/W2 understory. Some budworm damage. Final harvest and plant to jack pine for buffer when stand 9 is eventually cut. "SCA-Pere Cheney Kirtland Warbler"

Compartment: 232 Year of Entry: 2017



Stand	Cover Type	Acres	Managed Site	General Comments:
5	330 - Low-Density Trees	3.7	No	KIRTLAND'S WARBLER MANAGEMENT UNIT.BLOCK 1 OF PERE CHENEY, COMP 1. ORIGINAL YOE 1977 REPLANTED 1982. Strips of planted Jack Pine. "SCA-Pere Cheney Kirtland Warbler"
15	330 - Low-Density Trees	5.9	No	KIRTLAND'S WARBLER MANAGEMENT UNIT.BLOCK 1 OF PERE CHENEY, COMP 1. ORIGINAL YOE 1977 REPLANTED 1982. Strips of planted Jack Pine. "SCA-Pere Cheney Kirtland Warbler"
16	330 - Low-Density Trees	5.6	No	
21	330 - Low-Density Trees	5.5	No	KIRTLAND'S WARBLER MANAGEMENT UNIT.BLOCK 1 OF PERE CHENEY, COMP 1. ORIGINAL YOE 1977 REPLANTED 1982. Strips of planted Jack Pine. "SCA-Pere Cheney Kirtland Warbler"
22	330 - Low-Density Trees	4.1	No	
400	3302 - Low Density Conifer Trees	7.1	No	OPIC - FMD: Site of 2 separate wildfires. Mostly grass with a few small jack pine and oak. Big and little bluestem present. Maintain and manage for pine barrons. Jack pine growing in plow furrows. "SCA-Pere Cheney Kirtland Warbler"