

# **Compartment Review Presentation**

**Grayling Forest Management Unit** 

Compartment 72237 Entry Year 2017 Acreage: 1,441

County Crawford

Management Area: Camp Grayling

Revision Date: 2015-03-27

Stand Examiner: Joan Charlebois

**Legal Description:** 

T27N R03W Sections 22, 27, 34

### **Identified Planning Goals:**

To provide an area that allows for National Guard training while maintaining forest health, productivity, sustainability, species diversification and structural diversity throughout the compartment.

### Soil and topography:

Terrain is level in Section 22 and gently rolling in Sections 27 & 34, with one steep ridge paralleling the south side of Jones Lake Road. Soils consist primarily of Croswell, AuGres and Grayling Sands in the upland areas, with Tawas-Lupton, Leafriver and AuSable-Bowstring Mucks associated with the bogs, swamps and river corridor.

# **Ownership Patterns, Development, and Land Use in and Around the Compartment:**

All state land within the compartment is either owned by the Military Board or is under the long-term lease agreement L-1479 (Act 154 P.A. 1935) with the Michigan National Guard, DMA for purposes of military training. On these lands, military needs take precedence over resource management activities. The DNR will coordinate all prescribed activities with the National Guard to ensure that they are compatible with military training needs. Private ownership along the river and Jones Lake Road in Section 22 & 27 consists of small tracts with a mix of seasonal and year-round residences. Hartwick Pines State Park is located to the north in Section 15.

#### **Unique Natural Features:**

Michigan Natural Features Inventory (MNFI) identified three natural communities types within section 22: a Poor Conifer Swamp, Northern Shrub Thicket, and Poor Fen. There is the potential for dry prairie plants to occur in upland openings, and for uncommon plants and animals to occur in the lowlands and riparian areas.

### **Archeological, Historical, and Cultural Features:**

There are known concerns within the compartment. All proposed management activities have taken these concerns into consideration.

### **Special Management Designations or Considerations:**

The compartment is a Special Conservation Area (SCA), falling within the Research, Development and Military Lands category. Approximately 400 acres of the compartment fall within the Military's fenced Range 30 Complex or associated heavy equipment facility (MATES). The MNFI-identified Poor Fen has been designated as an Ecological Reference Area (ERA). The East Branch of the AuSable's Natural Rivers corridor is a designated High Conservation Value Area (HCVA).

### **Watershed and Fisheries Considerations:**

The East Branch of the AuSable River, a high priority cold water trout stream, crosses just into the east and south edges of section 22. A Fisheries Division sand trap is located upstream of the Tank Trail's timber bridge.

### Wildlife Habitat Considerations:

Wildlife habitat management activities are limited by military training in the restricted areas of the compartment but opening-dependent species benefit from the Military's prescribed burn regime. Outside of the ranges, a variety of game and non-game species benefit from maintaining the current mix of grass, upland brush, jack pine, oak, aspen and swamp cover types.

### Mineral Resource and Development Concerns and/or Restrictions

Surface sediments consist of ice-contact and glacial outwash sand and gravel and postglacial alluvium. The glacial drift thickness varies between 400 and 600 feet. Beneath the glacial drift are the coldwater Shale and Marshal Sandstone formations. The Marshal was quarried for building stone in the past. A gravel pit is located in Section 20 and potential is good. The compartment is not leased for oil and gas. The nearest production is from the Antrim Shale, four miles to the northwest.

#### **Vehicle Access:**

Access to the north, center & south sides of the compartment is adequate from county roads. Access within the fenced Range 30 Complex is limited to Military vehicles. Jones Lake Road & North Down River Road are both paved. Lewiston Grade Road is seasonally maintained and serves as a snowmobile trail in the winter. The Tank Trail is the primary north-south corridor within the compartment, but it is sandy and not always negotiable by conventional vehicles. In the NE quarter of Section 22, a state forest trail road signed "Woodruff Way" is used to access several residences along the river. In the NE quarter of Section 27, a state forest trail road signed "Newatch Ave" is used to access a residence along the river.

# **Survey Needs:**

None at this time

# **Recreational Facilities and Opportunities:**

The Lovells Trail (#47), a designated snowmobile trail, runs down Lewiston Grade Road in the northwest quarter of Section 22. The compartment's mix of lowland swamp types & upland aspen, jack pine, oak and shrub types, provide hunting opportunities for a variety of game species. Fishing opportunities exist on the East Branch of the AuSable River.

### **Fire Protection:**

The Military regularly conducts prescribed burns within the fenced range area in order to reduce the vegetative fuel load. A wide sandy perimeter road (Tank Trail) also serves as a fuel break. Water sources for fire suppression include river crossings on Bobcat Trail, Wilcox Bridge Road and the Tank Access Trail.

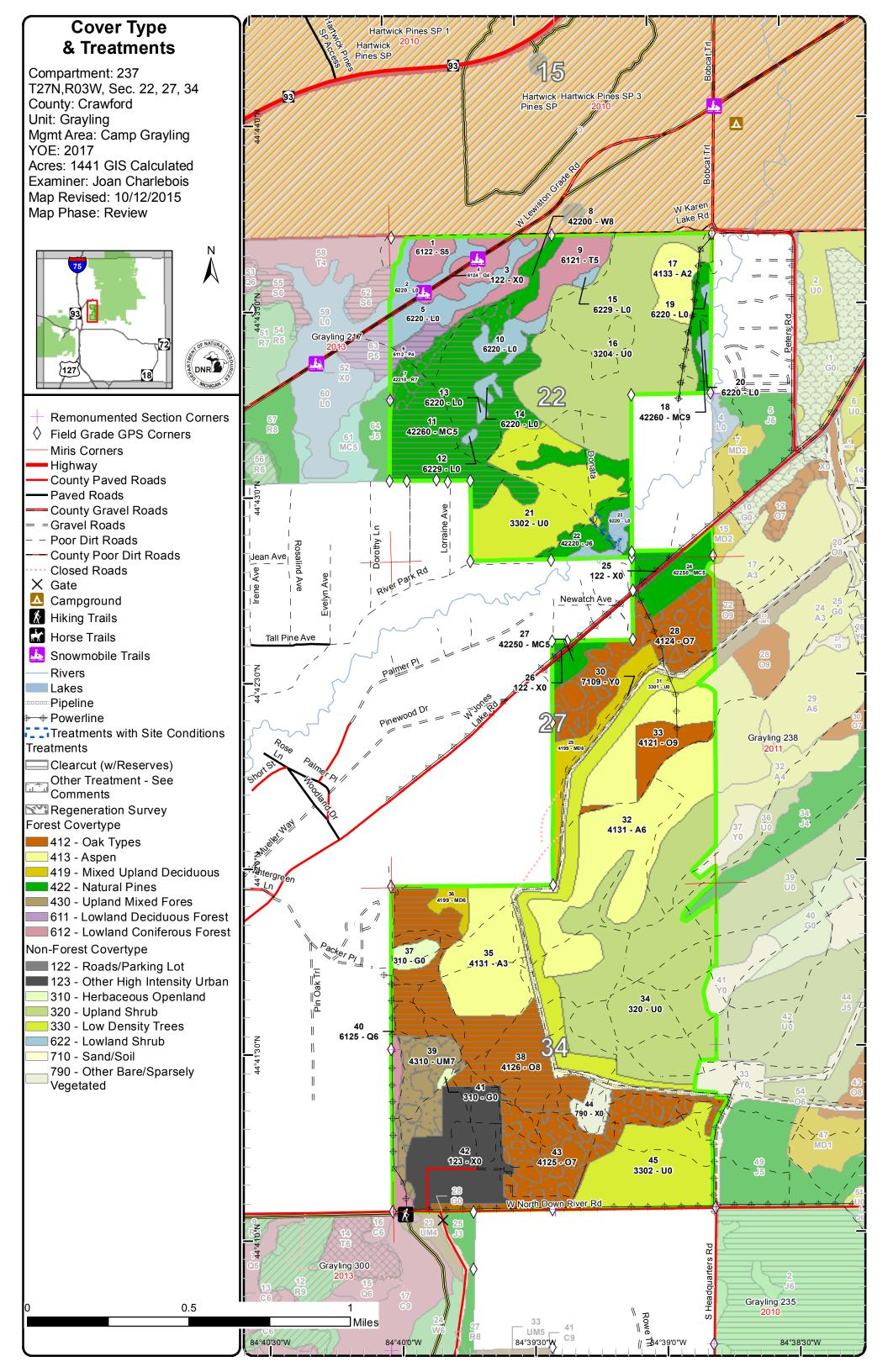
### **Additional Compartment Information:**

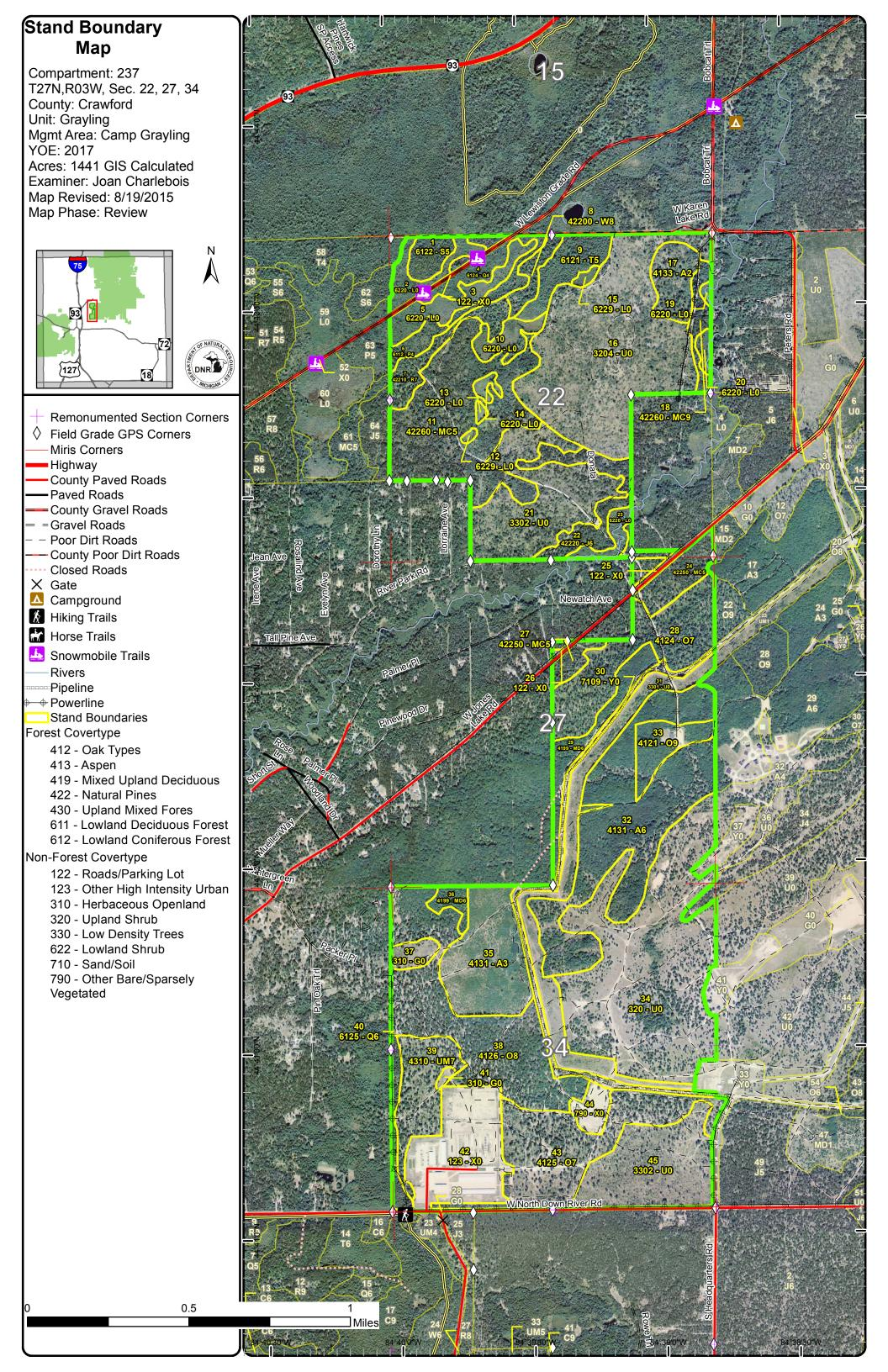
The following reports from the Inventory are attached:

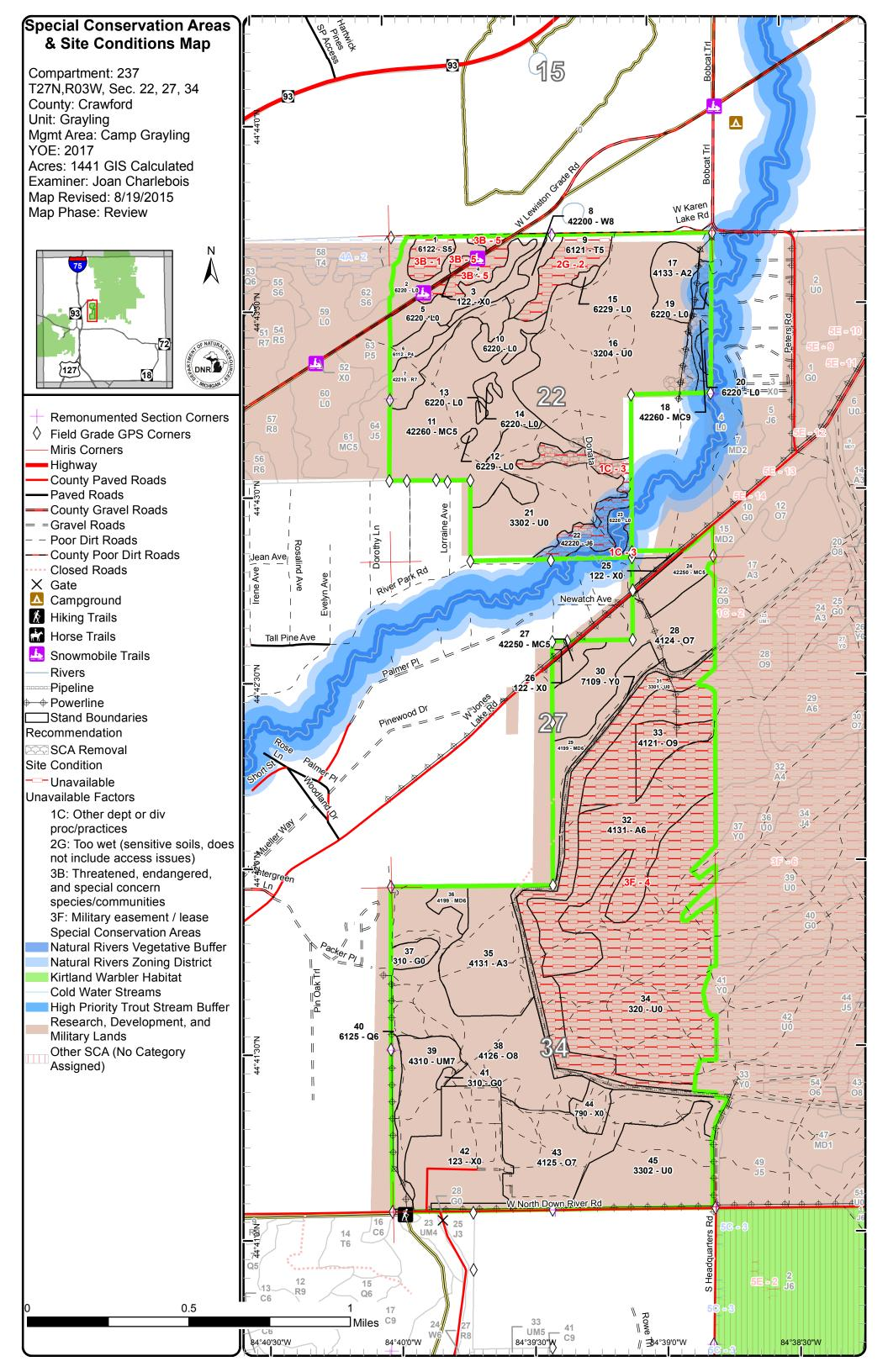
Total Acres by Cover Type and Age Class
Cover Type by Harvest Method
Proposed Treatments – No Limiting Factors
Proposed Treatments – With Limiting Factors
Stand Details (Forested and Nonforested)
Dedicated and Proposed Special Conservation Areas
Site Condition Details

The following information is displayed, where pertinent, on the attached compartment maps:

Base feature information, stand boundaries, cover types, and numbers Proposed treatments
Site condition boundaries
Details on the road access system







Report 1 – Total Acres by Cover Type and Age Class

Mgt. Unit

: Examiner

Compartment

Year of Entry



Age Class

	Aor Aor	KO ST C	\$ /«	\$ \ \ \ \ \ \ \ \ \ \ \ \ \ \ \ \ \ \ \	· / ~	8 /	To to	3/8	8 / 1	10 / S	8 8	8 8	, no.	, 2° / 3°	No. No.	No. No.	, LES / S	By July	Se Los	,
	#Error	#Error	<i>/</i> ######	#Error	/ ######	#Error	<i>}</i> ######	#Error	<i>;</i> #####	#Error	/ 4####	#Error	#Error	#Error	#Error	#Error	#Error	#Error	/	/ I
Total	0	0	0	0	0	0	0	0	0	0	0	0	0	0	0	0	0	0	0	1



# **Report 2 – Treatment Summary**

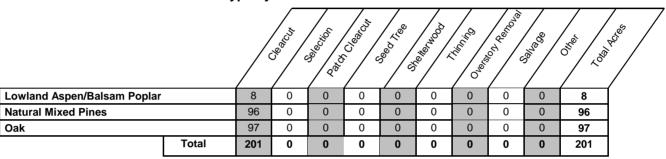
Grayling Mgt. Unit Year of Entry: 2017

#### **Acres of Harvest**

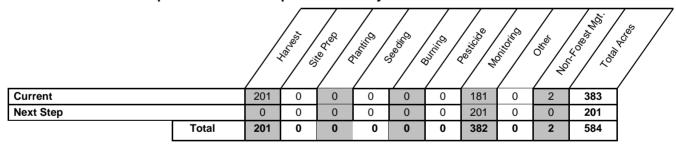
Compartment 237
Total Compartment Acres: 1,441

Commercial Harvest - 201 Harvests with Site Condition - 0 Next Step Harvest - 0 Habitat Cut - 0

### **Cover Type by Harvest Method**



### **Proposed and Next Step Treatments by Method**



- Treatments Compartment: 237
Year of Entry: 2017

a n d	Treatment Name	Acres	Stand CoverType	Size Density	Stand Age	BA Range	Treatment Type	Treatment Method	Cover Type Objective	Age Structure	Approval Status
6	72237006-cc	7.5	6112 - Lowland Aspen	Poletimber Poor	44	1-50	Harvest	Clearcut	6112 - Lowland Aspen	Even-Aged	Proposal

Habitat Cut: No Site Condition:

<u>Prescription</u> Final harvest to regenerate aspen. No retention due to small stand size. If old RR grade ditches have current, exclude from the harvest area. <u>Specs:</u>

Next Step Treatments:

Acceptable A mix of lowland aspen and lowland shrub cover.

Regen:

Other Add snowmobile trail specs to post warning signs, protect trail markers, flush-cut stumps and maintain free of slash within 20 feet of the Comment: centerline, limit trailside decking, & maintain the trail surface (grading if used snow-off, maintaining a snow-covered base if used during the

snowmobile season). Try to add to existing timber sale proposal 72-019-13-01 to the west in comp 217 stand 63. If it cannot be cut commercially, consider regenerating the stand through a manual habitat cut, including brush mowing to regenerate the tag alder. The tree cover

is sparse & marginal, on low ground. Old next step comments:

Proposed Start Date: 5 /1 /2015

7 72237007- 16.0 42210 - Natural Sawtimber 57 1-50 Monitoring Natural Regen 42290 - Natural Two-Aged Proposal Monitor Red Pine Poor (Intermediate) Mixed Pine

Habitat Cut: No Site Condition:

Prescription check regen

Specs:

Next Step Treatments:

Acceptable A moderately-stocked mix of WP, RP, JP & balsam fir.

Regen:

Other Give stand more time for in-growth of regen. Old next step comments:

Comment:

Proposed Start Date: 10/1 /2019

11 72237011-ccr 96.4 42260 - Natural Poletimber 60 51-80 Harvest Clearcut with 413 - Aspen Even-Aged Proposal Pine. Mixed Medium Retention

Deciduous

....

TOO MOO

Habitat Cut: No Site Condition:

<u>Prescription</u> Final harvest 2"+ DBH except leave the oak & supercanopy RP-WP. Leave retention around the wetlands. Exclude couple acres on south side where the 2008 harvest released WP-RP sapling cover.

Next Step Treatments:

ricalificilis.

Acceptable Aspen with mixed conifer and upland brush.

Regen:

Other Old next step comments:

Comment:

Proposed Start Date: 10/1 /2016

21 72237021- 1.5 3302 - Low Density Nonstocked 0 Unspec NonForestMgt Other - Specify 710 - Sand, Soil Proposal ified

Habitat Cut: No Site Condition: Other Dept./Div. Processes

Prescription Stand 21: Stockpile site for spoils dredged from Fisheries Division sand trap. Stand 23: Work pad for dredging operations.

Specs:

Next Step

Treatments:

<u>Acceptable</u>

Regen:

Old next step comments:

Other Comment:

Proposed Start Date: 10/1 /2016

Compartment: 237

Year of Entry: 2017

t а **Treatment** Size Stand BA **Treatment Treatment Cover Type** Acres Stand Age **Approval** n Name CoverType Density Age Range Type Method Objective Structure **Status** d Natural Regen 28 72237028-58.0 4124 - Red with 4122 - Oak, Pine Two-Aged Sawtimber 89 1-50 Monitoring Proposal White Oak Poor (Intermediate) survey

Site Condition: Habitat Cut: No

Prescription Check regen to see if the rest of the oak has recruited.

Specs:

Next Step **Treatments:** 

Acceptable Oak, pine, aspen & RM at moderate stocking, with poorly-stocked areas accepted on the north edge flats, and regen not expected where heavier

residual was left. Regen:

Other Old next step comments:

Comment:

**Proposed Start Date:** 10/1 /2016

72237038-ccr 96.9 4126 - White, 90 51-80 Clearcut with 4122 - Oak, Pine Even-Aged Proposal Sawtimber Harvest

Black, N. Pin Oak Medium Retention

**Habitat Cut: No Site Condition:** 

Prescription Final harvest 2"+ DBH except cut only the merch oak and leave all RP & WP. Mark small patches of oak to leave to in addition to the RP-WP to

reach 3% by area. Specs:

Next Step **Treatments:** 

Acceptable Oak, pine, aspen & RM at moderate stocking, with poorly-stocked areas accepted where maneuvers take place.

Regen:

Other Old next step comments:

Comment:

**Proposed Start Date:** 10/1 /2016

72237039-32.5 4310 - Pine, Oak Sawtimber 97 Natural Regen 4122 - Oak, Pine 39 1-50 Monitoring Two-Aged Proposal (Intermediate)

survey Mix Poor

**Habitat Cut: No Site Condition:** 

Prescription Check regen to see if the rest of the oak has recruited.

Specs:

Next Step Treatments:

Acceptable Oak, pine & RM at moderate stocking, with poorly-stocked areas accepted where maneuvers take place.

Regen:

Other Old next step comments:

Comment:

**Proposed Start Date:** 10/1 /2019

72237043-74.6 4125 - Black, N. Pin Sawtimber Natural Regen 43 81 1-50 Monitoring 4122 - Oak, Pine Two-Aged Proposal

(Intermediate)

Oak survey Poor

**Habitat Cut: No** Prescription Check regen to see if the rest of the oak has recruited.

**Site Condition:** 

Specs:

Next Step **Treatments:** 

Acceptable Oak & pine at moderate stocking, with poorly-stocked areas accepted where bivouac, maneuvers take place. Regen:

Other Old next step comments:

Comment:

Proposed Start Date: 10/1 /2019

**Total Treatment Acreage Proposed:** 

383.5

10/14/2015 3:05:24 PM - Page 2 of 2

TONELLOM1

Compartment: 237

Grayling Mgt. Unit

Joan Charlebois : Examiner Year of Entry: 2017

#### **Dominant Site Conditions**

1C 2G 3B 3F

	1C	2G	3B	3F
Aspen				123
Bare/Sparsely Vegetated				
Herbaceous Openland				
Jack Pine	26			
Low-Density Trees				53
Lowland Aspen/Balsam Poplar				
Lowland Conifers			14	
Lowland Shrub	0		0	
Lowland Spruce/Fir			10	
Mixed Upland Deciduous				
Natural Mixed Pines				
Oak				19
Red Pine				
Sand, Soil				
Tamarack		20		
Upland Mixed Forest				
Upland Shrub		0		177
Urban				
White Pine				
Total Forested Acres	26	20	23	372
Relative Percent			•	•

\*Due to limitations in the current Site Conditions Analysis tool, all nonforested acres are considered available. Future development will enable analysis of nonforested types.

Site Dominant Site No. Cond Availability	Dominant Site Condition	Acres	Other Site Condition	Other Site Condition	Other Site Condition	Other Site Condition
1 Unavailable	3B: Threatened, endangered, and special concern species/communities	10	2H: Blocked by physical obstacle (e.g. upland stand in a lowland area)	Unspecified	Unspecified	Unspecified

#### Comments:

Stand is surrounded by ~120-ft wide moat of L3. Half of the L3 that wraps around the stand is a Poor Fen ERA, with management recommendations to maintain an undisturbed buffer adjacent to the fen to minimize the threat of hydrological alteration. An old RR grade runs E-W a half chain north of the stand on Hartwick Pines State Park property. That grade is narrow, long abandoned, and cuts through long stretches of low ground (growing over with tag alder)

# **Report 5 – Site Conditions**

Grayling Mgt. Unit

Joan Charlebois : Examiner

Compartment: 237 Year of Entry: 2017

2	Unavailable	2G: Too wet (sensitive soils, does not include access issues)	20	Unspecified	Unspecified	Unspecified	Unspecified
	Comments: Without a snow-off	site visit to indicate otherwise,	this star	nd appears to be on very wet	ground.		
3	Unavailable	1C: Other dept or div proc/practices	27	3J: Water quality / BMPs (stream, river, or lake)	Unspecified	Unspecified	Unspecified
-		of a larger previous-YOE JP s use the stand's SE falls within t					d driving from the
4	Unavailable	3F: Military easement / lease	372	Unspecified	Unspecified	Unspecified	Unspecified
F	Comments: Fenced M.P.R.C Ramaintenance project	ange 30 Complex. No access	for inver	ntory or management except	at the request of the Mil	itary to facilitate range cons	struction &
5	Unavailable	3B: Threatened, endangered, and special concern species/communities	14	Unspecified	Unspecified	Unspecified	Unspecified
(	Comments:						
	The stand's north e threat of hydrologic	dge borders a Poor Fen ERA, al alteration.	with ma	nagement recommendations	to maintain an undisturl	ped buffer adjacent to the fo	en to minimize the

Grayling Mgt. Unit

Compartment: 237 Year of Entry: 2017

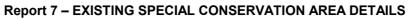


# Report 6 - PROPOSED SPECIAL CONSERVATION AREA\* (SCA) DETAILS

\* This is a partial list of SCAs for this compartment. Not included are those areas identified under other Department initiatives (Natural Rivers, Deer Wintering Areas, etc.). Those will be identified in separate, future map and report products.

SCA Name	SCA Category	Detail Type	Recommendation	Acres
237 N RMZ	Other SCA		SCA Removal	21
Comments				
OI stand condition code 8 du	e to overlap with Natural Rivers HCVA			
237 RMZ	Other SCA		SCA Removal	31
Comments OI stand condition code 8 du	e to overlap with Natural Rivers HCVA			

Grayling Mgt. Unit Compartment: 237
Year of Entry 2017





\* This is a list of SCA's for this compartment along with a 1/4 mile buffer surrounding the compartment. Refer to the Special Conservation Area Map for locations of the below listed Conservation Areas.

Conservation	on Type	Description	ERA = Ecological Reference Area HCVA = High Conservation Value Area SCA = Special Conservation Area
SCA	Cold Water Stream	A coldwater stream has temperature and dissolved oxygen conditions and those of other coldwater fish spectyear to year. Coldwater streams in Michigan typically provide the contributions of groundwater to their stream flows. Such streams designated as trout resources by Fisheries Order 210.	cies (e.g., slimy sculpin) to persist from ese conditions due to substantial
SCA	Research and Military Areas	These areas provide facilities and lands specifically dedicated for include the 5,847 acre Forest Fire Experiment Station, the 12,00 Area, the Beaver Islands Archipelago Wildlife Research Area (the High and Hog Islands, all state owned land on Beaver, South For Wildlife Research Area, the 3,000 acre Hunt Creek Fisheries Research, and over 144,000 acres of Military Lands.	00 acre Houghton Lake Wildlife Research nat includes most of Garden Island, all of ox and North Fox Islands), the Cusino
SCA	Riparian Area	A transitional area between aquatic and terrestrial ecosystems in influences the aquatic ecosystem and vice-versa. Because of the streams and open water wetlands, riparian areas harbor a high communities are ecologically and socially significant in their effects as aesthetics, habitat, bank stability, timber production, and their	e unique conditions adjacent to lakes, diversity of plants and wildlife. Riparian ects on water quality and quantity, as well
HCVA	Designated Critical Habitat	Critical habitat areas are established via a consultative and coop U.S. Fish and Wildlife service for the recovery of threatened and 365, Endangered Species Protection, of the Natural Resources PA 451, and the Federal Endangered Species Act of 1973. This species plans in various stages of review. As of now only two explover Habitat.	d endangered species, as governed by Part and Environmental Protection Act, 1994 is an active program, with proposed
HCVA	Natural Rivers	There are two Natural Rivers datasets which are derived from spapproved distance from the river centerlines. The Natural Rivers most Natural Rivers. The Vegetative Buffer ranges from 25 to 1 and Vegetative Buffers for each Natural River see the table local folder.	s Zoning District is a 400 foot buffer for 00 feet. To view specific Zoning Districts
ERA	Ecological Reference Areas	Ecological Reference Areas (ERAs) are high quality examples of identified as Element Occurrences (EOs) by the Michigan Natural context of their natural community classification system. Element (Excellent) or B (Good) and a Global (G) or State (S) element (rathreatened (2), or rare (3) serve as an initial base of ERAs. They the State. The system is comprised of individual or associations managed for restoration and maintenance of natural ecological public recommendations for lands as ERAs using the DNR Contents of the Michigan Nature (ERAS) and the Michigan Nature (ERAS) are high quality examples of identification (ERAS) and the Michigan Nature (ERAS) are high quality examples of identification (ERAS) as ERAS.	al Features Inventory (MNFI) within the nt Occurrences with viability ranks of A arity) ranking of endangered (1), y may be located upon any ownership in of natural community types that are processes and values. The public may

S t				Report 8	– Forested	Stands Compartment: 237 Year of Entry: 2017
a n d	Level 4 Cover Type	Size Density	Acres	Stand Age	BA Range	General Comments:
1	6122 - Black Spruce	Poletimber Medium	9.6	90	51-80	Spruce stand on low to intermediate ground; wettest on the perimeter, somewhat drier PArVCo ground interior. Roughly two age classes in the spruce, but had to merge together due to MiFI rule. The mature spruce is tall & shallow-crowned, around 90 years old, with a portion just into the saw category. Younger black spruce has been filling in along the perimeter and in interior canopy gaps where the mature spruce has root-tipped. Only cored one of the younger poles (61 yrs), but there's likely a range of ages due to progressive establishment. The canopy paper birch has been dropping out. Much of the mature balsam fir has already broken up. Balsam fir, spruce & RM make up the understory along with the lowland shrubs.
4	6124 - Lowland Spruce- Fir	Poletimber Poor	21.8	58	1-50	Marginal swamp conifer stand that's been slowly colonizing the lowland shrub type it wraps around. Spruce, fir & WP make up nearly 80% of the cover, with aspen, tamarack, RM, paper birch, NWC & RP filling in the rest. The transition ground near the adjacent upland stands and the small inclusions of slightly drier ground flanking Lewiston Grade Road have denser, bettergrowing cover, including some supercanopy WP. The majority low ground has sparser, smaller-diameter material over L3. Slow-growing there, and older than it looked. Trees cored landed in a fairly narrow age band (in their 50's & 60's), but there's likely a wide range of ages present, given the progressive stand establishment.
6	6112 - Lowland Aspen	Poletimber Poor	7.2	44	1-50	Marginal lowland aspen stand growing over diverse L3. The best aspen cover flanks the tank trail. Moving east from there, the canopy becomes increasingly sparse. The balsam poplar has been top-dying and dropping out. Conks and black canker are common on the quaking aspen. Cored a few trees before finding one without heart rot in the east half, was younger than expected. The stand doesn't appear to have had a uniform regen event. The aspen to the west looks older. With the snowpack, did not recognize the drainage noted during previous inventory may be the ditch associated with the old RR grade that arcs through the stand.
7	42210 - Natural Red Pine	Sawtimber Poor	17.0	57	1-50	Most of the stand had RP & WP sawtimber selectively removed in 1989 (72-013-88-01). RP & WP recruited in areas left with seed-tree level residuals. In Oct 2008, most of the mature pine was removed above patches of established pine understory, and dense pockets of small saw-large pole RP where thinned within (72-658-07-01, Old Grades Pine). Residual cover drifts on either side of 25-50% closure, from seed-treed areas with xlog stems over large sapling-small pole WP, to the thinning-level RP pockets. The median RP & WP small saw cored were 55-60 years old, but both species have a second older component that couldn't be listed separately due to a MiFI rule. The second age listed for WP was on the minority older component, even though the typical small saw WP cored ave 55 years. Couldn't represent the two-aged condition otherwise. The stand boundary picks up denser uncut cover flanking the lowland stands and there are small wetland inclusions. Very little RP seeded in except in main skid route. Abandoned pop-up camper.

S t	Grayling	g Mgt. Unit		Report 8	– Forested	Stands Compartment: 237 Year of Entry: 2017
a n d	Level 4 Cover Type	Size Density	Acres	Stand Age	BA Range	General Comments:
8	42200 - Natural White Pine	Sawtimber Medium	8.8	56	51-80	The stand has a two-layered canopy, with supercanopy WP & RP above the younger main canopy of small saw-large pole WP & RP. The stand has a lot of low ground edge and picks up some pole black spruce & balsam fir. Sapling fir & WP fills canopy gaps but isn't recordable in the canopy yet. The supercanopy WP is xxlog & heavy-limbed. The RP component has a significant amount of xlog stems, and the second age was on that supercanopy component. WP xxlog material beyond the scope of a standard increment corer.
9	6121 - Tamarack	Poletimber Medium	19.6	106	51-80	Tamarack-dominated lowland stand with WP, black spruce, and a patch of NWC (north end). The stand's perimeter transition ground and an upland island in the middle is where most of the WP and trace amounts of RM, paper birch & balsam fir occur. The rest of the ground is low, with full L3, marsh grass and traces of cattail visible above the snowpack. A small drainage noted at the north end during the previous inventory was not recognized with the snowpack this winter.
11	42260 - Natural Pine, Mixed Deciduous	Poletimber Medium	96.5	60	51-80	Part of the stand had merch JP & aspen removed in 1972 (#33-71). Five acres in small patches then had RP & WP removed in Oct 2008 (part of 72-658-07-01, Old Grades Pine). The stand is a variable mosaic of JP, aspen, RP-WP, and upland brush cover. There is younger JP colonizing the upland brush inclusions, but the majority mature JP is declining. The quaking aspen is relatively young (cored 35-46, set age to 1972 harvest) but also starting to break up, with black canker and hypoxylon present. Larger wetland patches within the stand were separated out as lowland shrub types. Sub-acre lowland patches flank the tank trail and there is intermediate ground bordering the wetland stands. Traces of balsam poplar, balsam fir and RM are concentrated there.
17	4133 - Aspen, Mixed Pine	Sapling Medium	18.5	5	1-50	The stand was part of a larger area harvested in Feb 2011 (72-665-07-01, Opening Restoration), cutting only the JP & aspen 2"+ DBH. The aspen regen is the featured canopy, with two layers of RP-WP-oak residual above it: sapling-pole, and log-xlog. The RP has a notable supercanopy component that seeded in the rest over time. Only cored one median younger saw for a second stand age. There are likely >2 age classes present in the RP though. The aspen regen is sparse in places, in keeping with the treatment's upland brush management intent.
18	42260 - Natural Pine, Mixed Deciduous	Sawtimber Well	10.0	72	51-80	This stand contains portions of three previous-YOE stands that were boundary-excluded from the 2011 harvest. Most of this catch-all stand lies within the East Branch of the AuSable's Natural Rivers restricted cutting zone. Aspen, WP & oak cover alternates with RP & JP; most of those species have a 2+ age & size classes present. The overmature JP has been breaking up. The stand's south end has a sub-acre inclusion of tag alder and river floodplain. Driveways to private property cross through the stand.

S t	Grayling	Grayling Mgt. Unit			– Forested	d Stands Compartment: 237 Year of Entry: 2017
a n d	Level 4 Cover Type	Size Density	Acres	Stand Age	BA Range	General Comments:
22	42220 - Natural Jack Pine	Poletimber Well	27.5	60	81-110	The stand was part of a larger previous-YOE JP stand, but this portion was excluded from the 2011 opening restoration harvest in order to discourage off-road driving from the tank trail and because the stand's SE falls within the East Branch of the AuSable's Natural Rivers restricted cutting zone. Dense patches of JP poletimber alternate with variable cover in WP, aspen, RP, NPO and upland brush. A few acres in the south half had merch JP & quaking aspen cut in 1976 (#39-76). Aspen age was set to that harvest. There is a small amount of balsam poplar on low ground inclusions by the river floodplain. A Fisheries Division sand trap is accessed through this stand. The south 100 feet of the SESE was added to the compt this YOE following a LOTS correction.
24	42250 - Pine, Oak	Poletimber Medium	20.6	50	1-50	The stand was harvested in 1997 (72-004-97-01), cutting only the 6"+ DBH JP & aspen. There are patches of JP & oak regen from the cut, but the residual is the featured canopy: small polelarge sapling JP, terrible quality, large old NPO, and nice large sapling-small pole oak. There's a trace of BTA in the NE. Canopy closure is at the low end of 50-75%, with understory JP & oak regen filling in gaps. Dominant age was on the median JP poles and second age on the mature oak, but there are minor younger and older components present as a result of the disturbance history. JP regen age set to the harvest.
27	42250 - Pine, Oak	Poletimber Medium	7.7	46	1-50	Most of the stand was harvested in 1997 (72-004-97-01), cutting only the 6"+ DBH JP & aspen. This was part of the same harvest as stand 24, but the canopy here has slightly younger JP (40-50 yrs old), more WP, less of the mature NPO and more of the small pole-large sapling oak. Current MiFI rule prevents entering a separate line of canopy data for the younger oak so it was merged into the mature NPO line. Would have recorded that NPO as 20% 6" P-S 41 years old. The sub-acre forested poly on the north side of Jones Lk Rd was not within the 1997 harvest. It has a low-density "supecanopy" layer of overmature JP above the main canopy of pole-sapling JP-WP-oak.
28	4124 - Red with White Oak	Sawtimber Poor	58.6	89	1-50	The stand was harvested in fall 2009 (72-655-07-01, Hill Side Seed), cutting merch trees except RP, WP & green-marked oak (32 sq. ft. cruised residual). Heavier cover was left along the tank trail and steep slopes. There is decent-quality NRO on the hill, with NPO on the flats. WP & RP of all size classes are present at variable distribution across the stand. Second age was on the WP, which likely has a wide range of ages present. Most of the oak stump sprouts have recruited and advanced oak saplings were released, but the flush of single-stem oak has a ways to go and is experiencing some browse. There's a fair amount of deer traffic entering the stand from the north. Browse is heaviest on the stand's north edge and successful regen there is sparse.
29	4199 - Other Mixed Upland Deciduous	Poletimber Well	21.6	37	51-80	Most of the stand was harvested in 1978 (#6-77A), cutting all merch stems. The narrow south peninsula has a 2-acre uncut inclusion with mature oak (105 years old), RM, pine & aspen. The majority cover from the harvest is made up of vigorous oak (both stump-origin and single-stem), dense RM stump clumps, BTA clones, and scattered WP-RP-JP.
32	4131 - Aspen, Oak	Poletimber Well	123.1	37	51-80	NW part of the stand was harvested in 1978 (#6-77A), cutting all merch stems. The rest of the stand appeared recently cut on the '78 photos. Stand is probably still transitioning into the pole class, with a mix of aspen, RM & oak.

S t	Grayling	g Mgt. Unit		Report 8	- Forested	Stands Compartment: 237 Year of Entry: 2017
a n d	Level 4 Cover Type	Size Density	Acres	Stand Age	BA Range	General Comments:
33	4121 - Oak, Aspen	Sawtimber Well	18.6	80	81-110	Likely mature oak, RM & aspen cover, left when the surrounding stands were cut in 1978. Stand data projected from the last inventory entry (1985) before the Range was fenced. That inventory typed it as an oak-RM-aspen pole stand.
35	4131 - Aspen, Oak	Sapling Well	54.5	6	Immature	Most of the stand was harvested in fall 2009 (72-619-07-01, MATES Oak & Jack), cutting everything 2"+ DBH, with an aspenoak M.O. The stand regenerated well to aspen with a significant oak component. Vigorous oak stump sprouts (recruited) and single-stem saplings mix into the clones at low densities and are concentrated on the perimeter and in valleys in the stand's W1/3. Cover drops into the 50-75% category where oak dominates, but the rest of the stand's dense aspen cover keeps the overall average in 75-100% range. A strip of mature timber was boundary-excluded along the tank trail.
36	4199 - Other Mixed Upland Deciduous	Poletimber Well	6.3	37	1-50	Stand was harvested in 1978 (#23-77), cutting all merch stems.  Cover includes vigorous oak (both stump-origin and singlestem), dense RM stump clumps, and small amounts of BTA,  WP & RP. The oak has mostly shifted into the pole class. The RM is well behind the oak in diam growth and self-weeding. The oak stump sprouts are level with or overtopping the RM stump sprouts.
38	4126 - White, Black, N. Pin Oak	Sawtimber Medium	98.2	90	51-80	Oak stand on shallow-rolling terrain. A lot of vehicle traffic, some heavy equipment maneuvering (tracked) in the past. Mainly mature oak (90 years, dominant age), with pockets of younger log-pole material (cored 76 years old, but didn't average with the dominant age. Oak quality and canopy closure is best on the hilltops (more BRO, WO & a little BTA, RM). On the lower slopes & flats, cover is sparser and heavier to NPO, with increasing mortality. Canopy averages toward the high end of 50-75% closure. Most of the JP is on the perimeter flats. RP present in small pockets and widely scattered elsewhere.
39	4310 - Pine, Oak Mix	Sawtimber Poor	32.5	97	1-50	The stand was harvested in fall 2009 (72-619-07-01, MATES Oak & Jack), cutting only the merch JP. The stand is sparse in places but meets the forested benchmark overall. The residual includes mature poor-quality NPO, RP of all size classes, & spindly JP poles. The subcanopy has an oak sapling layer, much of it <5' tall, with some browse. If the level of browsing doesn't intensify, the released oak regen will likely become the featured canopy at re-inventory. Part of the stand is already regen-dominated, and expect to see continued decadence in the residual overstory NPO.
40	6125 - Lowland Black Spruce, Jack Pine	Poletimber Well	8.7	53	81-110	Narrow stand between MATES fence and adjacent private deer fence. The stand picks up fingers of swamp with upland inclusions in between. The cover changes every few hundred feet from lowland spruce-fir to upland oak-pine. JP is the common thread, sharing the high & the low ground. Didn't spend much time in the stand, only cored a couple trees, but there appears to be immature-to-overmature representation across most species. Not uneven-aged, but with multiple age bands. A narrow swath was cleared along most of the stand's west edge last year for installation of an underground electric utility.

S t a n d	Grayling		Report 8	– Forested		npartment: 237 or of Entry: 2017	OF NATURAL PRODUCTION OF NATURAL PRODUCTION OF NATURAL PRODUCTION OF NATURAL PROPURS OF N		
	Level 4 Cover Type	Size Density	Acres	Stand Age	BA Range		General Comments:		
43	4125 - Black, N. Pin Oak	Sawtimber Poor	74.6	81	1-50	Most of the stand was harvest MATES Oak & Jack), cutting or sparse in places but meets the Featuring the mature residual canopy was a close call. The respindly JP poles, large sapling. Uncut inclusions of J6 border the has advanced oak regen, with shas been used a	nly the merch JP. The forested benchmann vs. the released regressidual includes may be a case. The way and a poor a matter fence. The stance of the stance o	The stand is rk overall. gen as the ature NPO, cket of RP.	

Compartment: 237 Year of Entry: 2017



Stand	Cover Type	Acres	Managed Site	General Comments:
2	6220 - Alder/willow	12.6	No	L3 bordering Lewiston Grade. Primarily salix & tag alder, with small amounts of highbush cranberry, spiraea, bog birch, red osier dogwood, ilex, wild raisin, etc. Tamarack, WP, black spruce & balsam fir have been progressively colonizing this lowland shrub type. The east half was identified by MNFI as a Poor Fen natural community which has since been designated as an ERA.
3	122 - Road/Parking Lot	2.5	No	Lewiston Grade Road. Seasonal county road, snowmobile trail corridor.
5	6220 - Alder/willow	19.0	No	L3 bordering Lewiston Grade. Primarily salix & tag alder, with small amounts of highbush cranberry, spiraea, bog birch, red osier dogwood, ilex, wild raisin, etc. Tamarack, WP, black spruce & balsam fir have been progressively colonizing this lowland shrub type. Scattered aspen have been dying out.
10	6220 - Alder/willow	11.0	No	Tag alder & salix with patches of marsh & encroaching tamarack & WP saplings.  The southeast peninsula has a spine of low-density mature tree cover (L-XL-P white pine & P-L tamarack) above the L3.
12	6229 - Mixed lowland shrub	0.9	No	Mixed lowland shrub cover with heavy deer browse on the dogwood & viburnum. Salix, tag alder & hawthorn present. Quaking aspen has been encroaching into the wetland.
13	6220 - Alder/willow	1.1	No	Sparse salix, tag alder, likely some marsh.
14	6220 - Alder/willow	2.9	No	Salix with some tag alder, red osier dogwood and nannyberry or wild raisin.
15	6229 - Mixed lowland shrub	1.9	No	Bog birch with some salix, and encroaching tamarack, WP, black spruce & JP saplings.
16	3204 - Mast Producing Shrub	148.6	No	Most of the stand was harvested in Feb 2011 (72-665-07-01, Opening Restoration), cutting only the JP & aspen 2"+ DBH. The management goal was to set back encroaching JP cover within the large upland opening. RP, WP & oak were left scattered across this mast-producing shrub stand. Black cherry is the majority shrub cover, with small amounts of serviceberry and hawthorn. Patches of aspen have sprouted along the perimeter. The north end of the stand was excluded from the harvest because of the sparser cover (part east of the two-track signed "Woodruff Way" had burned a few years ago). Also excluded from the harvest was a narrow strip of JP & WP poletimber between the west edge two-track and the swamp. Small wetlands occur along the stand's north and west edges
19	6220 - Alder/willow	1.3	No	Tag alder on the floodplain of the East Branch of the AuSable River.
20	6220 - Alder/willow	3.3	No	Tag alder on the floodplain of the East Branch of the AuSable River. By aerial imagery, east side of river appears to have uplands.

Compartment: 237 Year of Entry: 2017



Stand	Cover Type	Acres	Managed Site	General Comments:
21	3302 - Low Density Conifer Trees	69.8	No	The stand was part of a larger previous-YOE upland brush stand, but this portion was excluded from the 2011 opening restoration harvest in order to discourage off-road driving from the tank trail. There was heavy tracked equipment operation in the past. The stand has mast-producing shrub cover (mostly black cherry, some serviceberry), slowly expanding patches of JP, and scattered perimeter RP, NPO & quaking aspen. That encroachment has reached Low-Density Tree status. Three acres in the NW were harvested as part of 72-658-07-01, Old Grades Pine. Dredged material from Fisheries Division sand trap maintenance is stockpiled in this stand.
23	6220 - Alder/willow	7.6	No	Floodplain of the East Branch of the AuSable River. Mostly tag alder, with salix & some grey dogwood. A Fisheries Division sand trap work pad is located within the stand, northwest of the tank trail's timber bridge.
25	122 - Road/Parking Lot	2.2	No	Cleared road corridor.
26	122 - Road/Parking Lot	1.0	No	Cleared road corridor.
30	7109 - Sand (OI)	21.8	No	Tank trail just outside of the Range 30 fence. Sandy corridor with narrow strips of tree cover included.
31	3301 - Low Density Deciduous Tree	53.5	No	Swath inside the Range 30 fence was cut spring 2001 (72-024-01-02, West Range 30) for tank trail & fuel break purposes. Maintained open along the fence, with patches of oak & aspen regen encroaching from the range interior.
34	320 - Upland Shrub	177.4	No	Within fenced MPRC Range 30 area. Likely to have low-density oak, RM, aspen, JP and cherry regen scattered across the upland opening. Experiences periodic fire.
37	310 - Herbaceous Openland	6.7	No	Shallow valley opening with encroaching brushy NPO, JP & cherry.
41	310 - Herbaceous Openland	1.4	No	Grassy opening with encroaching JP & oak. Grown-over dirt piles.
42	123 - Other High Intensity Urban	62.7	No	North Down River Road corridor and fenced MATES facility.
44	790 - Other Bare/Sparsely Vegetate	8.9	No	Opening with a few brushy RP, NPO & JP. Heavy equipment maneuvers site.
45	3302 - Low Density Conifer Trees	61.6	No	Stand was harvested in fall 2009 (72-619-07-01, MATES Oak & Jack), cutting only the merch JP. The stand has patchy residual cover in spindly JP poles, large sapling JP & oak, mature NPO, cherry brush and widely scattered RP. Locally, canopy cover is >25%, but the stand averages out to non-forested, with low-density tree cover. The treatment type was a delayed removal, with the goal of releasing the advanced JP & oak regen. That was achieved, but the released material doesn't meet the forested benchmark.