

Compartment Review Presentation

Newberry Forest Management Unit

Compartment 42103 Entry Year 2018 Acreage: 3,382 County Luce Management Area: Tahguamenon Basin Wetlands

Revision Date: 2016-08-22

Stand Examiner: Matt Payment

Legal Description:

T46N R11W Sections 19 - 21, 28 - 30, & 31 - 33

Identified Planning Goals:

Maintain or improve the forest health and productivity through limited timber management while simultaneously protecting the unique natural communities found within the compartment. Treatments prescribed will increase age class and structural diversity, ensure the sustainability of the forest resource and enhance the quality of the wildlife habitat within the area. Sensitive areas around the Tahquamenon River and a few tributaries found within the compartment will be protected.

Soil and topography:

Lowland muck soils (Carbondale, Lupton and Tawas) dominate the compartment. Forested cover types on these lowland soils are mainly cedar, tamarack, swamp conifer, black spruce and treed bogs. Subtle ridges and higher ground, mainly in the southern reaches of the compartment, are comprised of fine sand loams producing forested cover types of aspen (upland and lowland), and low quality northern hardwoods. The topography of the compartment is primarily level, low ground with some higher ground in the southern portions of the compartment.

Ownership Patterns, Development, and Land Use in and Around the Compartment:

The compartment is entirely State owned. The compartment is bordered by private property to the north and to the south, while additional State owned land borders the compartment to the east and west. Land use and development are substantial to the south of the compartment with many private parcels containing permanent residences of the greater metropolitan area of McMillan and the associated suburbs. Due to the lowland nature and "inaccessibility" of the compartment boundaries will remain minimal.

Unique Natural Features:

NFI lists an occurrence of Frigga Frittilary and Osprey within the compartment. There is the potential for various wildlife such as spruce grouse, blacked-back woodpecker, wood turtle, eagle, goshawk, moose, wolf, and ebony boghaunter. There's also the potential for unique plants such as yellow pitcher plant, English sundew, black crowberry, calypso orchid, lapland buttercup, ram's head lady's slipper, and a host of others.

Archeological, Historical, and Cultural Features:

None listed.

Special Management Designations or Considerations:

The Tahquamenon River flows through the center of the compartment. No prescribed management activities will impact the communities and features associated with the river system. The western portion of Sections 19 and 30 between Syphon Creek and Laketon Slough (stands 58, 59, 61) are part of the "Tahquamenon Spreads", a unique hydrologic occurrence within the Tahquamenon River system.

Watershed and Fisheries Considerations:

Fisheries Values: Good to Excellent

Fisheries Concerns: The Tahquamenon River and Syphon, Red, East, Mud, and Laketon Slough creeks are all designated trout streams in this compartment. All are assigned the high priority stream buffer of 300 feet. Brook Trout are present in all of these streams. However, the Tahquamenon River is relatively warm in this reach so likely more suitable for coolwater species such as Northern Pike. A lot of site conditions are identified here so treatments in many stands will be limited regardless of the buffer restrictions.

Wildlife Habitat Considerations:

Compartment 103 lies in western Luce county in the Seney Sand Lake Plain ecological sub-subsection and the Tahquamenon River Basin Wetlands Management Area and black bear, gray jay, snowshoe hare and white-tailed deer and listed featured species. The compartment is also entirely within the McMillan deer yard which supports high numbers

of deer during stressful winter periods. The compartment is dominated by cedar, spruce, and swamp conifer and stands have relatively low species diversity. The Tahquamenon river runs through the compartment and serves as excellent wetland habitat and a well used travel corridor. Pre-settlement vegetation patterns appear to be consistent with current vegetation in this region of the subsection.

Cedar will be left throughout the compartment. Conifers will be left in swamp aspen stands and species and structural diversity will be maximized in final harvest spruce and fir stands. Nest and den trees, snags, and woody debris will be maintained in stands where they exist. Travel corridors along streams and drainages will be preserved during harvest. Wildlife species potentially using this compartment include white-tailed deer, moose, black bear, bobcat, gray wolf, coyote, fox, fisher, mink, beaver and otter.

Mineral Resource and Development Concerns and/or Restrictions

Surface sediments consist of peat & muck and minor coarse-textured till. There is insufficient data to determine the glacial drift thickness. The Ordovician Stonington Formation subcrops below the glacial drift. The Stonington could be used for stone, but bedrock is not near the surface here. A former sand pit is located in Section 33, in McMillan. The majority of the compartment is covered by wetlands, but there may be some sand/gravel (mostly sand) potential along the southern edge of the compartment. There is no economic oil and gas production in the UP and there is no known metallic mineral potential in this area.

Vehicle Access:

The compartment is located ¼ mile north of Highway M-28 along County Road 415. Due to the lowland aspect of the compartment, access is limited. County Road 415 provides the only passenger vehicle access through the compartment. Canadian National Railroad runs through the southern portion of the compartment. All other access to the compartment would be via boat on the Tahquamenon River.

Survey Needs:

Survey needs are dependent on access issues. If access is gained and timber management occurs, the following additional line work and associated corner establishment will be needed: N1/16 line through Sections 31 & 32. These survey needs will be prioritized once it is certain whether or not access can be acquired.

Recreational Facilities and Opportunities:

County Road 415 is used as part of the designated snowmobile trail system (Trail #492). The Tahquamenon River provides plenty of fishing opportunities within the compartment and surrounding area. Waterfowl and deer hunting are also main recreational uses of the compartment.

Fire Protection:

Fires should be small and slow growing because of hardwood and swamp conifer types. Lowland soil types and accessibility may limit the use of heavy equipment for suppression. Areas of this compartment may lend itself to modified suppression strategies, such as containment and monitoring.

Additional Compartment Information:

The following reports from the Inventory are attached:

Total Acres by Cover Type and Age Class Cover Type by Harvest Method Proposed Treatments – No Limiting Factors Proposed Treatments – With Limiting Factors Stand Details (Forested and Nonforested) Dedicated and Proposed Special Conservation Areas Site Condition Details

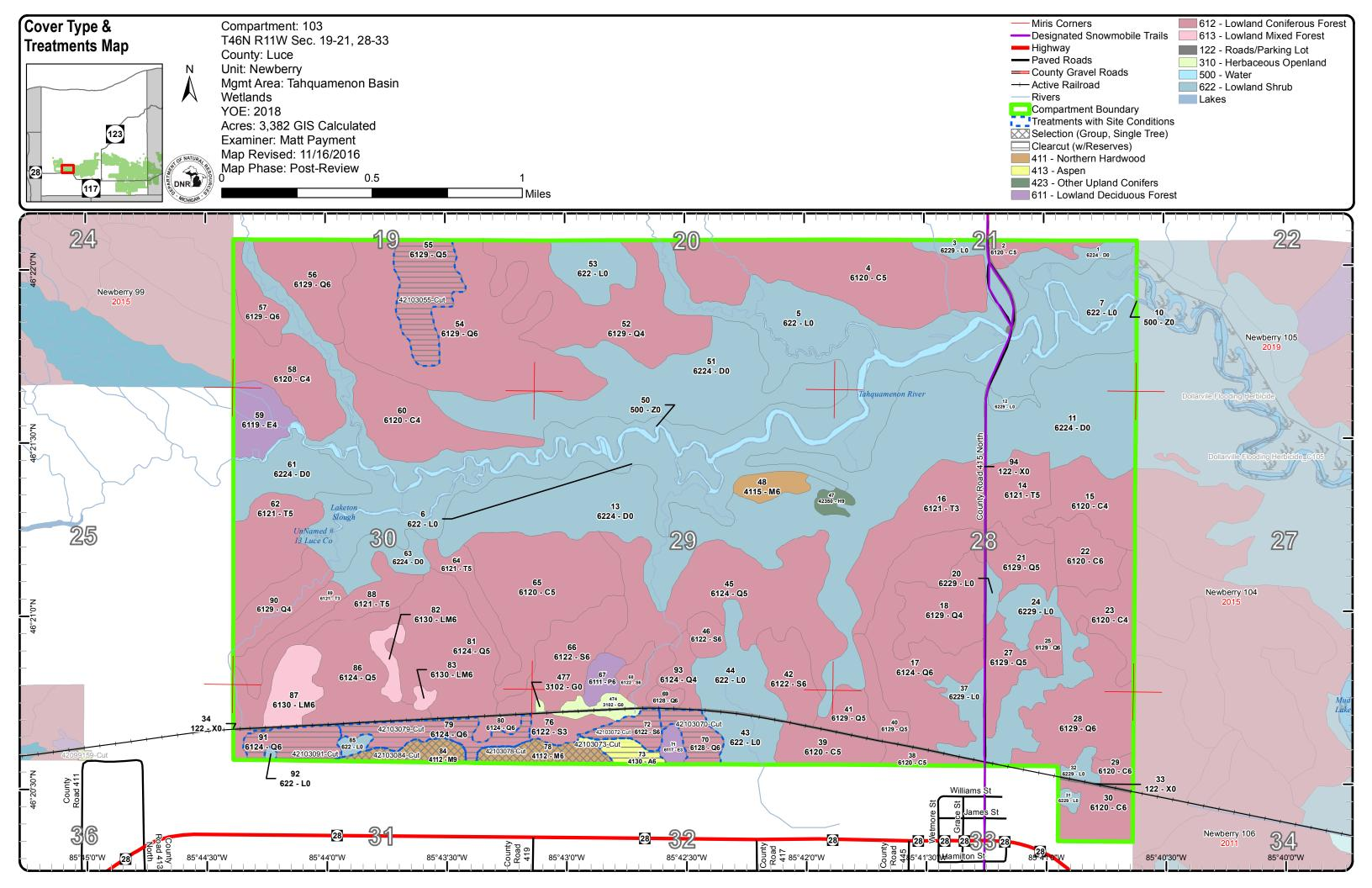
The following information is displayed, where pertinent, on the attached compartment maps:

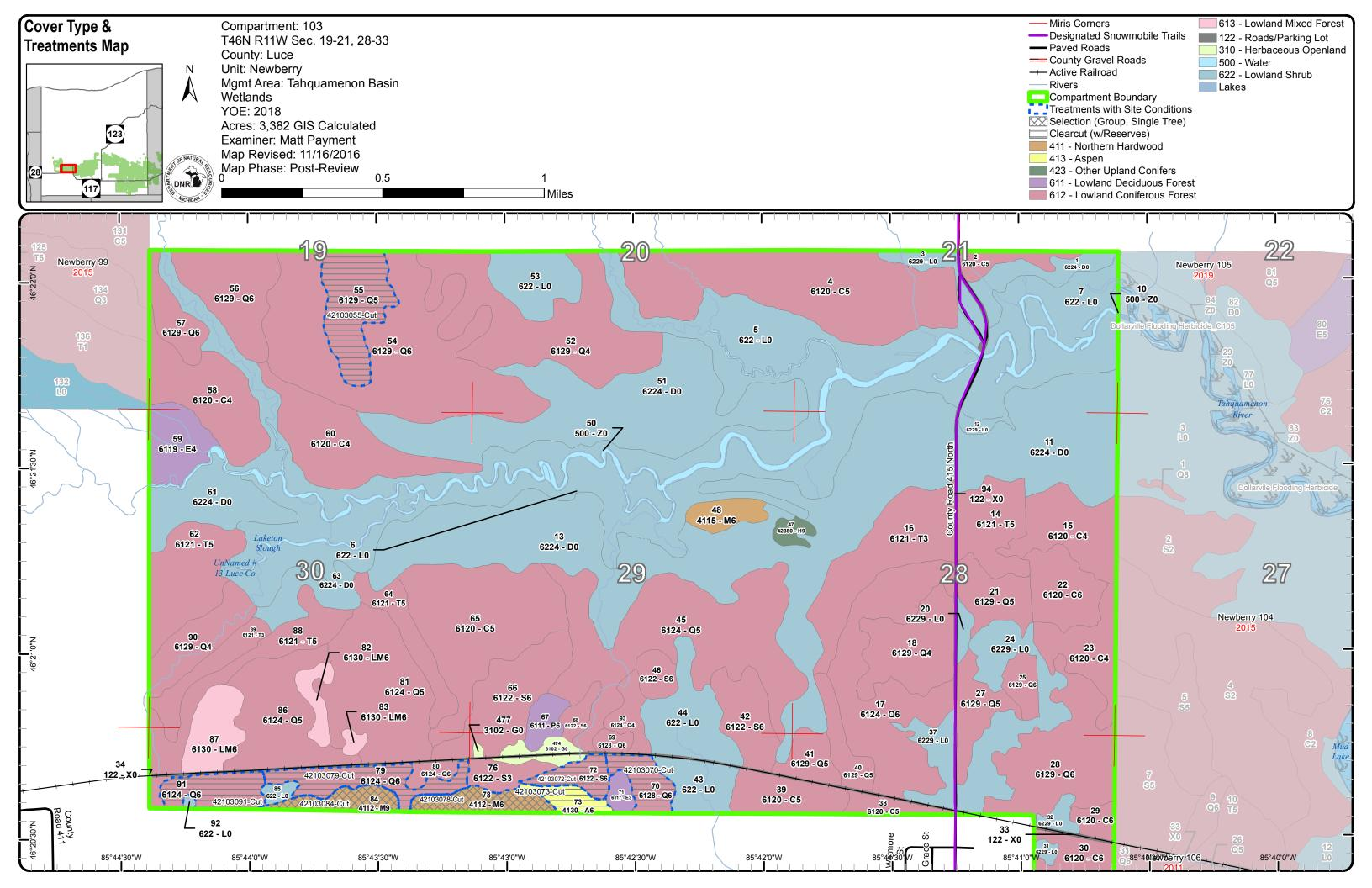
Base feature information, stand boundaries, cover types, and numbers

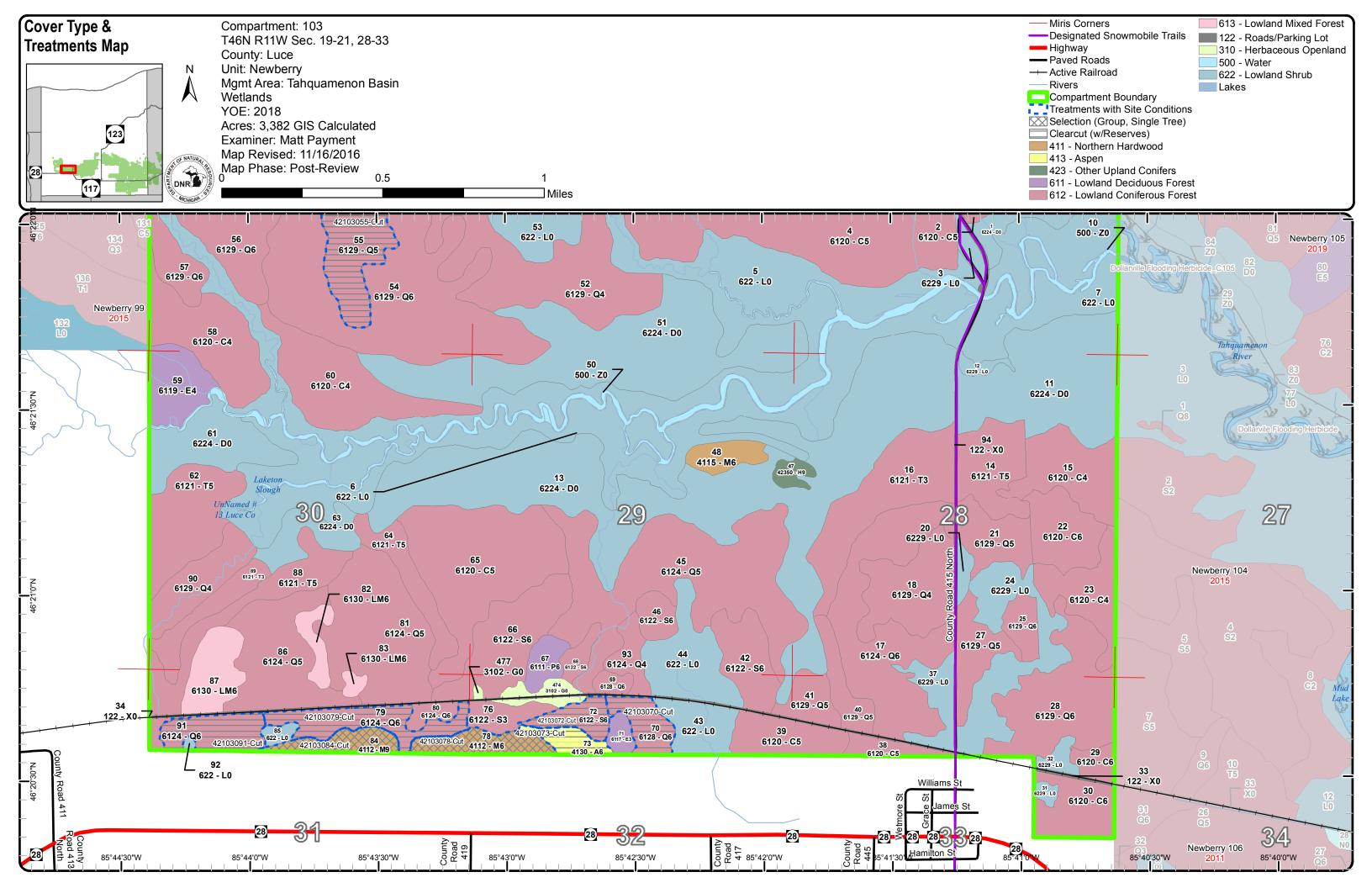
Proposed treatments

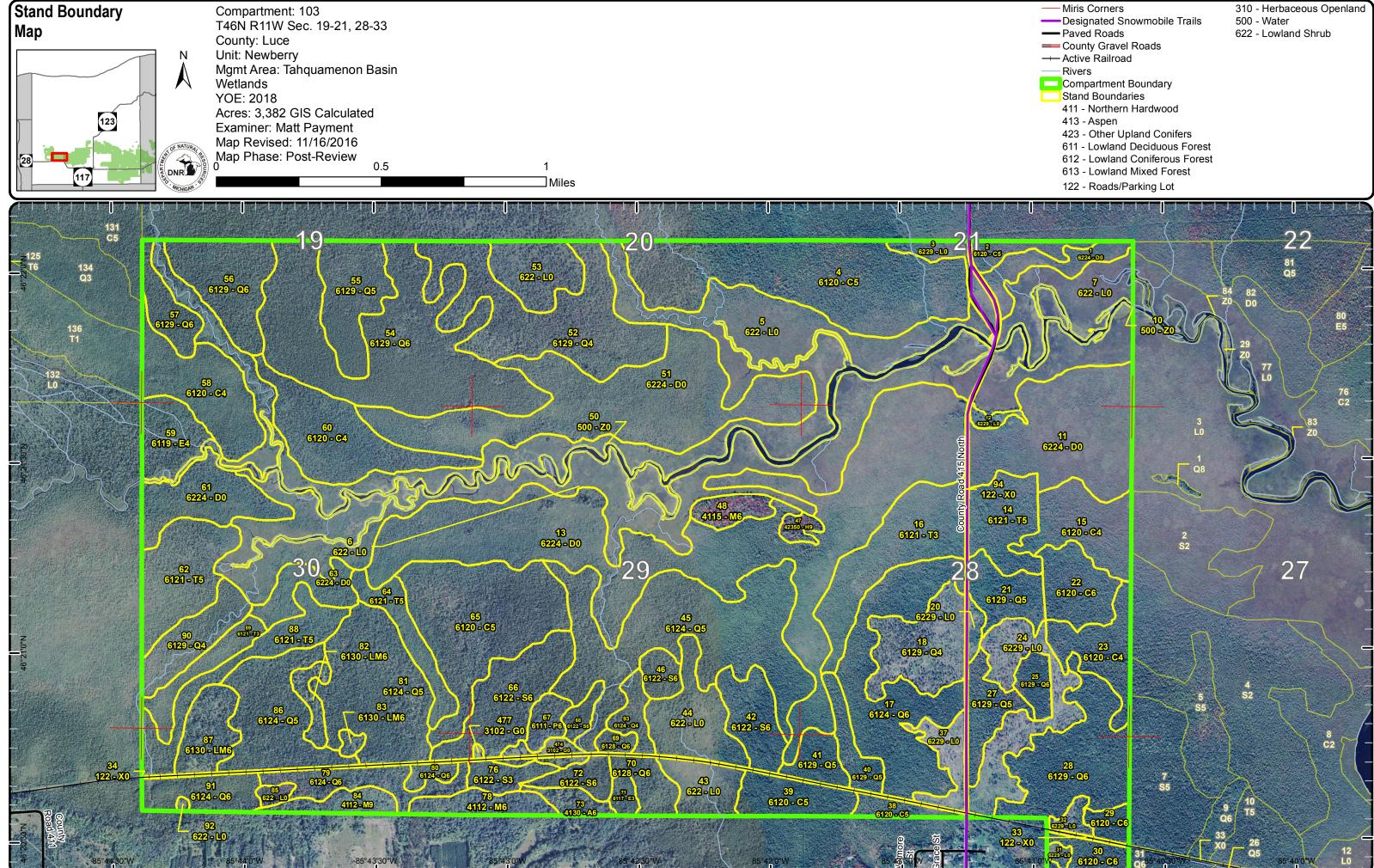
Site condition boundaries

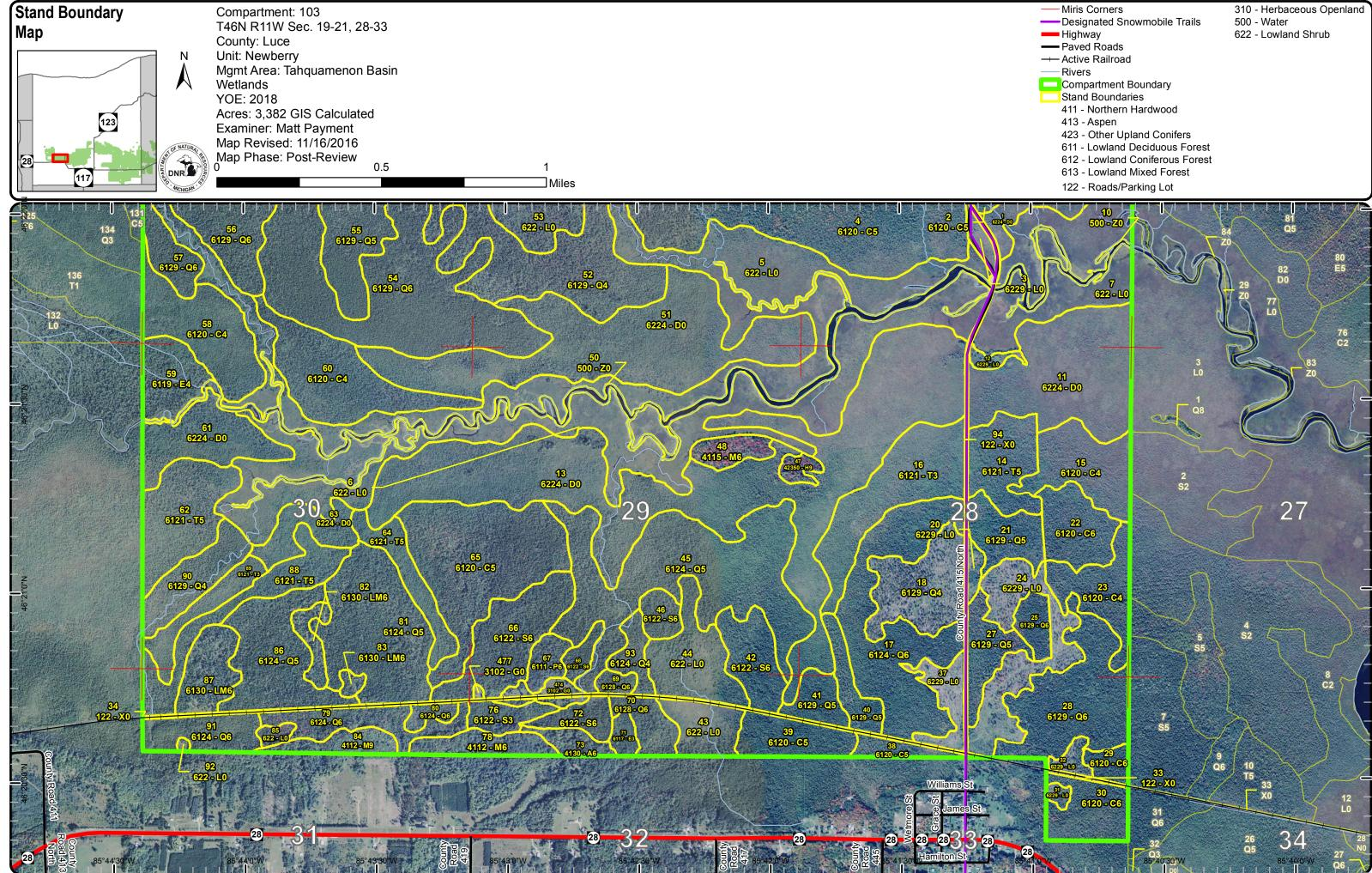
Details on the road access system

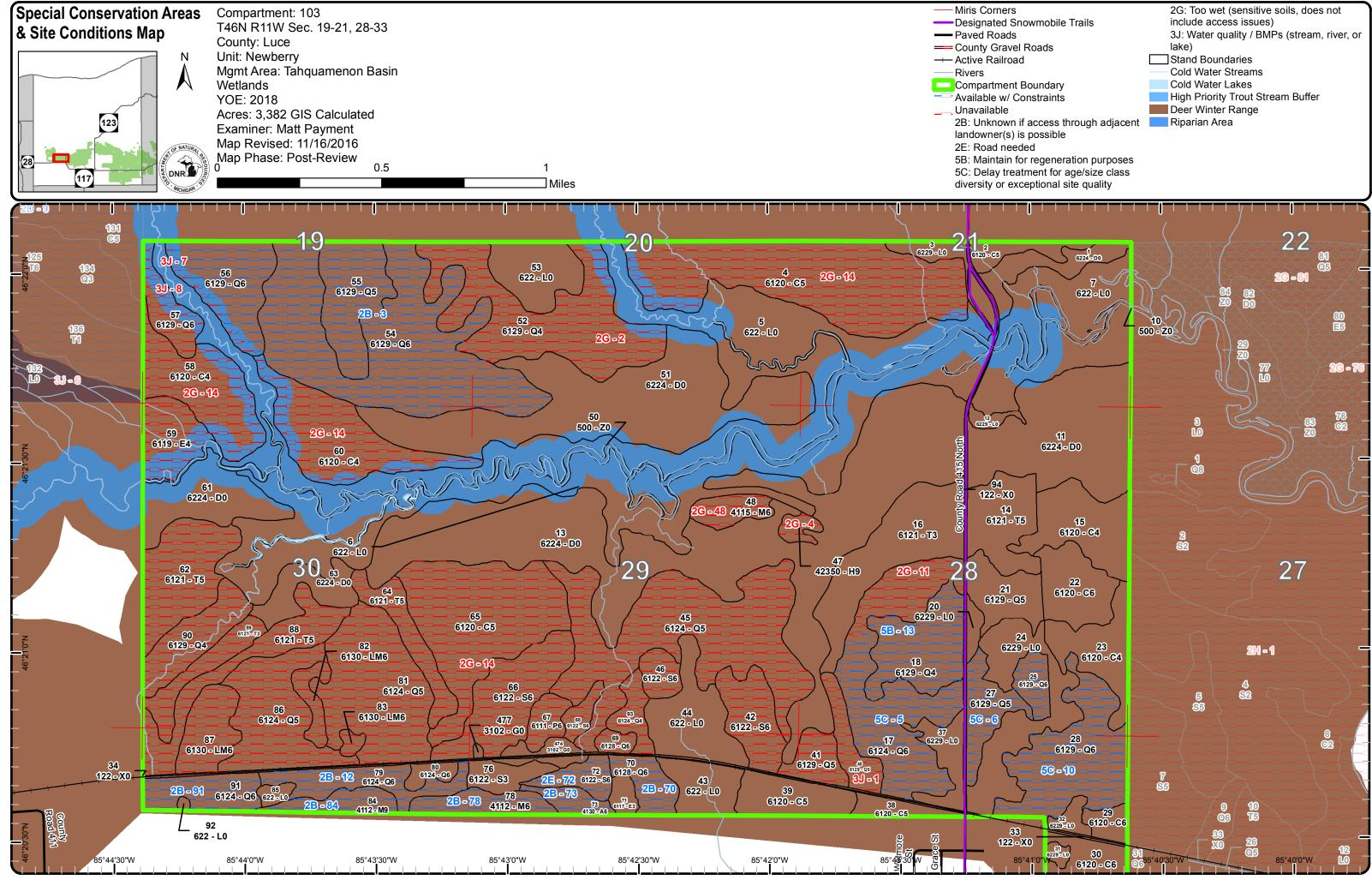


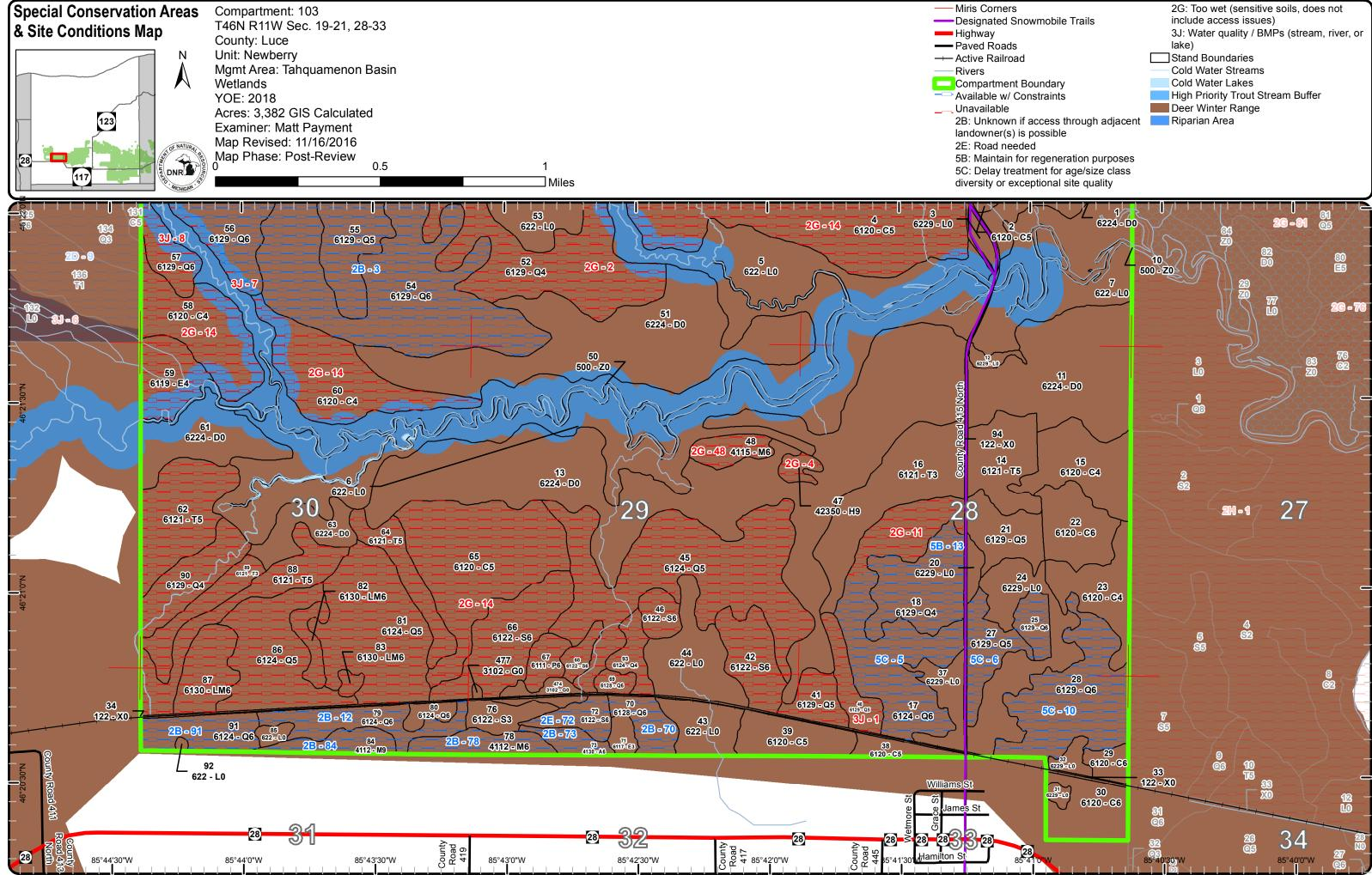






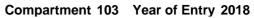






Newberry Mgt. Unit

Matt Payment : Examiner





Age Class

	Nor	is of the second second	0.5	61. **	67. 50.20	60 V#	0. 10 2. 0.	\$ \$ \$	60 R	1 ² ~ ~ ~ ~ ~ ~ ~ ~ ~ ~ ~ ~ ~ ~ ~ ~ ~ ~ ~	89 89 80 80	8° (9)	100 170,1	61. **	62/20 12	120 140 140	Of Land	DX JUSY	A LOS
Aspen	0	0	0	0	0	0	0	0	0	9	0	0	0	0	0	0	0	0	9
Cedar	0	0	0	0	0	0	0	0	0	25	254	242	0	0	0	0	0	0	520
Hemlock	0	0	0	0	0	0	0	0	0	0	0	0	0	0	0	0	0	6	6
Herbaceous Openland	10	0	0	0	0	0	0	0	0	0	0	0	0	0	0	0	0	0	10
Lowland Aspen/Balsam Poplar	0	0	0	0	0	0	0	0	10	0	0	0	0	0	0	0	0	0	10
Lowland Conifers	0	0	0	0	0	0	6	0	224	413	68	0	0	0	0	0	0	321	1031
Lowland Deciduous	0	0	0	0	0	6	0	0	0	0	26	0	0	0	0	0	0	0	32
Lowland Mixed Forest	0	0	0	0	0	0	0	24	0	13	0	0	0	0	0	0	0	0	37
Lowland Shrub	648	0	0	0	0	0	0	0	0	0	0	0	0	0	0	0	0	0	648
Lowland Spruce/Fir	0	0	0	0	0	0	12	0	0	0	12	64	0	0	0	0	0	27	115
Northern Hardwood	0	0	0	0	0	0	0	0	0	0	0	0	0	0	0	0	0	44	44
Tamarack	0	0	0	0	0	80	0	34	0	108	0	0	0	0	0	0	0	0	222
Treed Bog	616	0	0	0	0	0	0	0	0	0	0	0	0	0	0	0	0	0	616
Urban	25	0	0	0	0	0	0	0	0	0	0	0	0	0	0	0	0	0	24
Water	59	0	0	0	0	0	0	0	0	0	0	0	0	0	0	0	0	0	59
Total	1358	0	0	0	0	86	18	58	234	568	360	306	0	0	0	0	0	398	3383



Acres of Harvest

Commercial Harvest - 34 Harvests with Site Condition - 159 Next Step Harvest - 0 Habitat Cut - 0

Cover Type by Harvest Method

			Concrut	Delection Delection	an Clear out	Coed Leo	Tenenuoo	in on or other	le loure	96 ₉₀	100 (00) (00)	Sec. A
Aspen		9	0	0	0	0	0	0	0	0	9	ĺ
Lowland Conifers		105	0	0	0	0	0	0	0	0	105	
Lowland Spruce/Fir		12	0	0	0	0	0	0	0	0	12	
Northern Hardwood		0	32	0	0	0	0	0	0	0	32	
Tamarack		34	0	0	0	0	0	0	0	0	34	
	Total	161	32	0	0	0	0	0	0	0	193	

Proposed and Next Step Treatments by Method

			IS IS	Colored and a second	ouino.	oood Outo	Contraction of the second	and the strength of the streng	onionio onionio	Oren Ho	4° / 2	Se Contraction
Current		193	0	0	0	0	0	0	0	0	193	
Next Step		0	0	0	0	0	0	193	0	0	193	
	Total	193	0	0	0	0	0	193	0	0	385	

Newberry Mgt. Unit Report 3 Treatments Compartment: 103 S Year of Entry: 2018
a n Treatment Acres Stand Size Stand BA Treatment Treatment Cover Type Age Approva d Name CoverType Density Age Range Type Method Objective Structure Status
14 42103014-Cut 33.9 6121 - Tamarack Poletimber 67 51-80 Harvest Clearcut with 612 - Lowland Even-Aged Draft Fie Medium Retention Coniferous Bounda Forest
Habitat Cut: No Site Condition: Prescription Remove all tamarack, spruce and cedar. Leave some small pockets of cedar throughout the stand. Specs: Specifier
<u>Next Step</u> Monitoring, Natural Regen (Intermediate) <u>Treatments:</u>
Acceptable Lowland mixed confer species. Regen:
Other Comment:
Proposed Start Date: 10/01/2017
55 42103055-Cut 41.4 6129 - Mixed Poletimber 84 51-80 Harvest Clearcut with 612 - Lowland Even-Aged Draft Field Coniferous Lowland Medium Forest Forest
Habitat Cut: No Site Condition: Unknown Access Prescription Remove all species except for cedar. Leave all hemlock where it exists. Winter cut only. Specs: Specs: Species except for cedar.
<u>Next Step</u> Monitoring, Natural Regen (Re-Inventory) <u>Treatments:</u>
Acceptable mixed lowland conifers Regen:
Other Comment:
Proposed Start Date: 10/01/2017
70 42103070-Cut 15.2 6128 - Lowland Poletimber 83 81-110 Harvest Clearcut with 613 - Lowland Even-Aged Draft Field Coniferous, Mixed Well Well Retention Mixed Forest Boundation Deciduous Boundation Boundation Boundation Boundation Boundation
Habitat Cut: No Site Condition: Unknown Access
Prescription Cut all species present. Leave all cedar and hemlock. Railroad blocks access from the north and the east has water issues blocking access Specs: Winter cut only.
<u>Next Step</u> Monitoring, Natural Regen (Re-Inventory) <u>Treatments:</u>
Acceptable mixed lowland species. Regen:
Other Comment:
Proposed Start Date: 10/01/2017
72 42103072-Cut 12.3 6122 - Black Spruce Poletimber 91 111- Harvest Clearcut 6122 - Black Even-Aged Draft Fie Well 140 Spruce Bounda
Habitat Cut: No Site Condition: Road Needed Sprace Sprace Boundary
Prescription Cut everything except cedar and hemlock. Winter cut only. Specs: Cut when surrounding stands are harvested. Access limited to the private from the south.
<u>Next Step</u> Monitoring, Natural Regen (Re-Inventory) <u>Treatments:</u>
<u>Acceptable</u> black spruce or mixed lowland conifers. <u>Regen:</u>
Other Comment:
Proposed Start Date: 10/01/2017

S t		Ne	wberry Mgt. Unit		Re	eport 3	Treatme	nts	•	ment: 103 Entry: 2018	OF NATURAL PRODUCTS
a n d	Treatmen Name	Acres	Stand CoverType	Size Density	Stand Age	BA Range	Treatment Type	Treatment Method	Cover Type Objective	Age Structure	Approval Status
73	42103073-0	ut 9.4	4130 - Aspen	Poletimber Well	· 83	81-110	Harvest	Clearcut with Retention	413 - Aspen	Even-Aged	Draft Field Boundary
-	<u>cs:</u> Acc	everything e ess is difficu	Site Condition except cedar and he lit, will have to be fro Acreage will becom	- mlock if it ex om the south	ists. W throug	/inter cut of h private.	Survey work no	eeded as well. Sma	all acreage stand v	vith areas that	have seeps
	<u>Step</u> Mor tments:	itoring, Natu	ural Regen (Re-Inve	ntory)							
<u>Acce</u> Rege		en and or m	ixed deciduous spec	cies are acce	eptable	regenerat	tion.				
<u>Othe</u> Com	er Iment:										
<u>Prop</u>	osed Start D	<u>ate:</u> 10/0	1/2017								
78	42103078-C	ut 17.8	4112 - Maple, Beech, Cherry Association	Poletimber Well	· 104	111- 140	Harvest	Single Tree Selection	411 - Northern Hardwood	Uneven- Aged	Draft Field Boundary
<u>Hab</u>	itat Cut: No)	Site Condition	: Unknow	n Acc	ess					
<u>Pres</u> Spec	<u>cs:</u> avei Lea	age in the a ve any ceda	er quality overstory a treas with better over ar and hemlock if pre the south through th	rstory quality esent. Winte	/. er cut o	nly.				residual basal	area of 80 on
Next			ural Regen (Re-Inve	•		.ess could	be infined. St	arvey work is neede	a also.		
Trea	tments:	U.	ũ (
<u>Acce</u> <u>Reg</u> e	eptable Mixe en:	ed northern h	hardwoods.								
<u>Othe</u> Com	er Iment:										
<u>Prop</u>	osed Start D	<u>ate:</u> 10/0	1/2017								
79	42103079-C	ut 27.4	6124 - Lowland Spruce-Fir	Poletimber Well	· 79	51-80	Harvest	Clearcut with Retention	612 - Lowland Coniferous Forest	Even-Aged	Draft Field Boundary
<u>Hab</u>	itat Cut: No)	Site Condition	: Unknow	n Acc	ess					
<u>Pres</u> Spec	<u>cs:</u> Win Acc	ter cut only. ess will be d	cies present leaving lifficult with a good s hillside. Harvest wit	lope and priv	vate to	the south	and the railroa		ne wet areas arou	nd the edges a	long with
	<u>Step</u> Mor tments:	itoring, Natu	ural Regen (Re-Inve	ntory)							
<u>Acce</u> Rege	eptable Mixe en:	ed lowland c	onifers.								
<u>Othe</u> Com	er iment:										
<u>Prop</u>	osed Start D	<u>ate:</u> 10/0	1/2017								

d d d d d d d d d d d d d d	Leave a Access ep Monitor ents: ble Norther	all cedar a difficult w ring, Natur m Hardwo	Stand CoverType 4112 - Maple, Beech, Cherry Association Site Condition the a residual basal and hemlock. Wint vill have to be from ral Regen (Re-Inver- bods	area of 70 so ter cut only. the south the	• 107 • 107 • /n Acc		Treatment Type Harvest	Treatment Method Single Tree Selection	Cover Type Objective	Age Structure Uneven- Aged	Approval Status Draft Field Boundary
Habitat Prescript Specs: Jext Step Treatmer Acceptat Regen: Other Commen Proposed	t Cut: No tion Selecti Leave a Access ap_ Monitor ble Norther nt:	ion cut wit all cedar a difficult w ring, Natur rn Hardwo	Beech, Cherry Association Site Condition th a residual basal and hemlock. Wint will have to be from ral Regen (Re-Inve	Well area of 70 so ther cut only. the south the	vn Acc q ft.	140		Selection	Hardwood	Aged	
Prescript Specs: lext Step reatmer Acceptat Regen: Other Commen Proposed	<u>tion</u> Selecti Leave a Access <u>ep</u> Monitor <u>ents:</u> <u>ble</u> Norther	all cedar a difficult w ring, Natur m Hardwo	h a residual basal Ind hemlock. Wint Vill have to be from ral Regen (Re-Inve	area of 70 so ter cut only. the south the	q ft.		ut when surroun	nding stands are ha	arvested. Survey	work needed.	
Specs: lext Step reatmer Acceptat Regen: Other Commen Proposed	Leave a Access ep_ Monitor ents: ble_ Norther	all cedar a difficult w ring, Natur m Hardwo	and hemlock. Wint vill have to be from ral Regen (Re-Inve ods	ter cut only. the south the		rivate. Cu	ut when surroun	iding stands are ha	arvested. Survey	work needed.	
reatmer Acceptat Regen: Other Commen Proposed	<u>nts:</u> <u>ble</u> Norther <u>nt:</u>	rn Hardwo	ods	entory)							
Acceptab Regen: Other Commen Proposed	ble Norther										
Regen: <u>Other</u> Commen Proposed	<u>nt:</u>										
Commen Proposed		<u> </u>	1/2017								
	d Start Date:	<u>:</u> 10/01	1/2017								
91 421											
	103091-Cut	20.9	6124 - Lowland Spruce-Fir	Poletimber Well	[.] 93	111- 140	Harvest	Clearcut with Retention	612 - Lowland Coniferous Forest	Even-Aged	Draft Field Boundary
labitat	<u>t Cut:</u> No		Site Condition	<u>n:</u> Unknow	n Acc	ess					
	<u>tion</u> Remov	e all speci	ies present. Leave	e any white p	ine, her	nlock, and	d cedar. Winter	r cut only.			
Specs:	Accoss	will be dif	fficult. Some smal	ll drainagae w	vithin ct	and Stor	por clope to the	a couth			
				0	viunin Su	anu. Stee	eper slope to the	e south.			
lext Ster reatmer		ring, Natur	ral Regen (Re-Inve	entory)							
<u>Acceptab</u> Regen:	ble_Mixed l	owland co	niferous.								
<u>)ther</u> Commen	<u>nt:</u>										
roposed	d Start Date:	<u>:</u> 10/01	1/2017								
To	otal Treatme	nt	92.5								

Compartment: 103 Year of Entry: 2018

Matt Payment : Examiner

Availability for Management

Total	Acres	Acres Avail	Acres	D	ominaı	nt Site	e Con	dition	5	
Acres	Available	With Condition	Not Available		2B	2E	5B	5C	2G	3J
9	0	9	0	Aspen	9					
519	179	0	340	Cedar					340	
6	0	0	6	Hemlock					6	
10	10	0	0	Herbaceous Openland						
10	0	0	10	Lowland Aspen/Balsam Poplar					10	
1030	29	509	492	Lowland Conifers	301		44	164	464	27
31	6	0	26	Lowland Deciduous					26	
37	0	0	37	Lowland Mixed Forest					37	
648	648	0	0	Lowland Shrub						
116	12	12	92	Lowland Spruce/Fir		12			92	
44	0	32	12	Northern Hardwood	32				12	
222	95	0	127	Tamarack					127	
616	616	0	0	Treed Bog						
25	25	0	0	Urban						
59	59	0	0	Water						
3,382	1,678	563	1,141	Total Forested Acres	343	12	44	164	1,113	27
	50%	17%	34%	Relative Percent						

*Due to limitations in the current Site Conditions Analysis tool, all nonforested acres are considered available. Future development will enable analysis of nonforested types.

Site No.	Dominant Site Cond Availability	Dominant Site Condition	Acres	Other Site Condition	Other Site Condition	Other Site Condition	Other Site Condition
1	Unavailable	3J: Water quality / BMPs (stream, river, or lake)	16	Unspecified	Unspecified	Unspecified	Unspecified
	Comments: Small stream runs tl	hrough the middle of the stan	d.				
2	Unavailable	2G: Too wet (sensitive soils, does not include access issues)	98	Unspecified	Unspecified	Unspecified	Unspecified
	Comments:	400033 1334037					

		vberry Mgt. Unit yment : Examiner		Report 4 – Site Cor	nditions	Compartment: 103 Year of Entry: 2018		
3	Available	2B: Unknown if access through adjacent landowner(s) is possible	235	2E: Road needed	2I: Survey needed	Unspecified	Unspecified	
(Comments:							
4	Unavailable	2G: Too wet (sensitive soils, does not include access issues)	6	3J: Water quality / BMPs (stream, river, or lake)	Unspecified	Unspecified	Unspecified	
	Comments:							
5	Available	5C: Delay treatment for age/size class diversity or exceptional site quality	63	5B: Maintain for regeneration purposes	5F: Evaluated for Forest Health Considerations	Unspecified	Unspecified	
	Comments: Evaluated for SBW	<i>.</i>						
6	Available	5C: Delay treatment for age/size class diversity or exceptional site quality	33	5B: Maintain for regeneration purposes	Unspecified	Unspecified	Unspecified	
	Comments:							
7	Unavailable	3J: Water quality / BMPs (stream, river, or lake)	6	2I: Survey needed	Unspecified	Unspecified	Unspecified	
(Comments:							
8	Unavailable	3J: Water quality / BMPs (stream, river, or lake)	6	Unspecified	Unspecified	Unspecified	Unspecified	
(Comments:							

		vberry Mgt. Unit yment : Examiner		Report 4 – Site Cone	ditions	Compartment: 103 Year of Entry: 2018		
10	Available	5C: Delay treatment for age/size class diversity or exceptional site quality	68	5B: Maintain for regeneration purposes	Unspecified	Unspecified	Unspecified	
	Comments: Allow regeneration stands.	in surrounding harvested stanc	ls more	e time to grow before cutting.	Also to allow for a more	diverse age class system	within the surrounding	
11	Unavailable	2G: Too wet (sensitive soils, does not include access issues)	27	Unspecified	Unspecified	Unspecified	Unspecified	
	Comments:							
12	Available	2B: Unknown if access through adjacent landowner(s) is possible	27	Unspecified	Unspecified	Unspecified	Unspecified	
	Comments:							
13	Available	5B: Maintain for regeneration purposes	44	Unspecified	Unspecified	Unspecified	Unspecified	
	Comments:							
14	Unavailable	2G: Too wet (sensitive soils, does not include access issues)	971	3J: Water quality / BMPs (stream, river, or lake)	Unspecified	Unspecified	Unspecified	
	Comments:							

		vberry Mgt. Unit yment : Examiner		Report 4 – Site Condi	tions	Compartment: 10 Year of Entry: 201	
48	Unavailable	2G: Too wet (sensitive soils, does not include access issues)	12	3J: Water quality / BMPs (stream, river, or lake)	Unspecified	Unspecified	Unspecified
Co	omments:						
70	Available	2B: Unknown if access through adjacent landowner(s) is possible	15	2I: Survey needed	Unspecified	Unspecified	Unspecified
Co	omments:						
72	Available	2E: Road needed	12	Unspecified	Unspecified	Unspecified	Unspecified
Co	omments:						
73	Available	2B: Unknown if access through adjacent landowner(s) is possible	9	2I: Survey needed	Unspecified	Unspecified	Unspecified
Co	omments:						
78	Available	2B: Unknown if access through adjacent landowner(s) is possible	18	2I: Survey needed	Unspecified	Unspecified	Unspecified
Co	omments:						
84	Available	2B: Unknown if access through adjacent landowner(s) is possible	14	2I: Survey needed	Unspecified	Unspecified	Unspecified
Co	omments:						

		wberry Mgt. Unit ayment : Examiner		Report 4 – Site Co	onditions	Compartment: 103 Year of Entry: 2018		
91	Available	2B: Unknown if access through adjacent landowner(s) is possible	24	Unspecified	2I: Survey needed	Unspecified	Unspecified	
C	omments:							



Report 5 – PROPOSED SPECIAL CONSERVATION AREA* (SCA) DETAILS

* This is a partial list of SCAs for this compartment. Not included are those areas identified under other Department initiatives (Natural Rivers, Deer Wintering Areas, etc.). Those will be identified in separate, future map and report products.

SCA Name SCA Category Detail Type Recommendation Acres

Comments



Report 6 – EXISTING SPECIAL CONSERVATION AREA DETAILS

* This is a list of SCA's for this compartment along with a 1/4 mile buffer surrounding the compartment. Refer to the Special Conservation Area Map for locations of the below listed Conservation Areas.

Conservatio Area	on Type	Description	ERA = Ecological Reference Area HCVA = High Conservation Value Area SCA = Special Conservation Area
SCA	Cold Water Lake	A coldwater lake has temperature and dissolved oxygen conditions stocked trout populations and those of other coldwater fish speci- conditions for coldwater fishes may occur in Michigan lakes if the groundwater inflows, or are located in colder (northern) areas of Director's action and designated as trout resources by Fisheries	ies to persist from year to year. Suitable ey are relatively deep, have substantial the state. Such lakes are established by
SCA	Cold Water Stream	A coldwater stream has temperature and dissolved oxygen cond stocked trout populations and those of other coldwater fish speci year to year. Coldwater streams in Michigan typically provide the contributions of groundwater to their stream flows. Such streams designated as trout resources by Fisheries Order 210.	ies (e.g., slimy sculpin) to persist from ese conditions due to substantial
SCA	Habitat Area	An area that provide some specific need for the life cycle of wildl and Waterfowl Production Areas, deer wintering complexes in lo openings and savannas. Habitat areas are distinct from critical h endangered or threatened species (such as Kirtland's warbler or general in nature, are not primarily associated with threatened of covered by species recovery plans that are developed in cooper-	wland conifer communities, grassland abitat designated for recovery of piping plover areas) in that they are more r endangered species, and are not
SCA	Riparian Area	A transitional area between aquatic and terrestrial ecosystems in influences the aquatic ecosystem and vice-versa. Because of the streams and open water wetlands, riparian areas harbor a high o communities are ecologically and socially significant in their effe as aesthetics, habitat, bank stability, timber production, and their	e unique conditions adjacent to lakes, liversity of plants and wildlife. Riparian cts on water quality and quantity, as well

S t	Newberry	Newberry Mgt. Unit			– Forested	Stands Compartment: 103 Year of Entry: 2018
a n d	Level 4 Cover Type	Size Density	Acres	Stand Age	BA Range	General Comments:
2	6120 - Lowland Cedar	Poletimber Medium	11.1	99	1-50	Very wet poor quality cedar stand. Borderline becoming a treed bog. Cedar is all very small and stunted. There are a lot of dead tops throughout the stand. There is a small creek running through the stand on the west side.
4	6120 - Lowland Cedar	Poletimber Medium	133.0	99	1-50	Stand is comprised mainly of shorter poor quality cedar. Stand is significantly more west on the east side but has wet areas throughout the whole stand. There are some thicker spots with black spruce and cedar in pockets. Thickest part right in the middle of the stand. There is a small creek the runs through the stand. Also an old ice road comes into the north side of the stand and head to the west. Past inventory indicated that the stand was cut in early 1900's based on old photos and notes.
14	6121 - Tamarack	Poletimber Medium	33.9	67	51-80	The same as previous inventory small diameter tamarack with a component of cedar and black spruce. More of a solid tamarack stand near the county road. Wet stand. Lots of dead or nearly dead tamarack (larch casebearer - 1998-1999). Basal area varies throughout the stand. Older tamarack was hit by the outbreak , leaving the younger tamarack. A few smaller pockets of younger Tamarack had some signs of Larch beetle damage but it was not severe.
15	6120 - Lowland Cedar	Poletimber Poor	39.7	99	1-50	Stand has low quality cedar, some tamarack and small amount of black spruce mixed throughout. Dead tops present throughout the stand. Tag alder and cedar dominate the understory with tamarack around the edges of the stand.
16	6121 - Tamarack	Sapling Well	60.8	47	81-110	Poor quality stunted tamarack stand that has a bog bottom. Thicker areas to the west side of stand. Tag alder understory. Signs of old ice road through the northern part the stand running east and west.
17	6124 - Lowland Spruce- Fir	Poletimber Well	89.7	84	51-80	Small diameters, thicker understory of advanced regeneration (balsam, spruce, and some cedar). Majority of the stand is a Q5 overstory of spruce and tamarack with a thick understory. Pockets of Q6 throughout the stand. Retaining this stand will help reduce the visual impact of the adjacent harvests. This stand should be checked in 10-20 years once the advanced understory has put on some additional growth. To harvest now would create excessive damage to the understory.
18	6129 - Mixed Coniferous Lowland Forest	Poletimber Poor	44.1	91	Unspecified	Stand has mainly larger cedar and some small pockets of spruce and balsam fir left throughout from the harvest. The new regeneration coming in is spruce, balsam, some lowland aspen and balsam fir coming in. The larger cedar and spruce are over top of the new regeneration coming in. The Western boundary of the stand follows the more open canopy and the higher cedar component (stand 17). Management objective is Q - mixed swamp conifer. Any combination of a lowland conifer species mix is acceptable alternative management objective.
						Stand harvested as sale #021-08-01, "McMillan Mix". Completed 06/06/2014.

S t	Newberry	/ Mgt. Unit		Report 7	– Forested	Stands Compartment: 103 Year of Entry: 2018
a n d	Level 4 Cover Type	Size Density	Acres	Stand Age	BA Range	General Comments:
21	6129 - Mixed Coniferous Lowland Forest	Poletimber Medium	23.6	84	51-80	Stand is a mix of cedar, tamarack, and black spruce with a tag alder, cedar, spruce, understory. Many tamarack are dead throughout the stand. Some thicker patches of tamarack closer to the road. There are some open areas in the stand as well. Southern edge is more open sparsely scattered trees.
22	6120 - Lowland Cedar	Poletimber Well	29.5	94	51-80	Thick stand of cedar with some open areas that have tamarack and spruce mixed in with the cedar. Cedar and black spruce in the understory. Stand was cut through in the early 1900's (1920's?) along with the majority of the area.
23	6120 - Lowland Cedar	Poletimber Poor	30.6	94	1-50	Stand is mainly larger cedar with a component of younger black spruce and tamarack to make it a two aged stand. There are some trace amounts of red maple in the stand on the east side going into C104. Slight elevation change in the middle of the stand. Stand was cut in the past, around the 1920's. Some good cedar regeneration. Open stand in many areas. Wet.
25	6129 - Mixed Coniferous Lowland Forest	Poletimber Well	11.1	86	81-110	Small diameter mixed conifer stand with a good cedar component. The stand was cut in the early 1900's (1920's?) Lots of dead tamarack (larch casebearer - 1999). Areas with younger spruce and tamarack and pockets of more mature spruce. Many parts of the stand have a "scattered" or semi open overstory with a thick understory. Thick pockets of cedar. Areas with good cedar regeneration. Stand was delineated from adjacent stands that have been prescribed for harvest. Due to the cedar component and the thicker, advanced understory. Treating this stand at this time would damage a large portion of the advanced regeneration. Holding the stand will provide for diversity and aid in visual concerns with adjacent harvests. Would hold stand for age class diversity and allow the advanced regeneration to grow more in the stand and in the cutting around
27	6129 - Mixed Coniferous Lowland Forest	Poletimber Medium	21.5	84	1-50	Spruce, cedar and tamarack with some smaller diameter balsam. Thick understory of the same species. Some areas in the stand that are smaller diameter and more open. Two aged stand with thick healthy understory. Scattered large diameter spruce. More cedar further east in the stand. Stand will aid in buffering the visual impact of the adjacent harvests from the county road. Check in 10-20 years for harvest once the understory is more mature in the stand and the stands that were harvested around it. Hold for age class diversity.
28	6129 - Mixed Coniferous Lowland Forest	Poletimber Well	68.4	86	81-110	Small diameter mixed conifer stand with a good cedar component. The stand was cut in the early 1900's (1920's?) Lots of dead tamarack (larch casebearer - 1999). Areas with younger spruce and tamarack and pockets of more mature spruce. Many parts of the stand have a "scattered" or semi open overstory with a thick understory. Thick pockets of cedar. Areas with good cedar regeneration. Treating this stand at this time would damage a large portion of the advanced regeneration. Holding the stand will provide for diversity and aid in visual concerns with adjacent harvests. Look at stand in 10-20 years to harvest. Hold for age class diversity. Harvest stand if spruce budworm becomes a factor.

S t	Newberry	Mgt. Unit		Report 7	– Forested	Stands Compartment: 103 Year of Entry: 2018
a n d	Level 4 Cover Type	Size Density	Acres	Stand Age	BA Range	General Comments:
29	6120 - Lowland Cedar	Poletimber Well	7.8	109	141-170	Cedar stand with balsam and spruce component. Pockets of large diameter cedar. Some open areas with good cedar regeneration. A few dead trees throughout the stand. Ground is considerably wet.
30	6120 - Lowland Cedar	Poletimber Well	26.7	109	141-170	Stand mainly consists of cedar with a spruce and balsam component scattered throughout. Pockets of larger cedar present in the stand along with some good cedar regeneration. Old logging / ice road runs through a portion of the stand. Some trace amounts of aspen and red maple in the southwest corner of the stand. Access to the stand is blocked by railroad tracks and private property.
38	6120 - Lowland Cedar	Poletimber Medium	9.1	97	1-50	Low quality cedar stand with some tamarack and spruce mixed throughout. Stand is very wet. Small creek running north through the stand. Access will be difficult from the south through private but could be accessed on the east end of the stand.
39	6120 - Lowland Cedar	Poletimber Medium	24.8	87	51-80	Stand has high variability. Open areas with short open grown trees, pockets of spruce, and other areas of swamp conifer typically found in this area. Fairly wet ground. Quality varies throughout the stand. Access is questionable through lowground on private land to the south. Many pockets of younger regeneration within the stand. Carbondale, Lupton and Tawas mucks.
40	6129 - Mixed Coniferous Lowland Forest	Poletimber Medium	15.7	75	1-50	Stand is mainly Tamarack and black spruce with some cedar mixed in throughout and concentrated more on the southern end of the stand. Most of the larger Tamarack has died throughout the stand but the smaller diameter poles are still looking healthy. There is a small stream that flows through the stand to going north to the Tahquamenon River.
41	6129 - Mixed Coniferous Lowland Forest	Poletimber Medium	14.3	84	1-50	Stand is mainly black spruce and tamarack with some cedar mixed throughout. Heavy understory of same species as the overstory. Access would be tough with railroad tracks to the south. Access would be from the east through stand 40.
42	6122 - Black Spruce	Poletimber Well	27.3	97	81-110	Fairly nice black spruce stand. Thick in most of the southern portion of the stand. Lots of spruce less than 4 inches in diameter. Some open areas further north in the stand. Mature spruce. Prescribed for a final harvest with a management objective of black spruce. Acceptable alternative management objective of mixed swamp conifer. Access to the stand is from east along the north side of the railroad. At least one culvert will be needed for a creek crossing. Areas of advanced balsam and spruce regeneration in the stand should be protected if stand is harvested. More remote location. Visual impact is not a concern. Road into the stand for harvesting will be blocked and obliterated after sale is complete.
45	6124 - Lowland Spruce- Fir	Poletimber Medium	132.9	85	1-50	Semi open stand. Pockets of cedar and other pockets of spruce and balsam. Understory is a mix of balsam, spruce, tag alder and cedar. Quality decreases the further north in the stand. Northeast portion of the stand is primarily tamarack with some mortality. Understory is thick in spots. Possibly treat east half of stand with stand 42 if it is prescribed. Streams and drainages throughout the stand may make treating portions difficult.

S t	Newberry	v Mgt. Unit		Report 7	– Forested	Stands Compartment: 103 Year of Entry: 2018	DNR DNR	
a n d	Level 4 Cover Type	Size Density	Acres	Stand Age	BA Range	General Comments:	HE MICHIGAN	
46	6122 - Black Spruce	Poletimber Well	10.1	109	111-140	Small acreage but has some nice black spruce in tamarack in the stand is all but dead and blown balsam fir understory in blow down areas. Ha prescribed stands to the south are managed this Access is very questionable.	over. Thick rvest if the	
47	42350 - Upland Hemlock	Sawtimber Well	5.7	134	51-80	Small knob of mixed conifer, primarily hemlock, ir the treed bog. Stand consists of hemlock, white spruce over smaller red maple, cedar and bals understory throughout. Cedar regeneration along the stand. Real mix of species. Only real access by snowmobile or via the river.	pine and tall sam. Thick g the edges of	
48	4115 - Y.Birch, Hemlock NH	Poletimber Well	12.3	112	111-140	and small balsam. Large diameter hemlock and 20+ inches). Center of the stand is mainly M6/N west end is spruce, white pine, hemlock, and trac cedar. Isolated island of timber with absolutely	red maple stand with a thick edge of hemlock, white pine, nall balsam. Large diameter hemlock and white pine (16- nches). Center of the stand is mainly M6/M9. Extreme nd is spruce, white pine, hemlock, and trace amounts of r. Isolated island of timber with absolutely no access. ue large diameter characteristic to the stand, bordering along the Tahquamenon River.	
52	6129 - Mixed Coniferous Lowland Forest	Poletimber Poor	98.0	84	1-50	Poor, low quality spruce and cedar with a few Southern reaches of the stand turn into more of Stand is very open in spots. Cedar has some Access would be very difficult to reach this stand considerably wet.	a treed bog. dead tops.	
54	6129 - Mixed Coniferous Lowland Forest	Poletimber Well	155.2	77	81-110	Lowland conifer stand of black spruce, cedar tamarack. Primarily spruce. Only access to this possibly through private land to the north from Co miles in across all swamp). Air photo shows old r from the north into adjacent stand 5	s area would o Rd 442 (2-3 road coming in	
55	6129 - Mixed Coniferous Lowland Forest	Poletimber Medium	41.4	84	51-80	Poor, low quality spruce and cedar with a few Southern reaches of the stand turn into more of Stand is very open in spots. Cedar has some dea has an old road coming in from the north throu property. Only access would be from the north th property.	a treed bog. ad tops. Stand ugh private	
56	6129 - Mixed Coniferous Lowland Forest	Poletimber Well	44.4	85	51-80	Stand of mostly lowland conifers. Low/wet are difficult access. Syphon Creek borders the stand Tamarack was hit by larch casebearer and is mo Access issues would make this stand almost impo- harvest.	d to the west. stly all dead.	
57	6129 - Mixed Coniferous Lowland Forest	Poletimber Well	18.2	85	51-80	Stand of mostly lowland conifers. Low/wet are difficult access. Syphon Creek borders the stand Tahquamenon River Spreads are to the south. T hit by larch casebearer. Easiest access to the so all the way from the west through the adjacent c	d to the east. amarack was tand would be	
58	6120 - Lowland Cedar	Poletimber Poor	51.1	107	1-50	Low wet area with extremely difficult access. Sho trees Parts of the stand are more of a treed bog. the area known as the Tahquamenon River Spre area. Easiest access to the stand would be all the way if the stand was ever prescribed.	Stand buffers eads. Unique	

S t	Newberry	Mgt. Unit		Report 7	– Forested	I Stands Compartment: 103 Year of Entry: 2018
a n d	Level 4 Cover Type	Size Density	Acres	Stand Age	BA Range	General Comments:
59	6119 - Mixed Lowland Deciduous Forest	Poletimber Poor	25.6	97	1-50	VERY wet stand. Stand has the Tahquamenon River Spreads flowing through the stand. Access is extremely difficult. This stand will never be harvested due to the unique features in and surrounding it.
60	6120 - Lowland Cedar	Poletimber Poor	60.0	100	1-50	Very wet. Treed bog in spots. Small diameter short cedar. Fairly open throughout. Is nearly impossible to access.
62	6121 - Tamarack	Poletimber Medium	47.3	89	51-80	Low quality tamarack stand bordering on the Upper Tahquamenon River. Very wet. Tamarack in the area was hit hard by larch casebearer. Tamarack and spruce in the understory.
64	6121 - Tamarack	Poletimber Medium	22.2	89	1-50	Stand is almost purely tamarack with black spruce. All of the tamarack has some sign of being hit by larch beetle or is already dead. Spruce appears fairly healthy. Access would be tough.
65	6120 - Lowland Cedar	Poletimber Medium	95.7	109	51-80	Stand is mainly cedar with more spruce around the edges of the stand. Areas have thick understory with balsam and spruce. Stand transition into treed bog to the north. Some pockets of large cedar in the middle of the stand. Some open areas that are more wet than other areas in the stand. Access is difficult into the stand, having to come from the east. If stand is harvest cut with stand 66.
66	6122 - Black Spruce	Poletimber Well	47.6	108	81-110	Mature black spruce stand with tamarack and balsam and some cedar scattered throughout. Much of the larger diameter tamarack is dead. Good, thick F3 understory. Nice tall spruce throughout the stand. Some areas in the stand are more open with lower overstory basal area. Majority of the stand is very nice, tall black spruce. Access is very questionable due to the location. Multiple culverts and over 1 1/2 miles or winter road for access from the east. Private land to the south along with railroad crossing needed (permits, insurance) really limits the possibility for access. Management objective of black spruce. Acceptable alternative management objective of mixed lowland conifer.
67	6111 - Lowland Balsam Poplar	Poletimber Well	10.1	78	81-110	Mature balsam poplar stand with spruce, tamarack and some quaking aspen. Much of the larger diameter tamarack is dead. Both the balsam poplar and the aspen are in bad shape, dying out. Poor quality stand in need of regeneration. Open areas have smaller diameters. Edges of the stand bordering stands 66 and 68 have more black spruce. Access is very questionable due to the location. Multiple culverts and over 1 1/2 miles or winter road for access from the east. Private land to the south along with railroad crossing needed (permits, insurance) really limits the possibility for access. Management objective of balsam poplar. Acceptable alternative management objective of balsam poplar with a mixed swamp conifer component.

S t	Newberr	y Mgt. Unit		Report 7	′ – Forested	Stands Compartment: 103 Year of Entry: 2018
a n d	Level 4 Cover Type	Size Density	Acres	Stand Age	BA Range	General Comments:
68	6122 - Black Spruce	Poletimber Well	6.7	109	111-140	Nice tall black spruce stand. Very uniform diameters. Almost "park like" in areas. Good component of large diameter cedar. Tamarack in the stand is almost all dead. Stand is prescribed but with limiting factors due to very questionable access. Management objective is black spruce. Acceptable alternative management objective of mixed swamp conifers. Multiple (at least 3) culverts/creek crossings needed and multiple miles of road to freeze in. Access from the south would require permission from private land and crossing permits (requiring very high liability insurance) from the railroad. If stands are able to be harvested, treat stands 66, 67, 68, 82, 83, 87 as one sale to make sure the value of the sale offsets any additional costs associated with accessing the sale.
69	6128 - Lowland Coniferous, Mixed Deciduous	Poletimber Well	4.8	83	51-80	Lowland stand of white birch, spruce, balsam and cedar. Some black ash and balsam poplar. Mortality in some white birch and balsam. Low quality stand. Understory of balsam and black ash. management objective of mixed swamp conifer. Acceptable alternative management objective of lowland aspen/birch with a mix of swamp conifer. Access is very questionable due to the location (multiple culverts needed and over a mile of winter road construction. If access is gained through the private, set up as one sale with stands 66, 67, 68, 82, 83, and 87 (all limiting factored stands north of the railroad).
70	6128 - Lowland Coniferous, Mixed Deciduous	Poletimber Well	15.2	83	81-110	Lowland stand of white birch, black ash, balsam and cedar. Some of the white birch is in bad shape, dying out. Small diameter black ash. Areas of "Q", "P", and "E". Balsam is healthy. Cedar is patchy. Stand is mature. Scattered large diameter spruce. Understory of balsam and black ash. Access is from the south through the private land. Access could be limited. Survey work is also needed. Winter cut. If access is gained through the private, set up as one sale with stands 73, 78, and 84 (all accessed through the private). South side of stand is more wet than the rest with a small drainage possibly running to the northeast.
71	6117 - Lowland Deciduous, Mixed Coniferous	Sapling Well	5.8	47	Unspecified	 Stand was harvested back in the late 1960's to early 1970's. No cutting records. Cut shows on the 1978 photos but not on the 1964's. Regeneration is a real mix of species (white birch, yellow birch, balsam poplar, black ash, balsam, spruce). Scattered merchantable yellow birch, white birch, and balsam - left from the cut. Good yellow birch regeneration.
72	6122 - Black Spruce	Poletimber Well	12.3	91	111-140	Thick, small diameter black spruce with some cedar tamarack and balsam. Good balsam understory in areas with open canopy. Very uniform, small diameters. Small pocket of cedar in the middle. Stand is mature but small diameters. Some dead tamarack and cedar throughout the stand. Was held for 10 years for diversity due to the amount of spruce being prescribed in the immediate area along with the adjacent cuts. Stand is ready to be harvested, access will be difficult.

S t	Newberry	Mgt. Unit		Report 7	- Forested	Stands Compartment: 103 Year of Entry: 2018	DI NATURAL MESOURO
a n d	Level 4 Cover Type	Size Density	Acres	Stand Age	BA Range	General Comments:	MICHIGAN .
73	4130 - Aspen	Poletimber Well	9.4	83	81-110	Stand is mainly large, mature and overmature aspen with a balsam poplar, hard maple and soft maple. Stand is locate a slope with a few drainages, fingers with "seepages" on hillside. Slope appears to be manageable for harvesting. will have to be taken due to the number of drainages. Por of the stand may need to be excluded from the harvest are these drainages. Harvest as much of the stand as possi without damage to the site. Large diameter aspen through Stand is prescribed for final harvest. Access is through private to the south and survey work is needed. If access gained through the private, set up as a sale with stands 70 and 84 (all will be accessed through private to the south Management objective is aspen.	ed on the Care tions ound ble nout. the s is 0, 78,
76	6122 - Black Spruce	Sapling Well	12.0	55	81-110	Stand is a mix of black spruce, balsam fir, cedar and some alder. Some scattered trace black ash throughout the sta Previous inventory indicated that stand was harvested in 1960's. There is a good amount of conifer regeneration cc up in the stand. Stand was holding some water in place Access in the future would have to be from the south into stand.	ind. the ming s.
78	4112 - Maple, Beech, Cherry Association	Poletimber Well	17.8	104	111-140	Stand was partially harvested by stump diameter cut in 1 (west half). Portions of the stand that were cut harder ha good advanced regeneration with less quality in the oversion of the stand have very little understory but very quality in the overstory. Decline in the red maple througho stand. Beech bark disease. Occasional yellow birch and locherry. Stand is ready for harvest and prescribed for a sele cut. Areas with lower quality overstory and good advance regeneration can be thinned to 60-70 basal area. Mark for residual basal area of 80 on average in the areas with be overstory quality. Management objective of northern hardwoods. Access is from the south through the private I Access could be limited. Survey work is needed also. St has a moderate slope to it but it is manageable (harvested past). Old road from previous cut should be used as a moderate, set up as one sale with stands 70, 73, and 84 (accessed through private. Possible winter or dry summer routing restrictions due to the drainages and "seepages" withe stand along the hillside. Prescribe stand with site cond for future possibilities of harvest.	ave tory. / nice ut the black ection ced or a etter and. tand in the nain h the all month <i>i</i> thin
79	6124 - Lowland Spruce- Fir	Poletimber Well	27.4	79	51-80	Stand lies south of the railroad tracks. Very "patchy" with areas of lower merchantable basal area but thicker unders Wet, standing water in spots. Hemlock mixed in along the of the hardwoods stand (stand 84). Small diameters. Poo of dead tamarack.	tory. edge
80	6124 - Lowland Spruce- Fir	Poletimber Well	5.7	55	Unspecified	Stand is a mix of black spruce, white birch, balsam, black cedar and some tag alder. Occasional merchantable trees sticks) - likely left after the 1962 harvest. Very thick star Good regeneration. Stand was cut in the early 1960's - sh as a very recent harvest on the 1964 photos.	s (1-2 nd.

S t	Newberry	Mgt. Unit		Report 7	– Forested	Stands	Compartment: 103 Year of Entry: 2018	DNR DNR
a n d	Level 4 Cover Type	Size Density	Acres	Stand Age	BA Range		General Comments:	MICHIGAN .
81	6124 - Lowland Spruce- Fir	Poletimber Medium	78.8	87	51-80	large diameter regeneration/un variability to the st Many parts of the more of a spruce stand. Possible	nd with a good cedar component. cedar. Areas of thicker, more ac derstory with less of an overstory and. Tamarack in the stand is m stand are very thick. Parts of the e type especially the western port to harvest the stand in 10 years it g factored stands prescribed this north of the railroad.	Ivanced v. Lots of ostly dead. e stand are ion of the f access is
82	6130 - Fir, Aspen, Maple	Poletimber Well	9.6	86	81-110	over balsam, spruc very questionable and approx. 2 mi Private land and ra direction, further lin objective of lowland	spen, all pulp quality, limby and o e and a few tamarack. Access to due to the location. Multiple culv les of winter road for access from ailroad to the south negates acce miting the access possibilities. M d aspen. Acceptable alternative r owland aspen mixed with swamp	the stand is erts needed the east. ss from that lanagement nanagement
83	6130 - Fir, Aspen, Maple	Poletimber Well	3.0	86	81-110	over balsam, spruc very questionable and approx. 2 mi Private land and ra direction, further lin objective of lowland	spen, all pulp quality, limby and c e and a few tamarack. Access to due to the location. Multiple culv les of winter road for access from ailroad to the south negates acce miting the access possibilities. M d aspen. Acceptable alternative r owland aspen mixed with swamp	o the stand is erts needed the east. ss from that lanagement nanagement
84	4112 - Maple, Beech, Cherry Association	Sawtimber Well	14.2	107	111-140	with some yellow b along the north ed state by stump dia good. Some nic decline in the red disease. Stand selection cut with a objective of north stand is 110-120 so stands because of private land. Acc slope to it but it is end of the stand m access is gained stands 70, 73, and winter or dry sur	hardwoods. Mix of red maple, s irch, beech and basswood. Clum ge of the stand. Thinned in 1975 meter cut. Overall quality of the epockets of sugar maple sawlog d maple throughout the stand. But is ready for harvest and prescrit residual basal area of 70 sq ft. N ern hardwoods. Present basal a q ft. Manage the stand now with access. Access is from the south ess could be limited. Stand has a manageable (harvested in the p ay be difficult to manage due to t through the private, set up as on d 84 (all accessed through private mer month cutting restrictions c epages" within the stand along the the stand along the	apps of aspen - old notes overstory is gs. Some eech bark bed for a Management area of the the adjacent the the adjacent through the a moderate ast). West he slope. If e sale with b. Possible lue to the
86	6124 - Lowland Spruce- Fir	Poletimber Medium	55.2	87	51-80	density of the un spruce balsam overstory is dead (nd with lots of variability in size, I derstory throughout the stand. Ma and cedar. Much of the tamarad over 70%). More regeneration a with less overstory. Pockets of c	ainly black ck in the nd thicker in

S t	Newberry	⁷ Mgt. Unit		Report 7	- Forested	Stands Compartment: 103 Year of Entry: 2018
a n d	Level 4 Cover Type	Size Density	Acres	Stand Age	BA Range	General Comments:
87	6130 - Fir, Aspen, Maple	Poletimber Well	24.4	69	51-80	Lowland aspen stand. Edges of the stand have more tamarack where it transitions to the adjacent stands. Numerous dead spruce and tamarack throughout the stand, mainly west and south. Aspen is in good shape. Access is very questionable due to the stand location. Multiple culverts and over 2 miles of winter road construction needed for access to the east. Private land and railroad negates access from the south. Prescribed for final harvest with limiting factors. If access is gained, set up as one sale with stands 66, 67, 68, 82, and 83 (all limiting factor stands north of the railroad). Management objective of lowland aspen. Acceptable alternative management objective of lowland aspen and mixed swamp conifer.
88	6121 - Tamarack	Poletimber Medium	38.3	89	1-50	Stand is in bad shape. Majority of the tamarack is dead or dying. Many areas have more dead tamarack than live tamarack. Spruce component is fairly healthy. Small creek through the southern portion of the stand. Stand has some light regeneration coming in throughout but overall the stand is mainly dead and blown over trees.
89	6121 - Tamarack	Sapling Well	19.3	47	Unspecified	Small diameter tamarack with some spruce and cedar. Bog type ground. Some dead top and blown over trees along the stand to the south.
90	6129 - Mixed Coniferous Lowland Forest	Poletimber Poor	29.0	76	1-50	Smaller diameter stand of spruce, cedar, and tamarack. Some top die back in the tamarack. Small creek runs through the stand to the northeast.
91	6124 - Lowland Spruce- Fir	Poletimber Well	23.8	93	111-140	Stand is a mix of black spruce and cedar. Eastern 2/3 of the stand is mainly spruce while the western 1/3 is mostly cedar near the creek. Spruce is mature and healthy. Thick understory in spots. Private land limiting access is also a factor. Some small drainages running through the stand. Southern portion of the stand has a steeper slope.
93	6124 - Lowland Spruce- Fir	Poletimber Poor	11.6	70	1-50	Stand is very open in the middle and more along the eastern and southern edges. Small diameter white birch, black spruce and balsam poplar. Very wet, low quality. Access is difficult into the stand.

Compartment: 103 Year of Entry: 2018



Stand	Cover Type	Acres	Managed Site	General Comments:
1	6224 - Treed Bog	19.0	No	Treed bog with tamarack and small cedar. Tag alder throughout the stand wet throughout the stand as well.
3	6229 - Mixed lowland shrub	12.9	No	A lot of standing water in the summer months. Some flooded timber. Most of the timber is dying or has dead tops.
5	622 - Lowland Shrub	192.5	No	Lowland brush bordering the Tahquamenon River throughout the compartment. Brush and tag alder.
6	622 - Lowland Shrub	185.6	No	Lowland brush bordering the Tahquamenon River throughout the compartment. Brush and tag alder.
7	622 - Lowland Shrub	80.5	No	Lowland brush bordering the Tahquamenon River throughout the compartment. Leather leaf brush and tag alder
10	500 - Water	9.2	No	Upper Tahquamenon River
11	6224 - Treed Bog	94.2	No	Treed bog with tamarack and small cedar. Tag alder throughout the stand wet throughout the stand as well. An old ice road runs north and south through the west half of the stand.
12	6229 - Mixed lowland shrub	3.8		Stand was a clear cut with some retention. There are scattered large aspen, spruce and some tamarack throughout the stand. Monitor for regeneration.
				Stand harvested as sale #021-08-01, "McMillan Mix". Completed 06/06/2014. Regeneration check needed per work instructions.
				 There appears to be an old dumpsite within the stand. Possible site of old McMillan dump? Numerous old cars and appliances showing through the snow. Also mounds where it looks like other items are buried. Easy access off County Road 415. Winter cut due to the soil type. Management objective of lowland aspen, acceptable alternative management objective of a lowland aspen and lowland conifer mix.
13	6224 - Treed Bog	289.4	No	Treed bog with tamarack and small cedar. Some areas are thicker with trees but overall the stand in all treed bog. Couple of small islands of timber on the west end that are very small. Tag alder throughout the stand and wet throughout the stand as well.
20	6229 - Mixed lowland shrub	4.6	No	Low, open area with some brush along east side of County Road 415. Carbondale,
24	6229 - Mixed lowland shrub	49.8	No	Stand now mainly consists of a few scattered aspen, black spruce and some cedar that were left throughout the stand. There is a mix bag of regeneration coming into the sale of tamarack, spruce, balsam fir, some aspen and tag alder. Management objective is mixed swamp conifer. Acceptable alternative management objective of a mix of lowland aspen and mixed swamp conifer.
				Stand harvested as sale #021-08-01, "McMillan Mix". Completed 06/06/2014.

Newberry Mgt. Unit

Compartment: 103 Year of Entry: 2018



Stand	Cover Type	Acres	Managed Site	General Comments:
31	6229 - Mixed lowland shrub	2.8	No	Wet, open stand of stunted cedar and tamarack.
32	6229 - Mixed lowland shrub	5.5	No	Stand is mainly regeneration with a small overstory component of cedar which was left as part of the harvest. Spruce, balsam, some tamarack, and tag alder are the species coming in. Management objective is lowland aspen. Acceptable alternative management objective is a mix of lowland aspen and lowland conifers.
				Stand harvested as sale #021-08-01, "McMillan Mix". Completed 06/06/2014.
33	122 - Road/Parking Lot	1.7	No	Canadian National Railroad Right of Way.
34	122 - Road/Parking Lot	11.8	No	Canadian National Railroad Right of Way.
37	6229 - Mixed lowland shrub	16.1		Stand is mainly regeneration coming in with some large sapling/pole conifers 4 inches or less in diameter after the harvest to help reduce the visual impact of the sale due to the adjacency to the county road and the proximity to McMillan. This provided some structural diversity in the stand. Management objective of black spruce. Acceptable alternative management objective of mixed swamp conifer.
				Stand harvested as sale #021-08-01, "McMillan Mix". Completed 06/06/2014.
43	622 - Lowland Shrub	21.0	No	Some small poor quality timber on the south side of the stand. Stand is impeded by railroad tracks to the north and private property to the south.
44	622 - Lowland Shrub	38.2	No	Similar to stand 43. Small drainage running through the stand. Some thicker pockets of timber on the west side of the stand. Impeded by railroad tracks to the south.
50	500 - Water	49.8	No	Upper Tahquamenon River
51	6224 - Treed Bog	152.7	No	Treed bog with tamarack and small cedar. Tag alder throughout the stand and wet throughout the stand as well. Stand borders the Tahquamenon River. Some thicker areas of timber but the stand is mostly open treed bog.
53	622 - Lowland Shrub	29.7	No	Stand is mainly small stunted spruce and cedar. Wet throughout the stand.
61	6224 - Treed Bog	40.1	No	Treed bog with tamarack and small cedar. Tag alder throughout. Bog ground. Stand condition 8 = possible SCA = buffer for Tahquamenon River Spreads (Upper Tahquamenon River "sheet flow".
63	6224 - Treed Bog	20.8	No	Treed bog with tamarack and small cedar. Tag alder throughout the stand and also wet throughout the stand as well.
85	622 - Lowland Shrub	3.8	No	Stand is a small wet area with some timber throughout. Tough access with railroad track to north and private to the south. Appears to have a drainage through it looking at imagery.

Compartment: 103 Year of Entry: 2018



Stand	Cover Type	Acres	Managed Site	General Comments:
92	622 - Lowland Shrub	0.9	No	Small opening with some lowland brush and some timber scattered around the perimeter.
94	122 - Road/Parking Lot	11.0	No	County Road 415 Right of Way.
474	3102 - Grass	8.8	No	Wet ground field/grass type. Stand has characteristics of both a "G" and an "L". Carbondale, Lupton and Tawas muck soils
477	3102 - Grass	0.7	No	OPIC - FMD: Wet ground field/grass type. Stand has characteristics of both a "G" and an "L". Carbondale, Lupton and Tawas muck soils